

Arizona Department of Transportation

State Transportation Board

206 South Seventeenth Avenue Phoenix, Arizona 85007-3213

Janice K. Brewer Governor John S. Halikowski

Director

Robert M. Montova Chairman

William J. Feldmeier Vice Chairman

Felipe A. Zubia **Bobbie Lundstrom** Victor Flores Stephen W. Christy **Kelly Anderson**

Welcome to a meeting of the Arizona State Transportation Board. The Transportation Board consists of seven private citizen members appointed by the Governor, representing specific transportation districts. Board members are appointed for terms of six years each, with terms expiring on the third Monday in January of the appropriate year.

BOARD AUTHORITY

Although the administration of the Department of Transportation is the responsibility of the director, the Transportation Board has been granted certain policy powers in addition to serving in an advisory capacity to the director.

In the area of highways the Transportation Board is responsible for establishing a system of state routes. It determines which routes are accepted into the state system and which state routes are to be improved. The Board has final authority on establishing the opening, relocating, altering, vacating or abandoning any portion of a state route of a state highway. The Transportation Board awards construction contracts and monitors the status of construction projects.

With respect to aeronautics the Transportation Board distributes monies appropriated to the Aeronautics Division from the State Aviation Fund for planning, design, development, land acquisition, construction and improvement of publicly-owned airport facilities. The Board also approves airport construction.

The Transportation Board has the exclusive authority to issue revenue bonds for financing needed transportation improvements throughout the state. As part of the planning process the Board determines priority planning with respect to transportation facilities and annually adopts the five year construction program.

CITIZEN INPUT

Citizens may appear before the Transportation Board to be heard on any transportation-related issue. Persons wishing to protest any action taken or contemplated by the Board may appear before this open forum. The Board welcomes citizen involvement, although because of Arizona's open meeting laws, no actions may be taken on items which do not appear on the formal agenda. This does not, however, preclude discussion of other issues.

MEETINGS

The Transportation Board typically meets on the third Friday of each month. Meetings are held in locations throughout the state. In addition to the regular business meetings held each month, the Board also conducts three public hearings each year to receive input regarding the proposed five-year construction program. Meeting dates are established for the following year at the December organization meeting of the Board.

BOARD MEETING PROCEDURE

Board members receive the agenda and all backup information one week before the meeting is held. They have studied each item on the agenda and have consulted with Department of Transportation staff when necessary. If no additional facts are presented at the meeting, they often act on matters, particularly routine ones, without further discussion.

In order to streamline the meetings the Board has adopted the "consent agenda" format, allowing agenda items to be voted on en masse unless discussion is requested by one of the board members or Department of Transportation staff members.

BOARD CONTACT

Transportation Board members encourage citizens to contact them regarding transportation-related issues. Board members may be contacted through the Arizona Department of Transportation, 206 South 17th Avenue, Phoenix, Arizona 85007; Telephone (602) 712-7550.

NOTICE OF PUBLIC MEETING OF THE STATE TRANSPORTATION BOARD

Pursuant to A.R.S. Sec. 38-431.02, notice is hereby given to the members of the State Transportation Board and to the general public that the State Transportation Board will hold a meeting open to the public, on Friday, November 19, 2010, beginning at 9:00 a.m., at the Town of Wickenburg Council Chambers, 155 N. Tegner, Suite A, Wickenburg, AZ 85390. Members of the Transportation Board will attend either in person or by telephone conference call. The Board may vote to go into Executive Session to discuss certain matters, which will not be open to the public

EXECUTIVE SESSION OF THE STATE TRANSPORTATION BOARD

Pursuant to A.R.S. 38-431.02, notice is hereby given to the members of the Arizona State Transportation Board and to the general public that the Board may meet in Executive Session for discussion or consultation of legal advice with legal counsel at its meeting on Friday, November 19, 2010, relating to any items on the agenda. Pursuant to A.R.S. 38-431.03(A), the Board may, at its discretion, recess and reconvene the Executive Session as needed, relating to any items on the agenda.

AMERICANS WITH DISABILITIES ACT

Under the Americans with Disabilities Act, the Department must make a reasonable accommodation to allow a person with a disability to take part in a program, service or activity. For example, this means that if necessary, the Department must provide sign language interpreters for people who are deaf, a wheelchair accessible location, or enlarged print materials. It also means that the Department will take any other reasonable action that allows you to take part in and understand a program or activity, including making reasonable changes to an activity. If you believe that you will not be able to understand or take part in a program or activity because of your disability, please let us know of your disability needs in advance if at all possible. Please contact the ADA Coordinator at (602) 712-7761.

AGENDA

A copy of the agenda for this meeting will be available at the office of the Transportation Board at 206 South 17th Avenue, Room 135, at least 24 hours in advance of the meeting.

ORDER DEFERRAL AND ACCELERATIONS OF AGENDA ITEMS, VOTE WITHOUT DISCUSSION.

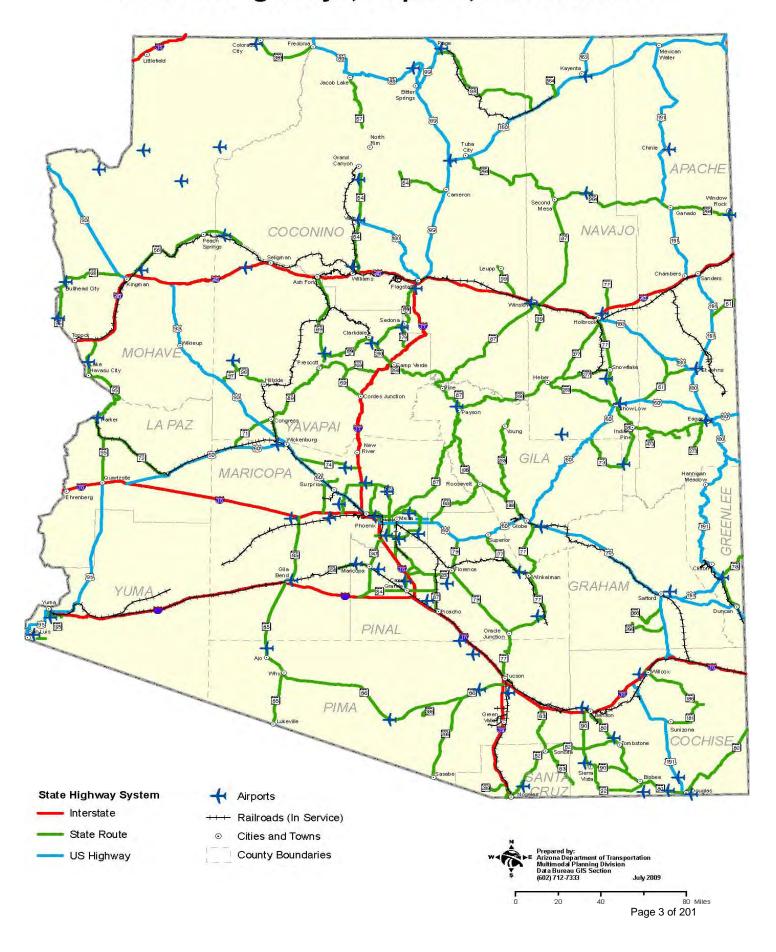
In the interest of efficiency and economy of time, the Arizona Transportation Board, having already had the opportunity to become conversant with items on its agenda, will likely defer action in relation to certain items until after agenda items requiring discussion have been considered and voted upon by its members. After all such discussional items have been acted upon, the items remaining on the Board's agenda will be expedited and action may be taken on deferred agenda items without discussion. It will be a decision of the Board itself as to which items will require discussion and which may be deferred for expedited action without discussion.

The Chairman will poll the members of the Board at the commencement of the meeting with regard to which items require discussion. Any agenda item identified by any Board member as one requiring discussion will be accelerated ahead of those items not identified as requiring discussion. All such accelerated agenda items will be individually considered and acted upon ahead of all other agenda items. With respect to all agenda items not accelerated, i.e., those items upon which action has been deferred until later in the meeting, the Chairman will entertain a single motion and a single second to that motion and will call for a single vote of the members without any discussion of any agenda items so grouped together and so singly acted upon. Accordingly, in the event any person desires to have the Board discuss any particular agenda item, such person should contact one of the Board members before the meeting or Mary Currie, located at 206 South 17th Avenue, Room 135, Phoenix, Arizona 85007, or by phone (602) 712-7550. Please be prepared to identify the specific agenda item or items of interest.

Dated this 12th day of November, 2010 STATE TRANSPORTATION BOARD

By: Mary Currie

Arizona Highways, Airports, and Railroads





AGENDA STATE TRANSPORTATION BOARD MEETING

9:00 a.m., Friday, November 19, 2010 Town of Wickenburg Council Chambers 155 N. Tegner, Suite A Wickenburg, Arizona 85390

Pursuant to A.R.S. Sec. 38-431.02, notice is hereby given to the members of the State Transportation Board and to the general public that the State Transportation Board will hold a meeting open to the public on Friday, November 19, 2010, 9:00 a.m., at the Town of Wickenburg Council Chambers, 155 N. Tegner, Suite A, Wickenburg, AZ 85390. The Board may vote to go into Executive Session, which will not be open to the public, to discuss certain matters relating to any items on the agenda. Members of the Transportation Board will attend either in person or by telephone conference call.

EXECUTIVE SESSION OF THE STATE TRANSPORTATION BOARD

Pursuant to A.R.S. 38-431.03 (A)(3), notice is hereby given to the members of the Arizona State Transportation Board and to the general public that the Board may meet in Executive Session for discussion or consultation for legal advice with legal counsel at its meeting on Friday, November 19, 2010. The Board may, at its discretion, recess and reconvene the Executive Session as needed, relating to any items on the agenda.

Pledge

The Pledge of Allegiance led by Chairman Montoya.

Roll Call

Roll call by Board Secretary, Mary Currie

Opening Remarks

Opening remarks by Chairman Montoya.

Call to the Audience (Information and discussion)

An opportunity for citizens to discuss items of interest with the Board.

<u>Please fill out a Request for Public Input Form</u> and turn in to the Secretary if you wish to address the Board. <u>Time limits may be imposed.</u>

ITEM 1: District Engineer's Report

District Engineer will provide an update on projects and issues of regional significance. (For information and discussion only - Greg Gentsch, Prescott District Engineer)

ITEM 2: Director's Report

The Director will provide a report on current issues and events affecting ADOT.

(John Halikowski, Director)

A) Individual Topics

- Loop 202, South Mountain Freeway The Director will update the Board on the status of the South Mountain alignment.
- RTP 5-Year Performance Audit The Director will update the Board on the status of the MAG Regional Transportation Plan 5-Year Performance Audit.
- Arizona Airport Association Meeting The Director will brief the Board on his attendance at the recent Arizona Airport Association Meeting
- Snow Removal The Director will update the Board on this year's Snow Removal Plan, including public and media outreach activities
- Twin Peaks TI Ribbon Cutting The Director will report to the Board on ribbon cutting ceremonies held for the opening of the Twin Peaks TI on November 18, 2010
- "I-11" R/W Agreement Update The Director will update the Board on the status of the R/W agreement negotiations for possible lands along the future "I-11" Corridor

(For information and discussion only)

B) Last Minute Items to Report

(For information only. The Transportation Board is not allowed to propose, discuss, deliberate or take action on any matter under "Last Minute Items to Report", unless the specific matter is properly noticed for action)

*ITEM 3: Consent Agenda

PAGE 8

Consideration by the board of items included in the Consent Agenda. Any member of the board may ask that any item on the Consent Agenda be pulled for individual discussion and disposition. (For information and possible action)

Items on the Consent Agenda generally consist of the following:

- Minutes of previous Board and PPAC meetings
- Highway Program Monitoring Report
- Right-of-Way Resolutions
- Construction Contracts that have no bidder protest or State Engineer inquiry and meet the following criteria:
 - Low bidder is no more than 15% under state estimate
 - Low bidder is no more than 10% over state estimate

ITEM 4: Legislative Report

Staff will provide a report on State and Federal legislative issues. (For information and discussion only - Kevin Biesty)

ITEM 5: Financial Report

Staff will provide summary reports on revenue collections for Highway User Revenues, Maricopa Transportation Excise Tax Revenues, and Aviation Revenues comparing fiscal year results to last year's actuals and forecasts, and report on interest earnings, HELP Fund status, and other financial information relative to the Board and Department. (For information and discussion only – John Fink)

ITEM 6: Financing Program

Staff will provide an update on financing issues affecting the Board and the Department, including HURF and RARF Bonding, GAN issuances and Board Funding Obligations.

(For information and discussion only – John Fink)

*ITEM 7: Appointment of Underwriters, Grant Anticipation Notes, Series 2011A

Staff will present a resolution recommending appointment of Underwriters for the Board's anticipated issuance of Grant Anticipation Notes, Series 2011A (For discussion and possible action – John Fink)

ITEM 8: Multimodal Planning Division Report

Staff will present an update on the long-range statewide transportation plan and other planning activities pursuant to A.R.S. 28-506. (For information and discussion only – Jennifer Toth)

*ITEM 9: Priority Planning Advisory Committee (PPAC)

Staff will present recommended PPAC actions to the Board including consideration of changes to the FY2011 - 2015 Statewide Transportation Facilities Construction Program.

(For discussion and possible action – Jennifer Toth)

ITEM 10: State Engineer's Report

Staff will present a report showing the status of highway projects under construction, including total number and dollar value. (For information and discussion only - Floyd Roehrich)

*ITEM 11: Construction Contracts

Staff will present recommended construction project awards that are not on the Consent Agenda.

(For discussion and possible action – Floyd Roehrich)

ls that are

Page 6 of 201

PAGE 95

PAGE 148

PAGE 155

*ITEM 12: Emergency Funding Policy

PAGE 200

Staff will present and discuss a draft Board Policy on how funding for large, emergency projects may be handled. (For discussion and possible action – John McGee)

*ITEM 13: Sedona Route Transfer Update

Staff will provide an update on the status of negotiations with the City of Sedona for the possible turnback/abandonment of portions of SR89A.

(For discussion and possible action - John McGee)

ITEM 14: Comments and Suggestions

Board Members will have the opportunity to suggest items they would like to have placed on future Board Meeting Agendas.

*Adjournment

*ITEMS that may require Board Action

Items on the Consent Agenda generally consist of the following:

- Minutes of previous Board and PPAC meetings
- Highway Program Monitoring Report
- Right-of-Way Resolutions
- Construction Contracts that have no bidder protest or State Engineer inquiry and meet the following criteria:
 - Low bidder is no more than 15% under state estimate
 - Low bidder is no more than 10% over state estimate

MINUTES APPROVAL

- Board Study Session Minutes, October 5, 2010
- PPAC Minutes, September 29, 2010
- Highway Program Monitoring Report

RIGHT OF WAY RESOLUTIONS

ITEM 3a: RES. NO: 2010-11-A-083

PROJECT: 095YU013HX17201R

HIGHWAY: SAN LUIS – YUMA – QUARTZSITE SECTION: Avenue D Intersection (Somerton)

ROUTE NO. U.S. Route 95

ENG. DIST. Yuma COUNTY: Yuma

RECOMMENDATION: Abandon a portion of U.S. Route 95 to the City of

Somerton.

ITEM 3b: RES. NO: 2010-11-A-084

PROJECT: I-010-B-802 / 010MA129H651001R

HIGHWAY: EHRENBERG - PHOENIX

SECTION: Dysart Road T.I. ROUTE NO. Interstate Route 10

ENG. DIST. Phoenix COUNTY: Maricopa

RECOMMENDATION: Establish new right of way as a state route and state

highway for constructed improvements.

ITEM 3c: RES. NO: 2010-11-A-085

PROJECT: 085MA119H640701R HIGHWAY: GILA BEND - BUCKEYE SECTION: S.R. / I-8 T.I. (Phase 1)

ROUTE NO. S.R. 85 ENG. DIST. Yuma COUNTY: Maricopa

RECOMMENDATION: Establish new right of way as a state route and state

highway for widening & traffic interchange

improvements.

CONSENT AGENDA

ITEM 3d: RES. NO: 2010-11-A-086

PROJECT: 008BYU001H088801R

HIGHWAY: INTERSTATE BUSINESS ROUTE 8

SECTION: Catalina Drive – Avenue 3E ROUTE NO. Interstate Business Route 8

ENG. DIST. Yuma COUNTY: Yuma

RECOMMENDATION: Abandon a portion of Interstate Business Route 8 to the

City of Yuma and the County of Yuma.

ITEM 3e: RES. NO: 2010-11-A-087

PROJECT: F-063-1-724 / 095YU004H441501R HIGHWAY: SAN LUIS – YUMA – QUARTZSITE

SECTION: Gadsden – 32nd Street

ROUTE NO. U.S. Route 95

ENG. DIST. Yuma COUNTY: Yuma

RECOMMENDATION: Abandon a portion of U.S. Route 95 to City of Yuma,

County of Yuma, City of Somerton and the

Cocopah Indian Tribe.

ITEM 3f: RES. NO: 2010-11-A-088

PROJECT: U-093-A-700 / 093MO001H534701R

HIGHWAY: HOOVER DAM - KINGMAN SECTION: Hoover Dam - Recreation Area

ROUTE NO. U.S. Route 93 ENG. DIST. Kingman COUNTY: Mohave

RECOMMENDATION: Establish new right of way as a state route and state

highway due to design changes.

(This space left blank intentionally)

CONTRACTS

Interstate Federal-Aid ("A" "B") projects do not need FHWA concurrence, but must comply with DBE regulations; other projects are subject to FHWA and/or local government concurrence and compliance with DBE regulations)

ITEM 3g: BIDS OPENED: October 22 PAGE 157

HIGHWAY: TUCSON-BENSON HIGHWAY (I-10)

SECTION: Kino Parkway to Valencia Road

COUNTY: Pima
ROUTE NO.: I-10

PROJECT: ARRA-010-E(206)A 010 PM 262 H765801C

FUNDING: 100% ARRA

LOW BIDDER: Granite Construction Company

AMOUNT: \$ 5,117,442.00 STATE AMOUNT: \$ 5,097,537.00 \$ OVER: \$ 19,905.00

% OVER: 0.4% NO. BIDDERS: 7



CONSENT AGENDA

ITEM 3h: BIDS OPENED: October 29 PAGE 161

HIGHWAY: CORDES JUNCTION – FLAGSTAFF HIGHWAY (I-17)

SECTION: Munds Park T.I.

COUNTY: Coconino

ROUTE NO.: I-17

PROJECT: IM-017-B(210)A 017 CN 322 H630101C

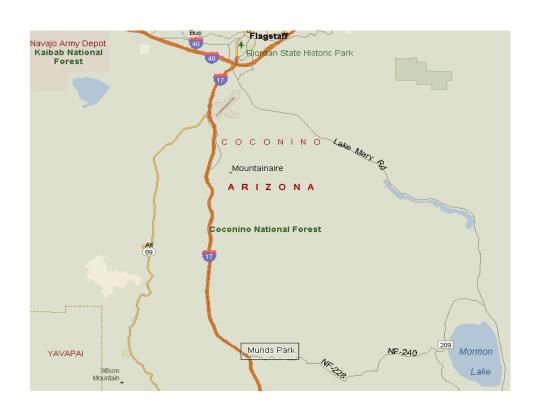
FUNDING: 94% Federal 6% State

LOW BIDDER: Meadow Valley Contractors, Inc.

AMOUNT: \$ 9,994,538.35 STATE AMOUNT: \$ 10,431,856.00

\$ UNDER: \$ 437,317.65

% UNDER: 4.2% NO. BIDDERS: 13



Federal-Aid ("A" "B") projects do not need FHWA concurrence, but must comply with DBE regulations; other projects are subject to FHWA and/or local government concurrence and compliance with DBE regulations)

ITEM 3i: BIDS OPENED: October 8 PAGE 166

HIGHWAY: CITY OF GLENDALE SECTION: 51ST Avenue & Northern

COUNTY: Maricopa

ROUTE NO.: N/A

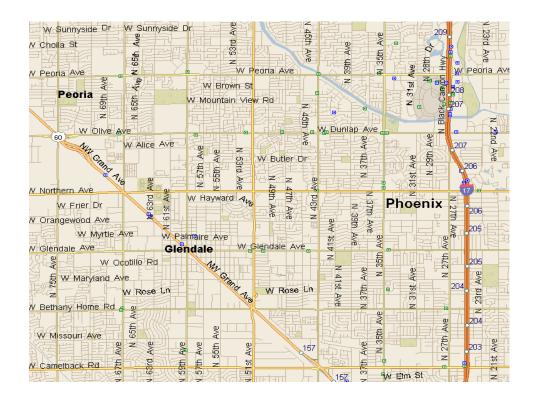
PROJECT: HES-GLN-0(030)A 0000 MA GLN SH43101C

FUNDING: 94% Federal 6% City of Glendale

LOW BIDDER: J. Banicki Construction, Inc.

AMOUNT: \$ 674,800.00 STATE AMOUNT: \$ 664,400.00 \$ OVER: \$ 10,400.00

% OVER: 1.6% NO. BIDDERS: 9



CONSENT AGENDA

ITEM 3j: BIDS OPENED: October 29 PAGE 170

HIGHWAY: CITY OF APACHE JUNCTION

SECTION: Ironwood Drive, 16th Avenue to Broadway Avenue

COUNTY: Pinal ROUTE NO.: N/A

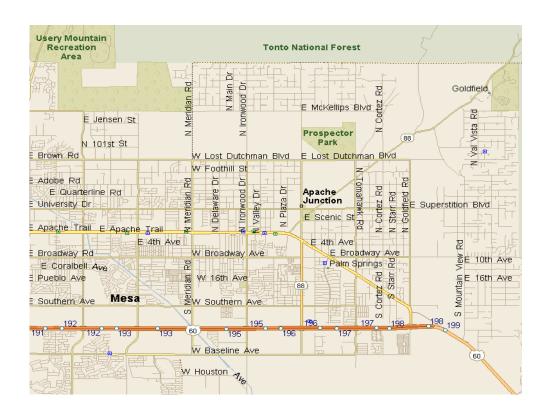
PROJECT: ARRA-APJ-0(203)A 0000 PN APJ SS92701C

FUNDING: 100% ARRA

LOW BIDDER: Combs Construction Company, Inc.

AMOUNT: \$ 966,574.05 STATE AMOUNT: \$ 945,520.00 \$ OVER: \$ 21,054.05

% OVER: 2.2% NO. BIDDERS: 16



CONSENT AGENDA

ITEM 3k: BIDS OPENED: October 8 PAGE 174

HIGHWAY: WICKENBURG – KINGMAN HIGHWAY (US 93)

SECTION: Southbound Deluge Wash

SECTION: Southbound Wagon Bow Ranch

COUNTY: Mohave ROUTE NO.: US 93

PROJECT: STP-093-B(202)N 093 MO 113 H743801C PROJECT: STP-093-B(203)N 093 MO 109 H743901C

FUNDING: 94% Federal 6% State

LOW BIDDER: FNF Construction, Inc.

AMOUNT: \$ 25,936,716.65

STATE AMOUNT: \$ 26,555,589.00

\$ UNDER: \$ 618,872.35

% UNDER: 2.3%

NO. BIDDERS: 8



ITEM 31: **BIDS OPENED: PAGE 179** October 22

> **OUARTZSITE - PARKER - TOPOCK HIGHWAY** HIGHWAY:

> > (US 95)

SECTION: Milepost 132.5 to Milepost 140.9 SECTION: Milepost 13.27 to Milepost 14.49

COUNTY: La Paz

ROUTE NO.: SR 95, SR 72

STP-095-C(205)A 095 LA 132 H665601C PROJECT: PROJECT: STP-072-A(200)A 072 LA 013 H665501C

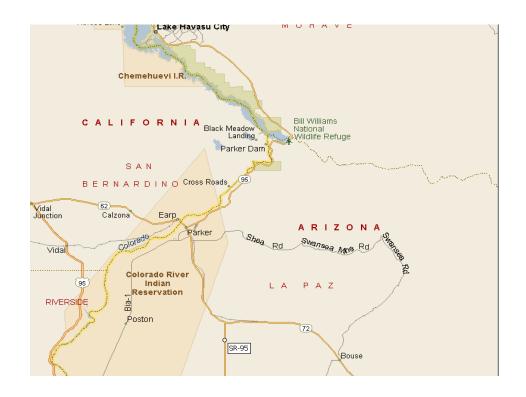
94% Federal FUNDING: 6% State

LOW BIDDER: Combs Construction Company, Inc.

6

AMOUNT: \$ 1,733,146.60 STATE AMOUNT: \$ 1,785,938.00 \$ UNDER: \$ 52,791.40

% UNDER: 3.0% NO. BIDDERS:



CONSENT AGENDA

ITEM 3m: BIDS OPENED: October 29 PAGE 184

HIGHWAY: QUARTZSITE - PARKER – TOPOCK HIGHWAY (US 95)

SECTION: Mesquite Avenue to S. Palo Verde Avenue

COUNTY: Mohave ROUTE NO.: SR 95

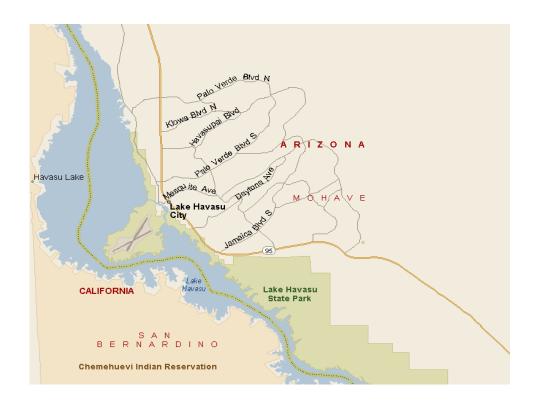
PROJECT: TEA-095-C(204)A 095 MO 182 H780701C

FUNDING: 94% Federal 6% State

LOW BIDDER: Land-Tech Landscape Construction, LLC

AMOUNT: \$ 396,000.00 STATE AMOUNT: \$ 424,173.00 \$ UNDER: \$ 28,173.00

% UNDER: 6.6% NO. BIDDERS: 5



CONSENT AGENDA

ITEM 3n: BIDS OPENED: October 29 PAGE 187

HIGHWAY: WINKELMAN – SUPERIOR HIGHWAY (SR 177)

SECTION: Milepost 163.80 to Milepost 164.40

COUNTY: Pinal ROUTE NO.: SR 177

PROJECT: HES-177-A(003)A 177 PN 163 H692101C

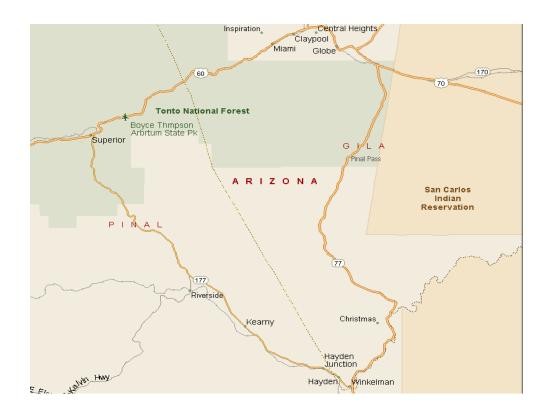
FUNDING: 94% Federal 6% State

LOW BIDDER: Fann Contracting, Inc.

AMOUNT: \$ 2,101,972.65 STATE AMOUNT: \$ 2,445,751.00 \$ UNDER: \$ 343,778.35

% UNDER: 14.1%

NO. BIDDERS: 9



STATE TRANSPORTATION BOARD STUDY SESSION MEETING MINUTES

10:00 a.m., Tuesday, October 5, 2010 Human Resource Development Center (HRDC) Grand Canyon Room 1130 N. 22nd Avenue Phoenix, Arizona 85009

Pledge

The Pledge of Allegiance led by Chairman Montoya.

Roll Call

Roll call by Board Secretary, Mary Currie.

In attendance: Bob Montoya, Bill Feldmeier, Felipe Zubia, Bobbie Lundstrom (telephone), Victor Flores (absent), Steve Christy (telephone), and Kelly Anderson.

Call to the audience

<u>Jeff Tripp, immediate past President, Arizona Airports Association</u> – On behalf of the Arizona Airport Association, he thanks Mr. Halikowski and staff for allowing them to continue to work with them on the State Transportation Board Policy updates.

<u>Stacy Howard, Regional Representative, Aircraft Owners and Pilots Association</u> – They appreciate the Department's willingness to work with the users of the aviation system and look forward to the presentation this morning. She offers herself as a resource to any members of the Board concerning aviation uses and airport states.

John McGee – Gave an overview of agenda topics. Mr. Nichols, Director of the Administrative Services Division, will give an update of land, buildings, and improvements. This is an area that really is outside the responsibility of the Board, but it is important for the Board to know and understand the challenges that the department is working under with some of the very antiquated facilities and particularly a lot of the districts in the greater Arizona but really all across the state.

Jennifer Toth will address the Aviation Board Policy. They are looking at a different approach to the development of the Aviation Policies moving from a very detailed document to a more generalized document that fits with all the other Board Policies and all the same framework.

A couple of updates from Bill Harmon will be Items 3 and 4; Tombstone crosswalks and medians on SR 92. These are a couple of issues that some members of the Board had some exposure to but want to bring the entire Board up to speed on what is happening on those two issues.

Finally, a very important topic that will be talked about today are the funding prospects for the FY2012-2016 Highway Construction Program. This will be presented by John Fink and Scott Omer. The prospects do not look good. Normally at this point, they generally do not do this presentation to the Board at this point in time but given the nature of the funding prospects for the upcoming 5 year program, it was thought to be very important to spend a little bit of time with the Board today to have an appreciation for what the new program might look like particularly the new 5 year program.

1 Page 18 of 201

ITEM 1: Land, Buildings, and Improvements (LB&I) Issues Update – John Nichols, Director, Administrative Services Division (ASD)

John presented an overview of ADOT Buildings. We have 262 sites around the state and 1,500 buildings on those sites. The current conditions: 193 buildings that are in like new condition, 932 are economically repairable, and 408 should either be replaced or torn down.

The Prescott MDV office is a modern facility. In Tuba City, there is a 1970's vintage mobile home that they operate out of. The point is that with this particular facility that is not unusual. They have quite a few of them around the state. Ports of entry: There is a very modern port of entry such as the Kingman port of entry and they also have ports of entry like there in Springerville built in 1946. That current facility is closed; the roof blew off and they are deciding if they are going to repair it.

Also in the structures that are maintained, some are in good condition and some very poor condition. Mazatzal Rest Area that it has a failed water system and is closed. Currently the others are operational. Maintenance camps, they have quite a number of those, 46 around the state. Some of them are configured very well, very effective, and then some older facilities are in very poor condition.

Construction offices which are usually operated out of modular facilities because they are technically considered temporary in nature and there are a number of those around the state. One of the things that people do not realize about the ADOT facilities, is that at many of the locations, maintenance camps, rest areas, and even construction areas, they have to maintain everything the city has to maintain. There is not piped in water at some of these locations like Gray Mountain and they need their own water system and their own waste water system. They are forced to manage the facilities like a small city. They have approx. 47 different drinking water systems and are one of the third largest water producers or providers in the State of Arizona mainly because of the large number of people that they service through the rest area program and maintenance program and operations. The counterpart to that is the waste water systems, when there is water in the waste system, there has to be something done with it. The configurations that are most effective are the evaporative ponds. An ET bed is a sand filled type of structure. When the water comes to the surface, it is considered a failed system. That is the reason that the Mazatzal rest area was closed.

Construction laboratories - The Prescott lab is the stellar facility that is in the state and then there are labs that are substandard. These are the laboratories that test the materials as the highways are being built. The Kingman lab is scheduled for replacement and the Quartzite lab is another mobile home that has been configured into a lab.

The Administrative Facility - The current administration building was built in 1956, MDV building 1976, the old MDV building is about an 89 year old facility. That was closed a few years ago because it was not safe for human habitation and had to move the people out of that facility into modulars in 2007. There are some new buildings that are between 0-10 years old, most of those are small structures. About 15% of the facilities are over 40 years old that either need total replacement or renovation. About 11% of the facilities are new. The majority, 68, are classified as economically repairable which means if there is a lot of money given, they can make them serviceable. There are about 5% that are uneconomically repairable and are candidates for demolition.

The Show Low MDV office, which is about 2 home-type modular homes cobbled together to make a MDV office. Where the customers have to stand is very cramped and small. Director Halikowski has

2 Page 19 of 201

ordered it replaced. They are exploring options to either lease or put a new modular facility on that site. The Superior Maintenance Yard was built in 1952. It does not meet environmental code and functionality is very questionable. We have 1,500 facilities. A normal roof on the facility lasts 15 years. Each year they should be replacing about 1/15th of the facility roofs in their structure. HVAC systems are the same, they have about a 15 year life expectancy and these should be replaced also about 1/15th every year. Larger systems for a facility like HRDC have a life expectancy of about 25 years. There are growing concerns about pavement issues around the MDV office test area due to weatherizing and just a lot of usage. Pot holes and speed bumps need replacement. These facilities conduct motorcycle and driving testing, and in some of these areas it could be hazardous for the citizen taking the test. There have been a few accidents. Striping needs to be taken care of, as well as curbing. Currently there is about \$1M in backlog in just pavement for parking lots for MDV offices. Renewal is a process in which they get money that is calculated through a formula. If the buildings are applied into that formula, they should be getting more renewal which is used for upgrade, maintenance, major repairs, roofs, major system repairs. They should be getting about \$8.9M according to the legislative formula. Over the last three years \$1M appropriated within about 12% of requirement. This has forced the agency to do only emergency repairs. If it is not leaking or broken it does not get done, they do not have the funding.

In the general highway fund, there is about \$1M. They should have \$8.9M dedicated to doing this type of work and they have spent most of this money just doing critical mass type work, roofing, HVAC systems, heating systems, electrical systems that may have failed. Since 2009, the building renewal procreations is at \$1B. They have done no renovation, repair, or upgrade to the facility structure in the Department of Transportation. They also have environmental issues with the salt sheds that are used to take material and put it on the road during the snow season. A lot of those sheds were built and designed when they were using cinders 10-15 years ago as the primary source for snow removal and protection. Today they are using salts. The old salt sheds do not meet environmental compliance standards. At the Williams salt shed, if there is any material being exposed to rainwater, it becomes a storm water violation. The latest snow shed which is environmentally compliant, was built at Cordes Junction because of the TI being built there. They can drive the trucks and loaders into the facility. The salts are not exposed to the rainwater or the environment during the loading process or during the storage process. At the Williams shed this does not apply. It has to be exposed to the rainwater. A quick summary of the number that needs to be designed, 2008 and 2009 were canceled due to budgetary requirements. Another major critical environmental issue is the washing facilities. The snow plows and vehicles must be washed however they cannot be washed without a wash facility. It is against the environmental regulation to wash a truck and let it run off into the street or off into the environment. There needs to be a very sophisticated wash system that captures that water and does not allow it to get into the environment or properly dispose of it in the sewer system. They have 10 of these facilities in the design process that need to be built and they need about a total of 26 to meet the Agency's needs. Right now they do not wash the trucks and the salts that they are currently using are devastating these trucks. They have an estimated life expectancy of 12 years and they are lucky of they get 9 out of them. These trucks run at \$250,000 per truck. Also icing storage tanks, which hold the material used for pre-wetting the bridges to prep for snow have the same environmental concerns and have to be protected. They need an additional 70 storage facilities at about \$1.1M per building. Salt storage and containment for roadway maintenance support. They have a large number of the old style and then the new style that is environmentally compliant and also very functional. The older ones are basically worn out. Five are currently required, although all funding has been swept. They also have a number of functionality issues and the Safford district office is no longer functional in terms of the operation of the facility. Tucson district is operating out of modulars. They have had to add

3 Page 20 of 201

modulars to keep functions operating and the same in the Flagstaff district. They have basically become a modular building organization. In 2009, they had a \$101M requirement and in the last three years we have not had the funding to meet those requirements. They have a \$101M backlog in all capital for new projects.

These are some of the projects that are considered high priority: vehicle wash facilities, asphalt storage, and deicer facilities. Also, equipment shops need to be upgraded, MDV offices are outsized and too small. Surprise MDV office is an example of one that is too small. They did have enough funding originally to build that new facility but it was swept. The Grand Canyon Airport requires a lot of facility upgrades as well.

The old MDV building which had to be closed, this is currently being used as storage. They have eventually rented areas out to other agencies that came in. It is environmentally controlled but they cannot allow human beings to occupy that facility. They have moved their operations into modulars. The current administration building was built in 1954 and has a lot of challenges. Last year, a switch went out and because this electrical switch box was built in 1954, they could not go to the local hardware store and buy a new one. They were fortunate to find a rebuilt one on eBay. This is one of the projects that they have on the books to replace this electrical system. If that fails, there is not a backup system. In summary of what has happened with insufficient funding that they have had over the last few years, roofing, major concerns, high instances of mold because of buildings leaking creating a lot of indoor issues. One of the biggest concerns is employee exposure to mold. A lot of it is a result of leaky roofs. There is also the opportunity for damaged equipment when the roof starts leaking.

<u>Bill Feldmeier:</u> Asked about the option of privatizing or out-sourcing completely on the projects that ADOT or MDV has the capacity to do?

<u>John Nichols:</u> Not all of the services in the MDV offices have been transferred over to the private sector. There are still a large number of services that still have to be conducted by the state that third parties do not provide, such as driver testing. He does not have all the details, MDV would have to speak on it. Only a portion of the functionality of the MDV office can be privatized at this time.

<u>Bill Feldmeier:</u> Commented about license plates, which are privatized services, and asked about looking at a structure that would house only the portions that could not be privatized.

<u>John Nichols:</u> Explained that in many areas of the state there is no interest by a private party, so the state has to provide that service.

<u>Bill Feldmeier:</u> Mentioned two different private providers in the Prescott area. He was just in one of of the third party facilities last week and it was quick and efficient.

<u>John Nichols:</u> Usually in the heavily populated areas, they have very little difficulty getting the private entities to join. They have tried hard try to get people to take them.

<u>Felipe Zubia:</u> From the funding perspective on repairs, he mentioned that they leased the older building out for a storage spaces. Does the money that they get from that go into the general funding or does it come back.

John Nichols: It comes back.

4 Page 21 of 201

<u>Felipe Zubia:</u> Would that same hold true for leases of property like wireless towers that are out there, does that come back to the funding with the sales of that property. We are then able to keep and use that money for repair maintenance?

<u>John McGee:</u> Any of the revenues from the sales of property or towers, those do come back into the state highway fund and are available for projects. On average, they generally estimate somewhere around \$10M a year on those types of funds that come back; so it is not a lot.

<u>Felipe Zubia:</u> Those are just funds that they get from people coming to them and leasing property or buying property. Has there ever been given any thought of actively going out there and marking it as business land to general revenue as property sales?

<u>John McGee:</u> Yes. They have actually recently gone through a fairly extensive (inaudible)

<u>Steve Christy:</u> He saw an interesting piece on the news the other night, about the Georgia Department of Transportation. They sold a lot of advertising to some major firms and corporations on their transportation buildings and equipment. Maybe something of this nature in the new times lived in, economically that this might be some kind of a means to upgrading our facilities or equipment.

<u>John Nichols:</u> They have actually stored that possibility and the legislature did pass some law that allowed them to do this but however, right now the statute restricts it to public service announcements. There are not a lot of public service people willing to pay a lot of money to put a bumper sticker on our vehicles.

<u>Steve Christy:</u> It was on NBC and stated that Georgia Department of Transportation actually accrued them huge amounts of money and he understands the legislative restrictions but maybe this is something that ADOT may see as a worthwhile endeavor.

John McGee: He saw it and it does appear that Georgia is looking at that concept and entering into it pretty aggressively. Mr. Nichols was talking about the rest areas, of course the Board is very familiar with the rest areas and the issues they have there. They do have a certain amount of legislative authority to do some of that sort of thing at the rest areas and through the P3 program; they have been looking at some of those options. They have had some people come in and talk to them about potentially operating some of those rest area facilities and they are saying that the way that they would do it would be to generate revenue through advertisements. There are FHWA allowances that do allow for such advertising of the rest areas as long as it is not visible to the freeway. They are looking at those and are in discussion with people in looking at every way of bringing in additional revenue.

Steve Christy: This might be another area that they could coordinate activities.

John McGee: They are very aware of that and the P3 office is looking at those kinds of opportunities.

ITEM 2: Aviation Board Policy – Jennifer Toth

In 2003, the Board in working with ADOT redrafted the majority of the Board Policies to be less detailed and more broad policy statements except in one case and that is the Aviation Policies. They are really very detail oriented and more operating procedures type of situation. For the past two years

5 Page 22 of 201

the staff has been working with an industry committee to update those and existing aviation policies and try to create a more unto operation type of procedures. Their recommendation is to continue to work with the industry and to move these existing Board policies into operating procedures and then incorporate the broad aviation policy statement into the other existing Board policy statements. In meeting with some of the industry representatives, they have outlined a schedule that leads to presenting the revised policy statements and the operating procedures to the Board by June of next year in a Study Session and then hopefully for adoption in the July timeframe. This really allows them to continue that dialogue for the industry to comment on those operating procedure revisions and also in terms of how we structure some of the additions into the other Board policies to create those aviation policies. This is going to be a very brief presentation and they wanted to make sure that the Board was aware that they are continuing forward with the aviation industry in moving towards broad policy statements and moving the existing Board policy statements into a procedures manual.

<u>Chairman Montoya:</u> Are other states doing the same thing, are their policies more in line with what we are doing or are they inline with the older policies?

<u>Jennifer Toth:</u> She would have to take a look at other states, but believes it is a general trend. She states that from what she has seen and not by any means of comprehensive analysis, the commission policies are mainly broad policy statements instead of operating procedures.

<u>Steve Christy:</u> He is a member of the Tucson Airport Authority. What should he relay to them should this subject come up before they have the study session and then move for adoption of the policies?

Jennifer Toth: In terms of the Tucson Airport Authority, two of the staff members are a part of the committee that she just discussed. They actually have a draft copy of that culmination over the last two years and have been involved with this throughout this process. They have been working with the Arizona Airports Association, they are very much aware of the direction that they are headed. They will be presenting to their general membership and soliciting comments back on those operating procedures and the Division has just been in touch with Ms. Howard and the AOPA, the Pilots Association in order to also get comments back from the Pilots Association. Definitely she would hope that anyone within the aviation community would not be broad-sided by that.

<u>Steve Christy:</u> It does seem that at this particular point that she is getting a full wide range of input from everyone rather than strictly ADOT.

Jennifer Toth: It has been over the past two years that this committee has been working together.

John McGee: In 2003, the Board working with MPD went through and revamped all of the Board policies. This was an effort made over the course of several years. The idea was to move away from the mix of Board policies, some very detailed, and some very general. They were not together in one place and so there was an effort with some information by the Board that the policies should be just that. They should be relatively short policy statements on how the Board views the worls with respect to all kinds of topics and responsibilities. It ended up being a very good effort and very good policy document that the Board has all seen. One area that did not get included in that document because of organizational nature at the time, was an update of the aviation policies. This document has all the other Board policies combined. This is an attempt to sort of bring the aviation policies into a similar format and then essentially develop this or something close to this for standard operating procedures. They are recommending that probably every 10 years or so that the Board sits down and maybe go

6 Page 23 of 201

through that exercise and look at their policies and maybe set up a little subcommittee. It has been about 7 years since they have done that.

ITEM 3: Tombstone Crosswalk - Bill Harmon, Safford District Engineer

The City of Tombstone requested that ADOT construct or install painted crosswalks on SR 80 which is mostly known as Fremont Street. The city has known that several times in the past ADOT may not install crosswalks unless they are warranted in a city that claimed an accident history where they saw a little history. In looking at the background in the last 10 years, they have performed three studies and none of those studies indicated that a crosswalk was warranted at any location on SR 80. Now they are sensitive to the concerns expressed by city officials. In 2007, they did a pavement preservation project on SR 80 and we repainted the striping to change the four lane divided highway to a three lane section that provided a three way in each direction and a center left turn lane. That helped a great deal to slow traffic down. Just recently in 2007, the city was awarded an enhancement project to do some streetscape portions, boardwalks, and sidewalks along SR 80. In August 2008, they started scoping and it was determined that what they need to do is actually make the highway narrower to make more room for pedestrian facilities such as sidewalks, boardwalks. With the room that they gained when they went from a four lane section to a three lane section, they would use that room by the side of the curb line and pull through the center line and use that for the sidewalks. We asked the city to poll businesses about their on street parking. The city contacted all the property owners to ask about if they would be willing to give up on street parking on Fremont Street SR 80 and the city provided the results of that and not a complete consensus but a very strong consensus that business owners or property owners were willing to give up on street parking. In February 2009, they issued an initial project assessment which is the scope of work and they started the process of refining that scope of work and then last fall about a year ago, an elderly couple was struck down fatally by a truck around dusk. Last November, the city engaged in a very detailed lengthy safety study that would result in information that could be used to garner the federal safety funds through the HSIT program. They started out with the United Civil group consultant who did that study. They took information about speeds, illumination, site distance, watched where people park, watched where people went to; like the motel. In February, the city marshal provided us an accident history. That accident history had not been forthcoming until they really pushed the city. The city marshal had provided that accident history and it was substantial amount of history indicating injuries and fatalities that they did not know about. With that in the safety study, they determined that some improvements were in order. They presented a draft of the study with recommendations to the city counsel on March 2nd. Director Halikowski and other staff members met with the Mayor of Tombstone. On April 13th, the city counsel passed the resolution of support for that study. That study was rolling down into short term and interim or longterm improvements. The short term improvements were that they were going to improve the speeding guide signs. They have reduced the speed limit from 35 to 30. They provided information to the city on suggestions on how to improve their lighting systems. They have suggested short term improvements to add some lighting to brighten up the dark spots, to remove on street parking, and to better manage the special events. The community of Tombstone is less than 2,000 people. Because of its historic notability, they hold special events and some weekends have nearly 100,000 people. They talked to the city about managing those events better.

Long term improvements suggested would be to make the highway narrower and provide room for sidewalks, providing lighting system that would be consistent through the highway, and to add landscaping to guide people toward intersections where we could consider crosswalks. One of the problems is jaywalking. That study indicated that even with fatalities and injuries, crosswalks are still

7 Page 24 of 201

not warranted because people are using the whole street as a crosswalk. They determined this past summer is that the enhancement project and the new safety project could be combined since they are in the same project limits, same route. This would be combining several issues both federally funded. This past month, the team met with representatives of the State Historic Preservation office for a consultation to advance the scoping efforts and its combined projects. They have essentially delivered on the short term goals. ADOT has removed the on street parking and posted signs, reduced the speed limit and provided information to the city of the things that they need to do. They are revising the scoping document right now to combine the enhancement project and the safety project. The scope would be to make the highway narrower to make room for the sidewalks. They will provide sidewalks, boardwalks, and porches consistent historically for the community, install a lighting system and add landscaping to discourage mid-walk crosses. They expect to advertise late next year and construction will probably take most of the fall the following year. Right now, what the told the city officials is that after all these improvements they are planning on and what they anticipate is that pedestrians will be discouraged from walking in the rose bushes and trees that will wind with the highway and will be a future goal towards the intersections. At that time, they said there could be warrants for crosswalks. They will conduct that study after construction enhancement; ADOT will install it and maintain the process.

<u>Bill Feldmeier:</u> Any discussions about them taking the road back.

<u>Bill Harmon:</u> Yes and no. On the same night that the city counsel passed a resolution of support from the recommendations of the study, they also passed a resolution asking ADOT to evaluate an alternate alignment to actually move the highway towards the fringes of the city. More concerns about where the highway is right now is the trucks running through that narrow right of way surrounded by a lot of historic structures, all of which are adobe and concerns that the vibrations of big trucks slowly shaking those buildings down and accelerating the deterioration which is happening anyway. They are not talking about making a bypass.

<u>Felipe Zubia</u>: Regarding the general overall approach to situations like dealing with the process and working with the community and dealing with those design concepts, do they do that on their own or do they come back and work with the department staff? And how does the relationship work in that sense?

<u>Bill Harmon:</u> When a local agency applies for an enhancement project, that particular district works very closely with the community to button down the scope of work that makes sense, and the application to help with the cost estimate. They are really partners in that effort, not only for a particular project but are encouraging the communities.

<u>Felipe Zubia</u>: As he understands, the relationship and partnership with the community is great and they have been doing a great job with that. He is talking more specifically with the planning aspects.

<u>Jennifer Toth</u>: Bill mentioned the part of the extent of the planning assistance for rural areas. They do have a very successful program that has just been implemented about 2 years ago. They have been awarded \$4.5M worth of grants for exactly that, to develop a small area transportation study dependent upon that particular community. It could range from working at their street network to looking at pedestrian abilities. They have recently done a Cochise County transportation study for the whole county and then Tombstone either was awarded the grant or has resent the application to look at what is in the transportation system and how is that developed through that particular instance. Their staff is

8 Page 25 of 201

working very closely with MPD, Scott Omer's planning department and worked very closely with that community that applied for that grant to develop the scope of work and develop the plan that is implemented. In addition, they are working with the COGs, which in that area would be SEAGO.

<u>Felipe Zubia</u>: He knows that they are making great strides in building up the department for the past several years which has been very successful and he knows it does not happen overnight but at some point does it make sense to start looking at some point how they are interfacing with the communities at a more detailed level of design and where they need to improve with that as well. He sees this as becoming a recurring issue in the future in the Sedona area and Tombstone now. It is going to start happening in the rim country. All the rural communities are looking at tourist dollars. When that starts happening, what happens with all those facilities that are along state highways, we will see more instances with this. The second part of that is, is there a way to come up with a policy or standard to get in front of these issues prior to them coming to fatality issues.

<u>Jennifer Toth</u>: Jennifer and Floyd have been working together and discussing some of the same issues such as the functionality and what can they do with the department to help with those overlaps and to work in partnership in describing what will be addressed with the problems that they see.

<u>Floyd Roehrich</u>: The first question he asked about was the efforts to coordinate consistently with the local governments during these technical evaluation phases and things like that.

<u>Felipe Zubia</u>: More specifically that they are on staff either at the DE level or at the district level or at the state level, those planning design professionals that interface directly with the local communities.

Floyd Roehrich: Yes, this is an ongoing improvement program for us. A couple years ago a development engineer position was created to work with their district engineers. Every district right now is developing a position and they can see that he is working on it. The intent would be that this person would be the person who would lead those coordination efforts between what they are seeing locally, and communicate back to the district engineer and to the locals. The goal is to develop that into a development engineer position and an actual position that would do that. Dallas Hammit, the Deputy State Engineer for Operations has been holding meetings with district engineers and development engineers and started talking about some of these issues and the access management control issues, some of the technical issues, the grant conditions for enhancement, and other programs as well as the planning element, Jennifer was talking about, as they have tried to integrate more of an earlier planning mechanism that the districts can help with. They are taking strides to better this, formulate and approach towards how to put people in place to do that but they are not quite there yet. They are still building up the team and building up the working knowledge and the coordination with Jennifer's group as well as the team out in the field. The goal is exactly what the Board says to make sure that we have a comprehensive communicated conduit between the locals through the districts on into the appropriate management team at ADOT.

<u>Felipe Zubia</u>: At some point, he thinks it would be somewhat constructive to look at the overall state and look at the potential problem areas where these issues may come up like for instances the Pine, Strawberry and other areas in the state that are like that.

<u>Floyd Roehrich</u>: He thinks that what would help in that arena is that Jennifer has led the bqAZ and now the long range plan. Looking at the locals to have comprehensive reviews from them as well. What he is doing on a statewide basis, really needs to be fed from the bottom up on locals and what he

9 Page 26 of 201

thinks they are probably running into a gap in there is that a lot of locals are not prepared to look comprehensively where they want to go over the course of the next 20 years. The division that Jennifer is trying to build has lacked a little bit in that area. He definitely thinks that there is a need to improve but it is going to take a lot of work to help the locals.

<u>Jennifer Toth</u>: That is exactly that they are trying to fill with part of the grants, getting the locals up to the same level.

<u>Scott Omer</u>: They also have regional planners assigned to each COG and MPO region, to interface it with the locals. .

Felipe Zubia: Overall, they are doing a great job and he noticed that it does not happen overnight but they are doing well with their finest at work out there. They will get there.

ITEM 4: SR92 – Sierra Vista Medians – Bill Harmon, Safford District Engineer

The City of Sierra Vista median project is a similar format The city has asked for a raised median at SR92 in particular between Canyon de Flores and Glenn Rd.. The city, for the last couple of decades has been pretty aggressive in their safety program to improve or to mitigate left turn accidents, not only on the State Route but to under key local routes as well. ADOT has been working with the city to develop a program that is funded primarily with the federal safety money to put in these raised medians. The business owners on the east side expressed not wanting the raised median. Cochise County wanted to delay the construction or mitigate the effects to the raised median. The city has actually pursued a program to install raised medians on the State Routes. On this location, the city is on the west side of the highway and the Cochise County jurisdiction is on the east side. The city for many years has had a strong program of access management. Cochise County is really not so much and a lot of the access points and businesses are in direct access to the highway on the county side. November 2005, they completed a safety study of crash history and potential mitigations. At that time, both city and the county passed resolutions of support for the findings of this study which recommended a raised median. In fall of 2007, they did some additional outreach for a design concept report and separate those two notions here that the raised median issue is a portion of the scope of work that will be described in the design concept report. The design concept report is a major undertaking to improve the SR 92 corridor in Sierra Vista to upgrade it from a 5 lane highway to 3 lanes in each direction with a raised median. They did a lot of public involvement effort and at that time they did not receive any indication at all about concerns with the raised median. In fall 2009, about a year ago, they issued a scoping letter that described a raised median project between Canyon de Flores and Glenn / Kachina with some simple improvements at those two intersections. In December 2009, they received a lot of negative responses from landowners on the east side. In January, the county officials asked if they could delay the project. On February 19th, this year, we received a petition against the median that had 1,200 signatures. March 8th, this year, they had a public meeting in the City of Sierra Vista and the city participated in that public meeting and the city openly endorsed the raised median and pledged to help. It even went as far as offering to help construct some connecting routes parallel to SR 92 to provide some relief to the subdivision at Golden Acres which connects to SR 92.

Steve Christy: He asks to pardon his interruption but he has to leave the Study Session.

10 Page 27 of 201

Bobbie Lundstrom: She is also going to have to leave the Study Session

<u>Bill Harmon</u>: ADOT retained a consultant in August to help evaluate the several suggestions that we received. Most of the people who attended that meeting were members of the public who expressed concerns that were opposed to the raised median. Also at this time, they are transitioning from state funding to federal funding for part of the consultant work which slowed things down a little bit but they are back on track. The consultant will evaluate the many suggestions that they received and coevaluate these suggestions with the city, the county in regard to the suggestions from ADOT staff and the public. They are planning for another public meeting either in December or January to do a return report to the public. What they are going to present is that they need the raised median. They still have an accident history that they need to act on but they want to show the public what mitigations they will consider. Right now it is his best guess is that they will advertise for this project this coming summer and complete the construction by the fall or the spring.

<u>Felipe Zubia</u>: There are areas where ADOT is going to need to look at pedestrian solutions and areas where ADOT needs to maintain integrity of access management. He is very familiar with the area and this is an area that he thinks needs access to funding so that they do not create problems in the small rural communities. He asked if it was a timing issue with Cochise County.

<u>Bill Harmon</u>: Cochise County staff and elected officials have indicated that they realize that the area is growing and it is just a matter of time before they expect to see raised medians constructed. At the same time, they are sensitive to their constituents and concerns and being at the intersections. That is why the county wants to delay a little bit which in fact is what happened because of this whole process. They have won a short term reprieve with this delay and they expect that there will be some constructive mitigation, whether it is the northbound or some other feature that can be done to help offset the raised medians.

<u>Bill Feldmeier</u>: Asked if the right way is split between the city and the county or does the city have the right way all the way to the county side.

<u>Scott Dewey</u>: That is right. Part of the businesses are on the east side of the highway and the city. There are some large (inaudible) that go from east side to west side across the (inaudible). As Bill mentioned, the city has been trying for a decade to provide access to all in this intersection. This is primarily affecting businesses.

<u>Bill Feldmeier</u>: The businesses are primarily on the east side in the county's jurisdiction. Are they pursuing annexing?

<u>Scott Dewey</u>: The city is not actually pursuing annexing those.

<u>Bill Feldmeier</u>: Then the same question as before, are there any discussions about getting this highway, once it is completed, back to the county?

Bill Harmon: He really does not expect that.

ITEM 5: Funding prospects for FY 2012 – 2016 Highway Construction Program – Scott Omer, Director of Planning and Programming

11 Page 28 of 201

John Fink: Gave an overview of where he sees them going for the fifth year program. This puts into context where they are at with current HURF revenues by category showing what year they have to go back to the point in time where the revenue put in that category was lower than it was for FY 2010. For gas tax and used fuel tax, they have to go back to 2003 to find revenues for that category at a lower level. Motor carrier and registration fees, they have to go back to 2004. Vehicle license tax only has to go back to 2005 that looks a little better however from previous discussion at Board Meetings, they have not hit bottom with vehicle license tax, so he is expecting that this will continue to decline some more and they could easily drop back to 2004 levels or even 2003 levels with that category. To put in context where the 2011 forecast currently is for HURF revenues versus where it was just one year ago when they did the official forecast. The official forecast in September 2009, HURF revenues were projected to be about \$1.26B. Current forecast, the planning forecast that they are using this year is about \$1.21B. That is a net change of \$59M reduction of anticipated revenues. If that is split out by ADOT discretionary portion, the controlled access in the cities and counties portion, the ADOT discretionary forecast would be down by about \$25M. Funding levels for 2016, shows the official forecast developed in each of the last four years going back to 2006 and the forecast for 2016 revenues in that forecast. In September 2006, they were forecasting HURF revenues of about \$2.16B. In September 2007, they were still at about \$2.14B. By the time they got to September 2008, the forecast for 2016 revenues had dropped to \$1.93B. By September 2009, it had dropped to \$1.52B which was a net change of \$642M. Looking at funding levels for 2016, he recognized that September 2009's forecast was probably high. They have not completed the official forecast yet so they do not have a new number to work with. He sat down with his staff and came up with what they think is a reasonable forecast for 2016, recognizing that when they do get the results from the official forecast that it could change from that number and he labeled it as a wrap forecast which is down to \$1.42B which is a net change of \$737M from September 2006. Based on the 2011 forecast and the 2016 forecast, that would represent a compound annual growth rate of about 3.4%. His feeling is that this is probably not bad although reasonable. It may actually be a little high because they do not know what the coming and goings will be over the next couple of years. This puts it all into context.

They took the \$1.42B number and used that to develop a funding estimate for FY 2016. The estimate of state highway discretionary funds based on the \$1.42B would be about \$583M. There are other miscellaneous revenues that get added into that for a total of about \$608M of state revenues available. One big change for many of the prior funding estimates is the line that is labeled HURF bond proceeds which show 0 for that based on the declines in revenues and where they are at with coverage ratios and current debt service, he does not believe there is going to be any HURF capacity by the time of 2016, so those numbers are included in this estimate. From that \$608M, they would then deduct the operating program estimate for land, buildings, and improvements, estimate for DPS, estimate for debt service, which totals about \$578M and that leaves about \$30M of net state funds available. To that he has added an estimate of federal funds recognizing that an estimate of federal funds in 2016 is highly uncertain. Not only is that beyond the extension of SAFETEA-LU, this would be beyond the extension He does not have a good feeling in terms of what that number should be. This is something to try and be very conservative with and just assume that the relatively nominal growth in federal funds over the next several years. That totals about \$631M after subtracting out debt service, they are left with about \$613M so the total estimate including state and federal funds is about \$643M and deduct \$20M for inflation adjustment which left about \$623M. Based on that number he is recommending a program left with about \$600M for FY2016. He recognizes that they will be continuing to take a number of looks at this over the next several months. Take a hard look starting in January and then as they get closer to adoption of the final program, that number could change. It could go up or down depending on where they end up. Hopefully in the next couple of months he will have a little better

12 Page 29 of 201

idea of where things are going. By then they will have the new forecast developed. They may see although not really expecting it but they may see some movement of congress on federal funding. They may have a better idea of whether the state looked at the situations and see what the ramifications of that may be for DPS funding in the future. He is trying to be fairly conservative right now based on the local uncertainty that comes with that.

Scott Omer: They have \$600M available to the program and in FY 2016; they have about \$397M set aside for subprograms. That is barely consistent with the FY 2010 number. There are some additions to it off the top amounts that they have reached that takes the number up. The off the top amount of \$57.274M actually are amounts approved by the resource allocation committee in four different categories. There is a performance base category, an overhead and operating category, regulatory enforcement category, port of entry support category. Those make up the \$57M. As the planning division, they have a technical advisory committee that assists them in coming up with the subprogram amounts that are available for spending. This technical advisor committee consists of ITD and MPD staff. They actually have two district engineers. MPD staff as well. They have a total of 6 people that helped them come up with them. They tried to maintain the subprogram fairly well from what it was in the previous years. Without available funds to increase, they did not see the increase in subprograms would do any good. After they take the off the top amounts of \$57M, they have about \$340M available for spending in the subprograms. As this is distributed across, the total now with funding is \$542M and \$340M available for the subprograms. They have about \$164M set aside for the MAG region projects, \$37M set aside for the PAG region for major projects and that only leaves \$537K for major projects in greater Arizona. The subprogram has about \$36M in the MAG region, \$32M with PAG region, and \$270M in the greater Arizona region. The percentages 10.74%, 9.67%, and 7% are actually a three year rolling average. They tracked the amount of what is spent in each region on a yearly basis and that is the average over the last three years. They try to maintain those consistently. Lastly, the total amount available in each region \$200M, \$270M, and \$271M is consistent with the casts in maintaining the 37%, 13%, and 50%. Those are what they have set aside as the draft 2016 regional distribution and that is what they have today with not having much to work with.

John McGee: Last year at this time for FY 2015, they were projecting \$100M and the amount that they had to budget was \$700M. That has dropped down to \$600M. The \$700M level using the same level of subprograms and what they have done is that they have assumed with 2016 the same level of subprograms as 2015. Obviously that is a decision of the Board and determines how much is going to go in the subprogram. For now they have assumed no increase or decrease in subprogram levels. Last year it was \$700M at roughly \$100M more in the program. Greater Arizona gets 50% of that \$700M so by the time it is broken down into second level of the program they have about \$40 - \$50M roughly of funding left for major projects. This year being \$100M less, keeping the subprogram levels constant in greater Arizona means that there is essentially no money for major projects. They look at this 2-3times during the year. So there could be some changes on the horizon. He also says that they have been predicting for several years now that given the state of transportation revenues, state transportation revenues in particular, greater Arizona, they were getting to the point of a maintenance budget in 13 other counties. He is not saying they do not spend money in the 13 other counties, they spend roughly \$270B but the majority of that is going to be payement and bridge preservation, money for small district projects. If the Board approves a subprogram level as the same level for 2015, there will be no money left for any major capacity enhancement projects in greater Arizona. He has been sounding that alarm for about 2-3 years. Since this is the first year that they have really had this condition or appears that they have this condition, they briefed the RAAC yesterday. They are aware

13 Page 30 of 201

of the numbers. They felt that they wanted to bring them to the Board and let them know what this is looking like. Over the course of the next 2-3 months they will go through and put together the recommendations for the tentative program and let the Board know what to think about and what direction they might want to go with respect to 2016.

<u>Felipe Zubia</u>: Trying to get ahead of what disaster may befall us, there is nothing that they can do about the amount of money that they have here in the short term meeting. Have they looked at any sort of emergency preparedness or any sort of disaster response with how they would reallocate money if a major disaster occurred. Maybe they should look at a Board policy whereby they have something in place so when they do come across that, they already know exactly where the money is coming from and how do deal with it.

John McGee: They do have a very small amount with the state engineer for the subprograms for emergency issues. There is a small amount of money left for that. They also know that in most cases where there is a major emergency on any of ADOT's facilities, those kinds of emergencies that is being talked about in most cases would probably be ultimately eligible for federal. The problem with that program is that the federal program is using 2, 3, and 4 year funding so the state is a part of the funding source before they all were reimbursed by the Federal Government. That is a very valid point. Frankly, if right now something like that were to occur, there is a potential of delaying a bunch of projects to help them to come up with the funds or something like that, they would be a position of having to shift minorities from other projects or other programs to make up for those funds. Right now there is not a lot of flexibility.

Under placement adjustment, they maintain it up until the coming year for a number of reasons. Not the least of which is that they have to cut the program in looking at costs and the process of what the costs are today and the general costs. They have put an adjustment in there so that by the time the 5th year becomes the first year and the second year of the program, they have some ability to build an accurate program and increase some of those costs and that is what the costs are.

<u>Felipe Zubia</u>: There is no money being set aside, so he is not even taking setting aside money for the contingency. He is talking about policy whereby if something major like that happens that it makes sense for one year to have a cast of that report and those percentages. If something like that happens there may be more money that can go in that or more money goes to MAG or Greater Arizona depending on the condition. That is the type of policy that he is talking about rather than having that debate come up in the heat of the moment; it may make sense to look at what certain levels of money would indeed actually be a change in policy that is temporary.

<u>Scott Omer</u>: In 2006 when they projected how much in HURF revenues. This was based upon a conservative estimated growth for a 10 year period. In 2006 when they estimated how much HURF would come in, they estimated about \$2.5B.

Bill Feldmeier: With that understanding, who else is hearing this besides this Board?

<u>John McGee</u>: It is just a message that they need to start getting out to the public. They have been doing this for the past year and any opportunity that Mr. Halikowski or him or Mr. Fink, they keep raising this issue. The problem is that this is symptomatic of every revenue source in the state. 2016 is the period being the first year to renew the 6 year authorization. They are in some uncharted waters

14 Page 31 of 201

and is coming upon those unfortunately. They are being pretty conservative. He would not be surprised if they do not start seeing some decreases in the federal funding.

<u>Felipe Zubia</u>: He requests a formal agenda item for the next meeting. Something to address is that he would not go so far as to creating a subcommittee of the Board, but at least an item that would address an emergency preparedness policy for the Board for a five year budget.

Motion made to adjourn the meeting, in a voice note, motion carries.

Bob Montoya, Chairman State Transportation Board

John S. Halikowski, Director Arizona Department of Transportation

15 Page 32 of 201

MINUTES OF THE ARIZONA DEPARMENT OF TRANSPORTATION PRIORITY PLANNING ADVISORY COMMITTEE 206 S. 17TH AVE., PHOENIX, ARIZONA TRANSPORTATION BOARD ROOM 10:00 A.M., WEDNESDAY, SEPTEMBER 29, 2010

The special meeting of the Priority Planning Advisory Committee (PPAC) was held on September 29, 2010, at 10:00 AM with Chairman Jennifer Toth presiding.

Other committee members were present as follows:

Floyd Roehrich, Lisa Danka in for John Fink, Teri Kennedy in for Mike Normand, Shannon Scutari, Holly Hawkins in for Michael Klein, Scott Omer, Sam Maroufkhani, Robert Samour, and Matt Burdick

1. <u>CALL TO ORDER</u>

A quorum being present, Chairman Jennifer Toth called the Priority Planning Advisory Committee Meeting to order at 10:00 AM.

2. ROLL CALL

Lynn Sugiyama conducted a Roll Call to the committee members all were present except for Stacey Stanton, Roc Arnett, and John Carlson.

3. <u>CALL TO THE AUDIENCE</u>

Chairman Toth conducted a Call to the Audience for any comments and issues to be addressed. There were none.

4. APPROVAL OF MINUTES OF SEPTEMBER 3, 2010

The minutes of the Regular meeting held on September 3, 2010 are printed and placed in the agenda.

Chairman Toth called for a motion to approve minutes of the September 3, 2010 meeting. Floyd Roehrich made the motion to approve minutes. Floyd Roehrich seconded the motion, the motion carried.

5. HIGHWAY CONTINGENCY FUND REPORT

Joan Cameron reported that the highway contingency fund as of September 20, 2010, showed a positive balance of \$9,894,000. Floyd Roehrich thanked everyone for their hard work to use up the obligation funds (closeout funds), and there were no lapsing funds.

6. <u>FY 2011 – 2015 Transportation Facilities Construction Program – Requested Modifications</u>

Eric Prosnier presented Items 6a and 6d.

6 a. ROUTE NO: I-10 @ MP 104.0 Page 29

COUNTY: Maricopa

DISTRICT: Phoenix Construction

SCHEDULE: FY 2011

SECTION: I-10 / 303L TI, Phase I (I-10

Realignment)

TYPE OF WORK: Construct traffic interchange

ADVERTISEMENT DATE: 01/28/2011 PROGRAM AMOUNT: \$251,000,000 PROJECT MANAGER: Eric Prosnier

PROJECT: H713901C, Item # 43311

REQUESTED ACTION: Decrease the construction project

by \$19,300,000 to \$231,700,000

in the FY 2011 Highway

Construction Program. Funds to be returned to the RTP Cash

Flow.

NEW PROGRAM AMOUNT: \$231,700,000

6 b. ROUTE NO: SR 303L @ MP 105.0 Page 30

COUNTY: Maricopa

DISTRICT: Phoenix Construction SCHEDULE: New Project Request

SECTION: Thomas Rd to Camelback Rd.

TYPE OF WORK: Utility relocation

CLEARANCE DATE: May 2011
PROGRAM AMOUNT: New Project
PROJECT MANAGER: Eric Prosnier

PROJECT: H787201U

REQUESTED ACTION: Establish a new utility project for

\$1,500,000 in FY 2011 Highway Construction Program. **Funds are available from the RTP Cash**

Flow.

NEW PROGRAM AMOUNT: \$1,500,000

6 c. ROUTE NO: SR 303L @ MP 107.0 Page 31

COUNTY: Maricopa

DISTRICT: Phoenix Construction SCHEDULE: New Project Request

SECTION: Camelback Rd to Glendale Ave.

TYPE OF WORK: Utility relocation

CLEARANCE DATE: May 2011
PROGRAM AMOUNT: New Project
PROJECT MANAGER: Eric Prosnier

PROJECT: H787301U

REQUESTED ACTION: Establish a new utility project for

\$8,000,000 in FY 2011 Highway Construction Program. **Funds are available from the RTP Cash**

Flow.

NEW PROGRAM AMOUNT: \$8,000,000

6 d. ROUTE NO: SR 303L @ MP 109.0 Page 32

COUNTY: Maricopa

DISTRICT: Phoenix Construction SCHEDULE: New Project Request

SECTION: Glendale Ave to Peoria Ave.

TYPE OF WORK: Utility relocation CLEARANCE DATE: October 2011 PROGRAM AMOUNT: New Project PROJECT MANAGER: Eric Prosnier

PROJECT: H787401U

REQUESTED ACTION: Establish a new utility project for

\$9,800,000 in FY 2011 highway construction program. Funds are available from the RTP Cash

Flow.

NEW PROGRAM AMOUNT: \$9,800,000

Chairman Toth called for a motion to approve Items 6a to 6d. Robert Samour made the motion to approve Items 6a to 6d. Floyd Roehrich seconded the motion, the motion will be pending upon approval at the MAG Regional Council meeting scheduled for October 27, 2010.

Yumi Shapiro presented Item 6e.

6 e. ROUTE NO: I-10 @ MP 52.0 Page 33

COUNTY: Yuma DISTRICT: Yuma SCHEDULE: FY 2011

SECTION: Bouse Wash Rest Area - Gas Line Rd

TYPE OF WORK: Pavement preservation

ADVERTISEMENT DATE: 01/01/2011 PROGRAM AMOUNT: \$9,207,000 PROJECT MANAGER: Yumi Shapiro

PROJECT: H751101C, Item # 16411

REQUESTED ACTION: Increase the project budget by

\$2,093,000 to \$11,300,000 in the FY 2011 Highway Construction Program. **Funding sources are**

listed below.

 FY 2011 District Minor Fund #73311
 \$ 100,000

 FY 2011 Pavement Preservation Fund #72511
 \$ 1,993,000

 NEW PROJECT PROGRAM
 \$11,300,000

AMOUNT:

Chairman Toth called for a motion to approve Item 6e. Floyd Roehrich made the motion to approve Item 6e. Sam Maroufkhani seconded the motion, the motion carried.

Mohamed Youssef presented Item 6f.

6 f. ROUTE NO: US 180 @ MP 216.0 Page 35

COUNTY: Coconino DISTRICT: Flagstaff

SCHEDULE: New Project Request SECTION: US 180 at Forest Ave TYPE OF WORK: Intersection improvements

ADVERTISEMENT DATE: 01/15/2011
PROGRAM AMOUNT: New Project
PROJECT MANAGER: Hasina Luna

PROJECT: HX17101C

REQUESTED ACTION: Establish a new project in the FY 2011 Highway Construction

Program for \$251,000. Funds are available from the FY 2011 Traffic Signals Fund #71211.

NEW PROGRAM AMOUNT: \$ 251,000

Chairman Toth called for a motion to approve Item 6f. Floyd Roehrich made the motion to approve Item 6f. Lisa Danka seconded the motion, the motion carried.

- 7. Next regular scheduled meeting of the Priority Planning Advisory committee (PPAC). Times and dates of meetings could vary and will be announced at the time of agenda distribution.
 - November 3, 2010 10:00 AM Wed.
 - December 1, 2010 10:00 AM Wed.
 - January 5, 2011 10:00 AM Wed.
 - February 2, 2011 10:00 AM Wed.
 - March 2, 2011 10:00 AM Wed.
 - March 30, 2011 10:00 AM Wed.
 - May 4, 2011 10:00 AM Wed.
 - June 1, 2011 10:00 AM Wed.
 - June 29, 2011 10:00 AM Wed.
 - August 3, 2011 10:00 AM Wed.
 - August 31, 2011 10:00 AM Wed.
 - October 5, 2011 10:00 AM Wed.
 - November 2, 2011 10:00 AM Wed.
 - November 30, 2011 10:00 AM Wed.

WEB LINKS

Priority Programming

http://www.azdot.gov/MPD/Priority_Programming/Index.asp *PPAC*:

http://www.azdot.gov/MPD/Priority_Programming/PPAC/Index.asp

8. Adjourn Priority Planning Advisory Committee (PPAC) Meeting

Chairman Toth called for the motion to adjourn the meeting at 10:09 AM. Floyd Roehrich made the motion to adjourn. Scott Omer seconded the motion.

Meeting adjourned.

FY 2011 Highway Program Monitoring Report

YTD Total Transportation Facilities Construction Program Summary (Dollars in Thousands)

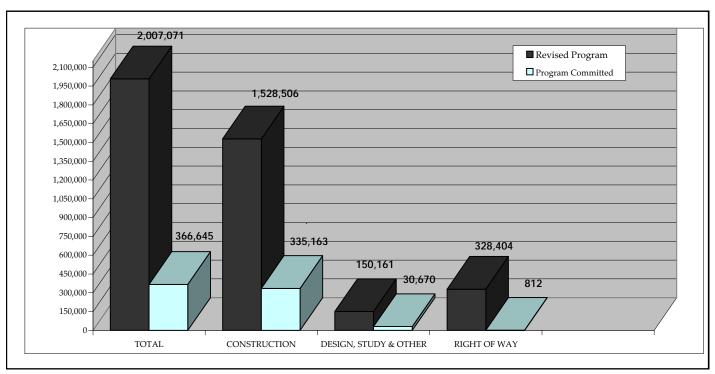
Program Data October 25, 2010 Priority Planning Advisory Committee

November 3, 2010

Program Data	Program Data Planned		Program Co	ommitted (4)	Actual	Committed
Category	Program	Program (1)	Amount	%	Committed (4)	Variance
Statewide (2)						
Construction	581,540	1,012,437	298,118	29.45%	287,424	10,694
Design & Study	38,795	64,118	5,654	8.82%	5,654	0
Right-of-Way	15,300	15,300	684	4.47%	684	0
Other (3)	28,924	42,365	4,088	9.65%	4,088	0
State Total	664,559	1,134,220	308,544	27.20%	297,850	10,694
Regional Transportation	n Plan					
Construction	479,220	516,069	37,045	7.18%	37,045	0
Design & Study	24,837	28,784	9,527	33.10%	9,527	0
Right-of-Way	313,100	313,104	128	0.04%	128	0
Other (3)	14,594	14,894	11,401	76.55%	11,401	0
RTP Total	831,751	872,851	58,101	6.66%	58,101	0
Program Total	1,496,310	2,007,071	366,645	18.27%	355,951	10,694

Notes: (1) Revised program includes Board approved program changes.

- (2) Includes PAG Program.
- (3) "Other" category includes subprograms such as training, public information, recreational trails program, risk management indemnification and hazardous material removal.
- (4) Program Committed represents dollars programmed; Actual Committed represents dollars advertised or actual dollars awarded, except for Right-of-Way. Right-of-Way Program Committed and Actual Committed are actual cash expended.



FY 2011 Highway Program Monitoring Report

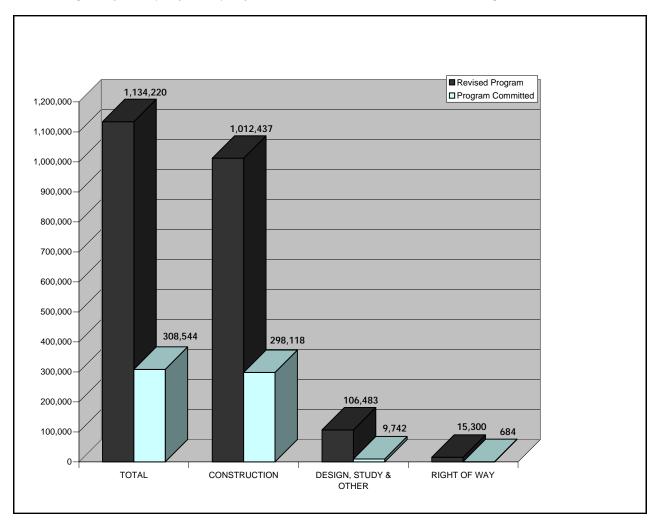
YTD Total Transportation Facilities Construction Program Summary (Dollars in Thousands)

Program Data October 25, 2010 Priority Planning Advisory Committee November 3, 2010

Program Data	Planned	Revised	Program Committed (4)		Actual	Committed
Category	Program	Program (1)	Amount	%	Committed (4)	Variance
Statewide (2)						
Construction	581,540	1,012,437	298,118	29.45%	287,424	10,694
Design & Study	38,795	64,118	5,654	8.82%	5,654	0
Right-of-Way	15,300	15,300	684	4.47%	684	0
Other (3)	28,924	42,365	4,088	9.65%	4,088	0
Total (2)	664,559	1,134,220	308,544	27.20%	297,850	10,694

Notes: (1) Revised program includes Board approved program changes.

- (2) Includes PAG Program.
- (3) "Other" category includes subprograms such as training, public information, recreational trails program, risk management indemnification and hazardous material removal.
- (4) Program Committed represents dollars programmed; Actual Committed represents dollars advertised or actual dollars awarded, except for Right-of-Way. Right-of-Way Program Committed and Actual Committed are actual cash expended.



FY 2011 Highway Program Monitoring Report

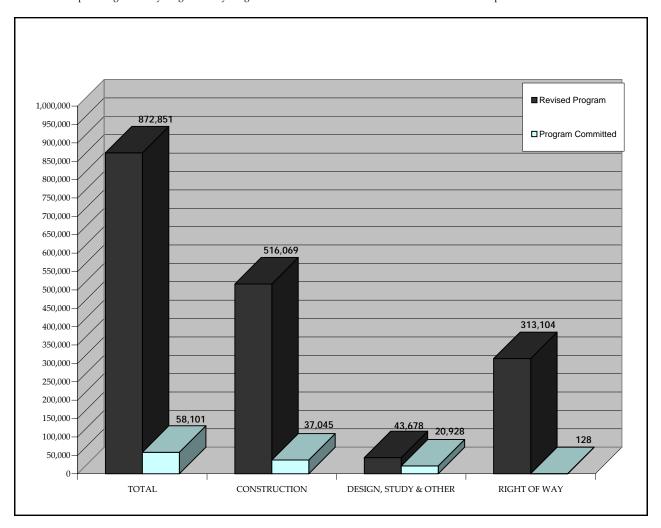
YTD Total Transportation Facilities Construction Program Summary (Dollars in Thousands)

Program Data October 25, 2010 Priority Planning Advisory Committee November 3, 2010

Program Data	Planned	Revised	Program Committed (3)		Actual	Committed
Category	Program	Program (1)	Amount	%	Committed (3)	Variance
Regional Transportatio	n Plan					
Construction	479,220	516,069	37,045	7.18%	37,045	0
Design & Study	24,837	28,784	9,527	33.10%	9,527	0
Right-of-Way	313,100	313,104	128	0.04%	128	0
Other (2)	14,594	14,894	11,401	76.55%	11,401	0
Total	831,751	872,851	58,101	6.66%	58,101	0

Notes: (1) Revised program includes Board approved program changes.

- (2) "Other" category includes subprograms such as training, public information, recreational trails program, risk management and hazardous material removal.
- (3) Program Committed represents dollars programmed; Actual Committed represents dollars advertised or actual dollars awarded, except for Right-of-Way. Right-of-Way Program Committed and Actual Committed are actual cash expended.



FY 2011 Highway Program Monitoring Report

YTD Total Transportion Facilities Construction Program Summary (Dollars in Thousands)

Construction Projects Awarded

Priority Planning Advisory Committee

		- casa	Awarded		1 Hority 1 Iain		y Committee
Octo	ber 2	5, 2010				Nove	ember 3, 2010
							Program
							(Over)
					Program	Award	Under
Rt	MP	Tracs #	Project Location	Work Description	Amount	Amount	Award
191	374	H681901C	JCT I - 40 TO MP 385	Pavement Preservation (a)	6,600	5,001	1,599
			Total Pavement Preservation		6,600	5,001	1,599
40	292	H670701C	KEAMS CANYON TI OP EB 903 & 904	System Preservation - Bridge Rehab (b)	2,000	1,611	389
					,	,-	
			Total FY 10 Federal Closeout Projects		2,000	1,611	389
77	70	LI672701 <i>C</i>	ROGER ROAD TO RIVER ROAD	System Enhancement - Other Enhance	700	339	361
17	239			1 -	5,000	4,384	616
			I-17 LITTLE SQUAW CREEK BRIDGES SB	System Preservation - Bridge Replacemen	·		
10	17		QUARTZSITE TI	Pavement Preservation - Restore/Rehab/R	650	405	245
17	195		I-17 @ 19TH, 15TH, 11TH & 7TH	System Preservation - Restore/Rehab/Rest	1,650	810	840
260	349		SR 260 AT MP 349.7 IN PINETOP	System Preservation - Restore/Rehab/Rest	150	122	28
40	280		HUNT ROAD - MCCARROLL TI UPS	Bridge Deck Rehabilitation	500	516	(16)
40	259		MINNETONKA - EAST	System Preservation - Restore/Rehab/Res	3,100	2,650	450
8	3		B-8, CATALINA DR. TO AVE 3E	Pavement Preservation	1,350	1,126	224
160	320		US 60 AT SR 264	Roadway Lighting System	1,874	784	1,090
89	495	H682701C	THE GAP - CEDAR RIDGE TP	Pavement Overlay	10,500	7,421	3,079
60	45	H733501C	US 60 AT VICKSBURG ROAD	Intersection Improvements	2,944	1,821	1,123
95	157	H638001C	SR 95 HOLIDAY HARBOUR	Widening and Drainage Improvements	4,221	2,381	1,840
-	<u> </u>		2:		22 /2-	22	0.00-
			Statewide Projects		32,639	22,759	9,880
				Prior Month Total	0	0	0
1				Year-To-Date Total	32,639	22,759	9,880

Notes:

- (a) Excess Budget placed in 72511
- (b) Excess budget from FY10 Federal Closeout not included in contingency

FY 2011 Highway Program Monitoring Report

Regional Transportation Plan (RTP) Construction Program (Dollars in Thousands)

Program Data October 25, 2010 Priority Planning Advisory Committee November 3, 2010

Octob	er 25,	2010				NOV	ember 3, 2010
							Program
							(Over)
					Program	Award	Under
Rt	MP	Tracs #	Project Location	Work Description	Amount	Amount	Award
	cts Aw		210)400 20000000	,,,,,,,,,,,,,,,,,,,,,,,,,,,,,,,,,,,,,,,			2277022
Oct	137100	l					
Oct							
				Current Month Total	0	0	0
				Prior Month Total	0	0	0
				Year-To-Date Total	0	0	0
	<u> </u>						
						Revised	Prog Amt
					Program	Program	Increase
D.	N CD	т "	D : (I : ('	Morle Description	Amount	Amount	
Rt	MP	Tracs #	Project Location	Work Description	Amount	Amount	(Decrease)
	am Mo	odifications.	Approved				
Oct							
ļ							
			Closeouts [Actual Cost] Under (Over)				
				Current Month Total			0
				Beginning Balance			41,100
				Year-To-Date Total			41,100
				Teal-10-Date 10tal			41,100
						D : 1	D 4 :
					D	Revised	Prog Amt
					Program	Program	Increase
Rt	MP	Tracs #	Project Location	Work Description	Amount	Amount	(Decrease)
Progr	am Mo	odification P	roposed				
Nov							
Į I							
						_	
				Total Program Changes Proposed	0	0	0
ļ				Current Year-To-Date Balance			41,100
				Proposed Year-To-Date Balance			41,100

Notes:

FY 2011 Highway Program Monitoring Report

Statewide Contingency Summary (Dollars in Thousands)

Contingency Subprogram	Jul Actual	Aug Actual	Sept Actual	Oct Actual	Nov	Dec	Jan	Feb	Mar	Apr	May Proposed	Jun	YTD
Entries 2010 Balance Forward	Actual	Actual	5,647	Actual	Froposed	Proposed	Proposed	Froposed	Froposed	Proposed	Froposed	Proposed	5,647
	5,000	5,042	4,247	9,894	19,774	13,110	13,110	13,110	13,110	13,110	13,110	13,110	5,000
Beginning Balance	3,000	3,042	4,247	7,074	17,774	13,110	13,110	13,110	13,110	13,110	13,110	13,110	3,000
Program Changes:													
Budget Authority Changes													
(Federal Aid, PAG, Third													
Party)	0	0	0	0	0	0	0	0	0	0	0	0	0
3,7													
Project Budget Changes	0	0	0	0	(6,664)	0	0	0	0	0	0	0	(6,664)
Changes	0	0	0	0	0	0	0	0	0	0	0	0	0
Total Program Changes	0	0	0	0	(6,664)	0	0	0	0	0	0	0	(6,664)
Project Variances:													
Awards Under (Over)													
Program Budgets	0	0	0	9,880	0	0	0	0	0	0	0	0	9,880
Classauta Tatal Even He dan													
Closeouts - Total Exp Under	42	(70E)	0	0	0	0	0	0	0	0	0	0	(7E2)
(Over) Awards	42	(795)	0	0	0	0	Ü	0	U	0	0	0	(753)
Total Project Variances	42	(795)	0	9,880	0	0	0	0	0	0	0	0	9,127
Total Hoject Vallances	72	(773)	0	7,000	0	0	0	0	0	0	0	0	7,127
Month-End Contingency	5,042	4,247	9,894	19,774	13,110	13,110	13,110	13,110	13,110	13,110	13,110	13,110	13,110

FY 2011 Highway Program Monitoring Report

Statewide Contingency (Program Changes Approved)
(Dollars in Thousands)

Program Modifications

October 25, 2010

Priority Planning Advisory Committee

November 3, 2010

Octor	er 25,	2010					2010
						Revised	
					Program	Program	Increase
Rt	MP	Tracs #	Project Location	Work Description	Amount	Amount	(Decrease)
Budg	et Autl	hority Changes	5:	1			
Ü							
_	I _	l					
Progr	am Bu ∎	dget Changes:	•				
Total	Projec	t Budget Chang	ges				0
0.1							
Subp	rogram I	n Budget Chang	ges:				
							0
							0
							_
Total	Subpr	ogram Budget	Changes				0
Tatal]]	se (Decrease)					0
Total	Increa	se (Decrease)					U
Proje	t Vari	ances:					
,							
				Awards Under (Over) Program Budge	ets		9,880
				Closeouts [Actual Cost] Under			0
				(Over) Project Awards			
				Total Project Variances			9,880
				Total I Toject variances			7,000
				Current Month Total			9,880
				Beginning Balance			9,894
				Year-To-Date Balance			19,774
		Notes:		Tear To Date Datance			17,111

Notes:

FY 2011 Highway Program Monitoring Report

Statewide Contingency (Program Changes Proposed) (Dollars in Thousands)

Program Modifications

Priority Planning Advisory Committee

Octob	er 25,	2010				Nov	ember 3, 2010
Rt	MP	Tracs #	Project Location	Work Description	Program Amount	Revised Program Amount	Increase (Decrease)
Budge	et Autl	nority Chang	es:				
		No changes	this month				,
Total	Budge	t Authority (Changes				0
Projec	t Budg	get Changes:					
10 86 86 86	132 160 160	H769601U H801001C	nges		0 6,300 0 0	5,000 1,664 600 4,000 1,700	(5,000) (1,664) 5,700 (4,000) (1,700)
				l Total Subprogram Budget Changes			
				Total Program Changes Proposed	6,300	12,964	(6,664)
				Current Year-To-Date Balance			19,774
				Proposed Year-To-Date Balance			13,110

Notes:

- (a) Establish project from item 72311
- (b) Decrease project and place budget in item 72311

Arizona Department of Transportation FY 2011 Highway Program Monitoring Report

YTD Statewide Pavement Preservation Contingency Fund FY 2011 and FY 2012 (Dollars in Thousands)

Program Modifications

October 25, 2010

Priority Planning Advisory Committee

November 3, 2010

						Revised		
					_			
					Program			
Rt	MP	Tracs #	Project Location	Work Description	Amount	Amount	2011	2012
STB A	ctions I	Previously A	pproved:					
10	52	H751101C	BOUSE WASH REST AREA - GAS LINE	R&R 4" AC & 1/2" AR-ACFC (a)	9,207	11,200	(1,993)	
			Projects Awarded Under (Over) Program B	l udgets (from page 4)			1,599	
			, , , ,					
				Total STB Actions Previously Approved			(394)	
PAC	Propos	sed:		7 11				
17	305	H754701 <i>C</i>	STONEMAN - COCONINO CTY LINE NB	Pavement Preservation (b)	0	5,500	(5,500)	
	565	11,01,010		z w cinem i reservation (e)		3,300	(0,000)	
				Total PPAC Proposed			(5,500)	
				Total Modifications Reported This Month		16,700	(5,500)	
				Planned Program Beginning Balance			85,335	115,000
				Previous Year-To-Date Modifications Current Year-To-Date		0	(15,423) 64,412	115,00
				Current Tear-10-Date	U	U	04,412	113,00
	130,0	00		115,000 115,000		■P	rogram Bu	dget
	120,0							
	110,0			_		LK	Levised Buc	iget
	100,0 90,0		85,335					
v	00.0		64,412	_				
AND DND	70,0		04,412	_				
THOUSANDS	60,0							
Ē	30,0							
	40,0	00						

30,000 20,000 10,000

(a) Increase project for pavement preservation work.

FY 2011

(b) Establish a new FY 11 Project.

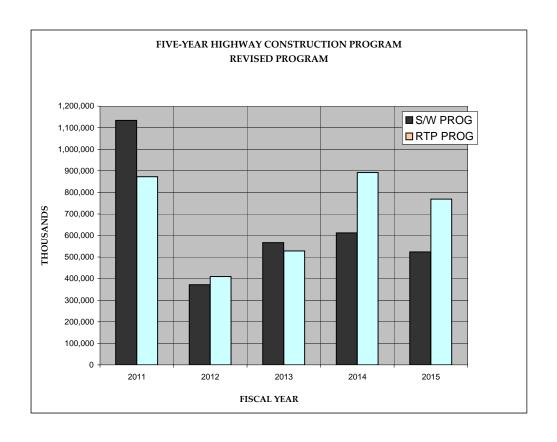
FY 2012

FY 2011 Highway Program Monitoring Report

Program Adjustment Summary FY 2011 - 2015 (Dollars in Thousands)

Program Data October 25, 2010 Priority Planning Advisory Committee November 3, 2010

		Planned	Program	Revised
Area	Year	Program	YTD Adj	Program
	2011	664,559	469,661	1,134,220
Statewide	2012	371,696	0	371,696
(PAG Program is	2013	567,199	0	567,199
included)	2014	612,344	0	612,344
included)	2015	523,574	0	523,574
	Total	2,739,372	469,661	3,209,033
	2011	831,751	41,100	872,851
	2012	409,924	0	409,924
Regional	2013	528,340	0	528,340
Transportation Plan	2014	891,920	0	891,920
	2015	768,840	0	768,840
	Total	3,430,775	41,100	3,471,875
	2011	1,496,310	510,761	2,007,071
	2012	781,620	0	781,620
Total	2013	1,095,539	0	1,095,539
	2014	1,504,264	0	1,504,264
	2015	1,292,414	0	1,292,414
	Total	6,170,147	510,761	6,680,908



RES. NO.

2010-11-A-083

PROJECT:

095YU013HX17201R

HIGHWAY:

SAN LUIS - YUMA - QUARTZSITE

SECTION:

Avenue D Intersection (Somerton)

ROUTE NO.: U.S. 95

ENG. DIST.: Yuma COUNTY:

Yuma

REPORT AND RECOMMENDATION

TO THE HONORABLE ARIZONA TRANSPORTATION BOARD:

Intermodal Transportation Division has made a thorough investigation concerning the abandonment of right of way acquired for a portion of U.S. Route 95 within the above referenced project.

The right of way to be abandoned was previously established as a state route and state highway designated U.S. Route 95 by Arizona Highway Commission Resolution dated May 26, 1936, page 634 of the Official Minutes; thereafter Transportation Arizona Resolution 2007-05-A-035, dated May 2007 additional right of way for improvements thereof.

The right of way is no longer needed for state transportation purposes. The City of Somerton has agreed to accept jurisdiction, ownership and maintenance of the right of way in accordance with Intergovernmental Agreement 05-094, dated May 9, 2006 and First Amendment dated October 4, 2007. Accordingly, I recommend that the State's interest in the right of way be abandoned.

The right of way to be abandoned is depicted in Appendix "A" and delineated on the maps and plans on file in the office of the Engineer, Intermodal Transportation Division, Arizona, entitled "Right of Way Plans, SAN LUIS - YUMA -QUARTZSITE Highway, Project 095YU013HX17201R."

I further recommend that the right of way depicted in Appendix "A" be removed from the State Highway System and abandoned to The City of Somerton as provided in Arizona Revised Statutes Sections 28-7207 and 28-7209;

RES. NO. 2010-11-A-083 PROJECT: 095YU013HX17201R

HIGHWAY: SAN LUIS - YUMA - QUARTZSITE SECTION: Avenue D Intersection (Somerton)

ROUTE NO.: U.S. 95
ENG. DIST.: Yuma
COUNTY: Yuma

All other rights of way and easements and appurtenances thereto subject to the provisions of Arizona Revised Statutes Section 28-7210 shall continue as they existed prior to the disposal of right of way depicted in Appendix "A".

Pursuant to Arizona Revised Statutes Section 28-7046, I recommend that the Transportation Board adopt a resolution making this recommendation effective.

Respectfully submitted,

JOHN S. HALIKOWSKI, Director Arizona Department of Transportation ARIZONA DEPARTMENT OF TRANSPORTATION 205 SOUTH 17TH AVENUE R/W Operations, MD 612E PHOENIX, AZ 85007-3213

November 19, 2010

RES. NO.

2010-11-A-083

PROJECT:

095YU013HX17201R

HIGHWAY:

SAN LUIS - YUMA - QUARTZSITE

SECTION:

Avenue D Intersection (Somerton)

ROUTE NO.: U.S. 95

ENG. DIST.: Yuma

COUNTY:

Yuma

RESOLUTION OF ABANDONMENT

Arizona JOHN S. HALIKOWSKI, Director, Department Transportation, on November 19, 2010, presented and filed with this Transportation Board his written report under Arizona Revised Statutes Section 28-7046, recommending the abandonment of a portion of U.S. Route 95 to the City of Somerton within the above referenced project.

The right of way to be abandoned is depicted in Appendix "A" and delineated on maps and plans on file in the office of the State Engineer, Intermodal Transportation Division, Phoenix, Arizona, entitled "Right of Way Plans, SAN LUIS - YUMA - QUARTZSITE Highway, Project 095YU013HX17201R."

WHEREAS said right of way is no longer needed for state transportation purposes; and

WHEREAS the City of Somerton has agreed to accept jurisdiction, ownership and maintenance of the right of way in accordance with Intergovernmental Agreement 05-094, dated May 9, 2006 and First Amendment dated October 4, 2007; and

WHEREAS this Board finds that public safety, necessity and convenience will be served by accepting the Director's report; therefore, be it

RESOLVED that the recommendation of the Director is adopted and made part of this resolution; be it further

RES. NO. 2010-11-A-083 PROJECT: 095YU013HX17201R

HIGHWAY: SAN LUIS - YUMA - QUARTZSITE SECTION: Avenue D Intersection (Somerton)

ROUTE NO.: U.S. 95 ENG. DIST.: Yuma COUNTY: Yuma

RESOLVED that the right of way depicted in Appendix "A" is hereby removed from the State Highway System and abandoned to The City of Somerton as provided in Arizona Revised Statutes Sections 28-7207 and 28-7209; be it further

RESOLVED that the abandonment becomes effective upon recordation in the Office of the County Recorder in accordance with Arizona Revised Statute Section 28-7213; be it further

RESOLVED that the Director provide written notice to The City of Somerton evidencing the abandonment of the State's interest.

RES. NO. 2010-11-A-083 PROJECT: 095YU013HX17201R

HIGHWAY: SAN LUIS - YUMA - QUARTZSITE SECTION: Avenue D Intersection (Somerton)

ROUTE NO.: U.S. 95
ENG. DIST.: Yuma
COUNTY: Yuma

CERTIFICATION

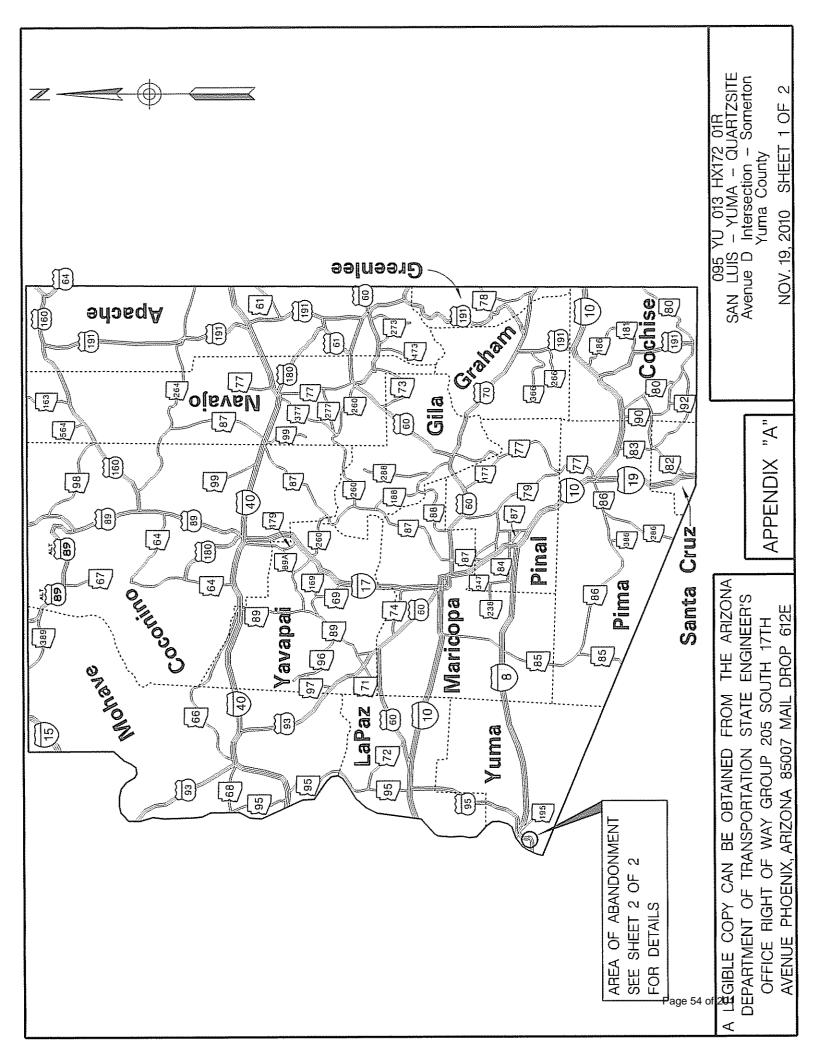
I, JOHN S. HALIKOWSKI, Director of the Arizona Department of Transportation, do hereby certify that the foregoing is a true and correct copy from the minutes of the Transportation Board made in official session on November 19, 2010.


IN WITNESS WHEREOF I have hereunto set my hand and the official seal of the Transportation Board on November 19, 2010.

JOHN S. HALIKOWSKI, Director Arizona Department of Transportation

Assessment Anomaly Standard
Assessment Standard
Assessment Standard

rovanogeneti lo





RES. NO. 2010-11-A-084

PROJECT: I-010-B-802 / 010MA129H651001R

HIGHWAY: EHRENBERG - PHOENIX SECTION: Dysart Road T.I. ROUTE NO.: Interstate Route 10

ENG. DIST.: Phoenix COUNTY: Maricopa

REPORT AND RECOMMENDATION

TO THE HONORABLE ARIZONA TRANSPORTATION BOARD:

The Intermodal Transportation Division has made a thorough investigation concerning the establishment of new right of way for Interstate Route 10 within the above referenced project.

The existing alignment was previously established as a State Route and designated as Interstate Route 10 by the Arizona Highway Commission Resolution 65-25 dated April 2, 1965; Resolution 77-13-A-35 dated August 5, 1977 and also Resolution 77-15-A-45 dated August 30, 1977 established as a controlled-access state highway; Thereafter Arizona Transportation Board Resolution 78-15-A-49 dated September 22, 1978, established additional right of way for improvements; various Resolutions established additional right of way for improvements thereof.

The right of way has been acquired and improvements have been constructed in accordance with the Joint Project Agreement No. 04-082, dated January 26, 2005. Accordingly, it is necessary to establish and acquire the right of way for this project.

The new right of way to be established as a state route and state highway for this improvement, to include access control as necessary, is depicted in Appendix "A" and delineated on maps and plans on file in the office of the State Engineer, Intermodal Transportation Division, Phoenix, Arizona, entitled "Right of Way Plans, EHRENBERG - PHOENIX Highway, Project I-010-B-802 / 010MA129H651001R."

RES. NO. 2010-11-A-084

PROJECT: I-010-B-802 / 010MA129H651001R

HIGHWAY: EHRENBERG - PHOENIX
SECTION: Dysart Road T.I.
ROUTE NO.: Interstate Route 10

ENG. DIST.: Phoenix COUNTY: Maricopa

In the interest of public safety, necessity and convenience, I recommend that the area depicted in Appendix "A" be established as a state route and state highway, and that access is controlled.

I recommend the acquisition of the new right of way pursuant to Arizona Revised Statutes Sections 28-7092 and 28-7094, an estate in fee, or such other interest as required, including advance, future and early acquisition, access rights, exchanges or donations, or such other interest as is required, including material for construction, haul roads and various easements necessary for or incidental to the improvements as delineated on said maps and plans.

Pursuant to Arizona Revised statutes Section 28-7046, I recommend the adoption of a resolution making this recommendation effective.

Respectfully submitted,

JOHN S. HALIKOWSKI, Director Arizona Department of Transportation ARIZONA DEPARTMENT OF TRANSPORTATION 205 SOUTH 17TH AVENUE R/W Operations, MD 612E PHOENIX, AZ 85007-3213

November 19, 2010

RES. NO. 2010-11-A-084

PROJECT: I-010-B-802 / 010MA129H651001R

HIGHWAY: EHRENBERG - PHOENIX
SECTION: Dysart Road T.I.
ROUTE NO.: Interstate Route 10

ENG. DIST.: Phoenix COUNTY: Maricopa

RESOLUTION OF ESTABLISHMENT

JOHN S. HALIKOWSKI, Director, Arizona Department of Transportation, on November 19, 2010, presented and filed with this Transportation Board his written report under Arizona Revised Statutes Section 28-7046, recommending the establishment of new right of way for constructed improvements to Interstate Route 10 as set forth in the above referenced project.

The new right of way to be established as a state route and state highway for the constructed improvements, to include access control as necessary, is depicted in Appendix "A" and delineated on maps and plans on file in the office of the State Engineer, Intermodal Transportation Division, Phoenix, Arizona, entitled "Right of Way Plans, EHRENBERG - PHOENIX Highway, Project I-010-B-802 / 010MA129H651001R."

WHEREAS right of way has been acquired and improvements have been constructed in accordance with the Joint Project Agreement No. 04-082, dated January 26, 2005; and

WHEREAS establishment of the improvements is necessary; and

WHEREAS because of these premises, this Board finds public safety, necessity and convenience require the recommended establishment of the new land; and access to the highway be controlled as delineated on the maps and plans; and

WHEREAS the existing county, town or city roadways as delineated on said maps and plans are hereby established as a state route and state highway by this Resolution action and that no further conveying document is required; therefore, be it

RES. NO. 2010-11-A-084

PROJECT: I-010-B-802 / 010MA129H651001R

HIGHWAY: EHRENBERG - PHOENIX SECTION: Dysart Road T.I. ROUTE NO.: Interstate Route 10

ENG. DIST.: Phoenix COUNTY: Maricopa

RESOLVED that the recommendation of the Director is adopted and made part of this resolution; be it further

RESOLVED that the right of way depicted in Appendix "A" is hereby designated a state route and state highway, to include any existing county, town or city roadways, and that ingress and egress to and from the highway and to and from abutting, adjacent, or other lands be denied, controlled or regulated as delineated on said maps and plans. Where no access is shown, none will be allowed to exist; be it further

RESOLVED that the Director is hereby authorized to acquire by lawful means including exchanges, in accordance with Arizona Revised Statues Section 28-7092, and estate in fee, or such other interest as is required.

RES. NO.

2010-11-A-084

PROJECT:

I-010-B-802 / 010MA129H651001R

HIGHWAY:

EHRENBERG - PHOENIX

SECTION:

Dysart Road T.I.

ROUTE NO.: Interstate Route 10

COUNTY:

ENG. DIST.: Phoenix Maricopa

CERTIFICATION

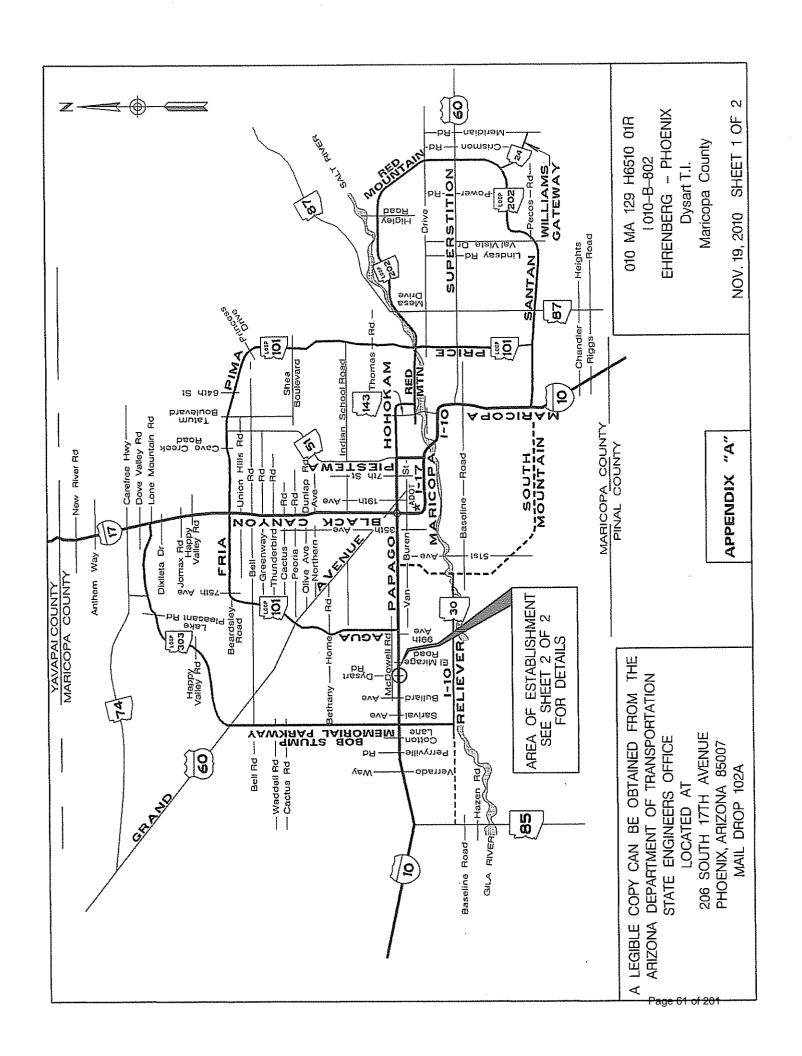
I, JOHN S. HALIKOWSKI, Director of the Arizona Department of Transportation, do hereby certify that the foregoing is a true and correct copy from the minutes of the Transportation Board made in official session on November 19, 2010.

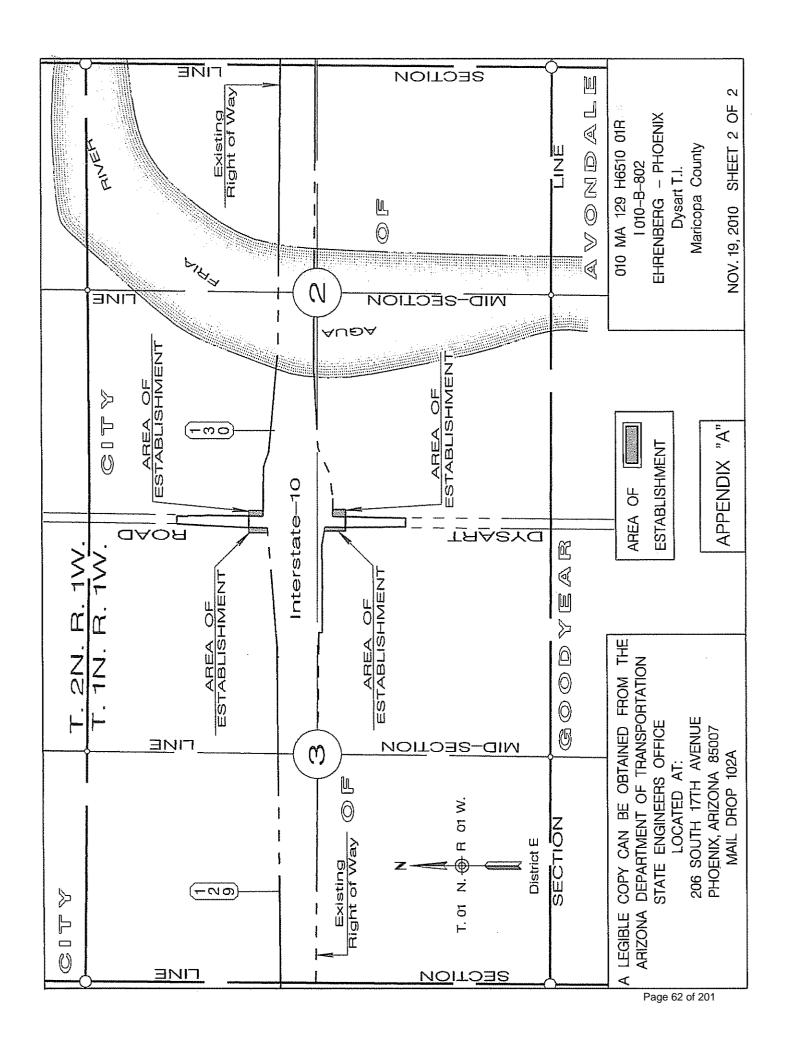
IN WITNESS WHEREOF I have hereunto set my hand and the official seal of the Transportation Board on November 19, 2010.

> JOHN S. HALIKOWSKI, Director Arizona Department of Transportation

> > Assessed Boomey Servery Allermay for Deposit

Page 60 of 201





RES. NO. 2010-11-A-085 PROJECT: 085MA119H640701R HIGHWAY: GILA BEND - BUCKEYE

SECTION: S.R. 85 / I-8 T.I. (Phase #1)

ROUTE NO.: State Route 85

ENG. DIST.: Yuma COUNTY: Maricopa

REPORT AND RECOMMENDATION

TO THE HONORABLE ARIZONA TRANSPORTATION BOARD:

The Intermodal Transportation Division has made a thorough investigation concerning the establishment of new right of way as a state route and state highway for the improvement of State Route 85 within the above referenced project.

The existing alignment was previously established as a state route and state highway designated State Route 80, by Arizona Highway Commission Resolution dated September 2, 1947, page 218 of the Official Minutes; Resolution dated August 6, 1953, page 211 of the Official Minutes established additional right of way for improvements thereof; subsequently State Route 80 was changed to State Route 85; thereafter Arizona Transportation Board Resolution 2009-11-A-077 dated November 20, 2009, established additional right of way as a state route for this imminent improvement project.

New right of way is now needed due to design changes. Additionally, the construction phase is imminent and it is necessary to establish and acquire the new right of way as a state route and state highway, and that access be controlled as necessary for this improvement project.

RES. NO. 2010-11-A-085 PROJECT: 085MA119H640701R

HIGHWAY: GILA BEND - BUCKEYE SECTION: S.R. 85 / I-8 T.I. (Phase #1)

ROUTE NO.: State Route 85

ENG. DIST.: Yuma COUNTY: Maricopa

The new right of way to be established as a state route and state highway and acquired for this improvement, to include access control as necessary, is depicted in Appendix "A" and delineated on maps and plans on file in the office of the State Engineer, Intermodal Transportation Division, Phoenix, Arizona, entitled "Right of Way Plans, GILA BEND - BUCKEYE Highway, Project 085MAl19H640701R."

In the interest of public safety, necessity and convenience, I recommend that the new right of way depicted in Appendix "A" be established as a state route and state highway, and that access is controlled.

I recommend the acquisition of the new right of way pursuant to Arizona Revised Statutes Sections 28-7092 and 28-7094, an estate in fee, or such other interest as required, including advance, future and early acquisition, access rights, exchanges or donations, or such other interest as is required, including material for construction, haul roads and various easements necessary for or incidental to the improvements as delineated on said maps and plans.

I further recommend the immediate establishment of existing county, town and city roadways into the state highway system as a controlled access state route and state highway which are necessary for or incidental to the improvement as delineated on said maps and plans, to be effective upon signing of this recommendation. This Resolution is considered the conveying document for such existing county, town and city roadways and no further conveyance is legally required.

RES. NO. 2010-11-A-085 PROJECT:

085MA119H640701R

HIGHWAY: GILA BEND - BUCKEYE
SECTION: S.R. 85 / I-8 T.I. (Phase #1)
ROUTE NO.: State Route 85

ENG. DIST.: Yuma

COUNTY:

Maricopa

Pursuant to Arizona Revised Statutes Section 28-7046, I recommend the adoption of a resolution making this recommendation effective.

Respectfully submitted,

JOHN S. HALIKOWSKI, Director Arizona Department of Transportation ARIZONA DEPARTMENT OF TRANSPORTATION 205 SOUTH 17TH AVENUE R/W Operations, MD 612E PHOENIX, AZ 85007-3213

November 19, 2010

RES. NO. 2010-11-A-085 PROJECT: 085MA119H640701R HIGHWAY: GILA BEND - BUCKEYE

SECTION: S.R. 85 / I-8 T.I. (Phase #1)

ROUTE NO.: State Route 85

ENG. DIST.: Yuma COUNTY: Maricopa

RESOLUTION OF ESTABLISHMENT

JOHN S. HALIKOWSKI, Director, Arizona Department of Transportation, on November 19, 2010, presented and filed with this Transportation Board his written report under Arizona Revised Statutes Section 28-7046, recommending the establishment and acquisition of new right of way as a state route and state highway for the improvement of State Route 85 as set forth in the above referenced project.

The new right of way to be established as a state route and state highway and acquired for this improvement, to include access control as necessary, is depicted in Appendix "A" and delineated on maps and plans on file in the office of the State Engineer, Intermodal Transportation Division, Phoenix, Arizona, entitled "Right of Way Plans, GILA BEND - BUCKEYE Highway, Project 085MA119H640701R."

WHEREAS establishment and acquisition of the new right of way as a state route and state highway is necessary for this improvement, and includes authorization pursuant to Arizona Revised Statutes Sections 28-7092 and 28-7094 an estate in fee, or such other interest as required, to include advance, future and early acquisition, access control, exchanges, donations and material for construction, haul roads and various easements in any property necessary for or incidental to the improvements as delineated on said maps and plans; and

RES. NO. 2010-11-A-085 PROJECT: 085MA119H640701R HIGHWAY: GILA BEND - BUCKEYE

SECTION: S.R. 85 / I-8 T.I. (Phase #1)

ROUTE NO.: State Route 85

ENG. DIST.: Yuma COUNTY: Maricopa

WHEREAS because of these premises, this Board finds public safety, necessity and convenience require the recommended establishment and acquisition of the new right of way as a state route and state highway needed for this improvement and that access to the highway be controlled as delineated on the maps and plans; and

WHEREAS the existing county, town or city roadways as delineated on said maps and plans are hereby established as a state route and state highway by this Resolution action and that no further conveying document is required; therefore, be it

RESOLVED that the recommendation of the Director is adopted and made part of this resolution; be it further

RESOLVED that the right of way depicted in Appendix "A" is hereby designated a state route and state highway, to include any existing county, town or city roadways, and that ingress and egress to and from the highway and to and from abutting, adjacent, or other lands be denied, controlled or regulated as delineated on said maps and plans. Where no access is shown, none will be allowed to exist; be it further

RESOLVED that the Director is hereby authorized to acquire by lawful means pursuant to Arizona Revised Statutes Sections 28-7092 and 28-7094 an estate in fee, or such other interest as required, to include advance, future and early acquisition, access rights, exchanges or donations, or such other interest as is required, including material for construction, haul roads, and various easements in any property necessary for or incidental to the improvements as delineated on said maps and plans; be it further

RES. NO. 2010-11-A-085 PROJECT: 085MA119H640701R HIGHWAY: GILA BEND - BUCKEYE

SECTION: S.R. 85 / I-8 T.I. (Phase #1)

ROUTE NO.: State Route 85

ENG. DIST.: Yuma COUNTY: Maricopa

RESOLVED that written notice be provided to the County Board of Supervisors in accordance with Arizona Revised Statute 28-7043, and to the affected governmental jurisdictions for whose local existing roadways are being immediately established as a state route and state highway herein; be it further

RESOLVED that the Director secure an appraisal of the property to be acquired, including access rights, and that necessary parties be compensated; With the exception of any existing county, town or city roadways being immediately established herein as a state route and state highway. Upon failure to acquire said lands by other lawful means, the Director is authorized to initiate condemnation proceedings.

2010-11-A-085 RES. NO. PROJECT: 085MA119H640701R HIGHWAY: GILA BEND - BUCKEYE

SECTION: S.R. 85 / I-8 T.I. (Phase #1)
ROUTE NO.: State Route 85

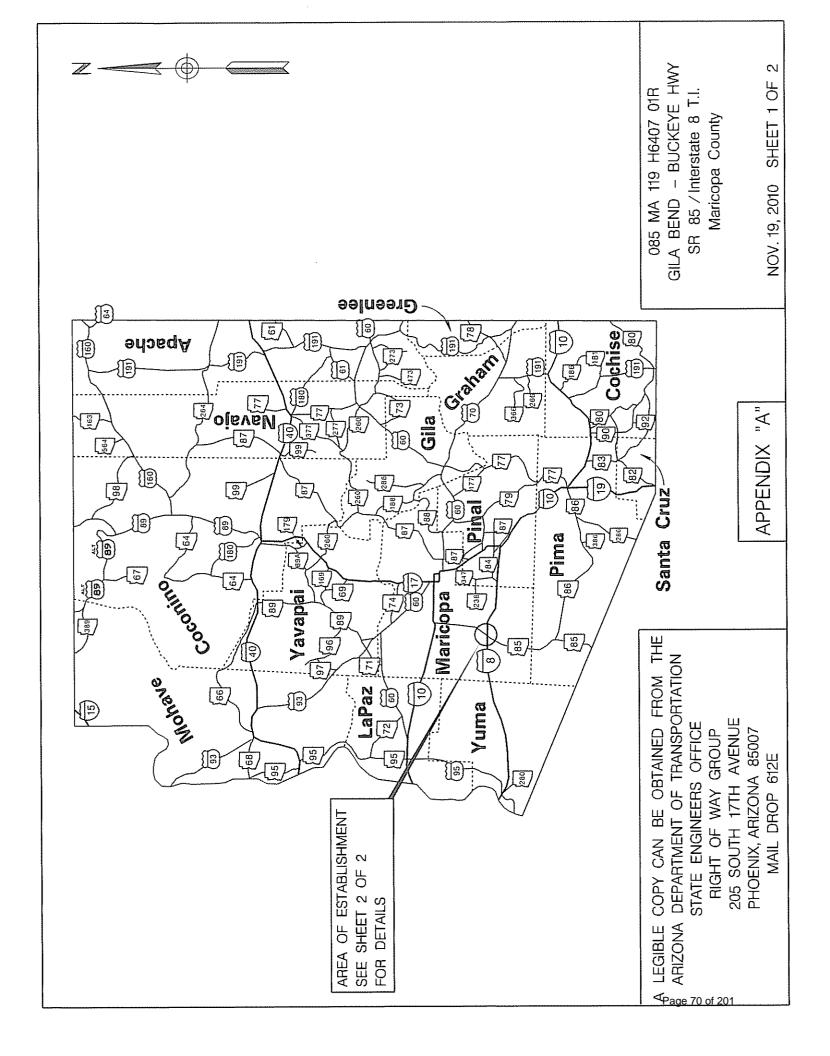
ENG. DIST.: Yuma COUNTY: Maricopa

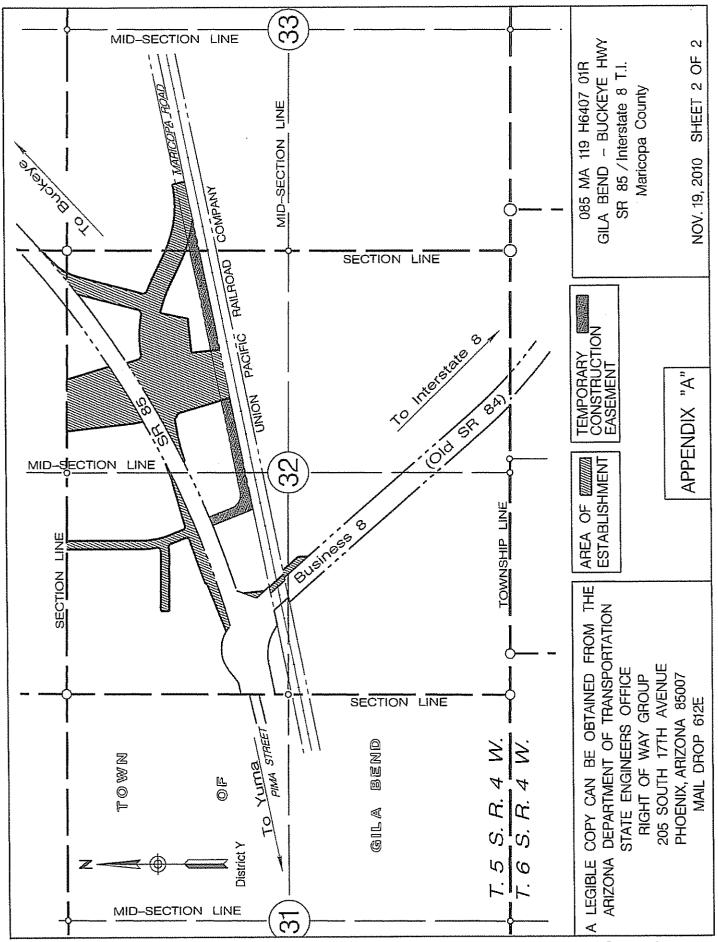
CERTIFICATION

I, JOHN S. HALIKOWSKI, Director of the Arizona Department of Transportation, do hereby certify that the foregoing is a true and correct copy from the minutes of the Transportation Board made in official session on November 19, 2010.

IN WITNESS WHEREOF I have hereunto set my hand and the official seal of the Transportation Board on November 19, 2010.

> JOHN S. HALIKOWSKI, Director Arizona Department of Transportation





Page 71 of 201

ARIZONA DEPARTMENT OF TRANSPORTATION 205 SOUTH 17TH AVENUE R/W Operations, MD 612E PHOENIX, AZ 85007-3213

November 19, 2010

RES. NO.

2010-11-A-086

PROJECT:

008BYU001H088801R

HIGHWAY:

INTERSTATE BUSINESS ROUTE 8

SECTION:

Catalina Drive - Avenue 3E

ROUTE NO.: Interstate Business Route 8

ENG. DIST.: Yuma

COUNTY:

Yuma

RESOLUTION OF ABANDONMENT

HALIKOWSKI, Director, Arizona Department Transportation, on November 19, 2010, presented and filed with this Transportation Board his written report under Arizona Revised Statutes Section 28-7046, recommending the abandonment of a portion of Interstate Business Route 8 to the City of Yuma and to the County of Yuma within the above referenced project.

The right of way to be abandoned is depicted in Appendix "A" and delineated on maps and plans on file in the office of the State Engineer, Intermodal Transportation Division, Phoenix, Arizona, as referenced herein, including various Yuma County Key maps for Interstate Business Route 8.

WHEREAS said right of way is no longer needed for state transportation purposes; and

WHEREAS the City of Yuma and the County of Yuma, collectively herein referred to as "Local Governmental Units" have agreed to accept into their respective Road System and Interstate Business Route 8 that lie within the boundaries of their respective Local Governmental Units in accordance with Intergovernmental Agreement 98-175 dated January 7, 1999; and First Addendum dated September 9, 2000; and

WHEREAS this Board finds that public safety, necessity and convenience will be served by accepting the Director's report; therefore, be it

RES. NO. 2010-11-A-086 PROJECT: 008BYU001H088801R

HIGHWAY: INTERSTATE BUSINESS ROUTE 8
SECTION: Catalina Drive - Avenue 3E
ROUTE NO.: Interstate Business Route 8

ENG. DIST.: Yuma COUNTY: Yuma

RESOLVED that the recommendation of the Director is adopted and made part of this resolution; be it further

RESOLVED that the right of way depicted in Appendix "A" is hereby removed from the State Highway System and abandoned to the City of Yuma and the County of Yuma as provided in Arizona Revised Statutes Sections 28-7207 and 28-7209; be it further

RESOLVED that the abandonment becomes effective upon recordation in the Office of the County Recorder in accordance with Arizona Revised Statute Section 28-7213; be it further

RESOLVED that the Director provide written notice to the City of Yuma and the County of Yuma evidencing the abandonment of the State's interest.

RES. NO. 2010-11-A-086 PROJECT: 008BYU001H088801R

HIGHWAY: INTERSTATE BUSINESS ROUTE 8
SECTION: Catalina Drive - Avenue 3E
ROUTE NO.: Interstate Business Route 8

ENG. DIST.: Yuma COUNTY: Yuma

REPORT AND RECOMMENDATION

TO THE HONORABLE ARIZONA TRANSPORTATION BOARD:

The Intermodal Transportation Division has made a thorough investigation concerning the abandonment of right of way acquired for Interstate Business Route 8 within the above referenced project.

The right of way to be abandoned was previously established as a state route and state highway, designated U.S. Route 80 by the Arizona Highway Commission dated September 9, 1927, pages 26 and 27 of the Official Minutes; Thereafter, various Resolutions established additional right of way for improvements thereof and Arizona Transportation Board Resolution 77-16-A-048 dated September 16, 1977, redesignated and renumbered U.S. Route 80 to Interstate Route 8.

The previously acquired right of way is no longer needed for state transportation purposes. The City of Yuma and the County of Yuma collectively herein referred to as "Local Governmental Units" have agreed to accept into their respective Road System such portions of Business Route 8 that lie within the boundaries of their respective Local Government Unit in accordance with Intergovernmental Agreement 98-175, dated January 7, 1999 and First Addendum dated September 9, 2000. Accordingly, I recommend that the State's interest in the right of way be abandoned.

The right of way to be abandoned is depicted in Appendix "A" and delineated on the maps and plans on file in the office of the State Engineer, Intermodal Transportation Division, Phoenix, Arizona, as referenced herein, including various Yuma County Key maps.

RES. NO. 2010-11-A-086 PROJECT: 008BYU001H088801R

HIGHWAY: INTERSTATE BUSINESS ROUTE 8
SECTION: Catalina Drive - Avenue 3E
ROUTE NO.: Interstate Business Route 8

ENG. DIST.: Yuma COUNTY: Yuma

I further recommend that the Local Governmental Units accept into their respective road systems the right of way that lies within the boundaries of the respective Local Governmental Units depicted in Appendix "A" and that the right of way be removed from the State Highway System and abandoned to the Local Governmental Units.

All other rights of way and easements and appurtenances thereto subject to the provisions of Arizona Revised Statutes Section 28-7210 shall continue as they existed prior to the disposal of right of way depicted in Appendix "A".

Pursuant to Arizona Revised Statutes Section 28-7046, I recommend that the Transportation Board adopt a resolution making this recommendation effective.

Respectfully submitted,

JOHN S. HALIKOWSKI, Director Arizona Department of Transportation

RES. NO. 2010-11-A-086

PROJECT: 008BYU001H088801R

INTERSTATE BUSINESS ROUTE 8 HIGHWAY: Catalina Drive - Avenue 3E SECTION: ROUTE NO.: Interstate Business Route 8

ENG. DIST.: Yuma COUNTY: Yuma

CERTIFICATION

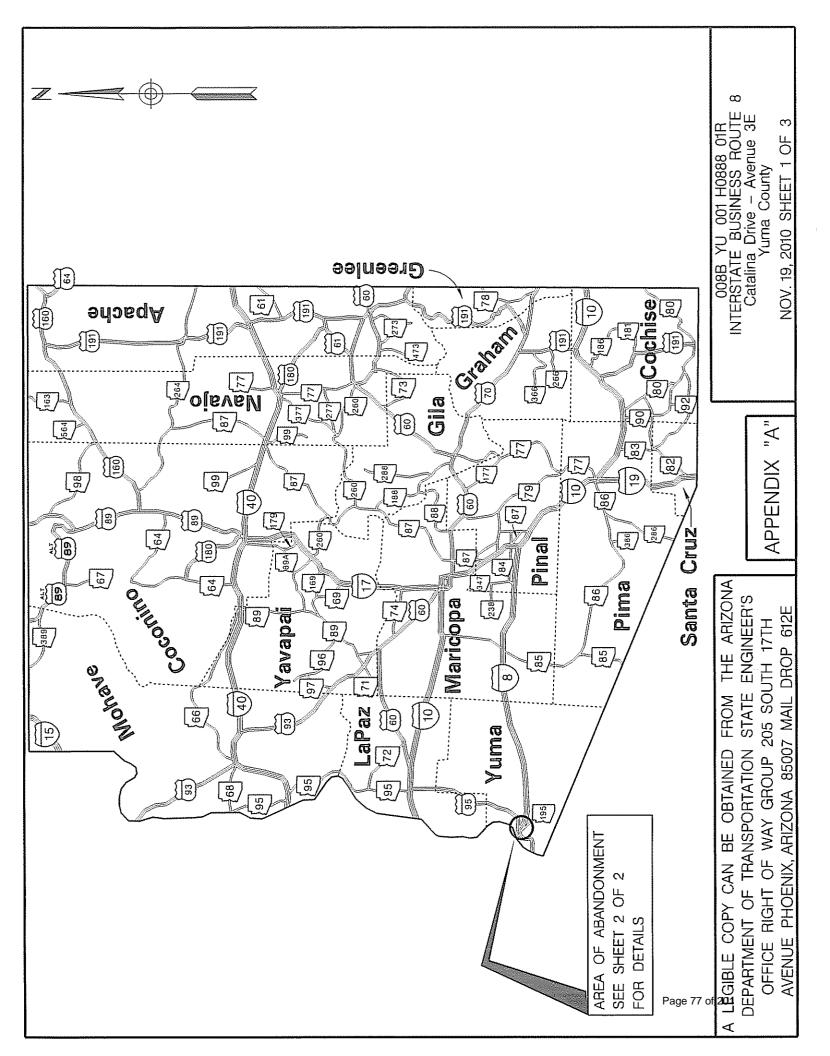
I, JOHN S. HALIKOWSKI, Director of the Arizona Department of Transportation, do hereby certify that the foregoing is a true and correct copy from the minutes of the Transportation Board made in official session on November 19, 2010.

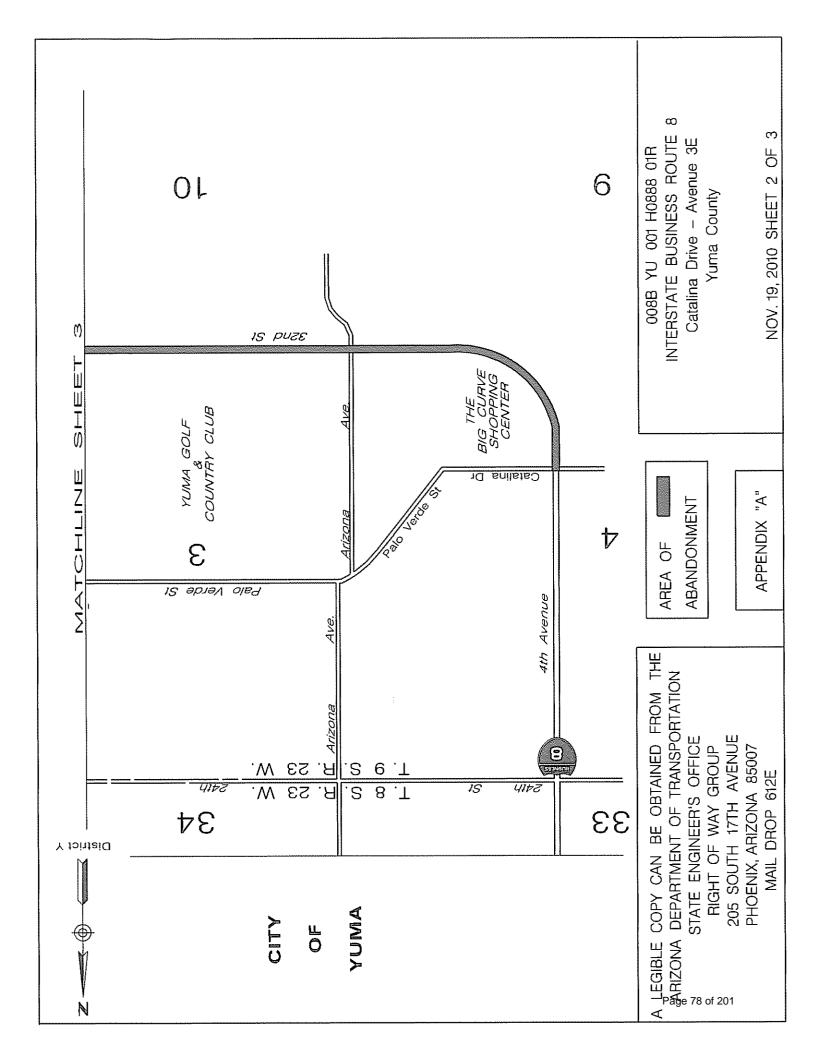
IN WITNESS WHEREOF I have hereunto set my hand and the official seal of the Transportation Board on November 19, 2010.

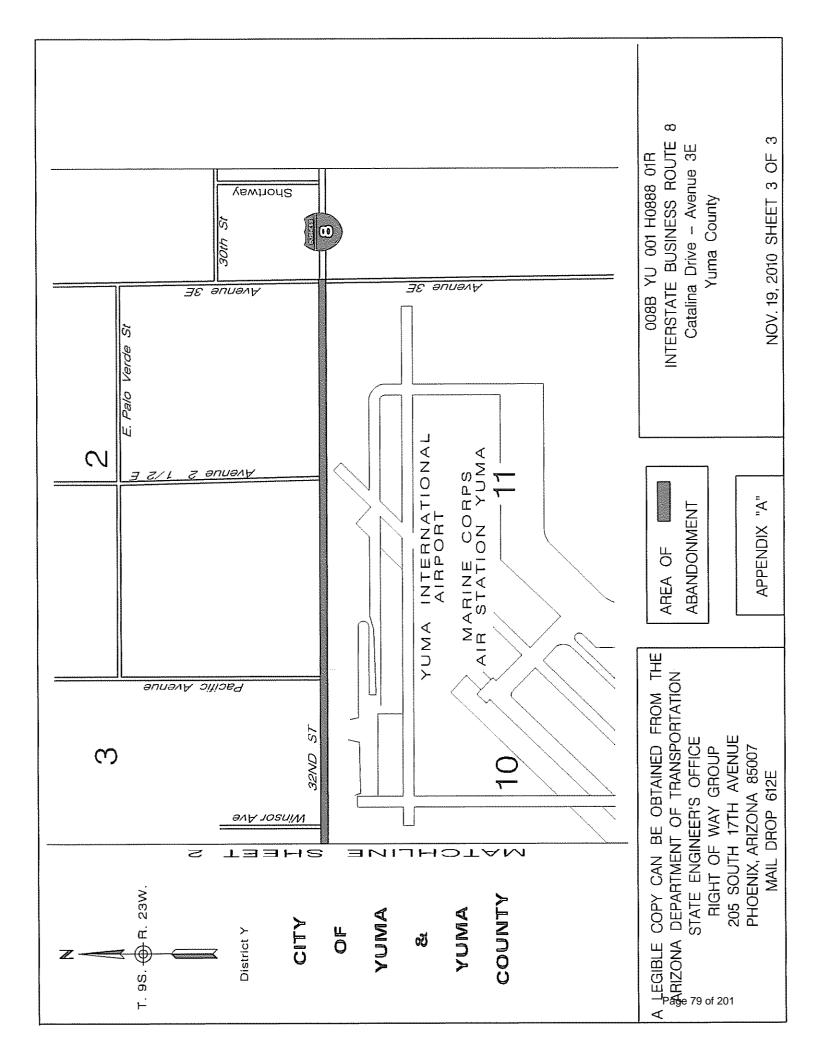
> JOHN S. HALIKOWSKI, Director Arizona Department of Transportation

> > A Company of the Comp

Transport to







RES. NO. 2010-11-A-087

PROJECT: F-063-1-724 / 095YU004H441501R HIGHWAY: SAN LUIS - YUMA - QUARTZSITE

SECTION: Gadsden - 32nd Street

ROUTE NO.: U.S. Route 95

ENG. DIST.: Yuma COUNTY: Yuma

REPORT AND RECOMMENDATION

TO THE HONORABLE ARIZONA TRANSPORTATION BOARD:

The Intermodal Transportation Division has made a thorough investigation concerning the abandonment of right of way acquired for U.S. Route 95 within the above referenced project.

The right of way for U.S. 95 to be abandoned was previously established as a state route by Arizona Highway Commission Resolution dated May 19 and 20, 1936, pages 586 and 624 of the Official Minutes; Resolution dated May 26, 1936, page 634 of the Official Minutes established the state route as a state highway; Subsequently, various Resolutions established additional right of way for improvements thereof.

The previously acquired right of way is no longer needed for state transportation purposes. The City of Yuma, the County of Yuma, the City of Somerton and the Cocopah Indian Tribe, collectively herein referred to as "Local Governmental Units" have agreed to accept into their Respective Road System such portions of U.S. 95 that lies within the boundaries of the Respective Local Governmental Units in accordance with Intergovernmental Agreement 98-175 dated January 7, 1999; and First Addendum dated September 9, 2000; Accordingly, I recommend that the State's interest in the right of way be abandoned to the City of Yuma, the County of Yuma, the City of Somerton and Cocopah Indian Tribe as defined within the Intergovernmental Government.

RES. NO. 2010-11-A-087

PROJECT: F-063-1-724 / 095YU004H441501R HIGHWAY: SAN LUIS - YUMA - QUARTZSITE

SECTION: Gadsden - 32nd Street

ROUTE NO.: U.S. Route 95

ENG. DIST.: Yuma COUNTY: Yuma

The right of way to be abandoned is depicted in Appendix "A" and delineated on the maps and plans on file in the office of the State Engineer, Intermodal Transportation Division, Phoenix, Arizona, as referenced herein, including various Yuma County Key Maps.

I further recommend that the Local Governmental Units accept into their respective road systems the right of way that lies within their boundaries of their Respective Local Government Units depicted in Appendix "A" and that the right of way be removed from the State Highway System and abandoned to the Local Governmental Units.

All other rights of way and easements and appurtenances thereto subject to the provisions of Arizona Revised Statutes Section 28-7210 shall continue as they existed prior to the disposal of right of way depicted in Appendix "A".

Pursuant to Arizona Revised Statutes Section 28-7046, I recommend that the Transportation Board adopt a resolution making this recommendation effective.

Respectfully submitted,

JOHN S. HALIKOWSKI, Director Arizona Department of Transportation ARIZONA DEPARTMENT OF TRANSPORTATION 205 SOUTH 17TH AVENUE R/W Operations, MD 612E PHOENIX, AZ 85007-3213

November 19, 2010

RES. NO. 2010-11-A-087

PROJECT: F-063-1-724 / 095YU004H441501R HIGHWAY: SAN LUIS - YUMA - QUARTZSITE

SECTION: Gadsden - 32nd Street

ROUTE NO.: U.S. Route 95

ENG. DIST.: Yuma COUNTY: Yuma

RESOLUTION OF ABANDONMENT

JOHN S. HALIKOWSKI, Director, Arizona Department of Transportation, on November 19, 2010, presented and filed with this Transportation Board his written report under Arizona Revised Statutes Section 28-7046, recommending the abandonment of U.S. Route 95 within the above referenced project.

The right of way to be abandoned is depicted in Appendix "A" and delineated on maps and plans on file in the office of the State Engineer, Intermodal Transportation Division, Phoenix, Arizona, as referenced herein, including various Yuma County Key Maps for U.S. Route 95.

WHEREAS said right of way is no longer needed for state transportation purposes; and

WHEREAS the City of Yuma, the County of Yuma, the City of Somerton and the Cocopah Indian Tribe collectively herein referred to as "Local Governmental Units" have agreed to accept into their Respective Road Systems U.S. 95 that lies within the boundaries of their Respective Local Governmental Units in accordance with Intergovernmental Agreement 98-175, dated January 07, 1999 and First Addendum dated September 09, 2000; and

WHEREAS this Board finds that public safety, necessity and convenience will be served by accepting the Director's report; therefore, be it

RESOLVED that the recommendation of the Director is adopted and made part of this resolution; be it further

RES. NO. 2010-11-A-087

PROJECT: F-063-1-724 / 095YU004H441501R HIGHWAY: SAN LUIS - YUMA - QUARTZSITE

SECTION: Gadsden - 32nd Street

ROUTE NO.: U.S. Route 95

ENG. DIST.: Yuma COUNTY: Yuma

RESOLVED that the right of way depicted in Appendix "A" is hereby removed from the State Highway System and abandoned to the City of Yuma, the County of Yuma, the City of Somerton and the Cocopah Indian Tribe as provided in Arizona Revised Statutes Sections 28-7207 and 28-7209; be it further

RESOLVED that the abandonment becomes effective upon recordation in the Office of the County Recorder in accordance with Arizona Revised Statute Section 28-7213; be it further

RESOLVED that the Director provide written notice to the City of Yuma, the County of Yuma, the City of Somerton and the Cocopah Indian Tribe evidencing the abandonment of the State's interest.

RES. NO. 2010-11-A-087

PROJECT: F-063-1-724 / 095YU004H441501R HIGHWAY: SAN LUIS - YUMA - QUARTZSITE

SECTION: Gadsden - 32nd Street

ROUTE NO.: U.S. Route 95

ENG. DIST.: Yuma COUNTY: Yuma

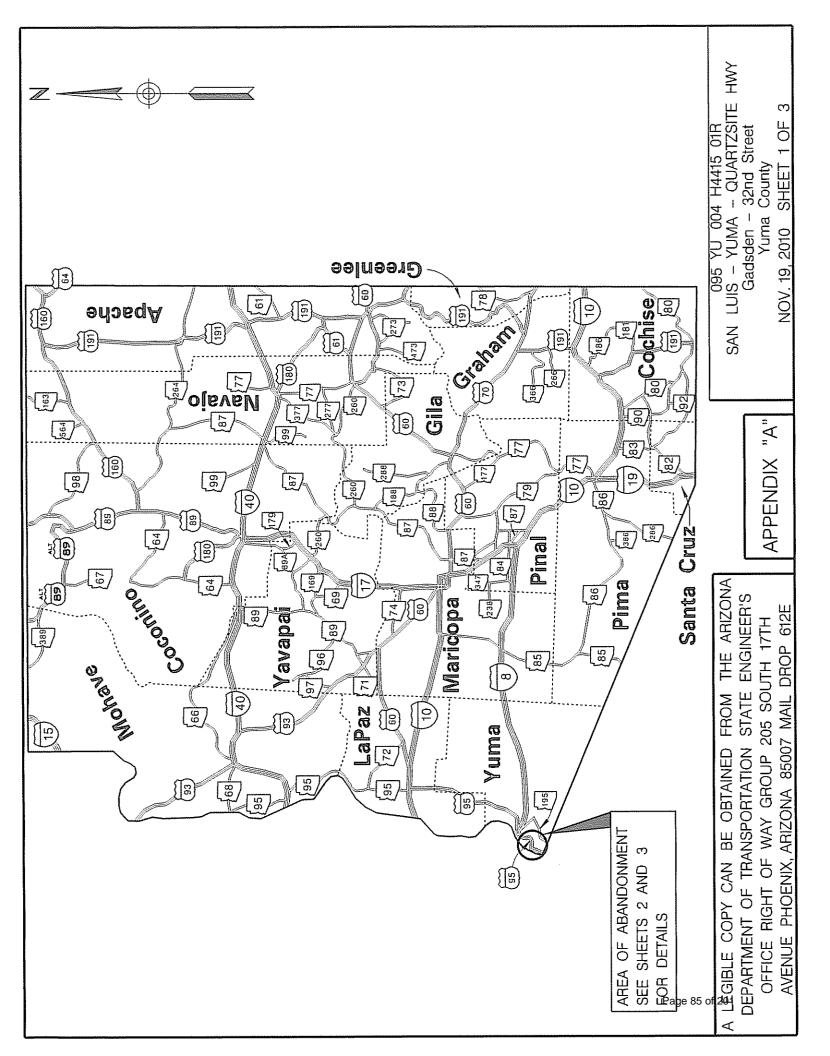
CERTIFICATION

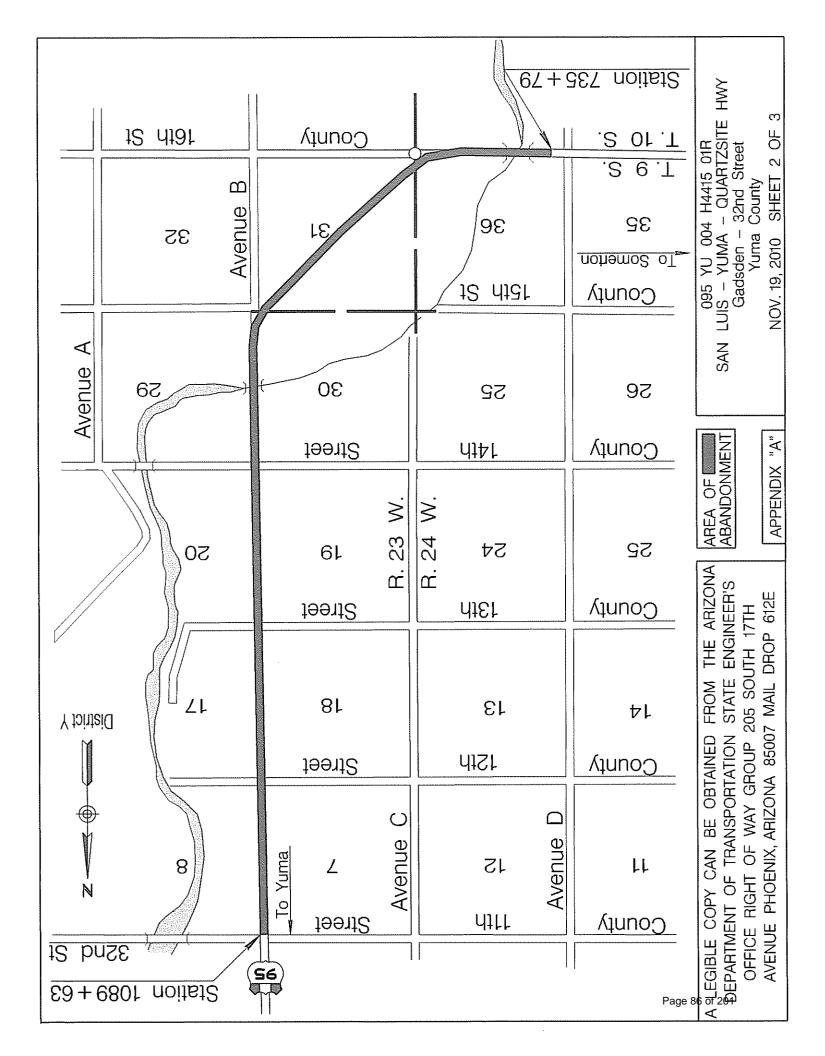
I, JOHN S. HALIKOWSKI, Director of the Arizona Department of Transportation, do hereby certify that the foregoing is a true and correct copy from the minutes of the Transportation Board made in official session on November 19, 2010.

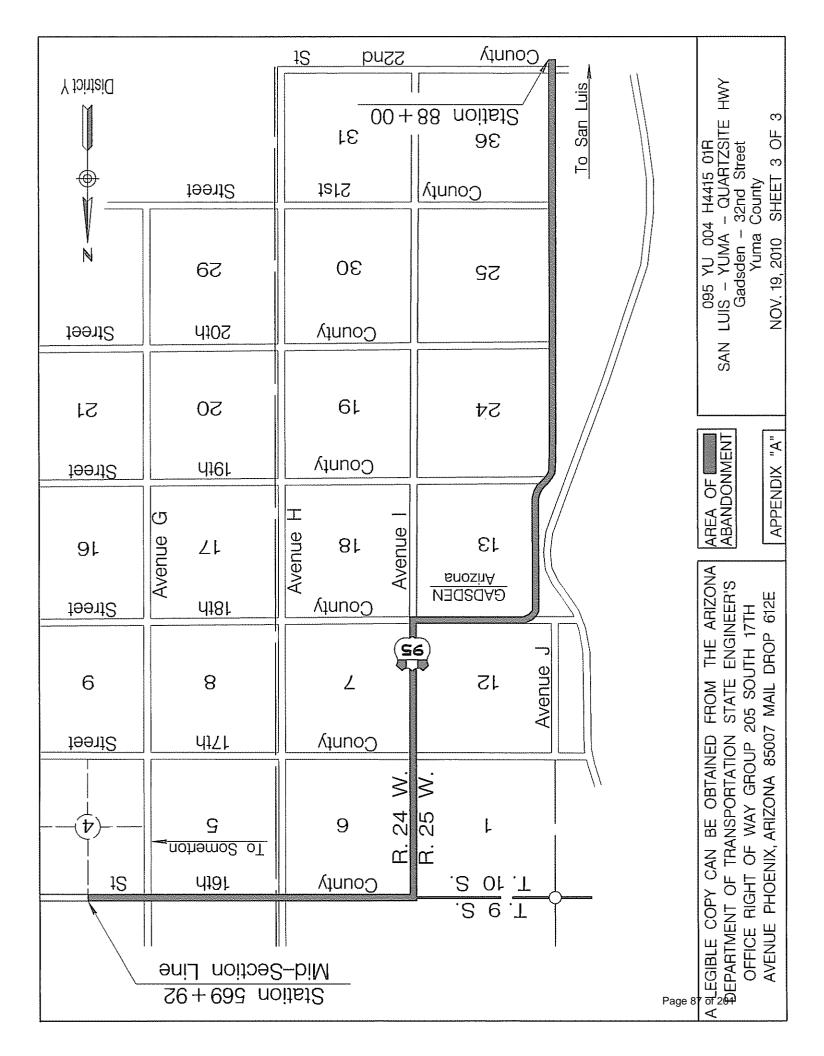
IN WITNESS WHEREOF I have hereunto set my hand and the official seal of the Transportation Board on November 19, 2010.

JOHN S. HALIKOWSKI, Director Arizona Department of Transportation

The Control of the Co







RES. NO. 2010-11-A-088

PROJECT: U-093-A-700 / 093M0001H534701R

HIGHWAY: HOOVER DAM - KINGMAN

SECTION: Hoover Dam - Recreation Area

ROUTE NO.: U.S. Route 93

ENG. DIST.: Kingman COUNTY: Mohave

REPORT AND RECOMMENDATION

TO THE HONORABLE ARIZONA TRANSPORTATION BOARD:

The Intermodal Transportation Division has made a thorough investigation concerning the establishment of new right of way as a state route and state highway for the improvement of State Route U.S. Route 93 within the above referenced project.

The existing alignment was previously established by Arizona Highway Commission Resolution dated June 18, 1934, page 695 of the Official Minutes as a state route and state highway (formerly designated as State Route 69 and U. S. Route 466); thereafter Arizona Transportation Board Resolution 2008-07-A-033, dated July 18, 2008 established additional right of way for improvements thereof.

New right of way is now needed for improvements due to design changes. Accordingly, it is necessary to establish and acquire the new right of way as a state route and state highway for this improvement project.

The new right of way to be established and acquired as a state route and state highway for necessary improvements is depicted in Appendix "A" and delineated on maps and plans on file in the office of the State Engineer, Intermodal Transportation Division, Phoenix, Arizona, entitled "Right of Way Plans, HOOVER DAM - KINGMAN Highway, Project U-093-A-700 / 093MO0001H534701R."

In the interest of public safety, necessity and convenience, I recommend that the new right of way depicted in Appendix "A" be established as a state route and state highway.

RES. NO. 2010-11-A-088

PROJECT: U-093-A-700 / 093M0001H534701R

HIGHWAY: HOOVER DAM - KINGMAN

SECTION: Hoover Dam - Recreation Area

ROUTE NO.: U.S. Route 93

ENG. DIST.: Kingman COUNTY: Mohave

I recommend the acquisition of the new right of way pursuant to Arizona Revised Statutes Sections 28-7092 and 28-7094, an estate in fee, or such other interest as required, to include advance, future and early acquisition, including exchanges and donations and material for construction, haul roads and various easements necessary for or incidental to the improvement.

I further recommend the immediate establishment of existing county, town and city roadways into the state highway system as a state route and state highway which are necessary for or incidental to the improvement as delineated on said maps and plans, to be effective upon signing of this recommendation. This Resolution is considered the conveying document for such existing county, town and city roadways and no further conveyance is legally required.

Pursuant to Arizona Revised Statutes Section 28-7046, I recommend the adoption of a resolution making this recommendation effective.

Respectfully submitted,

JOHN S. HALIKOWSKI, Director Arizona Department of Transportation ARIZONA DEPARTMENT OF TRANSPORTATION 205 SOUTH 17TH AVENUE R/W Operations, MD 612E PHOENIX, AZ 85007-3213

November 19, 2010

RES. NO. 2010-11-A-088

PROJECT: U-093-A-700 / 093M0001H534701R

HIGHWAY: HOOVER DAM - KINGMAN

SECTION: Hoover Dam - Recreation Area

ROUTE NO.: U.S. Route 93

ENG. DIST.: Kingman COUNTY: Mohave

RESOLUTION OF ESTABLISHMENT

JOHN S. HALIKOWSKI, Director, Arizona Department of Transportation, on November 19, 2010, presented and filed with this Transportation Board his written report under Arizona Revised Statutes Section 28-7046, recommending the establishment and acquisition of new right of way as a state route and state highway for the improvement of U.S. Route 93 as set forth in the above referenced project.

The new right of way to be established as a state route and state highway and acquired for this improvement is depicted in Appendix "A" and delineated on maps and plans on file in the office of the State Engineer, Intermodal Transportation Division, Phoenix, Arizona, entitled "Right of Way Plans, HOOVER DAM - KINGMAN Highway, Project U-093-A-700 / 093MO001H534701R."

WHEREAS establishment and acquisition of the new right of way as a state route and state highway is necessary for this improvement, and includes authorization pursuant to Arizona Revised Statutes Sections 28-7092 and 28-7094, an estate in fee, or such other interest as required, to include advance, future and early acquisition, including exchanges and donations and material for construction, haul roads and various easements in any property necessary for or incidental to the improvements as delineated on said maps and plans; and

WHEREAS because of these premises, this Board finds public safety, necessity and convenience require the recommended establishment and acquisition of the new right of way as a state route and state highway needed for this improvement; and

RES. NO. 2010-11-A-088

PROJECT: U-093-A-700 / 093M0001H534701R

HIGHWAY: HOOVER DAM - KINGMAN

SECTION: Hoover Dam - Recreation Area

ROUTE NO.: U.S. Route 93

ENG. DIST.: Kingman COUNTY: Mohave

WHEREAS the existing county, town or city roadways as delineated on said maps and plans are hereby established as a state route and state highway by this Resolution action and that no further conveying document is required; therefore, be it

RESOLVED that the recommendation of the Director is adopted and made part of this resolution; be it further

RESOLVED that the right of way depicted in Appendix "A" is hereby designated a state route and state highway, to include any existing county, town or city roadways necessary for or incidental to the improvements as delineated on said maps and plans; be it further

RESOLVED that the Director is hereby authorized to acquire by lawful means pursuant to Arizona Revised Statutes Sections 28-7092 and 28-7094, an estate in fee, or such other interest as required, to include advance, future and early acquisition, including exchanges and donations and material for construction, haul roads, and various easements in any property necessary for or incidental to the improvements as delineated on said maps and plans; be it further

RESOLVED that written notice be provided to the County Board of Supervisors in accordance with Arizona Revised Statute 28-7043, and to the affected governmental jurisdictions for whose local existing roadways are being immediately established as a state route and state highway herein; be it further

RESOLVED that the Director secure an appraisal of the property to be acquired and that necessary parties be compensated; with the exception of any existing county, town or city roadways being immediately established herein as a state route and state highway. Upon failure to acquire said lands by other lawful means, the Director is authorized to initiate condemnation proceedings.

RES. NO. 2010-11-A-088

PROJECT: U-093-A-700 / 093M0001H534701R

HIGHWAY: HOOVER DAM - KINGMAN

SECTION: Hoover Dam - Recreation Area

ROUTE NO.: U.S. Route 93

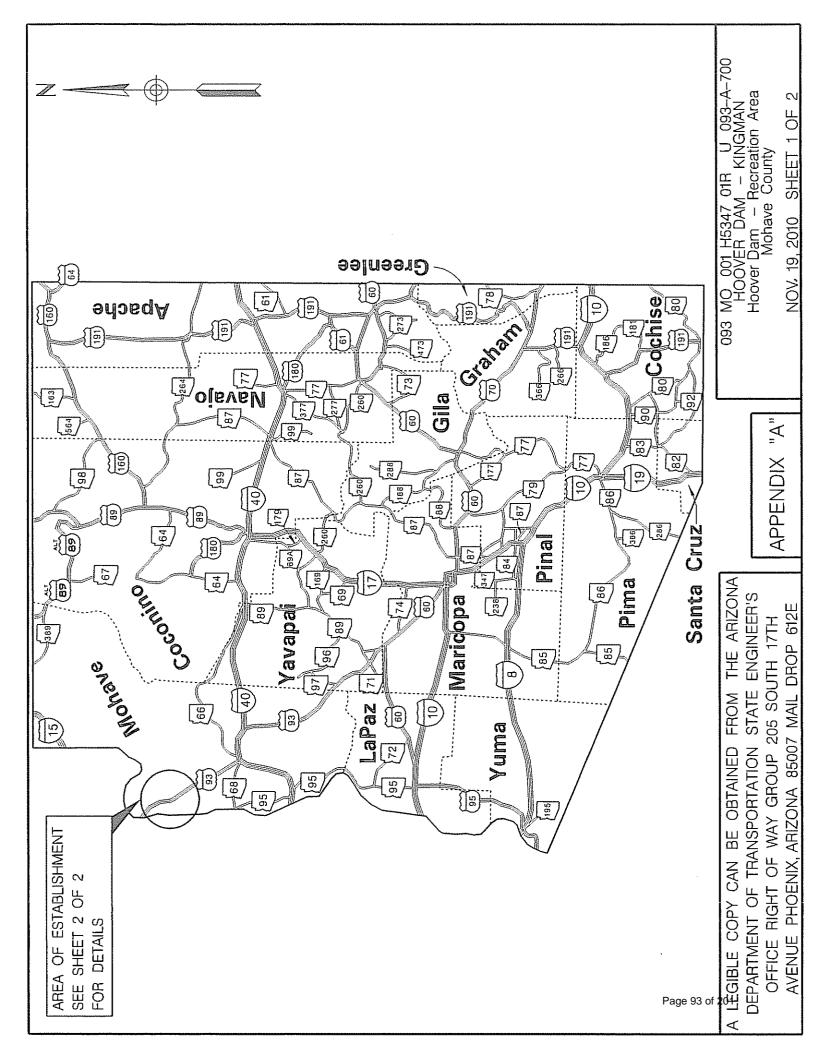
ENG. DIST.: Kingman COUNTY: Mohave

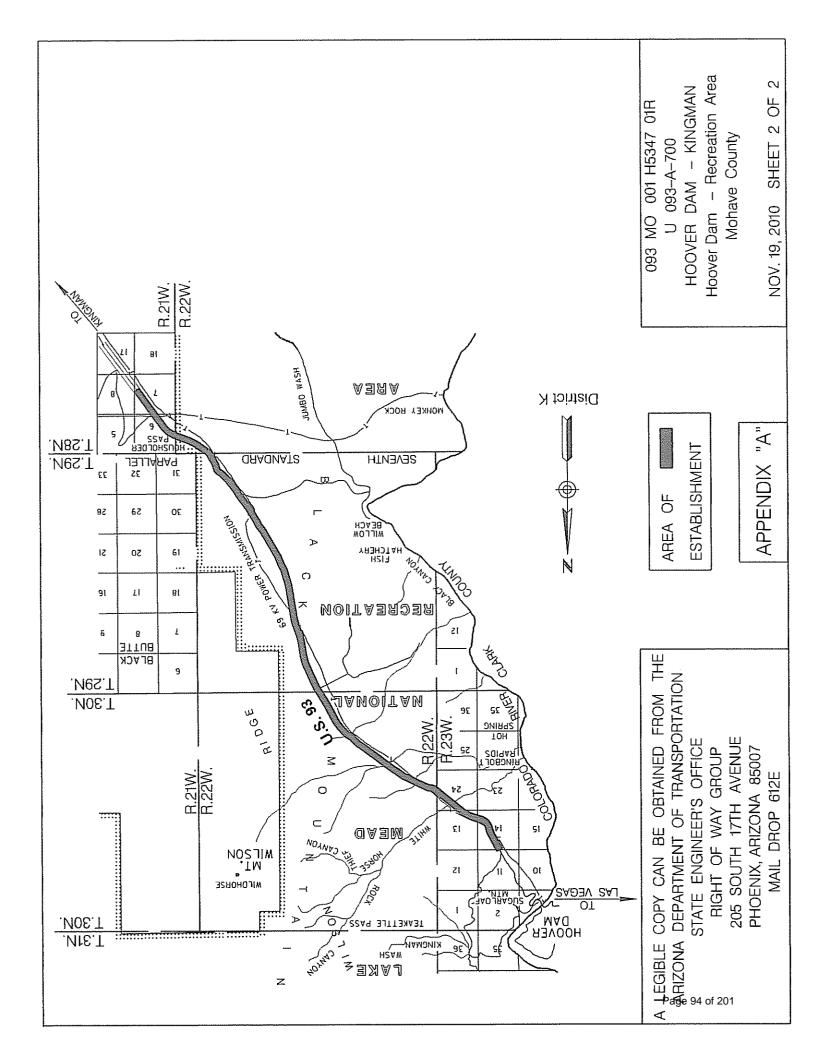
CERTIFICATION

I, JOHN S. HALIKOWSKI, Director of the Arizona Department of Transportation, do hereby certify that the foregoing is a true and correct copy from the minutes of the Transportation Board made in official session on November 19, 2010.

IN WITNESS WHEREOF I have hereunto set my hand and the official seal of the Transportation Board on November 19, 2010.

JOHN S. HALIKOWSKI, Director Arizona Department of Transportation





PRIORITY PLANNING ADVISORY COMMITTEE (PPAC)

FY 2011 - 2015 Transportation Facilities Construction Program Requested Modifications (For discussion and possible action – Jennifer Toth)

*ITEM 9a: Recommended approval of the projects selected by the Transportation Enhancement PAGE 118

Review Committee (TERC), Round 18, 2010

*TERC Projects not recommended in Round 18, 2010 PAGE 146

PAGE 120

*ITEM 9b: ROUTE NO: I-17 @ MP 305.0

COUNTY: Coconino DISTRICT: Flagstaff

SCHEDULE: New Project Request

SECTION: Stoneman - Coconino County Line (NB)

TYPE OF WORK: Pavement preservation

ADVERTISEMENT DATE: 02/01/2011 PROGRAM AMOUNT: New Project PROJECT MANAGER: Yumi Shapiro

PROJECT: H754701C

REQUESTED ACTION: Establish a new pavement preservation project

for \$5,500,000 in the 2011 Highway Construction Program. Project is 6.6 miles in length. **Funds are available from the FY 2011 Pave-**

ment Preservation Fund #72511.

NEW PROGRAM AMOUNT: \$ 5,500,000



*ITEM 9c: ROUTE NO: SR 86 @ MP 132.8

COUNTY: Pima
DISTRICT: Tucson
SCHEDULE: FY 2011

SECTION: Kitt Peak Road Segment

TYPE OF WORK: Roadway widening

ADVERTISEMENT DATE: N/A

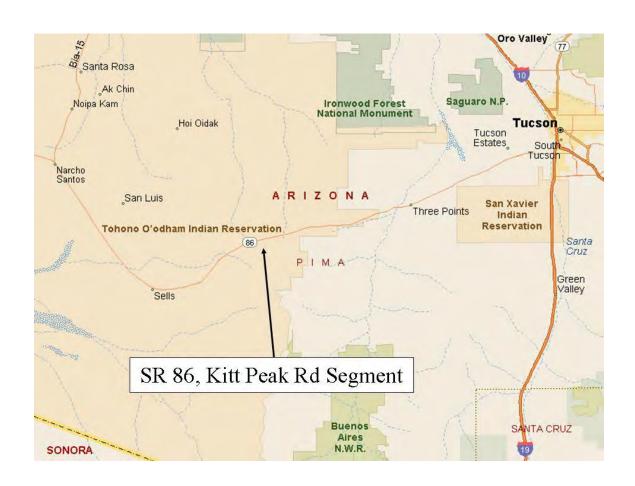
PROGRAM AMOUNT: \$ 6,300,000 PROJECT MANAGER: Jeff Stine

PROJECT: H801001C, Item #13910

REQUESTED ACTION: Defer the project from FY 2011 to FY

2012.

NEW PROGRAM AMOUNT: \$ 6,300,000



PPAC

PAGE 124

*ITEM 9d: ROUTE NO: SR 86 @ MP 160.0

> COUNTY: Pima DISTRICT: Tucson

SCHEDULE: New Project Request

SECTION: Valencia Road - Kinney Road

TYPE OF WORK: Design ADVERTISEMENT DATE: N/A

PROGRAM AMOUNT: New Project Jeff Stine PROJECT MANAGER: H680601D PROJECT:

REQUESTED ACTION: Establish a new design project for

\$4,000,000 in the FY 2011 Highway Construction Program. Funds are available from the FY 2011 Statewide Con-

tingency Fund #72311.

NEW PROGRAM AMOUNT: \$4,000,000

PAGE 125

*ITEM 9e: ROUTE NO: SR 86 @ MP 160.0

> COUNTY: Pima DISTRICT: Tucson

SCHEDULE: New Project Request

SECTION: Valencia Road - Kinney Road TYPE OF WORK: Right of Way acquisition

ADVERTISEMENT DATE: N/A

> PROGRAM AMOUNT: New Project PROJECT MANAGER: Jeff Stine

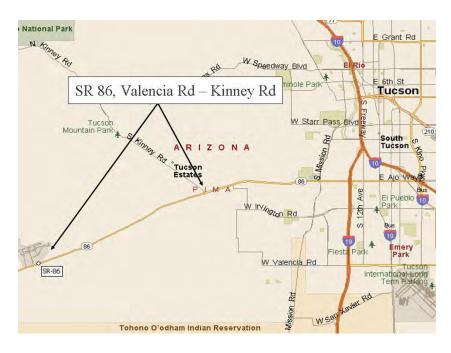
PROJECT: H68602R

REQUESTED ACTION: Establish a new Right of Way project for

\$1,700,000 in the FY 2011 Highway Construction Program. Funds are available from the FY 2011 Statewide Con-

tingency Fund #72311.

NEW PROGRAM AMOUNT: \$ 1,700,000



*ITEM 9f: ROUTE NO: I-10 @ MP 196.4

COUNTY: Pinal
DISTRICT: Tucson

SCHEDULE: New Project Request

SECTION: Earley Road to Jct. I-8

TYPE OF WORK: Right of Way

ADVERTISEMENT DATE: N/A

PROGRAM AMOUNT: New Project
PROJECT MANAGER: Steve Wilson

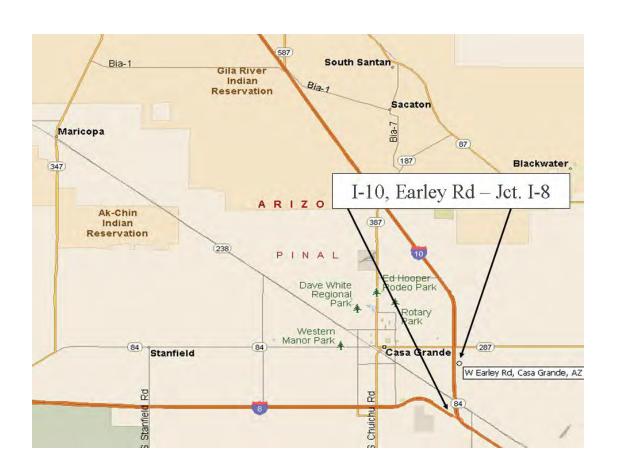
PROJECT: H798402R

REQUESTED ACTION: Establish a new Right of Way project for

\$5,000,000 in the FY 2011 Highway Construction Program. Funds are available from the FY 2011 Statewide Con-

tingency Fund #72311.

NEW PROGRAM AMOUNT: \$5,000,000



*ITEM 9g: ROUTE NO: I-10 @ MP 208.8

COUNTY: Pinal
DISTRICT: Tucson

SCHEDULE: New Project Request

SECTION: SR 87 to Town of Picacho

TYPE OF WORK: Utility relocation

ADVERTISEMENT DATE: N/A

PROGRAM AMOUNT: New Project
PROJECT MANAGER: Steve Wilson

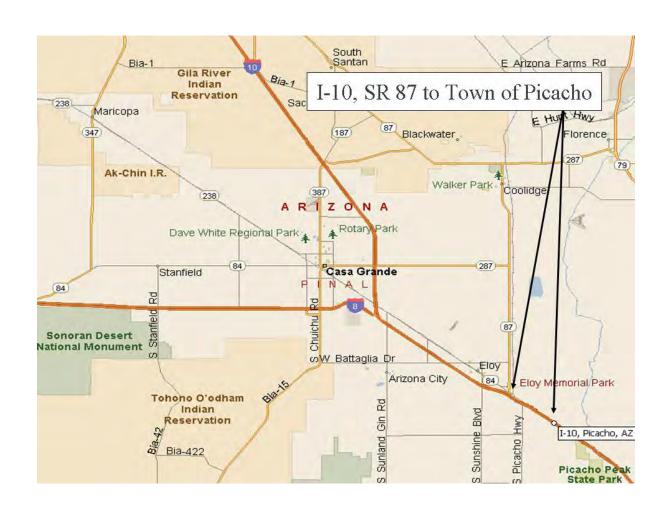
PROJECT: H769601U

REQUESTED ACTION: Establish a new utility project for

\$1,664,000 in the FY 2011 Highway Construction Program. **Funds are available from the FY 2011 Statewide Con-**

tingency Fund #72311.

NEW PROGRAM AMOUNT: \$ 1,664,000



*ITEM 9h: ROUTE NO: SR 303L @ MP 112.0

COUNTY: Maricopa

DISTRICT: Phoenix Construction SCHEDULE: New Project Request

SECTION: Peoria Ave to Waddell Rd

TYPE OF WORK: Utility relocation

ADVERTISEMENT DATE: N/A

PROGRAM AMOUNT: New Project
PROJECT MANAGER: Eric Prosnier

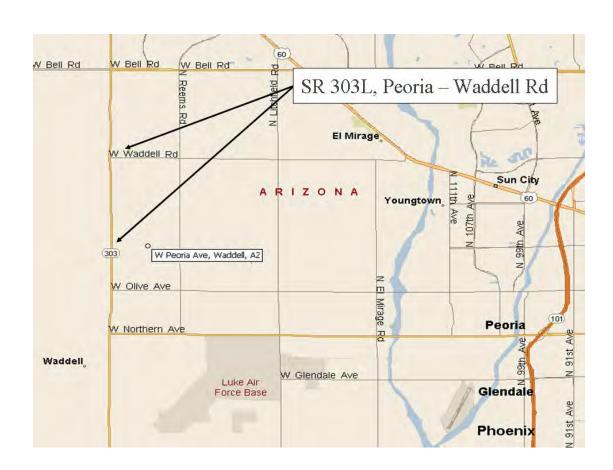
PROJECT: H787501U

REQUESTED ACTION: Establish a new utility project for

\$400,000 in the FY 2011 Highway Construction Program. **Funds are available**

from the RTP Cash Flow.

NEW PROGRAM AMOUNT: \$400,000



*ITEM 9i: ROUTE NO: SR 303L @ MP 114.0

COUNTY: Maricopa

DISTRICT: Phoenix Construction SCHEDULE: New Project Request

SECTION: Waddell Rd to Mountain View Blvd

TYPE OF WORK: Utility relocation

ADVERTISEMENT DATE: N/A

PROGRAM AMOUNT: New Project
PROJECT MANAGER: Eric Prosnier

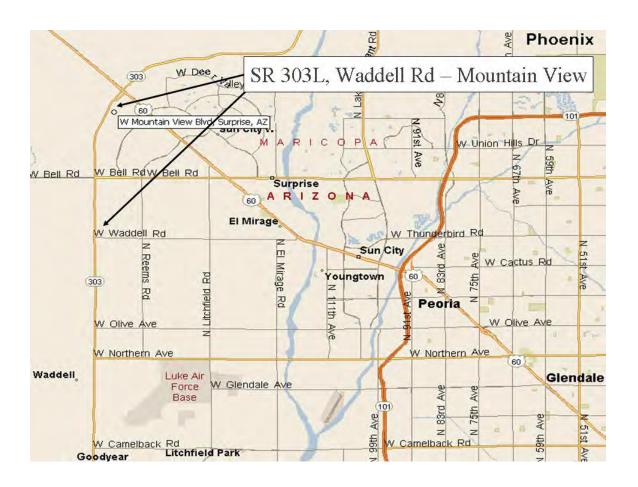
PROJECT: H787601U

REQUESTED ACTION: Establish a new utility project for

\$5,800,000 in the FY 2011 Highway Construction Program. **Funds are avail-**

able from the RTP Cash Flow.

NEW PROGRAM AMOUNT: \$5,800,000



FY 2011 - 2015 Airport Development Program - Requested Modifications (For discussion and possible action – Jennifer Toth)

PAGE 130

*ITEM 9j: AIRPORT NAME: Eloy Municipal

SPONSOR: City of Eloy
AIRPORT CATEGORY: Public GA

SCHEDULE: FY 2011 – 2015

PROJECT #: E1F21

PROGRAM AMOUNT:

New Project

PROJECT MANAGER: Tammy Martelle

PROJECT DESCRIPTION: Remove existing beacon, purchase & install new beacon

REQUESTED ACTION: Recommend STB approval.

FUNDING SOURCES: \$150,000

Sponsor \$3,947

State \$3,948

Total Program \$157,895



*ITEM 9k: AIRPORT NAME: Coolidge Municipal

SPONSOR: City of Coolidge

AIRPORT CATEGORY: Public GA

SCHEDULE: FY 2011 - 2015

PROJECT #: E1F22

PROGRAM AMOUNT:

New Project

PROJECT MANAGER: Tammy Martelle

PROJECT DESCRIPTION: Purchase & install Automatic Weather Observation System

(AWOS)

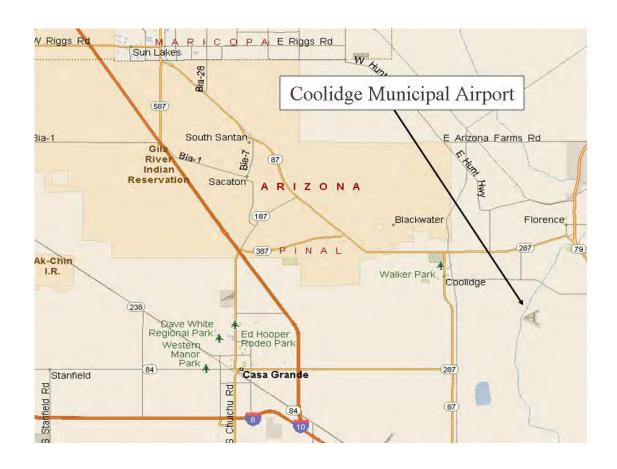
REQUESTED ACTION: Recommend STB approval.

FUNDING SOURCES: \$192,850

Sponsor \$5,075

State \$5,075

Total Program \$203,000



*ITEM 91: AIRPORT NAME: Lake Havasu City

SPONSOR: Lake Havasu City
AIRPORT CATEGORY: Commercial Service

SCHEDULE: FY 2011 – 2015

PROJECT #: E1F23

PROGRAM AMOUNT: New Project

PROJECT MANAGER: Nancy Wiley

PROJECT DESCRIPTION: Install Airfield Guidance Signs; Install Taxiway Lighting

and Markings; Rehabilitate Apron; and miscellaneous Air-

port Improvements

REQUESTED ACTION: Recommend STB approval.

FUNDING SOURCES: \$350,200

 Sponsor
 \$9,216

 State
 \$9,216

Total Program \$368,632



*ITEM 9m: AIRPORT NAME: Springerville Municipal

SPONSOR: Town of Springerville

AIRPORT CATEGORY: Public GA

SCHEDULE: FY 2011 - 2015

PROJECT #: E1F24

PROGRAM AMOUNT:

New Project

PROJECT MANAGER: Nancy Wiley

PROJECT DESCRIPTION: Remove Obstructions (Relocate Obstructions (FBO Build-

ing, Weather Station, T-Hangar) Outside Runway Visibility

Zone), Design Phase 2 and Construction Phase 3

REQUESTED ACTION: Recommend STB approval.

FUNDING SOURCES: \$1,025,000

 Sponsor
 \$26,974

 State
 \$26,973

Total Program \$1,078,947



*ITEM 9n: AIRPORT NAME: Colorado City Municipal

SPONSOR: Town of Colorado City

AIRPORT CATEGORY: Public GA

SCHEDULE: FY 2011 - 2015

PROJECT #: E1F25

PROGRAM AMOUNT: New Project

PROJECT MANAGER: Nancy Wiley

PROJECT DESCRIPTION: Install Precision Approach Path Indicator (PAPI) for Run-

way 2

REQUESTED ACTION: Recommend STB approval.

FUNDING SOURCES: \$245,575

Sponsor \$6,463

State \$6,462

Total Program \$258,500



*ITEM 90: AIRPORT NAME: Flagstaff Pulliam

SPONSOR: City of Flagstaff

AIRPORT CATEGORY: Commercial Service

SCHEDULE: FY 2011 - 2015

PROJECT #: E1F126

PROGRAM AMOUNT:

New Project

PROJECT MANAGER: Nancy Wiley

PROJECT DESCRIPTION: Acquire Snow Removal Equipment; Improve Airport Pave-

ment Markings; Reconstruct South Parallel Taxiway A and Perform Airfield Electrical upgrades – Phase 1 (Design

Only)

REQUESTED ACTION: Recommend STB approval.

FUNDING SOURCES: \$1,223,613

Sponsor \$32,200

State \$32,201

Total Program \$1,288,014



*ITEM 9p: AIRPORT NAME: Glendale Municipal

SPONSOR: City of Glendale

AIRPORT CATEGORY: Reliever

SCHEDULE: FY 2011 - 2015

PROJECT #: E1F27

PROGRAM AMOUNT:

New Project

PROJECT MANAGER: Nancy Wiley

PROJECT DESCRIPTION: 1. Remove obstructions (relocate blast fences near Runway

01 approach end and relocate windcone near Runway 19 approach end). 2. Rehabilitate apron (pavement marking improvements). 3. Construct Runway 01/19 safety area

(construct blast pads at each runway)

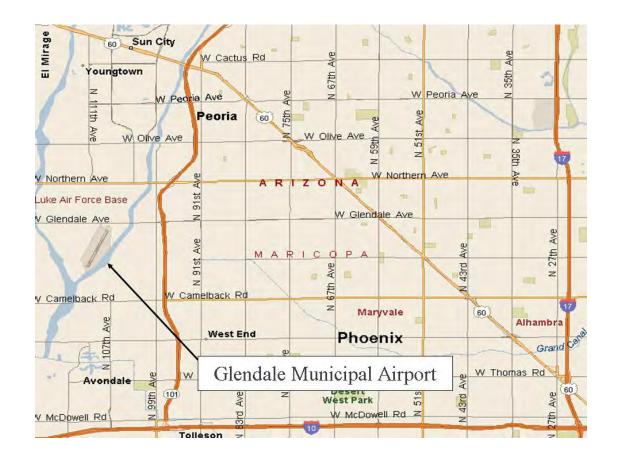
REQUESTED ACTION: Recommend STB approval.

FUNDING SOURCES: \$326,307

Sponsor \$8,587

State \$8,587

Total Program \$343,481



*ITEM 9q: AIRPORT NAME: Payson

SPONSOR: Town of Payson

AIRPORT CATEGORY: Public GA

SCHEDULE: FY 2011 - 2015

PROJECT #: E1F28

PROGRAM AMOUNT: New Project

PROJECT MANAGER: Nancy Wiley

PROJECT DESCRIPTION: Acquire Land for Approaches (Reimbursement for approx.

0.1 acres of land (Parcel A); Acquire Land for Development (Reimbursement for approx. 0.5 acres of land (Parcel A); Improve Runway Safety Area (install runway blast pads on

each end of R)

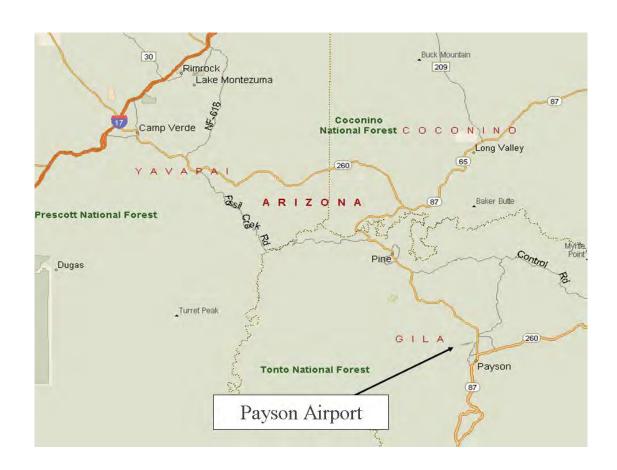
REQUESTED ACTION: Recommend STB approval.

FUNDING SOURCES: \$345,325

Sponsor \$9,088

State \$9,087

Total Program \$363,500



*ITEM 9r: AIRPORT NAME: Page Municipal

SPONSOR: City of Page

AIRPORT CATEGORY: Commercial Service SCHEDULE: FY 2011 – 2015

PROJECT #: E1F29

PROGRAM AMOUNT:

New Project

PROJECT MANAGER: Nancy Wiley

PROJECT DESCRIPTION: Construct North Apron Expansion including Relocation of

T-Hangars Phase 2; Strengthen Apron - Phase 1 (Design

Only)

REQUESTED ACTION: Recommend STB approval.

FUNDING SOURCES: \$97,633

Sponsor \$2,569 **State** \$2,570

Total Program \$102,772



*ITEM 9s: AIRPORT NAME: Winslow-Lindbergh Regional

SPONSOR: City of Winslow

AIRPORT CATEGORY: Public GA

SCHEDULE: FY 2011 – 2015

PROJECT #: E1F30

PROGRAM AMOUNT: New Project

PROJECT MANAGER: Nancy Wiley

PROJECT DESCRIPTION: Rehabilitate Runway 4/22 (Design Only) Phase 1

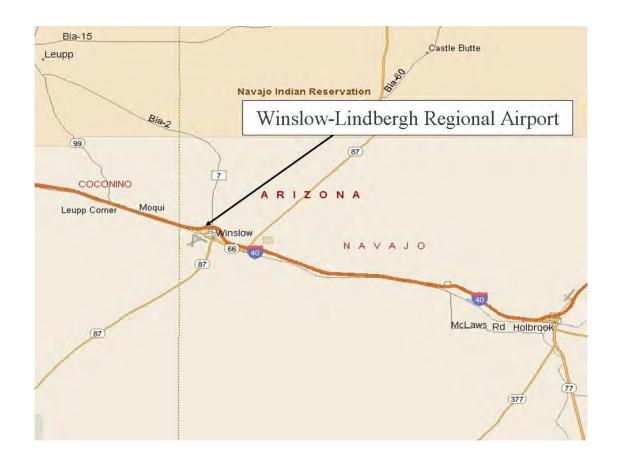
REQUESTED ACTION: Recommend STB approval.

FUNDING SOURCES: \$148,542

Sponsor \$3,909

State \$3,909

Total Program \$156,360



*ITEM 9t: AIRPORT NAME: Yuma MCAS/Yuma International

SPONSOR: Yuma County Airport Authority

AIRPORT CATEGORY: Commercial Service

SCHEDULE: FY 2011 - 2015

PROJECT #: E1F31

PROGRAM AMOUNT: New Project

PROJECT MANAGER: Nancy Wiley

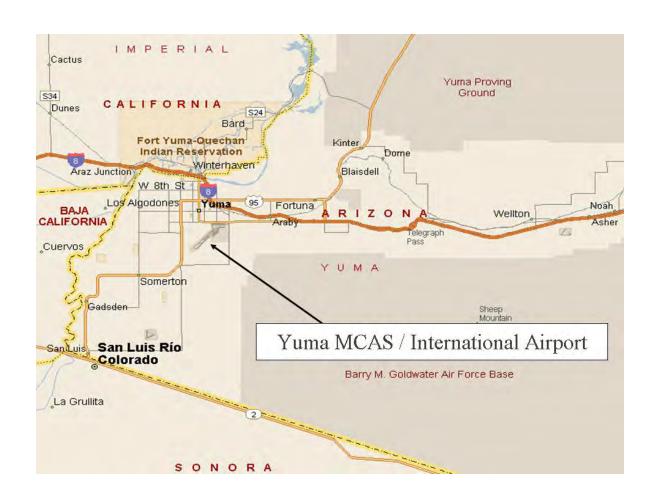
PROJECT DESCRIPTION: Rehabilitate General Aviation Apron – 133,600sy

REQUESTED ACTION: Recommend STB approval.

FUNDING SOURCES: \$2,169,458

Sponsor \$57,091 **State** \$57,091

Total Program \$2,283,640



*ITEM 9u: AIRPORT NAME: Phoenix Goodyear SPONSOR: City of Phoenix

AIRPORT CATEGORY: Reliever

SCHEDULE: FY 2011 - 2015

PROJECT #: E1F32

PROGRAM AMOUNT: New Project

PROJECT MANAGER: Nancy Wiley

PROJECT DESCRIPTION: Strengthen and Widen Taxiway Connectors A7, A6, A5, and

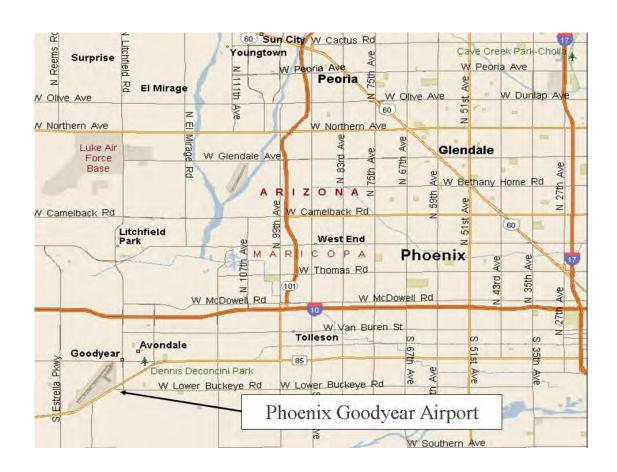
replace A4 (Phase 1)

REQUESTED ACTION: Recommend STB approval.

FUNDING SOURCES: \$1,000,000

Sponsor \$26,316 **State** \$26,316

Total Program \$1,052,632



*ITEM 9v: AIRPORT NAME: Phoenix Deer Valley

SPONSOR: City of Phoenix

AIRPORT CATEGORY: Reliever

SCHEDULE: FY 2011 – 2015

PROJECT #: E1F33

PROGRAM AMOUNT:

New Project

PROJECT MANAGER: Nancy Wiley

PROJECT DESCRIPTION: Rehabilitate South and NW Apron, Phase Ill, including Con-

struct Run-up Area; Install Airfield Guidance Signs/Runway Incursion Caution Bars, including relocating holdlines to meet standards; Rehabilitate Electrical Vault; Install NW

Apron Lighting

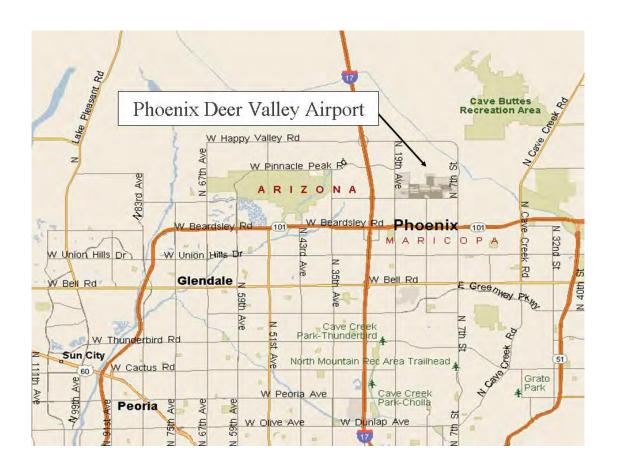
REQUESTED ACTION: Recommend STB approval.

FUNDING SOURCES: \$3,136,441

Sponsor \$82,538

State \$82,538

Total Program \$3,301,517



*ITEM 9w: AIRPORT NAME: Phoenix Sky Harbor International

SPONSOR: City of Phoenix

AIRPORT CATEGORY: Commercial Service

SCHEDULE: FY 2011 - 2015

PROJECT #: E1F34

PROGRAM AMOUNT:
PROJECT MANAGER:
New Project
Nancy Wiley

PROJECT DESCRIPTION: Improve Runway 7R/25L Safety Area

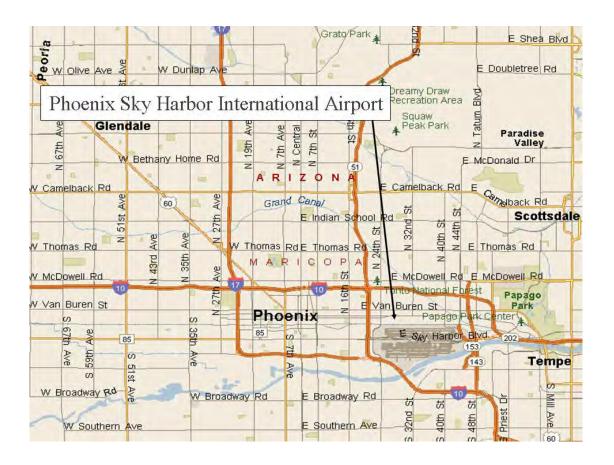
REQUESTED ACTION: Recommend STB approval.

FUNDING SOURCES: \$11,228,933

Sponsor \$1,871,489

State \$1,871,489

Total Program \$14,971,911



*ITEM 9x: AIRPORT NAME: Bisbee Municipal

SPONSOR: City of Bisbee

AIRPORT CATEGORY: Public GA

SCHEDULE: FY 2011 - 2015

PROJECT #: E1F36

PROGRAM AMOUNT: New Project

PROJECT MANAGER: Tammy Martelle

PROJECT DESCRIPTION: Acquire Equipment (Sweeper, Tractor, and Fuel Card

Reader)

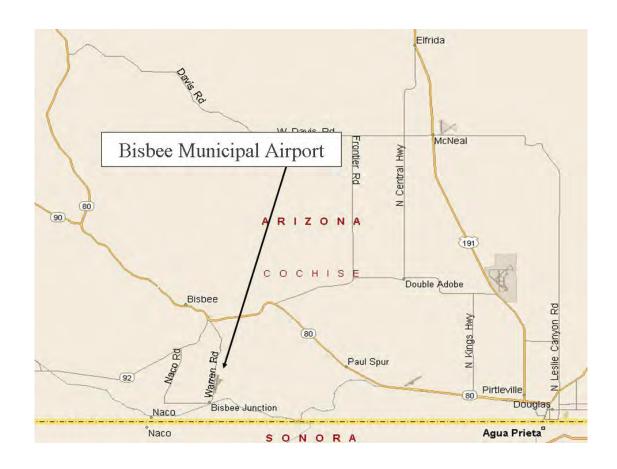
REQUESTED ACTION: Recommend STB approval.

FUNDING SOURCES: \$172,900

Sponsor \$4,550

State \$4,550

Total Program \$182,000



*ITEM 9y: AIRPORT NAME: Ryan Field

SPONSOR: Tucson Airport Authority

AIRPORT CATEGORY: Reliever

SCHEDULE: FY 2011 - 2015

PROJECT #: E1S35

PROGRAM AMOUNT: New Project

PROJECT MANAGER: Tammy Martelle

PROJECT DESCRIPTION: Runway 6L/24R and Taxiway A and Connecting Taxiways

stabilization treatment

REQUESTED ACTION: Recommend STB approval.

FUNDING SOURCES: FAA \$0

Sponsor \$77,404

State \$696,630

Total Program \$774,034



Transportation Enhancement Review Committee Round 18: 2010 Evaluation Recommendations

TERC Ranking	# ddY	Sponsoring Agency	Project Name	Federal Funds Requested		Total Project Cost
			LOCAL APPLICATIONS			
1	PAG - 1L	San Xavier District - Tohono O'odham Nation	San Xavier Road: From Little Nogales to I-19	\$ 420,837.00	\$ 00	446,275.00
2	NACOG - 1L	Winslow	The Station at La Posada Rehab	\$ 750,000.00	\$ 00	2,650,210.00
က	MAG - 1L	Phoenix	Roosevelt Row Pedestrian Project	\$ 750,000.00	00	800,273.00
4	SEAGO - 1L	Safford	Main Street Intersection and Streetscape Improvement Project	\$ 659,806.00	\$ 00	699,688.00
2	FMPO -1L	Flagstaff	Fourth St. FUTS Trail from Huntington Dr. to Butler Ave	\$ 646,908.00	\$ 00	745,011.00
9	PAG - 2L	Pima County	Sabino High School Bicycle Safety Enhancements	\$ 750,000.00	\$ 00	802,844.00
7	CAAG - 4L	Coolidge	Central Avenue (Arizona Blvd to Main Street) Pedestrian and Streetscape	\$ 750,000.00	\$ 00	801,081.00
8	YMPO - 3L	Yuma	West Main Canal Multi-use Path	\$ 749,921.00	\$ 00	795,250.00
6	PAG - 5L	Tucson	Liberty Bicycle Boulevard Los Reales Rd to 43rd St	\$ 749,968.00	\$ 00	795,300.00
10	CYMPO - 3L	Prescott	Prescott W. Gurley Street Pedestrian Enhancements	\$ 395,033.00	\$ 00	418,911.00
11	MAG - 8L	Valley Metro	Bicycle Pedestrian Statewide Safety Education Project	\$ 750,000.00	\$ 00	795,977.00
12	MAG - 2L	Queen Creek	Queen Creek Wash MUP	\$ 610,459.00	\$ 00	652,358.00
13	NACOG - 6L	Navajo County	Woodruff-Snowflake Road Bridge over Little Colorado River Rehab	\$ 750,000.00	\$ 00	1,175,500.00
14	PAG - 3L	Pima County/Tucson	Rillito Riverpath and Camino de la Tierra Bicycle and Pedestrian Enhancements	\$ 750,000.00	\$ 00	1,293,860.00
15	SEAGO - 4L	Sierra Vista	Shared Use Pathway Connectivity Project	\$ 540,030.00	00 \$	572,673.00
16	PAG - 4L	Pima County/Tucson	Pantano Riverpath Bicycle and Ped Enhancements	\$ 689,741.00	\$ 00	734,433.00
17	YMPO - 1L	Somerton	Cesar Chavez Multi-use Pathway	\$ 741,434.00	\$ 00	786,250.00

TERC Ranking	# ddV	Sponsoring Agency	Project Name	Federal Funds Requested	Total Project Cost
18	SEAGO - 2L	Willcox	Arizona Ave Sidewalk Safety Project Phase I	\$ 656,953.00	\$ 696,663.00
19	SEAGO - 3L	Graham County	Golf Course Rd. Shared Use Pathway	\$ 641,749.00 \$	\$ 680,540.00
20	NACOG - 3L	Show Low	Old Downtown Pedestrian Enhancements	\$ 700,055.00	\$ 747,370.00
			TOTAL	\$ 13,452,894.00	\$ 17,090,467.00

ALLOCATION AMOUNT: \$14,000,000 - Remaining Balance of Federal Funds is \$547,106

			STATE APPLICATIONS				
21			State Route 92 & Naco Highway				
i	SEAGO - 1S	Safford District	Accessibility - Bisbee	\$ 942	942,656.00	S	999,635.00
22	FMPO - 1S	Flagstaff District	Country Club Boulevard FUTS Trail - Flaostaff	\$ 638	638.784.00	ь	677.395.00
ć		þ	US 60 Multi-use Path & Sidewalks - Show				
73	NACOG - 1S	Globe District	Low	\$ 756	756,522.00	s	802,250.00
70			Historic Preservation & Arizona's Significant				
74	SW - 1S	ADOT	Historic Roads - Statewide	\$ 187,	187,374.00	\$	198,700.00
25	SEAGO - 2S	Safford District	SR 90 Ped Walkway - Huachica	439	439 297 00	€.	465 850 00
) i		IIS 60 Main Street Streetscape -		2	+	
56	NACOG - 2S	Globe District	Springerville	\$ 680	680,734.00	↔	721,881.00
0		Phoenix Constr	Rio Salado Underpass at ADOT 101 & 202				
/7	MAG - 1S	District	- Tempe	\$ 943,	943,000.00	s	1,342,494.00
ac			State Route 86 Pedestrian Bridges - Sells,				
07	PAG - 1S	Tucson District	Tohono O'odham Nation	\$ 822,	822,776.00	S	877,509.00
o c			Esperanza Boulervard at I-19 Pedestrain				
87	PAG - 2S	Tucson District	Enhancement - Green Valley	\$ 287,	287,051.00	\$	304,402.00
00			White Spar Rd - Bikeway & Walkway Phase				
00	CYMPO - 1S	Prescott District	3 - Prescott	\$ 877	877,489.00	\$	935,529.00
31		:	\ \ \ \ \ \ \ \ \ \ \ \ \ \ \ \ \ \ \		0	•	1
	YMPO - 1S	Yuma District	Fourth Avenue Gateway - Yuma	\$ 942,	942,780.00	S	999,767.00
33			State Koute 191 Sidewalk Project Phase II -			,	
35	SEAGO - 3S	Safford District	Safford	\$ 294,	294,728.00	s	312,543.00
			TOTAL	\$ 7,813,	7,813,191.00	₩	8,637,955.00

ALLOCATION AMOUNT: \$8,000,000 - Remaining Balance of Federal Funds is \$186,809



ARIZONA DEPARTMENT OF TRANSPORTATION INTERMODAL TRANSPORTATION DIVISION WER DRR DECLIEST FORM (version 2.0)

WEB PRB REQUEST FORM (version 3.0)

At Phone #:

1. PRB MEETING DATE:10/05/2010

2. Phone Teleconference?No

Video Teleconference?No Click here to view all previous PRB Actions for this project

GENERAL INFORMATION

3. Form Date: 4. Project Manager / Presenter Information:

 10/07/2010
 Yumi Shapiro
 (602) 712-7983

 5. Form Created By:
 9580 Design Section B
 205 S 17th Ave, 113, 121F

Yumi Shapiro

PROJECT INFORMATION

6. Project Location / Name: 7. Type of Work:

Stoneman - Coconino County Line (NB)

AC & AR-ACFC Mill and Replace

11. County: 14. Len (mi.): 8. CPS Id: 9. District: 10. Route: 12. Beg MP: 13. TRACS #: 15. Fed ID #: ML1J Flagstaff I-17 NB Coconino 305.00 H754701C 6.6 017-B(207)A

PROJECT REQUEST SUMMARY

16. Original Program Budget (in \$000): 17. Original Program Item # (Current 5 Yr Program):

 18. Current Approved
 18a. (+/-) Program Budget
 18b. Total Program Budget

 Program Budget (in \$000):
 Request (in \$000):
 After Request (in \$000):

 0
 5.500
 5.500

19. Currently Approved Budget Funding List:

19a. New / Budget Change Request Funding List:

<u>Amount (in \$000):</u> <u>Fund Item #:</u> <u>Amount (in \$000):</u> 5,500 <u>Fund Item #:</u> 72511

<u>Comments:</u> <u>Details:</u> <u>Comments:</u> <u>Details:</u>

FY:2011-PAVEMENT

PRESERVATION-Pavement

Preservation

20. JPA #s:

CURRENTLY APPROVED SCHEDULE CHANGE REQUEST / NEW PROJECT SCHEDULE

21. Current Fiscal Year: 2011

22. Current Bid Pkg Ready Date:22a. Request Bid Pkg Ready Date to:12/17/201023. Current Bid Adv Date:23a. Request Bid Adv Date to:02/01/2011

ADDITIONAL DETAILS

 24a. Scope Changed?No
 24c. Work Type Changed?No

 24b. Project Name/Location Changed?No
 24d. What is the current Stage?Stage IV

 Have ENVIRONMENTAL Clearance?NO
 Have MATERIALS Memo?YES

 Have U&RR Clearance?YES
 Have C&S Approval?YES

 Have R/W Clearance?YES
 Have CUSTOMIZED Schedule?YES

 Scoping Document Completed?NA

25. DESCRIPTION OF REQUEST:

Establish new project. The scope of work include milling, replacing the AC pavement, new guardrail installation & superelevation correction.

26. JUSTIFICATION:

The purpose of the project is to maintain the pavement structural integrity and to improve the roadway ride and safety as part of the pavement preservation program.

27. CONCERNS OF THE PROJECT TEAM REGARDING THE REQUEST:

28. OTHER ALTERNATIVES:

REQUESTED ACTIONS:

Establish a New Project.
Request to be in PPAC Agenda for 11/3/2010.

APPROVED/RECOMMENDED ACTIONS:

Item(s) Approved. Subject to PPAC Approval.





ARIZONA DEPARTMENT OF TRANSPORTATION INTERMODAL TRANSPORTATION DIVISION WER BER BEQUEST FORM (vorsion 2.0)

At Phone #:

WEB PRB REQUEST FORM (version 3.0)

1. PRB MEETING DATE:10/12/2010

2. Phone Teleconference?No

Video Teleconference?No

Click here to view all previous PRB Actions for this project

GENERAL INFORMATION

3. Form Date: 4. Project Manager / Presenter Information:

10/12/2010 Jeff Stine (520) 388-4260

5. Form Created By: 9210 Statewide Project Management 1221 S 2nd Ave., 7100

Jeff Stine

PROJECT INFORMATION

6. Project Location / Name: 7. Type of Work:
KITT PK ROAD SEGMENT ROADWAY WIDENING

8. CPS Id: 9. District: 10. Route: 11. County: 12. Beg MP: 13. TRACS #: 14. Len (mi.): 15. Fed ID #:

GY1H Tucson 86 Pima 132.8 H801001C 4.0

PROJECT REQUEST SUMMARY

16. Original Program Budget (in \$000): 17. Original Program Item # (Current 5 Yr Program): 13910

18. Current Approved18a. (+/-) Program Budget18b. Total Program BudgetProgram Budget (in \$000):Request (in \$000):After Request (in \$000):

6,300 00 6,300

19. Currently Approved Budget Funding List: 19a. New / Budget Change Request Funding List:

<u>Amount (in \$000):</u> 6,300 <u>Fund Item #:</u> 13910 <u>Amount (in \$000):</u> 00 <u>Fund Item #:</u>

<u>Comments:</u> <u>Details:</u> <u>Comments:</u> <u>Details:</u>

RURAL CORRIDOR FY:2011-KITT PEAK ROAD FY:2011-CONTINGENCY-Pro
RECONSTRUCTION SEGMENT-Roadway widening gram Cost Adjustments

I certify that I have verified AND received approval for ALL of the new Funding Sources listed above.

20. JPA #s:

CURRENTLY APPRO	VED SCHEDULE	CHANGE REQUEST / NEW I	PROJECT SCHEDULE
21. Current Fiscal Year:	11	21a. Request Fiscal Year to:	12
22. Current Bid Pkg Ready Date:	TBD	22a. Request Bid Pkg Ready Date to:	
23. Current Bid Adv Date:	TBD	23a. Request Bid Adv Date to:	

ADDITIONAL DETAILS

24a. Scope Changed? No	24c. Work Type Changed?No
24b. Project Name/Location Changed?No	24d. What is the current Stage? Pre Stage II
Have ENVIRONMENTAL Clearance?NO	Have MATERIALS Memo?NO
Have U&RR Clearance?NO	Have C&S Approval?NO
Have R/W Clearance?NO	Have CUSTOMIZED Schedule?NO
Scoping Document Completed?NO	

25. DESCRIPTION OF REQUEST:

Defer construction of this project to FY12.

26. JUSTIFICATION:

Construction of this project is deferred to FY12 because design of this segment has just begun and adjacent construction will not be done until Fall of 2011.

27. CONCERNS OF THE PROJECT TEAM REGARDING THE REQUEST:

28. OTHER ALTERNATIVES:

REQUESTED ACTIONS:

Change in FY.

Request to be in PPAC Agenda for 11/3/2010.

APPROVED/RECOMMENDED ACTIONS:

Item(s) Approved. Subject to PPAC Approval.



ARIZONA DEPARTMENT OF TRANSPORTATION INTERMODAL TRANSPORTATION DIVISION WER DRA DECLIEST FORM (version 2.0)

WEB PRB REQUEST FORM (version 3.0)

1. PRB MEETING DATE:10/12/2010

2. Phone Teleconference?No

At Phone #:

Video Teleconference?No

Click here to view all previous PRB Actions for this project

GENERAL INFORMATION

3. Form Date: 4. Project Manager / Presenter Information:

10/12/2010 Jeff Stine (520) 388-4260

5. Form Created By: 9210 Statewide Project Management 1221 S 2nd Ave., 7100

Jeff Stine

PROJECT INFORMATION

6. Project Location / Name: 7. Type of Work:

VALENCIA ROAD - KINNEY ROAD DESIGN

<u>8. CPS Id:</u> <u>9. District:</u> <u>10. Route:</u> <u>11. County:</u> <u>12. Beg MP:</u> <u>13. TRACS #:</u> <u>14. Len (mi.):</u> <u>15. Fed ID #:</u> AZ1G Tucson 86 Pima 160.0 H680601D 7.0 086-A(210)A

PROJECT REQUEST SUMMARY

16. Original Program Budget (in \$000): 17. Original Program Item # (Current 5 Yr Program):

18. Current Approved18a. (+/-) Program Budget18b. Total Program BudgetProgram Budget (in \$000):Request (in \$000):After Request (in \$000):

0 4,000 4,000

19. Currently Approved Budget Funding List: 19a. New / Budget Change Request Funding List:

Amount (in \$000): Fund Item #: Amount (in \$000): 4,000 Fund Item #: 72311

<u>Comments:</u> <u>Details:</u> <u>Comments:</u> <u>Details:</u>

FY:2011-CONTINGENCY-Pro

gram Cost Adjustments

I certify that I have verified AND received approval for ALL of the new Funding Sources listed above.

20. JPA #s:

CURRENTLY APPROVED SCHEDULE CHANGE REQUEST / NEW PROJECT SCHEDULE

21. Current Fiscal Year: 21a. Request Fiscal Year to: 11

22. Current Bid Pkg Ready Date:TBD22a. Request Bid Pkg Ready Date to:23. Current Bid Adv Date:TBD23a. Request Bid Adv Date to:

ADDITIONAL DETAILS

 24a. Scope Changed?No
 24c. Work Type Changed?No

 24b. Project Name/Location Changed?No
 24d. What is the current Stage?Pre Stage II

 Have ENVIRONMENTAL Clearance?NO
 Have MATERIALS Memo?NO

 Have U&RR Clearance?NO
 Have C&S Approval?NO

 Have R/W Clearance?NO
 Have CUSTOMIZED Schedule?NO

 Scoping Document Completed?NO

25. DESCRIPTION OF REQUEST:

Establish a new design project for SR 86 Valencia to Kinney.

26. JUSTIFICATION:

The construction of this project is programmed for FY13.

27. CONCERNS OF THE PROJECT TEAM REGARDING THE REQUEST:

28. OTHER ALTERNATIVES:

REQUESTED ACTIONS:

Establish a New Project.

Request to be in PPAC Agenda for 11/3/2010 .

APPROVED/RECOMMENDED ACTIONS:

Item(s) Approved. Subject to PPAC Approval.



Page 124 of 201

ARIZONA DEPARTMENT OF TRANSPORTATION INTERMODAL TRANSPORTATION DIVISION

WEB PRB REQUEST FORM (version 3.0)

1. PRB MEETING DATE:10/12/2010

2. Phone Teleconference?No

At Phone #: Video Teleconference?No

Click here to view all previous PRB Actions for this project

GENERAL INFORMATION

4. Project Manager / Presenter Information: 3. Form Date:

10/12/2010 Jeff Stine (520) 388-4260

9210 Statewide Project Management 1221 S 2nd Ave, , T100 5. Form Created By:

Jeff Stine

PROJECT INFORMATION

6. Project Location / Name: 7. Type of Work: VALENCIA ROAD - KINNEY ROAD R/W ACQUISITION

11. County: 15. Fed ID #: 8. CPS Id: 9. District: 10. Route: 12. Beg MP: 13. TRACS #: 14. Len (mi.):

AZ1G Tucson 86 Pima 160.0 H680602R STP

(Tracs# not in Adv)

PROJECT REQUEST SUMMARY

16. Original Program Budget (in \$000): 17. Original Program Item # (Current 5 Yr Program): 11508

18. Current Approved 18a. (+/-) Program Budget 18b. Total Program Budget Program Budget (in \$000): Request (in \$000): After Request (in \$000): 1.700 1.700

19. Currently Approved Budget Funding List: 19a. New / Budget Change Request Funding List:

Amount (in \$000): Fund Item #: Amount (in \$000): 1,700 Fund Item #: 72311

Comments: Details: Comments: Details:

FY:2011-CONTINGENCY-Pro

gram Cost Adjustments

I certify that I have verified AND received approval for ALL of the new Funding Sources listed above.

20. JPA #s:

CHANGE REQUEST / NEW PROJECT SCHEDULE CURRENTLY APPROVED SCHEDULE

21. Current Fiscal Year: 21a. Request Fiscal Year to:

22. Current Bid Pkg Ready Date: **TBD** 22a. Request Bid Pkg Ready Date to:

23. Current Bid Adv Date: **TBD** 23a. Request Bid Adv Date to:

ADDITIONAL DETAILS

24a. Scope Changed? No 24c. Work Type Changed? No 24b. Project Name/Location Changed? No 24d. What is the current Stage? Pre Stage II **Have ENVIRONMENTAL Clearance?**NO **Have MATERIALS Memo?**NO Have U&RR Clearance?NO Have C&S Approval?NO Have CUSTOMIZED Schedule?NO Have R/W Clearance?NO **Scoping Document Completed?**NO

25. DESCRIPTION OF REQUEST:

Establish new project for R/W aquisitions.

26. JUSTIFICATION:

The construction of this project is programmed for FY 13.

27. CONCERNS OF THE PROJECT TEAM REGARDING THE REQUEST:

28. OTHER ALTERNATIVES:

REQUESTED ACTIONS:

Establish a New Project.

Request to be in PPAC Agenda for 11/3/2010.

APPROVED/RECOMMENDED ACTIONS:

Item(s) Approved. Subject to PPAC Approval.



Page 125 of 201

ARIZONA DEPARTMENT OF TRANSPORTATION INTERMODAL TRANSPORTATION DIVISION

WEB PRB REQUEST FORM (version 3.0)

1. PRB MEETING DATE:10/19/2010

2. Phone Teleconference?No

At Phone #:

Video Teleconference?No Click here to view all previous PRB Actions for this project

GENERAL INFORMATION

4. Project Manager / Presenter Information: 3. Form Date:

10/19/2010 Steve Wilson (520) 262-3247

9210 Statewide Project Management 2082 E Hwy 70, Safford, AZ, Mail Drop S400 5. Form Created By:

Steve Wilson

PROJECT INFORMATION

6. Project Location / Name: 7. Type of Work: Earley Road to Jct I-8 Right of Way

9. District: 11. County: 14. Len (mi.): 8. CPS Id: 10. Route: 12. Beg MP: 13. TRACS #: 15. Fed ID #:

JW1K Tucson I-10 Pinal 196.42 H798402R 2.92

(Tracs# not in Adv)

PROJECT REQUEST SUMMARY

16. Original Program Budget (in \$000): 17. Original Program Item # (Current 5 Yr Program):

18. Current Approved 18a. (+/-) Program Budget 18b. Total Program Budget Program Budget (in \$000): Request (in \$000): After Request (in \$000): 5.000 5.000

19. Currently Approved Budget Funding List: 19a. New / Budget Change Request Funding List:

Amount (in \$000): Fund Item #: Amount (in \$000): 5,000 Fund Item #: 72311

Comments: **Details:** Comments: Details:

FY:2011-CONTINGENCY-Pro

gram Cost Adjustments

I certify that I have verified AND received approval for ALL of the new Funding Sources listed above.

20. JPA #s:

CURRENTLY APPROVED SCHEDULE CHANGE REQUEST / NEW PROJECT SCHEDULE

21. Current Fiscal Year: 21a. Request Fiscal Year to: 2011

22. Current Bid Pkg Ready Date: 22a. Request Bid Pkg Ready Date to:

23. Current Bid Adv Date: 23a. Request Bid Adv Date to:

ADDITIONAL DETAILS

24a. Scope Changed?No	24c. Work Type Changed?No
24b. Project Name/Location Changed?No	24d. What is the current Stage? Pre Stage II
Have ENVIRONMENTAL Clearance?NO	Have MATERIALS Memo?NO
Have U&RR Clearance?NO	Have C&S Approval?NO
Have R/W Clearance?NO	Have CUSTOMIZED Schedule? YES
Scoping Document Completed?NO	

25. DESCRIPTION OF REQUEST:

Establish new right of way project. Fund with \$5.0 million from Contingency.

26. JUSTIFICATION:

Approximately 50 ac of new right of way is required.

27. CONCERNS OF THE PROJECT TEAM REGARDING THE REQUEST:

28. OTHER ALTERNATIVES:

REQUESTED ACTIONS:

Establish a New Project.

Request to be in PPAC Agenda for 11/3/2010 .

APPROVED/RECOMMENDED ACTIONS:

Item(s) Approved. Subject to PPAC Approval.



Page 126 of 201

ARIZONA DEPARTMENT OF TRANSPORTATION INTERMODAL TRANSPORTATION DIVISION

WEB PRB REQUEST FORM (version 3.0)

1. PRB MEETING DATE:10/19/2010

2. Phone Teleconference?No

At Phone #:

Video Teleconference?No Click here to view all previous PRB Actions for this project

GENERAL INFORMATION

4. Project Manager / Presenter Information: 3. Form Date:

10/19/2010 Steve Wilson (520) 262-3247

9210 Statewide Project Management 2082 E. Hwy 70, Safford, AZ, Mail Drop S400 5. Form Created By:

Steve Wilson

PROJECT INFORMATION

6. Project Location / Name: 7. Type of Work: SR 87 to Town of Picacho **Utility Relocation**

Fund Item #:

10. Route: 11. County: 8. CPS Id: 9. District: 12. Beg MP: 13. TRACS #: 14. Len (mi.): 15. Fed ID #:

SX1J Tucson I-10 Pinal 208.79 H769601U 4.21

PROJECT REQUEST SUMMARY

16. Original Program Budget (in \$000): 17. Original Program Item # (Current 5 Yr Program):

18. Current Approved 18a. (+/-) Program Budget 18b. Total Program Budget Program Budget (in \$000): Request (in \$000): After Request (in \$000): 1.664 1.664

19. Currently Approved Budget Funding List: 19a. New / Budget Change Request Funding List:

Comments: Details: Comments: Details:

FY:2011-CONTINGENCY-Pro

Fund Item #:

gram Cost Adjustments

72311

20. JPA #s:

Amount (in \$000):

CURRENTLY APPROVED SCHEDULE CHANGE REQUEST / NEW PROJECT SCHEDULE

Amount (in \$000):

1,664

21. Current Fiscal Year: 2011 21a. Request Fiscal Year to:

22. Current Bid Pkg Ready Date: 22a. Request Bid Pkg Ready Date to:

23. Current Bid Adv Date: 23a. Request Bid Adv Date to:

ADDITIONAL DETAILS

24a. Scope Changed? No 24c. Work Type Changed? No 24b. Project Name/Location Changed?No 24d. What is the current Stage? Stage III **Have ENVIRONMENTAL Clearance?**NO **Have MATERIALS Memo?**NO Have U&RR Clearance?NO Have C&S Approval?NO Have CUSTOMIZED Schedule?YES Have R/W Clearance?NO **Scoping Document Completed?**NO

25. DESCRIPTION OF REQUEST:

Establish a new project to relocate utilities.

26. JUSTIFICATION:

The realignment of I-10 through Picacho necessitates utility relocations.

27. CONCERNS OF THE PROJECT TEAM REGARDING THE REQUEST:

28. OTHER ALTERNATIVES:

REQUESTED ACTIONS:

Establish a New Project.

Request to be in PPAC Agenda for 11/3/2010.

APPROVED/RECOMMENDED ACTIONS:

Item(s) Approved. Subject to PPAC Approval.



Page 127 of 201

ARIZONA DEPARTMENT OF TRANSPORTATION INTERMODAL TRANSPORTATION DIVISION WEB PRB REQUEST FORM (version 3.0)

WEB PRB REQUEST FORM (Version 1. PRB MEETING DATE:10/19/2010

2. Phone Teleconference?No Video Teleconference?No At Phone #:

GENERAL INFORMATION

3. Form Date: 4. Project Manager / Presenter Information:

10/20/2010 Eric Prosnier (602) 712-8495

5. Form Created By: 9250 Valley Project Management 1611 W Jackson St, , EM01

Eric Prosnier

PROJECT INFORMATION

6. Project Location / Name: 7. Type of Work:
PEORIA AVENUE TO WADDELL ROAD UTILITY RELOCATION

8. CPS Id: 9. District: 10. Route: 11. County: 12. Beg MP: 13. TRACS #: 14. Len (mi.): 15. Fed ID #:

Phoenix 303L Maricopa 112 H787501U 2.0

PROJECT REQUEST SUMMARY

16. Original Program Budget (in \$000): 17. Original Program Item # (Current 5 Yr Program):

18. Current Approved18a. (+/-) Program Budget18b. Total Program BudgetProgram Budget (in \$000):Request (in \$000):After Request (in \$000):

0 400 400

19. Currently Approved Budget Funding List: 19a. New / Budget Change Request Funding List:

Amount (in \$000): Fund Item #: Amount (in \$000): 400 Fund Item #: OTHR11

 Comments:
 Details:
 Comments:
 Details:

 RTP CASH FLOW
 FY:0-.-.

20. JPA #s:

CURRENTLY APPROVED SCHEDULE CHANGE REQUEST / NEW PROJECT SCHEDULE

21. Current Fiscal Year: 21a. Request Fiscal Year to: 11

22. Current Bid Pkg Ready Date: TBD 22a. Request Bid Pkg Ready Date to: 23a. Request Bid Ady Date to:

ADDITIONAL DETAILS

 24a. Scope Changed?No
 24c. Work Type Changed?No

 24b. Project Name/Location Changed?No
 24d. What is the current Stage? Stage IV

 Have ENVIRONMENTAL Clearance?YES
 Have MATERIALS Memo?NO

 Have U&RR Clearance?NO
 Have C&S Approval?NO

 Have R/W Clearance?NO
 Have CUSTOMIZED Schedule?YES

APPROVED/RECOMMENDED ACTIONS:

Scoping Document Completed?YES

25. DESCRIPTION OF REQUEST:

Establish and fund utility project. **26. JUSTIFICATION:**

Fund utility relocation project in advance of construction project.

27. CONCERNS OF THE PROJECT TEAM REGARDING THE REQUEST:

28. OTHER ALTERNATIVES:

REQUESTED ACTIONS:

Establish a New Project. Iltem(s) Approved. Subject to PPAC Approval.

Request to be in PPAC Agenda for 11/3/2010 .

PRB APPROVED

ARIZONA DEPARTMENT OF TRANSPORTATION INTERMODAL TRANSPORTATION DIVISION WEB PRB REQUEST FORM (version 3.0)

At Phone #:

1. PRB MEETING DATE:10/19/2010

2. Phone Teleconference?No

Video Teleconference?No

GENERAL INFORMATION

3. Form Date: 4. Project Manager / Presenter Information:

10/20/2010 Eric Prosnier (602) 712-8495

5. Form Created By:

Eric Prosnier

9250 Valley Project Management 1611 W Jackson St, , EM01

PROJECT INFORMATION

6. Project Location / Name: 7. Type of Work:
WADDELL ROAD TO MOUNTAIN VIEW BOULEVARD UTILITY RELOCATION

8. CPS Id: 9. District: 10. Route: 11. County: 12. Beg MP: 13. TRACS #: 14. Len (mi.): 15. Fed ID #:

Phoenix 303L Maricopa 114.0 H787601U 4.0

PROJECT REQUEST SUMMARY

16. Original Program Budget (in \$000): 17. Original Program Item # (Current 5 Yr Program):

18. Current Approved18a. (+/-) Program Budget18b. Total Program BudgetProgram Budget (in \$000):Request (in \$000):After Request (in \$000):

0 5,800 5,800

19. Currently Approved Budget Funding List:

19a. New / Budget Change Request Funding List:

Amount (in \$000): Fund Item #: Amount (in \$000): 5,800 Fund Item #: OTHR11

Comments:Details:Comments:Details:RTP CASH FLOWFY:0-.-.

20. JPA #s:

CURRENTLY APPROVED SCHEDULE CHANGE REQUEST / NEW PROJECT SCHEDULE

21. Current Fiscal Year: 21a. Request Fiscal Year to: 11

22. Current Bid Pkg Ready Date: TBD 22a. Request Bid Pkg Ready Date to: 23a. Request Bid Ady Date to: 23a. Request Bid Ady Date to:

ADDITIONAL DETAILS

 24a. Scope Changed?No
 24c. Work Type Changed?No

 24b. Project Name/Location Changed?No
 24d. What is the current Stage? Stage IV

 Have ENVIRONMENTAL Clearance?YES
 Have MATERIALS Memo?NO

 Have U&RR Clearance?NO
 Have C&S Approval?NO

 Have R/W Clearance?NO
 Have CUSTOMIZED Schedule?YES

Scoping Document Completed?YES

25. DESCRIPTION OF REQUEST:

Establish and fund utility project.

26. JUSTIFICATION:

Fund utility relocation project in advance of construction project.

27. CONCERNS OF THE PROJECT TEAM REGARDING THE REQUEST:

28. OTHER ALTERNATIVES:

REQUESTED ACTIONS:

Establish a New Project.

Request to be in PPAC Agenda for 11/3/2010.

APPROVED/RECOMMENDED ACTIONS:

Item(s) Approved. Subject to PPAC Approval.



Project Committee Recommendations

AIRPORT:	ELOY MUN				✓	New Pro	oject
SPONSOR: CATEGORY: PROJECT NUMBER: AIP NUMBER: DATE:	Public GA	009-2010				Change	d Project
Current Progr Descriptio		Fiscal Year	State Share	Sponsor Share	FAA Share	Total Amou	Priority nt Number
Remove existing beacon install new beacon	purchase &	2011	\$3,948.00	\$3,947.00	\$150,000.00	\$157,895.	98
Revised Prog Descriptio		Fiscal Year	State Share				Priority nt Number
Justification For Rec			ΕΛΛ ΛΙ Ω 2 Ω4 Ω	014 000 2040	***************************************		
Justification For Red Sponsor requesting S			FAA AIP 3-04-0	014-009-2010			
Source of Funds: Original Set-Aside	Amour		ederal Program ted to date	s (State Match) Present Ba	lance	Balance if A	Approved
\$3,519,892		\$1,036,6		\$2,483,2		\$2,479	
Aeronautics Proje	4/20/11	oment Co		ommends to PF Disapproval		Date: Septer	mber 21, 2010
Priority Planning	Committee	Recomn	nends to Tra	nsportation Boa	ırd:		
			proval [] Disapproval	С	Date: Nove	ember 3, 2010
State Transportat	ion Board		nroval [1 Dingapraval	F	Noto: Nove	mh a 10 0010
		լ ј Ар	proval [] Disapproval	L	Date: Nover	mber 19, 2010

Project Committee Recommendations

AIRPORT:

COOLIDGE MUNI

AIRPORT: SPONSOR:	COOLIDGE CITY OF CO				•	New Pro	oject
CATEGORY: PROJECT NUMBER: AIP NUMBER: DATE:	Public GA	007-2010			Γ.	□ Change	d Project
Current Progr Description		Fiscal Year	State Share	Sponsor Share	FAA Share	Total Amou	Priority nt Number
Purchase & install Autom Observation System (AW		2011	\$5,075.00	\$5,075.00	\$192,850.00	\$203,000.	00 89
Revised Prog Description		Fiscal Year	State Share	Sponsor Share	FAA Share	Total Amou	Priority nt Number
Justification For Rec Sponsor requesting St			FAA AIP 3-04-0	011-007-2010			
Source of Funds:		2011 Fa	doral Dragge	o (Chaha Madala)			
Original Set-Aside	Amour		ted to date	s (State Match) Present Ba	lanco	Palance if /	\
\$3,519,892		\$1,040,63		\$2,479,2		Balance if <i>A</i> \$2,474	
Aeronautics Proje	H213411	oment Co	mmittee Rec	ommends to PF Disapproval		Date: Septer	nber 21, 2010
Priority Planning	(Recomm	nends to Tran	sportation Boa	rd:		
,			proval [] Disapproval		Date: Nove	ember 3, 2010
State Transportati	ion Board <i>i</i>	Action:					
		[] App	oroval [] Disapproval	ł	Date: Nover	nber 19, 2010

Project Committee Recommendations

AIRPORT:

LAKE HAVASU CITY

AIRPORT: SPONSOR:	LAKE HAV				V	New Proje	ect
CATEGORY: PROJECT NUMBER: AIP NUMBER: DATE:	Commercia	l Service 22				○ Changed	Project
Current Progr Description		Fiscal Year	State Share	Sponsor Share	FAA Share	Total Amount	Priority Number
Install Airfield Guidance S Taxiway Lighting and Mar Rehabilitate Apron; and M Airport Improvements	kings;	2011	\$9,216.00	\$9,216.00	\$350,200.00	\$368,632.00	98
Revised Progr	am	Fiscal					
Description		Year	State Share	Sponsor Share	FAA Share	Total Amount	Priority Number
Justification For Rec Sponsor is requesting			to Federal AIP	grant 3-04-0071-2	22		
Source of Funds:		2011 - Fe	deral Programs	(State Match)			
Original Set-Aside	Amoun	t committe	ed to date	Present Bal	ance	Balance if App	roved
\$3,519,892		\$1,045,70	06	\$2,474,18	36	\$2,464,97	0
Aeronautics Proje	ct Develop	ment Coi	mmittee Reco	Disapproval	'AC :	Date: Septembe	er 21, 2010
Priority Planning (Committee	Recomm	ends to Tran	sportation Boa	rd:		
			oroval [Date: Novemb	er 3, 2010
State Transportation	on Board A	Action:					
		[] App	roval [] Disapproval	E	ate: Novembe	r 19, 2010

Project Committee Recommendations

AIRPORT: SPONSOR: CATEGORY: PROJECT NUMBER: AIP NUMBER: DATE:	SPRINGER TOWN OF Public GA 1F24 3-04-0038-2 October 4, 2	SPRINGE 21			.	☑ New Proj ☑ Changed	
Current Progr Description		Fiscal Year	State Share	Sponsor Share	FAA Share	Total Amount	Priority Number
Remove Obstructions (Re Obstructions (FBO Buildir Station, T-Hangar) Outsid Visibility Zone), Design Pl Construction Phase 3	ng, Weather le Runway	2011	\$26,973.00	\$26,974.00	\$1,025,000.00	\$1,078,947.00	124
Revised Progr Description		Fiscal Year	State Share	Sponsor Share	FAA Share	Total Amount	Priority Number
Justification For Rec Sponsor requests a sta			ederal AIP 3-04	I-0038-21-2010			
Source of Funds:		2011 - Fe	ederal Programs	(State Match)			
Original Set-Aside	Amoun	t committ	ed to date	Present Bal	ance	Balance if Ap	oroved
\$3,519,892		\$1,054,92	22	\$2,464,9	70	\$2,437,99)7
Aeronautics Project Aeronautics Represer Priority Planning C	the light	1) in	oroval [Disapproval	Į	Date: Octo	ber 4, 2010
			oroval [•		Date: Novem	per 3, 2010
State Transportation	on Board A	Action:					

[] Approval [] Disapproval

Date: November 19, 2010

Project Committee Recommendations

AIRPORT: SPONSOR:	COLORADO TOWN OF CO				<u>``</u>	✓ New	v Proje	ct
CATEGORY: PROJECT NUMBER: AIP NUMBER: DATE:	Public GA		30 GITT			◯ Cha	nged f	Project
Current Progr Description		Fiscal Year	State Share	Sponsor Share	FAA Share	Total	Amount	Priority Number
Install Precision Approact Indicator (PAPI) for Runw		2011	\$6,462.00	\$6,463.00	\$245,575.00	\$25	8,500.00	13
Revised Progr	ram	Fiscal		***************************************				.
Description		Year	State Share	Sponsor Share	FAA Share	Total	Amount	Priority Number
Justification For Recommendation: Sponsor requests a state matching grant to Federal AIP 3-04-0076-16								
Source of Funds:	* *************************************			s (State Match)	ST		*****	THE STATE OF THE S
Original Set-Aside	Amount	commit	ted to date	Present Ba	lance	Baland	ce if App	roved
\$3,519,892	9	\$1,081,8	95	\$2,437,9	97	\$	2,431,53	5
Aeronautics Proje	ect Developm	nent Co	ommittee Reco proval [commends to PF Disapproval		Date:	Octob	er 5, 2010
Priority Planning	Committee R	Recomn	nends to Tra	nsportation Boa	ard:			
	[] Ap	proval [] Disapproval	1	Date:	Novemb	er 3, 2010
State Transportati	ion Board Ad	tion:						
]] Ap	proval [] Disapproval	ı	Date: I	Novembe	r 19, 2010

Project Committee Recommendations

FLAGSTAFF PULLIAM

AIRPORT:

SPONSOR:	CITY OF FL	INEW PIO	w Project				
CATEGORY:	Commercial				ſ	Changed	Project
PROJECT NUMBER:	1F26				•	- Jonangoa	. 10,000
AIP NUMBER:	3-04-0015-0)34					
DATE:	October 5, 2						
	, -						
Current Progr	am	Fiscal					Delevitor
Description		Year	State Share	Sponsor Share	FAA Share	Total Amoun	Priority t Number
Acquire Snow Removal E Improve Airport Pavemer Reconstruct South Parall and Perform Airfield Elec Upgrades - Phase I (Desi	nt Markings; el Taxiway A trical	2011	\$32,201.00	\$32,200.00	\$1,223,613.00	\$1,288,014.0	0 81
Revised Progr		Fiscal					Priority
Description	1	Year	State Share	Sponsor Share	FAA Share	Total Amoun	Number
Justification For Rec Sponsor requests a st			nt to Federal A	IP 3-04-0015-034-2	2010		
Source of Funds:		2011 - F	ederal Progran	ns (State Match)			
Original Set-Aside	Amoun	t commit	ted to date	Present Ba	lance	Balance if Ap	proved
\$3,519,892		\$1,088,3	357	\$2,431,5	35	\$2,399,3	34
Aeronautics Proje				commends to PF] Disapproval 	PAC:	Date: Oct	ober 5, 2010
Aeronautics Represe	entative:	1/a	regle	ulin			
Priority Planning	Committee	Recomr	mends ∕to Tra	nsportation Boa	rd:		
		[] Ap	proval [] Disapproval		Date: Noven	nber 3, 2010
State Transportati	ion Board A	Action:					
		[] Ap	proval [] Disapproval		Date: Novemb	per 19, 2010

✓ New Project

Project Committee Recommendations

GLENDALE MUNICIPAL

AIRPORT:

AIRPORT: SPONSOR:	GLENDALE CITY OF GI		PAL		New Project		
CATEGORY: PROJECT NUMBER: AIP NUMBER: DATE:)20 2010				ີ Changed I	Project	
Current Progr Description		Fiscal Year	State Share	Sponsor Share	FAA Share	Total Amount	Priority Number
1.Remove obstructions (r fences near Runway 01 a and relocate windcone ne 19 approach end). 2. Reh apron (pavement marking improvements). 3. Construction of the safety area (construction) at each runway	pproach end ear Runway eabilitate I uct Runway	2011	\$8,587.00	\$8,587.00	\$326,307.00	\$343,481.00	160
Revised Progr Description		Fiscal Year	State Share	Sponsor Share	FAA Share	Total Amount	Priority Number
Justification For Rec Sponsor requests stat			deral AIP 3-04-	0064-020-2010			
Source of Funds:		2011 - Fe	ederal Program	s (State Match)			
Original Set-Aside	Amoun	it commit	ted to date	Present Ba	lance	Balance if App	roved
\$3,519,892	AVIIII MAE	\$1,120,5	58	\$2,399,3	34	\$2,390,74	7
Aeronautics Proje						Date: Octob	per 5, 2010
Aeronautics Represe	ntative:	Man	gkuul	ei,			
Priority Planning	Committee	Recomn	nends to Trai	sportation Boa	rd:		
		[] Ap	proval [] Disapproval		Date: Novemb	er 3, 2010
State Transportati	on Board A	Action:					
		[] Ap	proval [] Disapproval		Date: Novembe	er 19, 2010

Project Committee Recommendations

AIRPORT:

PAYSON

AIRPORT: SPONSOR:	PAYSON TOWN OF F	PAYSON		S	New Project			
CATEGORY: PROJECT NUMBER: AIP NUMBER: DATE:	Public GA 1F28 3-04-0027-0 October 5, 2	016				Changed	Project	
Current Progr Description		Fiscal Year	State Share	Sponsor Share	FAA Share	Total Amount	Priority Number	
Acquire Land for Approac [Reimbursement for approacres of land (Parcel A)]; for Development [Reimbursement approximately 0.5 acres of (Parcel A)]; Improve Rundarea (Install runway blasteach end of R	oximately 0.1 Acquire Land irsement for of land way Safety	2011	\$9,087.00	\$9,088.00	\$345,325.00	\$363,500.00	86	
Revised Progr Description		Fiscal Year	State Share	Sponsor Share	FAA Share	Total Amount	Priority Number	
Justification For Rec Sponsor requests stat		rant to Fe						
Source of Funds: Original Set-Aside	A			s (State Match)		- AMARINA		
\$3,519,892	Amoun	\$1,129,1	ted to date	Present Bal \$2,390,74		Balance if App \$2,381,66		
Aeronautics Proje	ect Develop Hold (A)	ment Co	proval [ommends to PP] Disapproval		Date: Octo	per 5, 2010	
Priority Planning (/ /	· ·				
· · · · · · · · · · · · · · · · · · ·	Johnnitee		proval [Disapproval		Date: Noveml	per 3, 2010	
State Transporteti	on Board A			, 2.00pp.01dl	'	Date. Novemi	501 5, 2010	
State Transportati	on Board P		oroval [] Disapproval	ı	Date: Novembe	er 19, 2010	

Project Committee Recommendations

AIRPORT:

PAGE MUNI

CATEGORY:	CITY OF PA	AGE		™ New Project					
CATEGORI.	l Service			ſ	☐ Changed	Project			
PROJECT NUMBER:	1F29				L	gou			
AIP NUMBER:	3-04-0025-0	024							
DATE:	October 5, 2	2010							
Current Progr	ram	Fiscal					Deioeity		
Description		Year	State Share	Sponsor Share	FAA Share	Total Amount	Priority Number		
Construct North Apron Expansion including Relocation of T-Hangars - Phase 2; Strengthen Apron - Phase 1 (Design Only)		2011	\$2,570.00	\$2,569.00	\$97,633.00	\$102,772.00	86		
Revised Prog		Fiscal Year	State Share	Cooper Char	FAA OL	T	Priority		
20001170101		- TCai	State Share	Sponsor Share	FAA Share	Total Amount	Number		
Justification For Rec Sponsor requests stat	ommendatio								
			deral AIP 3-04-(0025-024-2010					
Source of Funds:		rant to Fe							
Source of Funds: Original Set-Aside	e matching g	rant to Fe 2011 - F€	deral AIP 3-04-0		ance	Balance if App	proved		
7-AHHILL	e matching g	rant to Fe 2011 - F€	ederal Programs	(State Match)		Balance if App \$2,379,09			
Original Set-Aside \$3,519,892 Aeronautics Proje	Amoun	2011 - Fe t committ \$1,138,2	ederal Programs ted to date 32	(State Match) Present Bal \$2,381,66	60	\$2,379,09			
Original Set-Aside \$3,519,892 Aeronautics Proje	Amoun	2011 - Fe t committ \$1,138,2	ederal Programs ted to date 32	(State Match) Present Bal \$2,381,66	60	\$2,379,09	0		
Original Set-Aside \$3,519,892	Amount Amount of the contact of the	2011 - Fe It committe \$1,138,2 ment Co [>] Ap	ederal Programs ted to date 32 mmittee Reco	\$2,381,66 Present Bal \$2,381,66 Present Bal \$2,381,66	60 PAC:	\$2,379,09	0		
S3,519,892 Aeronautics Project Aeronautics Represe	Amount Amount of the contact of the	2011 - Fe It committe \$1,138,2 ment Co [>] Ap	ederal Programs ted to date 32 mmittee Reco proval [\$2,381,66 Present Bal \$2,381,66	60 PAC:	\$2,379,09 Date: Octob	0		
Sa,519,892 Aeronautics Project Aeronautics Represe	Amount Amount of the contractive:	2011 - Fe t committe \$1,138,2 ment Co Ap Recomb	ederal Programs ted to date 32 mmittee Reco proval [\$2,381,66 Present Bal	60 PAC:	\$2,379,09 Date: Octob	0 per 5, 2010		
S3,519,892 Aeronautics Project Aeronautics Represe	Amount Amount of the contractive:	2011 - Fe t committe \$1,138,2 ment Co Apple Action:	ederal Programs ted to date 32 mmittee Reco proval [s (State Match) Present Bal \$2,381,66 Disapproval Sportation Boa Disapproval	AC:	\$2,379,09 Date: Octob Date: Novemb	0 per 5, 2010		

✓ New Project

Project Committee Recommendations

AIRPORT: WINSLOW-LINDBERGH REGIONAL SPONSOR: CITY OF WINSLOW						V	New Project			
CATEGORY: PROJECT NUMBER: AIP NUMBER: DATE:	Public GA 1F30 3-04-0052-0 October 5,	_					Ch	anged F	Project	
Current Progr Description		Fisca Yea		nare S	ponsor Share	FAA Share	Tota	l Amount	Priority Number	
Rehabilitate Runway 4/22 Only) Phase I	(Design	201	1 \$3,90	9.00	\$3,909.00	\$148,542.00	\$1	56,360.00	54	
Revised Progr		Fisca Yea			ponsor Share	FAA Share		I Amount	Priority Number	
Justification For Rec Sponsor requests state			r Federal AIP	3-04-00	52-018-2010					
Source of Funds:		2011	- Federal Prog	arame (9	State Match)					
Original Set-Aside	Amour		mitted to date		Present Ba	lance	Balar	nce if Appı	oved	
\$3,519,892	115.00	\$1,14	0,802		\$2,379,0	90		\$2,375,181		
Aeronautics Proje							Date:	Octob	er 5, 2010	
Aeronautics Represe	ntative:	Jan	uy W	lés					-	
Priority Planning (/			rd:				
		[]	Approval	[]	Disapproval		Date:	Novemb	er 3, 2010	
State Transportati	on Board	Action	:							
		[]	Approval	[]	Disapproval	Г	Date:	November	19, 2010	

Project Committee Recommendations

YUMA MCAS/YUMA INTL

AIRPORT:

AIRPORT: SPONSOR:	YUMA MCA		NTL PORT AUTHOR	New Project			
CATEGORY: PROJECT NUMBER: AIP NUMBER: DATE:	Commercia 1F31 3-04-0053- October 5,	al Service 033	ON AUTHOR			Changed I	Project
Current Progr Description		Fiscal Year	State Share	Sponsor Share	FAA Share	Total Amount	Priority Number
Rehabilitate General Avia 133,600 sy	ition Apron -	2011	\$57,091.00	\$57,091.00	\$2,169,458.00	\$2,283,640.00	130
Revised Progr Description		Fiscal Year	State Share	Sponsor Share	FAA Share	Total Amount	Priority Number
Justification For Rec Sponsor requests a st			Federal AIP 3-0	4-0053-033-2010			
Source of Funds:		2011 - Fe	ederal Program	s (State Match)			
Original Set-Aside	Amou		ted to date	Present Ba	lance	Balance if App	roved
\$3,519,892		\$1,144,7	11	\$2,375,1	81	\$2,318,09	0
Aeronautics Proje	ect Develop	oment Co y 1 Ap	ommittee Rec	ommends to PF] Disapproval		Date: Octob	per 5, 2010
Priority Planning	Committee	Recomn	nends to Trai	nsportation Boa	ırd:		
		[] Ap	proval [] Disapproval	С	Date: Novemb	er 3, 2010
State Transportati	ion Board	Action:					
		[] Ap	proval [] Disapproval	Е	Date: Novembe	er 19, 2010

Project Committee Recommendations

PHOENIX GOODYEAR

AIRPORT:

SPONSOR:	CITY OF P	HOFNIX		™ New Project						
CATEGORY:	Reliever				ſ	Ch	anged F	Project		
PROJECT NUMBER:					L		angea i	TOJECT		
AIP NUMBER:	3-04-0018-	016								
DATE:	October 5,									
	,									
Current Prog	ram	Fiscal					***************************************	Driority		
Description		Year	State Share	Sponsor Share	FAA Share	Tota	al Amount	Priority Number		
Strengthen and Widen Taxiway Connectors A7, A6, A5, and replace A4 (Phase 1)		2011	\$26,316.00	\$26,316.00	\$1,000,000.00	\$1,0	052,632.00	96		
Revised Prog Description		Fiscal Year	State Share	Sponsor Share	FAA Share	Tota	Il Amount	Priority Number		
Justification For Red Sponsor requests a st			Federal AIP 3-04	4-0018-016-2010						
Source of Funds:		2011 - Fe	ederal Programs	s (State Match)	······································					
Original Set-Aside	Amou	nt commit	ted to date	Present Ba	lance	Bala	nce if App	roved		
\$3,519,892	774444101.	\$1,201,8	02	\$2,318,0	90		\$2,291,774	1		
Aeronautics Proje	ect Develor	oment Co	proval [ommends to PF] Disapproval	PAC:	Date:	Octob	er 5, 2010		
Aeronautics Represe	entative:	Jan	- Wiles]						
Priority Planning	Committee	Recomn	nends to Trar	sportation Boa	ırd:					
		[] Ap	proval [] Disapproval		Date:	Novemb	er 3, 2010		
State Transportat	ion Board	Action:								
		[] Ap	proval [] Disapproval		Date:	Novembe	r 19, 2010		

✓ New Project

Project Committee Recommendations

PHOENIX DEER VALLEY

AIRPORT:

AIRPORT: SPONSOR:	PHOENIX D		LEY	✓ New Project				
CATEGORY: PROJECT NUMBER: AIP NUMBER: DATE:)26 2010			C.	Changed I	Project		
Current Progr Description		Fiscal Year	State Share	Sponsor Share	FAA Share	Total Amount	Priority Number	
Rehabilitate South and Napron, Phase III, includin Run-up Area; Install Airfie Signs/Runway Incursion (including relocating holdli standards; Rehabilitate E Vault; Install Northwest A	g Construct eld Guidance Caution Bars, nes to meet lectrical	2011	\$82,538.00	\$82,538.00	\$3,136,441.00	\$3,301,517.00	107	
Revised Progr Description		Fiscal Year	State Share	Sponsor Share	FAA Share	Total Amount	Priority Number	
Justification For Rec Sponsor requests stat		rant to Fe						
Source of Funds:			ederal Program			numas		
Original Set-Aside	Amoun	t commit	ted to date	Present Ba	lance	Balance if App	roved	
\$3,519,892		\$1,228,1	18	\$2,291,7	74	\$2,209,23	6	
Aeronautics Proje Aeronautics Represe	ect Develop Wyldin entative:	ment Co [X] Ap V Jany	proval [ommends to PF] Disapproval		Date: Octob	oer 5, 2010	
Priority Planning	Committee	Recomn	nends to Trai	nsportation Boa	rd:			
		[] Ap	proval [] Disapproval	Г	Date: Novemb	er 3, 2010	
State Transportati	ion Board A	Action:						
		[] Ap	proval [] Disapproval	Ε	Date: Novembe	er 19, 2010	

Project Committee Recommendations

PHOENIX SKY HARBOR INTL

AIRPORT:

SPONSOR:	CITY OF P	CITY OF PHOENIX					w New Project			
CATEGORY:	Commercia	I Service		!	☐ Changed Project					
PROJECT NUMBER:	1F34				<u>.</u>	· · · · · · · · · · · · · · · · · · ·	···ojeet			
AIP NUMBER:	3-04-0029-	069								
DATE:	October 5,	2010								
Current Progr	ram	Fiscal					Priority			
Descriptio		Year	State Share	Sponsor Share	FAA Share	Total Amour				
Improve Runway 7R/25L	Safety Area	2011	\$1,871,489.00	\$1,871,489.00	\$11,228,933.00	\$14,971,911.0	0 125			
Revised Prog		Fiscal					Priority			
Description	1	Year	State Share	Sponsor Share	FAA Share	Total Amour	t Number			
Justification For Rec Sponsor requests a st Source of Funds:		grant to F	Federal AIP 3-04							
Original Set-Aside	Amour		ted to date	Present Ba	lance	Balance if A	anroyed			
				i resent ba	iidiiC C	Dalance II A	oprovea			
\$3,519,892		\$1,310,6	56	\$2,209,2	36	\$337,7	1 7			
Aeronautics Proje Aeronautics Represe	$\mathcal{H}^{O/\mathcal{M}_{O}}$	M AP 1)000	proval [Disapproval		Date: Oct	ober 5, 2010			
Priority Planning	committee	Recomn	nenos to Tran	sportation Boa	ard:					
		[] Ap	proval [] Disapproval		Date: Nover	nber 3, 2010			
State Transportati	on Board	Action:								
			proval [] Disapproval		Date: Novem	ber 19, 2010			

New Project

Project Committee Recommendations

AIRPORT:

BISBEE MUNI

AIRPORT: SPONSOR:	CITY OF BI			New Project			
CATEGORY: PROJECT NUMBER: AIP NUMBER: DATE:	10-2010 , 2010			Ţ.,	☐ Changed I	Project	
Current Progr Description		Fiscal Year	State Share	Sponsor Share	FAA Share	Total Amount	Priority Number
Acquire Equipment (Swee & Fuel Card Reader)	eper, Tractor,	2011	\$4,550.00	\$4,550.00	\$172,900.00	\$182,000.00	23
Revised Progr	am	Fiscal					
Description		Year	State Share	Sponsor Share	FAA Share	Total Amount	Priority Number
Justification For Rec Sponsor requesting St			FAA AIP 3-04-0	004-10-2010			
Source of Funds:		2011 - Fe	ederal Program	s (State Match)			
Original Set-Aside	Amoun	it commit	ted to date	Present Ba	lance	Balance if App	roved
\$3,527,552		\$3,174,4	86	\$353,06	6	\$348,516	
Aeronautics Proje	414/10	[] Ap] Disapproval		Date: Octob	per 5, 2010
Priority Planning (Committee	Recomm	nends to Trar	sportation Boa	rd:		
		[] App	proval [] Disapproval	1	Date: Novemb	er 3, 2010
State Transportati	on Board A	Action:					
		[] Ap	proval [] Disapproval	I	Date: Novembe	r 19, 2010

ARIZONA DEPARTMENT OF TRANSPORTATION MPD - Aeronautics Group

Project Committee Recommendations

AIRPORT:	RYAN FIEL		LITHODITY		✓	New Proje	ct
SPONSOR: CATEGORY: PROJECT NUMBER: AIP NUMBER:	TUCSON A Reliever 1S35	IRPORT A	UTHORITY		1	Changed F	Project
DATE:	October 15,	2010					
Current Progr Description		Fiscal Year	State Share	Sponsor Share	FAA Share	Total Amount	Priority Number
Rwy 6L/24R & Twy A and Twys stabilization treatme		2011	\$696,630.00	\$77,404.00	\$0.00	\$774,034.00	110
Doving d Drow		F:I	· · · · · · · · · · · · · · · · · · ·				ATTENDED TO THE STATE OF THE ST
Revised Progr Description		Fiscal Year	State Share	Sponsor Share	FAA Share	Total Amount	Priority Number
Justification For Rec Sponsor requested en			nforeseen condi	tion (water pumpir	ng in sub grade)		
Source of Funds:		2011 - Sta	ite/Local Progra	m (State Match)			
Original Set-Aside	Amour	nt commit	ted to date	Present Ba	lance	Balance if App	roved
\$3,379,568		(\$1,379,5	68)	\$4,759,1	35	\$4,062,50	5
Aeronautics Proje	Epolol10			ommends to PF] Disapproval MOTTET		Date: Octol	oer 5, 2010
Priority Planning	(Recomr	nends to Tran	sportation Boa	ord:		
] Disapproval		Date: Novemb	per 3, 2010
State Transportat	ion Board	Action:					
		[] Ap	proval [] Disapproval]	Date: Novembe	er 19, 2010

Transportation Enhancement Review Committee Round 18: 2010 Evaluations Not Recommended

		SHOLTANI IGGA 14001			
Total Project Cost	Federal Funds Requested	Project Name	Sponsoring Agency	App #	TERC Ranking

Local Applications Not Recommended:

,					
-	MAG - 3L	Gilbert	Pedestrian-Bicycle Mid-block Crossings Project	\$ 75	750,000.00
2	PAG - 6L	Tucson	Treat Avenue Bicycle Boulevard	\$ 74	749,685.00
9	WACOG - 1L	Quartzsite	Hi Jolly Way Finding Signage & West Main Street Beautification	\$ 59	598,205.00
4	SEAGO - 6L	Sierra Vista	West End Connector SUP	\$ 80.	607,203.00
2	NACOG - 2L	Page	Haul Road Sidewalk	\$ 68	389,805.00
9	CAAG - 13L	Queen Creek	South Ellsworth Rd Shared Use Path from Cloud Rd to Hunt Hwy	\$ 73	731,933.00
7	PAG - 8L	Tucson Parks and Recreation	Arcadia Multi-use Path: 5th St to Speedway Blvd	\$ 74	749,084.00
8	FMPO -2L	Coconino County	Kona Trail Sidewalk Extension	\$ 57	576,587.00
6	PAG - 7L	Tucson	9th Street Bicycle Boulevard	\$ 74	749,968.00
10	MAG - 7L	Litchfield Park	MUP & Median Refuge on Litchfield Rd North of Bird Lane	\$ 23	231,854.00
Ξ	CAAG - 2L	Apache Junction	State Route 88 (MP195.6) and Old West Highway	\$	390,956.00
12	CAAG - 6L	Gila County	Pine-Strawberry Safety Rest Stops for Pedestrians/Bicyclists	\$ 47.	478,010.00
13	CAAG - 8L	Globe	Globe Railroad Corridor Enhancement	\$ 35	351,486.00
14	CAAG - 11L	Payson	Green Valley Park Pedestrian Lighting	\$ 33.	337,919.00
15	CAAG - 3L	Casa Grande	Peart to Trekell Road Community Trail	\$ 75	750,000.00
16	SEAGO - 7L	Clifton	San Francisco River Shared Use Path	\$ 21	218,735.00
17	MAG - 6L	Glendale	Ball Park Boulevard Connection	\$ 52	527,661.00
18	WACOG - 3L	Lake Havasu City	Landscaping Enhancements: City Owned Planter Strips Along Sr-95: Phase II	\$ 46	463,326.00
19	CAAG - 5L	Coolidge	Coolidge Avenue-Arizona Blvd to 1st Street Streetscape Improvements	\$ 66	669,726.00
20	NACOG - 7L	Holbrook	West Hopi Drive Downtown Enhancements	\$ 72	729,882.00
21	PAG - 10L	Tucson-Parks and Recreation	Arcadia Multi-use Path: Golf Links Rd - Sahuara Ave Signalized Bike/Ped Crossing	\$	488,215.00
22	PAG - 11L	Pima County / Sahuarita	Duval Mine Road Bicycle Safety Enhancements	\$ 75	750,000.00
23	CAAG - 1L	Apache Junction	North Apache Trail: From Apache Trail to Idaho	\$ 71	711,697.00
24	MAG - 5L	Tolleson	Van Buren Street Multi-use Path	\$ 71	714,912.00
25	CYMPO - 4L	Dewey-Humboldt	Dewey-Humboldt Huron St. to Hecla St Main St. & Prescott St. Sidewalk	\$ 74	748,318.00
26	NACOG - 8L	Winslow	Renaissance on Route 66 - Phase VI	\$ 75	750,000.00
27	CAAG - 12L	Pinal County	Ironwood Grantzel Median Improvement Project	\$	368,183.00
28	CYMPO - 2L	Prescott Valley	Pipeline Multi-Use Path Phase 4B	\$ 31	311,096.00
59	NACOG - 4L	Pinetop-Lakeside	Porter Mountain Road Multi-use Pathway	\$	448,585.00
30	MAG - 4L	Maricopa County	New River Road Bicycle Lanes	\$ 45	459,610.00
31	PAG - 13L	Oro Valley	Oro Valley - Lambert Lane Bicycle Lane Project	\$ 64	647,447.00

TERC Ranking	# ddy	Sponsoring Agency	Project Name	Federal Funds Requested	Total Project Cost
32	PAG - 9L	Tucson	El Paso & Southwestern Greenway	\$ 747,007.00	
33	YMPO - 4L	San Luis	Juan Sanchez to County 22nd St.	\$ 705,630.00	
34	PAG - 12L	Sahuarita	Duval Mine Road Sidewalk & Bike Lane Improvements	\$ 674,092.00	
35	YMPO - 2L	Yuma	Yuma Territorial Prison Entrance Enhancement	\$ 750,000.00	
36	NACOG - 5L	Williams	Downtown Pedestrian Improvements	\$ 750,000.00	
37	YMPO - 5L	Wellton	William Street (Avenue 29E) County 11th St to Sunset Ave SUP & Landscaping	\$ 508,159.00	
38	SEAGO - 5L	Willcox	Arizona Ave Sidewalk Safety Project Phase II	\$ 541,940.00	
39	WACOG - 2L	Parker	Arizona Avenue Thermoplastic Traffic Markings	\$ 200,699.00	
40	MAG -9L	Fountain Hills	Saguaro Boulevard Frantage Sidewalks	\$ 633,130.00	
41	CAAG - 7L	Globe	Maple Street Sidewalk Project	\$ 155,139.00	
42	WACOG - 4L	Bullhead	Trane Road Multi Modal Improvement Project	\$ 749,967.00	
43	CAAG - 10L	Hayden	Hayden Golf Course	\$ 101,132.00	
4	WACOG - 5L	Bullhead	Ramar Road Multi Modal Improvements Project	\$ 750,000.00	
45	CAAG - 9L	Globe	Copper Rim-Round Mountain Park Multi- Purpose Pathway	\$ 334,294.00	
46	MAG -11L	Scottsdale	Marshall Way Pedestrian Improvements from 2nd St to 5th Ave	\$ 523,703.00	
47	MAG - 10L	Buckeye	Inca Elementary School Multi-use Overpass at Watson Rd & Durango St	\$ 734,054.00	
48	PAG - 15L	Tucson	Kolb Rd Connection to Sabino Canyon Multi-use Path	\$ 329,272.00	
49	NACOG - 9L	Williams	Arizona State Railroad Museum Site Acquisition & Architectural Plans	\$ 750,000.00	
20	NACOG - 101	NACOC - 101 National Dark Sension	Hubbell Trading Post Historic Bunkhouse Rehah	00 232 00	

State App	lications Not F	State Applications Not Recommended:			
51	SEAGO - 4S	Safford District	SR 80 (Fremont Street) Sidewalk Phase II from 3rd St to Fitch St - Tombstone	€9	642,115.00
52	NACOG - 3S	Globe District	SR 77 Pedestrian Improvements - Snowflake	€	751,603.00
53	WACOG - 1S	Yuma District	West California Avenue Traffic Enhancement Phase 2 - Parker	€9	422,605.00
54	SEAGO - 7S	Safford District	Sierra Vista Connector Project	\$	929,137.00
55	CYMPO - 2S	Prescott District	SR69 Muiti-use Pathway - Prescott	69	929,270.00
99	NACOG - 5S	Prescott District	SR 260 Sidewalk Project - Cottonwood	€	942,659.00
22	SEAGO - 5S	Safford District	Rex Allen Drive Haskell Ave State Sidewalk Safety Project Phase I - Wilcox	€	940,340.00
28	SEAGO - 6S	Safford District	York Valley SR 75 Pedestrain Walkway & Pedestrian Bridge Phase 2	\$	00.909,668
69	CAAG - 1S	Tucson District	SR 347 Entrance Monument Project - Maricopa	€	179,170.00
09	WACOG - 2S	Kingman District	SR 95 from South Palo Verde to Kiowa - Lake Havasu City	€9	794,973.00
61	CAAG - 2S	Tucson District	State Route 347 Beautification Phase I - Maricopa	€9	124,129.00
62	NACOG - 4S	Globe District	SR 260 Lakeside Village Streetscape Phase II - Pinetop-Lakeside	€	942,309.00
63	SEAGO - 9S	Safford District	Sierra Vista Northern Connector P II	€9	942,989.00
64	CYMPO - 3S	Prescott District	State Route 89A Box Culvert - Prescott Valley	€	753,712.00
92	SEAGO - 8S	Safford District	Rex Allen Drive Haskell Ave State Sidewalk Safety Project Phase II - Wilcox	\$	886,019.00
99	CAAG-3S	Globe District	State Route 77 & State Route 177 Intersection Enhancements - Winkelman	€	674,764.00
29	MAG - 2S	Yuma District	Pedestrian-Bicycle Bridge over State Route 85 - Gila Bend	\$	943,000.00

STATE APPLICATIONS

STATE ENGINEER'S REPORT October 2010

The Status of Projects Under Construction report for October 2010 shows 163 projects under construction valued at \$1,121,540,090.06. The transportation board awarded 6 projects during October valued at approximately \$91.8 million.

During October the Department finalized 8 projects valued at \$111,363,933.74. Projects where the final cost exceeded the contractors bid amount by more than 5% are detailed in your board package.

Year to date we have finalized 38 projects. The total cost of these 38 projects has exceeded the contractors bid amount by 8.0%. Deducting incentive/bonus payments, revisions, omissions and additional work paid for by others, fiscal year to date reduces this percentage to 5.4%.

MONTHLY CONSTRUCTION REPORT

Oct-10

PROJECTS UNDER CONSTRUCTION	163
MONETARY VALUE OF CONTRACTS	\$1,121,540,090.06
PAYMENTS MADE TO DATE	\$875,507,462.09
INTERSTATE	43
PRIMARY	74
LOCAL GOVERNMENT	39
NON-FEDERAL AID	7
OTHER	0
CONTRACTS EXECUTED IN OCTOBER 2010	8
MONETARY AMOUNT OF CONTRACTS EXECUTED	\$92,608,817.35

FIELD REPORTS SECTION

EXT. 7301

Arizona Department of Transportation Field Reports Section Completed Contracts Fiscal Year 2011 October, 2010

Ç	,	
•	;	
-	•	

Project Number	Location District	State Estimate	Contractor	Bid Amount	Final Cost	Monetary Percent
010-D-NFA PIR H458203C Tu Working Days: 497 = 380	PINAL AIR PARK RD-TANGERINE TI Tucson District 380 + 17 +100					
Days Used: 496		24,812,000.00	FISHER SAND & GRAVEL CO. DBA SOUTHWEST ASPHALT PAVING	Low Bid = (\$2,918,91 \$21,893,081.00	(\$2,918,919.00) or 11.76% under State Estimate \$28,472,251.49	\$6,579,170.49 30.1%
017-A-NFA H706102C Working Days: 0 Days Used: 757	SR101L TO JOMAX ROAD Phoenix District					
		72,600,500.00	MEADOW VALLEY CONTRACTORS, INC.	Low Bid = (\$4,736,23 \$67,864,266.28	(\$4,736,233.72) or 6.52% under State Estimate \$70,631,372.08	\$2,767,105.80 4.1%
017-A-NFA H676201C Working Days: 75 Days Used: 68	ASH CREEK BRIDGES (STR #S Prescott District					
		365,830.00	BISON CONTRACTING CO., INC.	Low Bid = (\$70,418.0	(\$70,418.00) or 19.25% under State Estimate \$285,534.46	(\$9,877.54) -3.3 %
017-B-(201)A H682001C Working Days: 100 Days Used: 98	GENERAL CROOK TRAIL TI - MCGUI Flagstaff District					
Page ¹		4,261,921.00	ASPHALT PAVING & SUPPLY, INC.	Low Bid = (\$169,854 \$4,092,066.09	(\$169,854.91) or 3.99% under State Estimate \$4,752,544.01	\$660,477.92 16.1%
150 of 201						

Arizona Department of Transportation Field Reports Section Completed Contracts Fiscal Year 2011 October, 2010

_
a)
٥
0
=
2
<u> </u>
$\mathbf{\circ}$
_

264-A-NFA	State Estimate Contractor	Bid Amount Final Cost	Monetary Percent
Holbrook District Days Used: 92 F(201)A F(201)A I-10; EAST BENSON INTERCHANGE Safford District Orking Days: 125 Days Used: 120 NO(214)A VARUOUS LOCATIONS IN Phoenix District Orking Days: 30 Days Used: 24 Days Used: 24 Globe District Orking Days: 23 = 20 T,316,166.00 7,316,166.00 7,316,166.00 7,316,166.00 7,316,166.00 7,316,166.00			
F(201)A I-10; EAST BENSON INTERCHANGE Safford District orking Days: 125 Days Used: 120 N0(214)A VARIOUS LOCATIONS IN Phoenix District orking Days: 30 Days Used: 24 Globe District Globe District orking Days: 23 = 20 Days Used: 23 Days Used: 23			
F(201)A I-10; EAST BENSON orking Days: 125 Safford District Days Used: 120 7,316,166.00 N0(214)A VARIOUS LOCATIONS IN Phoenix District orking Days: 30 Phoenix District Days Used: 24 MAIN STREET, US 60 TO HIGH SCH Globe District Globe District orking Days: 23 = 20 + 3 Days Used: 23 23		Low Bid = (\$168,550.05) or 13.13% under State Estimate \$1,114,764.95 \$911,207.88	(\$203,557.07) -18.3 %
7,316,166.00 VARIOUS LOCATIONS IN Phoenix District ys: 30 sed: 24 MAIN STREET, US 60 TO HIGH SCH Globe District ys: 23 = 20 + 3 sed: 23			
VARIOUS LOCATIONS IN Phoenix District sed: 24 MAIN STREET, US 60 TO HIGH SCH Globe District ys: 23 = 20 + 3 sed: 23	FNF CONSTRUCTION, INC. 316,166.00	Low Bid = (\$1,774,237.83) or 24.25% under State Estimate \$5,541,928.17 \$5,794,712.11	\$252,783.94 4.6%
Days Used: 24 P0(200)A MAIN STREET, US 60 TO HIGH SCH Globe District orking Days: 23 = 20 + 3 Days Used: 23			
P0(200)A MAIN STREET, US 60 TO HIGH SCH Globe District orking Days: 23 = 20 + 3 Days Used: 23	PAVEMENT MARKING, INC. 224,671.40	Low Bid = (\$37,968.44) or 16.90% under State Estimate \$186,702.96	(\$12,071.63) -6.5 %
377,640.00			
51 of 20		(, Low Bid = (\$41,771.50) or 11.06% under State Estimate \$335,868.50 \$341,680.38	\$5,811.88 1.7%

Completed Contracts (FiscalYear 2011)

0	
2010	
a	
ල	
October,	
\circ	

Final Cost	\$111,363,933.74	Monetary	\$10,039,843.79
Bid Amount	\$101,324,089.95		
State Estimate	\$111,242,043.40	Monetary	(\$9,917,953.45)
No. of Contracts	∞ .		

<u>Totals</u>
of Projects: 8

Accumulation to Date (FiscalYear 2011 ONLY)

1			
Percent	8.%		l i
Monetary	\$29,740,684.67		unager K7301
Final Cost	\$399,516,300.36	Checked By:	Lenyne Hickson, Manager Field Reports Unit, X7301
Bid Amount	\$369,775,615.69		
Accumulative State Estimate	\$379,812,271.95	Prepared By:	Yvonne Navarro Field Reports Unit, X6849
Contracts	36		

			FINAL	30S	FINAL COST VS BID ADJUSTED		USTED				
				FISC	FISCAL YEAR 2011	71					
		The same of the sa					And the second s				
		The state of the s						ATTIMATORITY			
		LESS	ADJUSTMENTS FOR	S FOR							
HVITA II IMITO	-	REVISIONS/	=		ADD'L WORK	ē	CUMUI ATIVE	CUMULATIVE	⋖	ADJUSTED	
MONTH FINAL COST		#5	BONUS	<u>#</u>	#3		ADJ	BID AMOUNT	· 正	FINAL COST	ADJ CUM
		A A A A A A A A A A A A A A A A A A A		-						0,7000	L
Jul-10 \$135,327,859	\$	1,391,903	\$ 1,695,807				3,087,710	\$ 125,800,848		132,240,149	5.1%
	\$	2,606,476	\$ 613,517		\$ 46,008		6,353,711	\$ 246,382,501	ઝ	258,937,908	5.1%
	-	360,510		-	\$ 15,946		6,976,276	\$ 268,451,526		281,176,091	4.7%
1	╁	1,718,278	\$ 1,061,062		\$ 191,135	↔	9,946,751	\$ 369,775,616	↔	389,569,549	5.4%
						છ	9,946,751		↔	(9,946,751)	
Dec-10						&	9,946,751		ઝ	(9,946,751)	
Jan-11			month database error			8	9,946,751		\$	(9,946,751)	
Feb-11			Annual Control of the			↔	9,946,751		ક	(9,946,751)	
Mar-11		V. T.	The state of the s		And the property of the second	8	9,946,751		\$	(9,946,751)	
Apr-11		A STATE OF THE STA				↔	9,946,751		क	(9,946,751)	
Mav-11		The second secon				\$	9,946,751		ઝ	(9,946,751)	
Jun-11						↔	9,946,751		\$	(9,946,751)	
	-				A PARAMANANA NA N	မှ	9,946,751		\$	(9,946,751)	
	()	6,077,167	\$ 3,616,495		\$ 253,089	S	9,946,751				
							MANAGEMENT			The state of the s	
	-	L DOOL LAND OF THE					Accommodated to the second sec	AND THE RESIDENCE OF THE PARTY		The state of the s	
			A sia menta Compossa propria com conscient				***************************************				
		The state of the s	The state of the s				***************************************			***	
					On the state of th					W	
G:\F_rpts\Board Report FY11	FY11				and the state of t						
e-mail to Hari Khanna/Stanley Soesilo	tanley	Soesilo									

CONTRACTS

Federal-Aid ("A" "B") projects do not need FHWA concurrence, but must comply with DBE regulations; other projects are subject to FHWA and/or local government concurrence and compliance with DBE regulations)

*ITEM 11a: BIDS OPENED: October 22 PAGE 192

HIGHWAY: TOWN OF FOUNTAIN HILLS

SECTION: Fountain Hills Boulevard – Fayette Drive to Middle School

COUNTY: Maricopa

ROUTE NO.: N/A

PROJECT: CM-FTH-0(202)A 0000 MA FTH SS66001C

FUNDING: 100% Federal

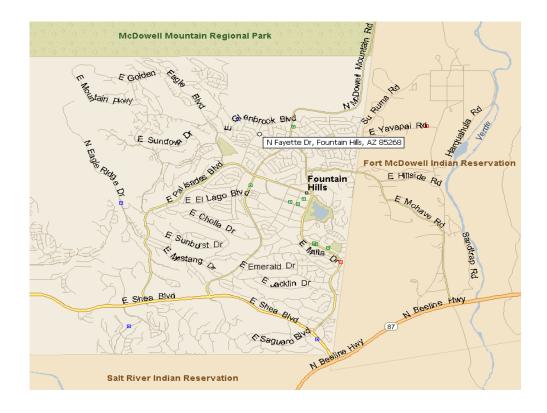
LOW BIDDER: Visus Engineering Construction, Inc.

AMOUNT: \$ 190,000.00 STATE AMOUNT: \$ 233,308.00 \$ UNDER: \$ 43,308.00

% UNDER: 18.6%

NO. BIDDERS: 12

RECOMMENDATION: AWARD



CONTRACTS

*ITEM 11b: BIDS OPENED: October 8 PAGE 196

HIGHWAY: CITY OF GLENDALE SECTION: Skunk Creek at Bell Road

COUNTY: Maricopa

ROUTE NO.: N/A

PROJECT: CM-GLN-0(206)A 0000 MA GLN SS69001C

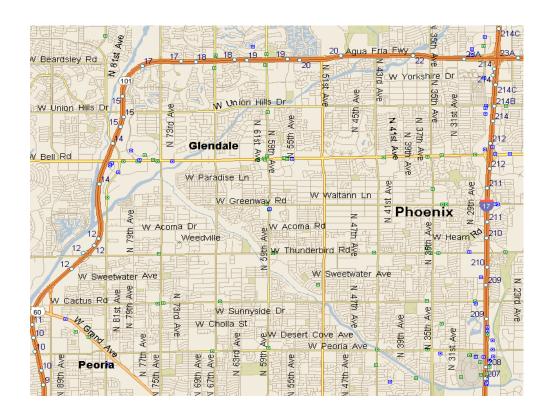
FUNDING: 100% Federal

LOW BIDDER: Intermountain West Civil Constructors, Inc.

AMOUNT: \$ 218,293.24 STATE AMOUNT: \$ 183,063.00 \$ OVER: \$ 35,230.24

% OVER: 19.2% NO. BIDDERS: 14

RECOMMENDATION: AWARD



ARIZONA DEPARTMENT OF TRANSPORTATION INTERMODAL TRANSPORTATION DIVISION CONTRACTS AND SPECIFICATIONS SECTION

BID RESULTS

Completion Date:

200 Calendar Days

The proposed work is located in Pima County, within the City of Tucson on I-10, extending from Kino Parkway to Valencia Road. The work begins at approximate MP 262.40 and extends southeasterly for a distance of approximately 5.17 miles to MP 267.57. The project is pavement preservation that consists of miling and paving on mainline, ramps and crossroads, PCCP slab and spall repair, crack sealing, dense graded AC and asphalt rubber friction course, shoulder build up and compaction, safety upgrades, pavement markings, and other miscellaneous work.

Engineer Specialist: Skonhovd Jim Prequalification Required, Bid Opening Date: 10/22/2010,

Item	26010								
Location	KINO PKWY - VELENCIA RD Tucson District	Address of Contractor		4115 E ILLINOIS ST TUCSON, AZ 85714	2727 S. COUNTRY CLUB ROAD TUCSON, AZ 85713	115 S. 48TH ST TEMPE, AZ 85281	NA PAVING & CONSTRUCTION, 4102 E ILLINOIS ST TUCSON, AZ 85714	100 SOUTH PRICE ROAD TEMPE, AZ 85281	4602 E. THOMAS RD. PHOENIX, AZ 85018
Highway Termini	TUCSON - BENSON HIGHWAY (I-10)	Contractor Name	DEPARTMENT	GRANITE CONSTRUCTION COMPANY	THE ASHTON COMPANY, INC. CONTRACTORS & ENGINEERS	FNF CONSTRUCTION, INC.	SOUTHERN ARIZONA PAVING & CONSTRUCTION, CO.	NESBITT CONTRACTING CO., INC.	MEADOW VALLEY CONTRACTORS, INC.
Project No.	010 PM 262 H765801C 010-E-(206)A	Bid Amount	\$5,097,537.00	\$5,117,442.00	\$5,424,251.39	\$5,440,880.75	\$5,763,682.49	\$5,772,456.00	\$6,252,784.85
	010 PM 262 H7	Rank		-	8	ო	Pag 4	ယ e 157 of	ဖ 201

Address of Contractor	3002 S. PRIEST DRIVE TEMPE, AZ 85282-3400
Contractor Name	SUNLAND, INC. ASPHALT & SEAL COATING
Bid Amount	\$6,600,054.00
Rank	7

Apparent Low Bidder is 0.4% Over Department Estimate (Difference = \$19,905.00)

ARIZONA DEPARTMENT OF TRANSPORTATION

ADVERTISEMENT FOR BIDS

BID OPENING: FRIDAY, OCTOBER 22, 2010, AT 11:00 A.M. (M.S.T.)

TRACS NO 010 PM 262 H765801C PROJ NO ARRA-010-E(206)A

TERMINI TUCSON – BENSON HWY (I-10) LOCATION Kino Parkway to Valencia Road

ROUTE NO. MILEPOST DISTRICT ITEM NO. I-10 262.40 to 267.57 Tucson 26010

The amount programmed for this contract is \$ 7,000,000. The location and description of the proposed work and the representative items and approximate quantities are as follows:

The proposed work is located in Pima County, within the City of Tucson on I-10, extending from Kino Parkway to Valencia Road. The work begins at approximate MP 262.40 and extends southeasterly for a distance of approximately 5.17 miles to MP 267.57. The project is pavement preservation that consists of milling and paving on mainline, ramps and crossroads, PCCP slab and spall repair, crack sealing, dense graded AC and asphalt rubber friction course, shoulder build up and compaction, safety upgrades, pavement markings, and other miscellaneous work.

REPRESENTATIVE ITEMS	UNIT	QUANTITY
Remove Bituminous Pvmt. (Milling)(Var. Depths)	SQ.YD.	431,297
Seal Edge of PCCP (Joints)	L.FT.	135,850
Repair PCCP (Spalled Areas)	SQ.FT.	750
PCCP Slab Repair	SQ.YD.	2,525
Bituminous Materials	TON	962
Asphaltic Concrete Friction Course (Asph. Rubber)	TON	17,557
Asphalt Rubber Material (For AR-ACFC)	TON	1,580
Asphaltic Concrete (1/2" Mix)(E.P.)(Spec. Mix)	TON	15,473
Pavement Marking (Thermo)(Extruded 0.90")	L.FT.	582,230
Guard Rail Terminal (Tangent Type)	EACH	45
Provide-on-the-Job Training	HOUR	500
Contractor Quality Control	L.SUM	1

The time allowed for the completion of the work included in this project will be **200** calendar days.

The Arizona Department of Transportation hereby notifies all bidders that pursuant to this advertisement for bids, Disadvantaged Business Enterprises will be afforded full opportunity to submit bids in response to this solicitation and will not be discriminated against on the grounds of race, color, sex, or national origin in consideration for an award.

Project plans, special provisions, and proposal pamphlets may be purchased from Contracts and Specifications Section, 1651 W. Jackson, Room 121F, Phoenix, AZ 85007-3217, (602) 712-7221. Plans and bidding documents should be available for sale to bidders within one week following the advertisement for bids. The cost is \$ 27, payable at time of order by cash, check or money order. Please indicate whether a bid proposal package or a subcontractor/supplier set is desired. An additional fee of \$ 5 will be charged for each set of Special Provisions requested which is not accompanied by the purchase of a related set of project plans. Checks should be made payable to the Arizona Department of Transportation. No refund will be made for plans and specifications returned. We cannot guarantee mail delivery.

This project is eligible for electronic bidding.

No contracting firm will be issued a proposal pamphlet until it has become prequalified. The Application for Contractor Prequalification shall be filed at least 15 calendar days prior to the bid opening date. The Application may be obtained from Contracts and Specifications Section.

No award will be made to any contractor who is not a duly licensed contractor in accordance with Arizona Revised Statutes 32-1101 through 32-1170.03.

All labor employed on this project shall be paid in accordance with the minimum wage rates shown in the General Wage Decision. These rates have been determined in accordance with the requirements of the law and issued by the Secretary of Labor for this project. The wage scale is on file in Contracts and Specifications Section and copies may be obtained at all reasonable times.

A proposal guaranty in the form of either a certified or a cashier's check made payable to the State Treasurer of Arizona for not less than ten percent of the amount of the bid or in the form of a surety (bid) bond for ten percent of the amount of the bid shall accompany the proposal.

Surety (bid) bonds will be accepted only on the form provided by the Department and only from corporate sureties authorized to do business in Arizona.

Proposal pamphlets shall be submitted only in the envelope provided by the Department to:

Arizona Department of Transportation Intermodal Transportation Division Contracts and Specifications Section 1651 West Jackson Street, Room 121F Phoenix, Arizona 85007-3217

Sealed bids will be received until the hour indicated and then publicly opened and read. No bids will be received after the time specified.

Engineering Specialist: Jim Skonhovd (602) 712-6879 Construction Supervisor: Jay Gomes (520) 209-4552

> BARRY CROCKETT, Engineer-Manager Contracts & Specifications Section

010 PM 262 H765801C ARRA-010-E(206)A 09/15/2010 JGS:jgs:U:WORD:PROJECTS:H765801C:H7658ADV

ARIZONA DEPARTMENT OF TRANSPORTATION INTERMODAL TRANSPORTATION DIVISION CONTRACTS AND SPECIFICATIONS SECTION

BID RESULTS

Completion Date:

365 Working Days

The proposed traffic interchange work is located in Coconino County on Interstate 17 from milepost 322.17 to 323.22. The work consists of raising the roadway profile, reconstructing two single span bridges, extending a box culvert, removing and reinstalling guard rail, milling the existing pavement and replacing it with Asphaltic Concrete End Product (Special Mix), reconstructing Pinewood Boulevard, improving drainage, reconstructing lighting systems, installing rock containment system, removing and reinstalling water line, placing pavement marking, and performing other related work.

Engineer Specialist: Salahuddin Mohammed Prequalification Required, Bid Opening Date: 10/29/2010, Г

ltem	15211								
Location	MUNDS PARK TRAFFIC INTERCHANGE Flagstaff District	Address of Contractor	4602 E. THOMAS RD. PHOENIX, AZ 85018	2538 E UNIVERSITY DRIVE SUITE 200 PHOENIX, AZ 85034	425 INDUSTRIAL DRIVE CHINO VALLEY, AZ 86323		PO BOX 4356 PRESCOTT, AZ 86302	4640 E. COTTON GIN LOOP PHOENIX, AZ 85040	115 S. 48TH ST TEMPE, AZ 85281
Highway Termini	CORDES JCT FLAGSTAFF HIGHWAY, 117	Contractor Name	MEADOW VALLEY CONTRACTORS, INC.	AUSTIN BRIDGE & ROAD, LP	VASTCO, INC.	DEPARTMENT	FANN CONTRACTING, INC	HAYDON BUILDING CORP	FNF CONSTRUCTION, INC.
Project No.	017 CN 322 H630101C IM-017B(210)A	Bid Amount	\$9,994,538.35	\$10,344,717.62	\$10,430,482.00	\$10,431,856.00	\$10,538,505.65	\$10,862,741.70	\$10,871,594.20
	017 CN 322	Rank	_	7	ဇ		4	ഗ Page 16	ဖ 31 of 201

Rank	Bid Amount	Contractor Name	Address of Contractor
_	\$10,879,047.40	LEDCOR CMI INC.	2538 E. UNIVERSITY DR., STE. 100 PHOENIX, AZ 85034
∞	\$10,978,670.15	ACHEN-GARDNER CONSTRUCTION, LLC	550 S. 79TH STREET CHANDLER, AZ 85226
თ	\$11,073,900.00	MARKHAM CONTRACTING CO., INC.	22820 NORTH 19TH AVENUE PHOENIX, AZ 85027
10	\$11,296,936.85	NESBITT CONTRACTING CO., INC.	100 SOUTH PRICE ROAD TEMPE, AZ 85281
	\$12,172,382.29	J. BANICKI CONSTRUCTION, INC.	6423 S. ASH AVENUE TEMPE, AZ 85283
12	\$12,598,057.54	ASPHALT PAVING & SUPPLY, INC.	2425 NORTH GLASSFORD HILL RD PRESCOTT VALLEY, AZ 86314
13	\$13,432,065.05	BISON CONTRACTING CO., INC.	2449 EAST CHAMBERS STREET PHOENIX, AZ 85040

Apparent Low Bidder is 4.2% Under Department Estimate (Difference = (\$437,317.65))

ARIZONA DEPARTMENT OF TRANSPORTATION

ADVERTISEMENT FOR BIDS

BID OPENING: FRIDAY, OCTOBER 29, 2010, AT 11:00 A.M. (M.S.T.)

TRACS NO 017 CN 322 H6301 01C

PROJ NO IM-017-B(210)A

TERMINI CORDES JCT. – FLAGSTAFF HIGHWAY, I-17

LOCATION MUNDS PARK T.I.

ROUTE NO. MILEPOST DISTRICT ITEM NO. I-17 322.17 to 323.22 FLAGSTAFF 15211

The amount programmed for this contract is \$16,000,000. The location and description of the proposed work and the representative items and approximate quantities are as follows:

The proposed traffic interchange work is located in Coconino County on Interstate 17 from milepost 322.17 to 323.22. The work consists of raising the roadway profile, reconstructing two single span bridges, extending a box culvert, removing and reinstalling guard rail, milling the existing pavement and replacing it with Asphaltic Concrete End Product (Special Mix), reconstructing Pinewood Boulevard, improving drainage, reconstructing lighting systems, installing rock containment system, removing and reinstalling water line, placing pavement marking, and performing other related work.

REPRESENTATIVE ITEMS	UNIT	QUANTITY
Remove Bridge	L.SUM	1
Removal of Asphaltic Concrete Pavement	SQ.YD.	40,809
Removal of Portland Cement Concrete	SQ.YD.	4,550
Remove Guard Rail	L.FT.	3,657
Remove Bituminous Pavement (Milling)	SQ.YD.	35,829
Roadway Excavation	CU.YD.	81,494
Aggregate Base, Class 2	CU.YD.	28,162
Joint and Crack Repair	L.FT.	20,000
Asphalt Binder	TON	1,544
Asphaltic Concrete Friction Course	TON	3,922
Asphaltic Concrete (3/4" Mix)(EP)(Sp. Mix)	TON	24,461
Structural Concrete (Class S)(f'c = 3,500)	CU.YD.	512
Structural Concrete (Class S)(f'c = 4,500)	CU.YD.	276
F-Shape Bridge Concrete Barrier and Transition (32")	L.FT.	500
Approach Slab (SD 2.01)	SQ.FT.	3,900
Precast, P/S Member (Box Beam Type BIV-48)	L.FT.	2,760
Reinforcing Steel	LB.	175,695
Storm Drain Pipe	L.FT.	2,576
Dual Component Pavement Marking (Epoxy)	L.FT.	91,300
Pole (Type G) (Standard Base)	EACH	37
Conductor	L.FT.	57,550
Seeding (Class II)	ACRE	41
Water Line	L.FT.	1,060
Concrete Sidewalk (C-05.20)	SQ.FT.	10,517
Guard Rail, W-Beam, Single Face	L.FT.	4,463
Wire Mesh Rockfall Protection	SQ.FT.	72,248
Contractor Quality Control	L.SUM	1
Construction Surveying and Layout	L.SUM	1

The time allowed for the completion of the work included in this project will be 365 working days.

The Arizona Department of Transportation hereby notifies all bidders that pursuant to this advertisement for bids, Disadvantaged Business Enterprises will be afforded full opportunity to submit bids in response to this solicitation and will not be discriminated against on the grounds of race, color, sex, or national origin in consideration for an award.

Project plans, special provisions, and proposal pamphlets may be purchased from Contracts and Specifications Section, 1651 W. Jackson, Room 121F, Phoenix, AZ 85007-3217, (602) 712-7221. Plans and bidding documents should be available for sale to bidders within one week following the advertisement for bids. The cost is \$130, payable at time of order by cash, check or money order. Please indicate whether a bid proposal package or a subcontractor/supplier set is desired. An additional fee of \$5 will be charged for each set of Special Provisions requested which is not accompanied by the purchase of a related set of project plans. Checks should be made payable to the Arizona Department of Transportation. No refund will be made for plans and specifications returned. We cannot guarantee mail delivery.

This project is eligible for electronic bidding.

Cross sections and/or earthwork quantity sheets may be ordered from the Control Desk of Roadway Design Section at (602) 712-8667. Orders must be placed at least five days prior to bid opening to insure availability. Documents may be picked up and paid for at Contracts & Specifications Section.

One CD containing the geotechnical investigation report is available for sale at Contracts and Specifications. The cost of each CD is \$5.00, payable at time of order by cash, check or money order.

No contracting firm will be issued a proposal pamphlet until it has become prequalified. The Application for Contractor Prequalification shall be filed at least 15 calendar days prior to the bid opening date. The Application may be obtained from Contracts and Specifications Section.

No award will be made to any contractor who is not a duly licensed contractor in accordance with Arizona Revised Statutes 32-1101 through 32-1170.03.

All labor employed on this project shall be paid in accordance with the minimum wage rates shown in the General Wage Decision. These rates have been determined in accordance with the requirements of the law and issued by the Secretary of Labor for this project. The wage scale is on file in Contracts and Specifications Section and copies may be obtained at all reasonable times.

A proposal guaranty in the form of either a certified or a cashier's check made payable to the State Treasurer of Arizona for not less than ten percent of the amount of the bid or in the form of a surety (bid) bond for ten percent of the amount of the bid shall accompany the proposal.

Surety (bid) bonds will be accepted only on the form provided by the Department and only from corporate sureties authorized to do business in Arizona.

Proposal pamphlets shall be submitted only in the envelope provided by the Department to: Page 164 of 201

017 CN 322 H6301 01C Page 2 of 3

Arizona Department of Transportation Intermodal Transportation Division Contracts and Specifications Section 1651 West Jackson Street, Room 121F Phoenix, Arizona 85007-3217

Sealed bids will be received until the hour indicated and then publicly opened and read. No bids will be received after the time specified.

Engineering Specialist: Mohammed Salahuddin (602) 712-8260 Construction Supervisor: Astrid Potter (928) 714-2225

> BARRY CROCKETT, Engineer-Manager Contracts & Specifications Section

017 CN 322 H6301 01C IM-017-B(210)A September 30, 2010

017 CN 322 H6301 01C

ARIZONA DEPARTMENT OF TRANSPORTATION INTERMODAL TRANSPORTATION DIVISION CONTRACTS AND SPECIFICATIONS SECTION

BID RESULTS

Completion Date:

120 Calendar Days

The proposed work is located in Maricopa County, at the intersection of 51 Avenue with Northern Avenue, within the City of Glendale. The work consists of adding turn lanes and bus pull-outs to the existing intersection roadways and will involve drainage, paving, signals, traffic markings and landscaping.

Bid Opening Date: 10/08/2010, Prequalification Required, Engineer Specialist: Murphy Richard

Item	LOCAL									
Location	51ST AVE & NORTHERN Phoenix District	Address of Contractor		6423 S. ASH AVENUE TEMPE, AZ 85283	11250 N. CAVE CREEK RD. PHOENIX, AZ 85020	22820 NORTH 19TH AVENUE PHOENIX, AZ 85027	P.O. BOX 10789 GLENDALE, AZ 85318	P.O. BOX 6686 PHOENIX, AZ 85005	100 SOUTH PRICE ROAD TEMPE, AZ 85281	3749 E. SUPERIOR AVE. PHOENIX, AZ 85040
Highway Termini	CITY OF GLENDALE	Contractor Name	DEPARTMENT	J. BANICKI CONSTRUCTION, INC.	AJP ELECTRIC, INC.	MARKHAM CONTRACTING CO., INC.	COMBS CONSTRUCTION COMPANY, INC.	R.K. SANDERS, INC.	NESBITT CONTRACTING CO., INC.	RICOR, INC.
Project No.	0000 MA GLN SH43101C HES GLN-0(030)A	Bid Amount	\$664,400.00	\$674,800.00	\$685,127.00	\$688,540.00	\$747,691.00	\$768,545.50	\$840,238.62	\$871,072.00
	0000 MA GLN GLN-0(030)A	Rank		-	7	က	4	ဟ Page	ဖ e 166 of 2	~ 201

Printed: 11/09/2010

Address of Contractor	P.O. BOX 2790 PAYSON, AZ 85547	1441 E. ALAMEDA PHOENIX, AZ 85024
Contractor Name	INTERMOUNTAIN WEST CIVIL CONSTRUCTORS, P.O. BOX 2790 PAYSON, AZ 85547 INC.	KNOCHEL BROTHERS, INC.
Bid Amount	\$909,916.20	\$983,384.00
Rank	80	თ

Apparent Low Bidder is 1.6% Over Department Estimate (Difference = \$10,400.00)

ARIZONA DEPARTMENT OF TRANSPORTATION

ADVERTISEMENT FOR BIDS

BID OPENING: FRIDAY, OCTOBER 8, 2010, AT 11:00 A.M. (M.S.T.)

TRACS NO 0000 MA GLN SH43101C

PROJ NO HES-GLN-0(030)A
TERMINI CITY OF GLENDALE
LOCATION (51st Avenue & Northern)

ROUTE NO. MILEPOST DISTRICT ITEM NO. N/A PHOENIX LOCAL

The amount programmed for this contract is \$825,000. The location and description of the proposed work and the representative items and approximate quantities are as follows:

The proposed work is located in Maricopa County, at the intersection of 51 Avenue with Northern Avenue, within the City of Glendale. The work consists of adding turn lanes and bus pull-outs to the existing intersection roadways and will involve drainage, paving, signals, traffic markings and landscaping.

REPRESENTATIVE ITEMS	UNIT	QUANTITY
Grading Roadway for Pavement	SY	4,210
Portland Cement Concrete Pavement for Bus Bay	SY	188
Asphaltic Concrete	Ton	730
Foundation for Sign Post	Each	25
Signal Poles	Each	4
Loop Detectors, Various	Each	18
Tree, 24" Box	Each	15
Concrete Curb and Curb and Gutter	LF	3,370

The time allowed for the completion of the work included in the Construction Phase of the contract will be **120** calendar days.

The time allowed for the completion of the work included in the Landscape Establishment Phase of the contract will be **365** calendar days.

The Arizona Department of Transportation hereby notifies all bidders that pursuant to this advertisement for bids, Disadvantaged Business Enterprises will be afforded full opportunity to submit bids in response to this solicitation and will not be discriminated against on the grounds of race, color, sex, or national origin in consideration for an award.

Project plans, special provisions, and proposal pamphlets may be purchased from Contracts and Specifications Section, 1651 W. Jackson, Room 121F, Phoenix, AZ 85007-3217, (602) 712-7221. Plans and bidding documents should be available for sale to bidders within one week following the advertisement for bids. The cost is \$ 42, payable at time of order by cash, check or money order. Please indicate whether a bid proposal package or a subcontractor/supplier set is desired. An additional fee of \$5.00 will be charged for each set of Special Provisions requested which is not accompanied

by the purchase of a related set of project plans. Checks should be made payable to the Arizona Department of Transportation. No refund will be made for plans and specifications returned. We cannot guarantee mail delivery.

This project is eligible for electronic bidding.

No contracting firm will be issued a proposal pamphlet until it has become prequalified. The Application for Contractor Prequalification shall be filed at least 15 calendar days prior to the bid opening date. The Application may be obtained from Contracts and Specifications Section.

No award will be made to any contractor who is not a duly licensed contractor in accordance with Arizona Revised Statutes 32-1101 through 32-1170.03.

All labor employed on this project shall be paid in accordance with the minimum wage rates shown in the General Wage Decision. These rates have been determined in accordance with the requirements of the law and issued by the Secretary of Labor for this project. The wage scale is on file in Contracts and Specifications Section and copies may be obtained at all reasonable times.

A proposal guaranty in the form of either a certified or a cashier's check made payable to the State Treasurer of Arizona for not less than ten percent of the amount of the bid or in the form of a surety (bid) bond for ten percent of the amount of the bid shall accompany the proposal.

Surety (bid) bonds will be accepted only on the form provided by the Department and only from corporate sureties authorized to do business in Arizona.

Proposal pamphlets shall be submitted only in the envelope provided by the Department to:

Arizona Department of Transportation Intermodal Transportation Division Contracts and Specifications Section 1651 West Jackson Street, Room 121F Phoenix, Arizona 85007-3217

Sealed bids will be received until the hour indicated and then publicly opened and read. No bids will be received after the time specified.

Engineering Specialist: Richard Murphy (602) 712-8267 Construction Supervisor: Madhu Reddy (602) 712-8965

> BARRY CROCKETT, Engineer-Manager Contracts & Specifications Section

0000 MA GLN SH43101C HES-GLN-0(030)A RIM:rm:u/word:431BidAd.doc

ARIZONA DEPARTMENT OF TRANSPORTATION INTERMODAL TRANSPORTATION DIVISION CONTRACTS AND SPECIFICATIONS SECTION

BID RESULTS

Completion Date:

120 Working Days

The proposed work is located in Pinal County, within the City of Apache Junction, on Ironwood Drive, immediately north of the 16th avenue traffic interchange and extends northerly approximately 0.50 mile to Broadway Avenue. The proposed work consists of removing and reconstructing existing roadway pavement. Additional work includes construction of an extended storm drain system, reconstruction of sidewalk, sidewalk ramps, curb and gutter, traffic signal improvements, pedestrian improvements and other related works.

Engineer Specialist: Patwary Mohammed Prequalification Required, Bid Opening Date: 10/29/2010,

Item	LOCAL								
Location	IRONWOOD DRIVE 16TH AVE TO BRO Phoenix District	Address of Contractor		P.O. BOX 10789 GLENDALE, AZ 85318	P.O. BOX 2790 PAYSON, AZ 85547	100 SOUTH PRICE ROAD TEMPE, AZ 85281	5959 N 55th AVE GLENDALE, AZ 85301	3749 E. SUPERIOR AVE. PHOENIX, AZ 85040	8211 WEST SHERMAN STREET TOLLESON, AZ 85353
Highway Termini	CITY OF APACHE JUNCTION	Contractor Name	DEPARTMENT	COMBS CONSTRUCTION COMPANY, INC.	INTERMOUNTAIN WEST CIVIL CONSTRUCTORS, INC.	NESBITT CONTRACTING CO., INC.	GUNSIGHT CONSTRUCTION COMPANIES, LLC	RICOR, INC.	CACTUS TRANSPORT, INC.
Project No.	\$S92701C	Bid Amount	\$945,520.00	\$966,574.05	\$972,398.55	\$984,430.05	\$1,029,805.95	\$1,084,946.00	\$1.086.144.20
	0000 PN APJ SS92701C ARRA-APJ0(203)A	Rank		~	8	က	₹ Paç	ശ ge 170 of	ဖ 201

Printed: 11/09/2010

Rank	Bid Amount	Contractor Name	Address of Contractor
_	\$1,091,378.00	MARKHAM CONTRACTING CO., INC.	22820 NORTH 19TH AVENUE PHOENIX, AZ 85027
∞	\$1,109,000.00	M.R. TANNER DEVELOPMENT & CONST, INC. DBA M.R. TANNER CONSTR	M.R. TANNER DEVELOPMENT & CONST, INC. DBA 1327 WEST SAN PEDRO STREET GILBERT, AZ 85233 M.R. TANNER CONSTR
თ	\$1,127,000.00	VISUS ENGINEERING CONSTRUCTION, INC.	1831 NORTH ROCHESTER MESA, AZ 85205
10	\$1,149,946.78	PIERSON CONSTRUCTION CORPORATION	222 S 52ND STREET TEMPE, AZ 85281
	\$1,155,909.55	J. BANICKI CONSTRUCTION, INC.	6423 S. ASH AVENUE TEMPE, AZ 85283
12	\$1,229,693.75	STANDARD CONSTRUCTION COMPANY, INC.	810 E WESTERN AVE AVONDALE, AZ 85323
13	\$1,241,719.40	KNOCHEL BROTHERS, INC.	1441 E. ALAMEDA PHOENIX, AZ 85024
4	\$1,247,493.25	EAGLE ROCK EXCAVATING, LLC	4750 N. LA CHOLLA BLVD. TUCSON, AZ 85705
15	\$1,280,045.00	ACHEN-GARDNER CONSTRUCTION, LLC	550 S. 79TH STREET CHANDLER, AZ 85226
16	\$1,367,995.09	RDC CONSTRUCTION, INC	P.O. BOX 11081 CASA GRANDE, AZ 85130

Apparent Low Bidder is 2.2% Over Department Estimate (Difference = \$21,054.05)

ARIZONA DEPARTMENT OF TRANSPORTATION

ADVERTISEMENT FOR BIDS

BID OPENING: FRIDAY, OCTOBER 29, 2010, AT 11:00 A.M. (M.S.T.)

TRACS NO 0000 PN APJ SS92701C PROJ NO ARRA-APJ-0(203)A

TERMINI CITY OF APACHE JUNCTION

LOCATION IRONWOOD DRIVE, 16TH AVE. TO BROADWAY AVE.

ROUTE NO. MILEPOST DISTRICT ITEM NO. N/A N/A PHOENIX LOCAL

The amount programmed for this contract is \$1,467,000. The location and description of the proposed work and the representative items and approximate quantities are as follows:

The proposed work is located in Pinal County, within the City of Apache Junction, on Ironwood Drive, immediately north of the 16th avenue traffic interchange and extends northerly approximately 0.50 mile to Broadway Avenue. The proposed work consists of removing and reconstructing existing roadway pavement. Additional work includes construction of an extended storm drain system, reconstruction of sidewalk, sidewalk ramps, curb and gutter, traffic signal improvements, pedestrian improvements and other related works.

REPRESENTATIVE ITEMS	UNIT	QUANTITY
Grading Roadway for Pavement	Sq. Yd.	17,000
Aggregate Base, Class 2	Cu. Yd.	3,300
Asphaltic Concrete (3/4" Mix)	Ton	5,600
Reinforced Concrete Pipe (Various Sizes)	L. Ft.	1,150
Pavement Marking (Thermoplastic)	L. Ft.	8,600
Conductors	L. Ft.	3,500
Loop Detector for Traffic Signal (Various Sizes)	Each	10
Reset Frame and Cover for Manhole and Valve box	Each	22
Concrete Curb and Gutter	L. Ft.	1,480
Concrete Sidewalk	Sq. Ft.	10,570
Concrete Driveway	Sq. Ft.	8,300
Contractor Quality Control	L. Sum	1
Construction Surveying and Layout	L. Sum	1

The time allowed for the completion of the work included in this project will be 120 working days.

The Arizona Department of Transportation hereby notifies all bidders that pursuant to this advertisement for bids, Disadvantaged Business Enterprises will be afforded full opportunity to submit bids in response to this solicitation and will not be discriminated against on the grounds of race, color, sex, or national origin in consideration for an award.

Project plans, special provisions, and proposal pamphlets may be purchased from Contracts and Specifications Section, 1651 W. Jackson, Room 121F, Phoenix, AZ 85007-3217, (602) 712-7221. Plans and bidding documents should be available for sale to bidders within one week following the advertisement for bids. The cost is \$25.00, payable at time of order by cash, check or money order. Please indicate whether a bid proposal package or a subcontractor/supplier set is desired. An additional fee of \$5.00 will be charged for each set

Page 172 of 201

of Special Provisions requested which is not accompanied by the purchase of a related set of project plans. Checks should be made payable to the Arizona Department of Transportation. No refund will be made for plans and specifications returned. We cannot guarantee mail delivery.

This project is eligible for electronic bidding.

No contracting firm will be issued a proposal pamphlet until it has become prequalified. The Application for Contractor Prequalification shall be filed at least 15 calendar days prior to the bid opening date. The Application may be obtained from Contracts and Specifications Section.

No award will be made to any contractor who is not a duly licensed contractor in accordance with Arizona Revised Statutes 32-1101 through 32-1170.03.

All labor employed on this project shall be paid in accordance with the minimum wage rates shown in the General Wage Decision. These rates have been determined in accordance with the requirements of the law and issued by the Secretary of Labor for this project. The wage scale is on file in Contracts and Specifications Section and copies may be obtained at all reasonable times.

A proposal guaranty in the form of either a certified or a cashier's check made payable to the State Treasurer of Arizona for not less than ten percent of the amount of the bid or in the form of a surety (bid) bond for ten percent of the amount of the bid shall accompany the proposal.

Surety (bid) bonds will be accepted only on the form provided by the Department and only from corporate sureties authorized to do business in Arizona.

Proposal pamphlets shall be submitted only in the envelope provided by the Department to:

Arizona Department of Transportation Intermodal Transportation Division Contracts and Specifications Section 1651 West Jackson Street, Room 121F Phoenix, Arizona 85007-3217

Sealed bids will be received until the hour indicated and then publicly opened and read. No bids will be received after the time specified.

Engineering Specialist: Mohammed Patwary (602) 712-8187 Construction Supervisor: Julie E. Kliewer (602) 712-8965

BARRY CROCKETT,
Engineer-Manager
Contracts & Specifications Section

MP: mp: U\A PROJECTS\SS92701C\ADVERTISE: Long AD SS927

Date: 10/04/2010

Printed: 11/09/2010

ARIZONA DEPARTMENT OF TRANSPORTATION INTERMODAL TRANSPORTATION DIVISION CONTRACTS AND SPECIFICATIONS SECTION

BID RESULTS

Completion Date:

425 Working Days

The proposed work for Project 093 MO 113 H743801C is located in Mohave County on US 93, approximately 10 miles north of Wikieup. The project includes constructing a two-lane southbound roadway between milepost 113.00 and milepost 116.30. The work consists of grading, paving, installing pipe culverts, extending concrete box culverts, constructing new AASHTO Type 4 girder concrete bridges, installing guardrail and guardrail end terminals, placing pavement markings, signing, seeding, and other miscellaneous work.

two-lane southbound roadway between milepost 109.13 and milepost 113.00. The work consists of grading, paving, installing pipe culverts, extending concrete box culverts, constructing new AASHTO Type 6 modified girder concrete bridges, installing guardrail and guardrail end terminals, placing pavement markings, signing, seeding, and other The proposed work for Project 093 MO 109 H743901C is located in Mohave County on US 93, approximately 13 miles north of Wikieup. The project includes constructing a miscellaneous work.

Engineer Specialist: Hossain Iqbal Prequalification Required, Bid Opening Date: 10/08/2010,

Item	30010	27510						
Location	US 93, SB DELUGE WASH Kingman District	US 93, SB WAGON BOW RANCH Kingman District	Address of Contractor	115 S. 48TH ST TEMPE, AZ 85281		8333 E. HARTFORD DRIVE SCOTTSDALE, AZ 85255	PO BOX 4356 PRESCOTT, AZ 86302	16646 E LASER DRIVE FOUNTAIN HILLS, AZ 85268
Highway Termini	WICKENBURG - KINGMAN HIGHWAY (US 93)	WICKENBURG - KINGMAN HIGHWAY (US 93)	Contractor Name	FNF CONSTRUCTION, INC.	DEPARTMENT	AMES CONSTRUCTION, INC.	FANN CONTRACTING, INC	R.E.MONKS CONSTRUCTION COMPANY, LLC
Project No.	093 MO 113 H743801C 093-B-(202)N	093 MO 109 H743901C 093-B-(203)N	Bid Amount	\$25,936,716.65	\$26,555,589.00	\$27,081,110.22	\$27,567,730.00	\$27,578,176.91
	093 MO 113 F	093 MO 109 l	Rank	1		2	ო Page 174	√ 4 of 201

Page 2 of 2 Printed: 11/09/2010

2425 N GLASSFORD HILL RD PRESCOTT VALLEY, AZ 86314 2538 E UNIVERSITY DRIVE SUITE 200 PHOENIX, AZ 85034 9685 VIA EXCELENCIA, SUITE 200 SAN DIEGO, CA 92126 22820 NORTH 19TH AVENUE PHOENIX, AZ 85027 Address of Contractor 4602 E. THOMAS RD. PHOENIX, AZ 85018 MEADOW VALLEY CONTRACTORS, INC. MARKHAM CONTRACTING CO., INC. **Contractor Name** COFFMAN SPECIALTIES, INC. AUSTIN BRIDGE & ROAD, LP ROYDEN/AP&S, JV, LLC. \$30,485,000.00 \$30,099,422.00 \$30,753,253.02 \$28,332,504.05 \$30,056,981.20 **Bid Amount** Rank 2 9 / ω 0

Apparent Low Bidder is 2.3% Under Department Estimate (Difference = (\$618,872.35))

ARIZONA DEPARTMENT OF TRANSPORTATION

ADVERTISEMENT FOR BIDS

BID OPENING: FRIDAY, OCTOBER 08, 2010, AT 11:00 A.M. (M.S.T.)

TRACS NO 093 MO 113 H743801C
PROJ NO STP-093-B(202)N

TERMINI WICKENBURG – KINGMAN HIGHWAY (US 93)

LOCATION SOUTHBOUND DELUGE WASH

TRACS NO 093 MO 109 H743901C PROJ NO STP-093-B(203)N

TERMINI WICKENBURG – KINGMAN HIGHWAY (US 93)

LOCATION SOUTHBOUND WAGON BOW RANCH

 ROUTE NO.
 MILEPOST
 DISTRICT
 ITEM NO.

 US 93
 113.00 to 116.30
 KINGMAN
 30010

 US 93
 109.13 to 113.00
 KINGMAN
 27510

The amount programmed for this contract is \$45,800,000. The location and description of the proposed work and the representative items and approximate quantities are as follows:

The proposed work for **Project 093 MO 113 H743801C** is located in Mohave County on US 93, approximately 10 miles north of Wikieup. The project includes constructing a two-lane southbound roadway between milepost 113.00 and milepost 116.30. The work consists of grading, paving, installing pipe culverts, extending concrete box culverts, constructing new AASHTO Type 4 girder concrete bridges, installing guardrail and guardrail end terminals, placing pavement markings, signing, seeding, and other miscellaneous work.

The proposed work for **Project 093 MO 109 H743901C** is located in Mohave County on US 93, approximately 13 miles north of Wikieup. The project includes constructing a two-lane southbound roadway between milepost 109.13 and milepost 113.00. The work consists of grading, paving, installing pipe culverts, extending concrete box culverts, constructing new AASHTO Type 6 modified girder concrete bridges, installing guardrail and guardrail end terminals, placing pavement markings, signing, seeding, and other miscellaneous work.

REPRESENTATIVE ITEMS	UNIT	QUANTITY
Clearing and Grubbing	Acre	210
Roadway Excavation	Cu.Yd.	880,000
Drainage Excavation	Cu.Yd.	34,000
Borrow (In Place)	Cu.Yd.	45,400
Aggregate Base, Class 2	Cu.Yd.	67,600
Asphaltic Concrete Friction Course (Asphalt-Rubber)	Ton	4,500
Asphaltic Concrete (SHRP) End Product (3/4" Mix)	Ton	87,000
Pipe, Corrugated Metal (Various Sizes)	L.Ft.	1,450
Pipe Culvert (Various Sizes)	L.Ft.	4,450
Structural Concrete	Cu.Yd.	10,000
F-Shape Concrete Barrier and Transition	L.Ft.	Page 176, 860 1

Deck Joint Assembly (Various Types)	L.Ft.	310
Approach Slab	Sq.Ft.	5,400
Precast, P/S Member (AASHTO Girder)(Various Types)	L.Ft.	3,900
Reinforcing Steel	Lb.	1,560,000
Drilled Shaft Foundation (Various Diameters)	L.Ft.	2,050
Pavement Marking (Painted)	L.Ft.	496,500
Pavement Marking (Thermoplastic)	L.Ft.	304,000
Pavement Markers (Raised)	Each	7,100
Seeding	Acre	150
Cactus (Various Sizes)	Each	1,130
Game Fence	L.Ft.	54,500
Guard Rail, W-Beam, Single Face	L.Ft.	5,300
Cattle Guard (Various Units)	Each	11
Riprap (Slope Mattress)	Cu.Yd.	3,200
Riprap (Various Gradations)	Cu.Yd.	20,600
Rail Bank Protection	L.Ft.	1,950
Cement Stabilized Alluvium	Cu.Yd.	9,300
Provide-On-The-job Training	Hour	1,500
Contractor Quality Control	L.Sum	1
Construction Surveying and Layout	L.Sum	1
Ground-In-Rumble Strip	L.Ft.	132,000

The time allowed for the completion of the work included in the Construction Phase of the contract will be 425 working days.

The time allowed for the completion of the work included in the Landscape Establishment Phase of the contract will be 365 calendar days.

The Arizona Department of Transportation hereby notifies all bidders that pursuant to this advertisement for bids, Disadvantaged Business Enterprises will be afforded full opportunity to submit bids in response to this solicitation and will not be discriminated against on the grounds of race, color, sex, or national origin in consideration for an award.

Project plans, special provisions, and proposal pamphlets may be purchased from Contracts and Specifications Section, 1651 W. Jackson, Room 121F, Phoenix, AZ 85007-3217, (602) 712-7221. Plans and bidding documents should be available for sale to bidders within one week following the advertisement for bids. The cost is \$310.00, payable at time of order by cash, check or money order. Please indicate whether a bid proposal package or a subcontractor/supplier set is desired. An additional fee of \$5.00 will be charged for each set of Special Provisions requested which is not accompanied by the purchase of a related set of project plans. Checks should be made payable to the Arizona Department of Transportation. No refund will be made for plans and specifications returned. We cannot guarantee mail delivery.

This project is eligible for electronic bidding.

Cross sections and/or earthwork quantity sheets, if available, may be ordered from the Control Desk of Roadway Design Section at (602) 712-8667. Orders must be placed at least five days prior to bid opening to insure availability. Documents may be picked up and paid for at Contracts & Specifications Section.

No contracting firm will be issued a proposal pamphlet until it has become prequalified. The Application for Contractor Prequalification shall be filed at least 15 calendar days prior to the bid opening date. The Application may be obtained from Contracts and Specifications Section.

No award will be made to any contractor who is not a duly licensed contractor in accordance with Arizona Revised Statutes 32-1101 through 32-1170.03.

All labor employed on this project shall be paid in accordance with the minimum wage rates shown in the General Wage Decision. These rates have been determined in accordance with the requirements of the law and issued by the Secretary of Labor for this project. The wage scale is on file in Contracts and Specifications Section and copies may be obtained at all reasonable times.

A proposal guaranty in the form of either a certified or a cashier's check made payable to the State Treasurer of Arizona for not less than ten percent of the amount of the bid or in the form of a surety (bid) bond for ten percent of the amount of the bid shall accompany the proposal.

Surety (bid) bonds will be accepted only on the form provided by the Department and only from corporate sureties authorized to do business in Arizona.

Proposal pamphlets shall be submitted only in the envelope provided by the Department to:

Arizona Department of Transportation Intermodal Transportation Division Contracts and Specifications Section 1651 West Jackson Street, Room 121F Phoenix, Arizona 85007-3217

Sealed bids will be received until the hour indicated and then publicly opened and read. No bids will be received after the time specified.

C&S Technical Leader: Iqbal Hossain (602) 712-7471 Construction Supervisor: Luke Brazdys (928) 681-6039

> BARRY CROCKETT, Engineer-Manager Contracts & Specifications Section

ARIZONA DEPARTMENT OF TRANSPORTATION INTERMODAL TRANSPORTATION DIVISION CONTRACTS AND SPECIFICATIONS SECTION

BID RESULTS

Completion Date:

100 Working Days

The proposed work for Project 095 LA 132 H665601C is located in La Paz County on State Route 95 approximately 15 miles south of the Town of Parker, between mileposts 132.50 and 140.90. The work encompasses widening the roadway to add paved shoulders. The work consists of roadway excavation, cold recycled AC millings placement, pipe culvert extension, pipe lining, signing, marking, and other miscellaneous work.

The proposed work for Project 072 LA 013 H665501C is located in La Paz County on State Route 72 south of the JCT SR 95, between mileposts 13.27 and 14.49. The work encompasses widening the roadway to add paved shoulders. The work consists of roadway excavation, cold recycled AC millings placement, pipe culvert extension, pipe lining, signing, marking, and other miscellaneous work.

Engineer Specialist: Patwary Mohammed Prequalification Required, Bid Opening Date: 10/22/2010,

Item	11211	11311						6314	
Location	MP 13.27- MP 14.49 Yuma District	MP 132.5 TO MP 140.9 Yuma District	Address of Contractor	P.O. BOX 10789 GLENDALE, AZ 85318		PO BOX 4356 PRESCOTT, AZ 86302	22820 NORTH 19TH AVENUE PHOENIX, AZ 85027	2425 NORTH GLASSFORD HILL RD PRESCOTT VALLEY, AZ 86314	P.O. BOX 63035 PHOENIX, AZ 85082
Highway Termini	JCT SR 95 - HOPE HWY (SR 72)	QUARTZSITE-PARKER-TOPOCK HWY (SR 95)	Contractor Name	COMBS CONSTRUCTION COMPANY, INC.	DEPARTMENT	FANN CONTRACTING, INC	MARKHAM CONTRACTING CO., INC.	ASPHALT PAVING & SUPPLY, INC.	D B A CONSTRUCTION INC.
Project No.	072 LA 013 H665501C 072-A(200)A	095 LA 132 H665601C 095-C-(205)A	Bid Amount	\$1,733,146.60	\$1,785,938.00	\$1,848,765.00	\$2,043,887.84	\$2,336,666.00	\$2,378,220.00
	072 LA 013 H6	095 LA 132 H6(Rank	_		8	ო Pa	∀ ge 179 of	က 201

Address of Contractor	7520 E. ADOBE DRIVE SCOTTSDALE. AZ 85255
Contractor Name	RUMMEL CONSTRUCTION. INC
Bid Amount	\$2.541.328.70
Rank	9

Apparent Low Bidder is 3.0% Under Department Estimate (Difference = (\$52,791.40))

ADVERTISEMENT FOR BIDS

BID OPENING: FRIDAY, OCTOBER 22, 2010, AT 11:00 A.M. (M.S.T.)

TRACS NO 095 LA 132 H665601C PROJ NO STP-095-C(205)A

TERMINI QUARTZSITE-PARKER-TOPOCK HWY (SR 95)

LOCATION MP 132.5 – MP 140.9

TRACS NO 072 LA 013 H665501C PROJ NO STP-072-A(200)A

TERMINI JCT SR 95 – HOPE HWY (SR 72)

LOCATION MP 13.27 – MP 14.49

ROUTE NO. MILEPOST DISTRICT ITEM NO. SR 95 132.50 to 140.90 YUMA 11311 SR 72 13.27 to 14.49 YUMA 11211

The amount programmed for this contract is \$2,800,000. The location and description of the proposed work and the representative items and approximate quantities are as follows:

The proposed work for Project **095 LA 132 H665601C** is located in La Paz County on State Route 95 approximately 15 miles south of the Town of Parker, between mileposts 132.50 and 140.90. The work encompasses widening the roadway to add paved shoulders. The work consists of roadway excavation, cold recycled AC millings placement, pipe culvert extension, pipe lining, signing, marking, and other miscellaneous work.

The proposed work for Project **072 LA 013 H665501C** is located in La Paz County on State Route 72 south of the JCT SR 95, between mileposts 13.27 and 14.49. The work encompasses widening the roadway to add paved shoulders. The work consists of roadway excavation, cold recycled AC millings placement, pipe culvert extension, pipe lining, signing, marking, and other miscellaneous work.

REPRESENTATIVE ITEMS	UNIT	QUANTITY
Removal of Asphaltic Concrete Pavement	Sq. Yd.	10,600
Roadway Excavation	Cu. Yd.	78,980
Aggregate Base Class 2	Cu. Yd.	8,950
Recycled Asphaltic Concrete (Cold Recycling)	Ton	7,570
Pipe, Corrugated Metal (Various Sizes)	L. Ft.	350
Metal End safety Section (Various Sizes)	Each	34
Pipe Lining (Various Sizes)	L. Ft.	1,220
Pavement Marking (Paint)	L. Ft.	43,000
Pavement Marking (Thermoplastic)	L. Ft.	64,500
Seeding Class II	Acre	28
Erosion Control (Wattles)	L. Ft.	21,250
Barbed Wire Fence, Type 1	L. Ft.	7,090
Contractor Quality Control	L. Sum	1
Construction Surveying and Layout	L. Sum	Page 181 of 2 01

The time allowed for the completion of the work included in this project will be 100 working days.

The Arizona Department of Transportation hereby notifies all bidders that pursuant to this advertisement for bids, Disadvantaged Business Enterprises will be afforded full opportunity to submit bids in response to this solicitation and will not be discriminated against on the grounds of race, color, sex, or national origin in consideration for an award.

Project plans, special provisions, and proposal pamphlets may be purchased from Contracts and Specifications Section, 1651 W. Jackson, Room 121F, Phoenix, AZ 85007-3217, (602) 712-7221. Plans and bidding documents should be available for sale to bidders within one week following the advertisement for bids. The cost is \$42.00, payable at time of order by cash, check or money order. Please indicate whether a bid proposal package or a subcontractor/supplier set is desired. An additional fee of \$5.00 will be charged for each set of Special Provisions requested which is not accompanied by the purchase of a related set of project plans. Checks should be made payable to the Arizona Department of Transportation. No refund will be made for plans and specifications returned. We cannot guarantee mail delivery.

This project is eligible for electronic bidding.

Cross sections and/or earthwork quantity sheets, if available, may be ordered from the Control Desk of Roadway Design Section at (602) 712-8667. Orders must be placed at least five days prior to bid opening to insure availability. Documents may be picked up and paid for at Contracts & Specifications Section.

No contracting firm will be issued a proposal pamphlet until it has become prequalified. The Application for Contractor Prequalification shall be filed at least 15 calendar days prior to the bid opening date. The Application may be obtained from Contracts and Specifications Section.

No award will be made to any contractor who is not a duly licensed contractor in accordance with Arizona Revised Statutes 32-1101 through 32-1170.03.

All labor employed on this project shall be paid in accordance with the minimum wage rates shown in the General Wage Decision. These rates have been determined in accordance with the requirements of the law and issued by the Secretary of Labor for this project. The wage scale is on file in Contracts and Specifications Section and copies may be obtained at all reasonable times.

A proposal guaranty in the form of either a certified or a cashier's check made payable to the State Treasurer of Arizona for not less than ten percent of the amount of the bid or in the form of a surety (bid) bond for ten percent of the amount of the bid shall accompany the proposal.

Surety (bid) bonds will be accepted only on the form provided by the Department and only from corporate sureties authorized to do business in Arizona.

Proposal pamphlets shall be submitted only in the envelope provided by the Department to:

Arizona Department of Transportation Intermodal Transportation Division Contracts and Specifications Section 1651 West Jackson Street, Room 121F Phoenix, Arizona 85007-3217

Sealed bids will be received until the hour indicated and then publicly opened and read. No bids will be received after the time specified.

Engineering Specialist: Mohammed Patwary (602) 712-8187 Construction Supervisor: Jaime Hernandez (928) 317-2150

> BARRY CROCKETT, Engineer-Manager Contracts & Specifications Section

MP: mp: U\A PROJECTS\H665601C\ADVERTISE: Long AD H6656

Date: September 27, 2010.

Printed: 11/09/2010

ARIZONA DEPARTMENT OF TRANSPORTATION INTERMODAL TRANSPORTATION DIVISION CONTRACTS AND SPECIFICATIONS SECTION

BID RESULTS

Completion Date:

60 Working Days

The proposed landscape construction project is located on in Mohave County on SR 95 in the City of Lake Havasu City. The project begins at MP 182.5 and extends north a distance of 0.62 miles. The work consists of landscaping, irrigation, decomposed granite, rock mulch, concrete pads, trash receptacles, and other related work.

Bid Opening Date: 10/29/2010, Prequalification Required, Engineer Specialist: Petrillo Robert

Item	11811							
Location	MESQUITE AVE - PALO VERDE AVE Kingman District	Address of Contractor	7615 N. 75TH AVENUE SUITE #101 GLENDALE, AZ 85303		2526 E, SOUTHERN AVENUE PHOENIX, AZ 85040	6267 S. 157TH WAY GILBERT, AZ 85298	4640 E. COTTON GIN LOOP PHOENIX, AZ 85040	3104 E. CAMELBACK ROAD #507 PHOENIX, AZ 85016
Highway Termini	QUARTZSITE-PARKER-TOPOCK HIGHWAY (SR 95)	Contractor Name	LAND-TECH LANDSCAPE CONSTRUCTION LLC 76	DEPARTMENT	GOTHIC LANDSCAPING INCORPORATED 25	NICKLE CONTRACTING L.L.C.	HAYDON BUILDING CORP	RECON INC. 31
Project No.	095 MO 182 H789701C 095-C-(204)A	Bid Amount	\$396,000.00	\$424,173.00	\$425,614.52	\$468,285.75	\$469,368.20	\$471,633.65
	095 MO 182 H7E	Rank	-		2	ဇ	4	2

ADVERTISEMENT FOR BIDS

BID OPENING: (FRIDAY, OCTOBER 8, 2010), AT 11:00 A.M. (M.S.T.)

TRACS NO 095 MO 182 H789701C PROJ NO TEA-095-C(204)A

TERMINI QUARTZSITE – PARKER – TOPOCK HIGHWAY (SR 95)

LOCATION MESQUITE AVE – S. PALO VERDE AVE

ROUTE NO. MILEPOST DISTRICT ITEM NO. SR 95 182 KINGMAN 11811

The amount programmed for this contract is \$ 477,000. The location and description of the proposed work and the representative items and approximate quantities are as follows:

The proposed landscape construction project is located on in Mohave County on SR 95 in the City of Lake Havasu City. The project begins at MP 182.5 and extends north a distance of 0.62 miles. The work consists of landscaping, irrigation, decomposed granite, rock mulch, concrete pads, trash receptacles, and other related work.

REPRESENTATIVE ITEMS	UNIT	QUANTITY
Jacking, Boring, or Tunneling of Pipe (Sleeves)	L.FT.	171
Decomposed Granite (1" Screened)(2" Depth)	SQ. YD.	23,210
Rock Mulch (2" – 6")	SQ.YD.	6,010
Tree (5 Gallon)	EACH	38
Tree (15 Gallon)	EACH	54
Tree (Palm)(8' to 10' High)	EACH	7
Shrub (1 Gallon)	EACH	99
Shrub (5 Gallon)	EACH	73
Ocotillo (4' to 6' High)	EACH	10
Controller (Automatic)	EACH	2
Control Valve (Remote)(Automatic)(1")	EACH	28
Gate Valves (1", 2-1/2")	EACH	32
Bubbler Heads	EACH	286
PVC (Schedule 40)(6")	L.FT.	100
PVC (Schedule 40)(1", 2-1/2")	L.FT.	7,610
PVC (SDR 21)(Class 200)(3/4")	L.FT.	13,150
Riprap (Gabions)(Decorative)	CU.YD.	27
Trash Receptacle	EACH	3
Construction Surveying and Layout	L.SUM	1

The time allowed for the completion of the work included in this project will be 60 working days, plus an additional 365 calendar day landscape establishment period.

The Arizona Department of Transportation hereby notifies all bidders that pursuant to this advertisement for bids, Disadvantaged Business Enterprises will be afforded full opportunity to submit bids in response to this solicitation and will not be discriminated against on the grounds of race, color, sex, or national origin in consideration for an award.

Project plans, special provisions, and proposal pamphlets may be purchased from Contracts and Specifications Section, 1651 W. Jackson, Room 121F, Phoenix, AZ 85007-3217, (602) 712-7221. Plans and bidding documents should be available for sale to bidders within one week following the advertisement for bids. The cost is \$17.00 payable at time of order by cash, check or money order. Please indicate whether a bid proposal package or a subcontractor/supplier set is desired. An additional fee of \$5.00 will be charged for each set of Special Provisions requested which is not accompanied by the purchase of a related set of project plans. Checks should be made payable to the Arizona Department of Transportation. No refund will be made for plans and specifications returned. We cannot guarantee mail delivery.

This project is eligible for electronic bidding.

No contracting firm will be issued a proposal pamphlet until it has become prequalified. The Application for Contractor Prequalification shall be filed at least 15 calendar days prior to the bid opening date. The Application may be obtained from Contracts and Specifications Section.

No award will be made to any contractor who is not a duly licensed contractor in accordance with Arizona Revised Statutes 32-1101 through 32-1170.03.

All labor employed on this project shall be paid in accordance with the minimum wage rates shown in the General Wage Decision. These rates have been determined in accordance with the requirements of the law and issued by the Secretary of Labor for this project. The wage scale is on file in Contracts and Specifications Section and copies may be obtained at all reasonable times.

A proposal guaranty in the form of either a certified or a cashier's check made payable to the State Treasurer of Arizona for not less than ten percent of the amount of the bid or in the form of a surety (bid) bond for ten percent of the amount of the bid shall accompany the proposal.

Surety (bid) bonds will be accepted only on the form provided by the Department and only from corporate sureties authorized to do business in Arizona.

Proposal pamphlets shall be submitted only in the envelope provided by the Department to:

Arizona Department of Transportation Intermodal Transportation Division Contracts and Specifications Section 1651 West Jackson Street, Room 121F Phoenix, Arizona 85007-3217

Sealed bids will be received until the hour indicated and then publicly opened and read. No bids will be received after the time specified.

Engineering Specialist: Robert Petrillo (602) 712-8168 Construction Supervisor: Chris Olson (928) 681-6015

BARRY CROCKETT
Engineer-Manager
Contracts & Specifications Section

095 MO 182 H789701C TEA-095-C(204)A 09/08/2010

Page 2 of 2 Page 186 of 201

ARIZONA DEPARTMENT OF TRANSPORTATION INTERMODAL TRANSPORTATION DIVISION CONTRACTS AND SPECIFICATIONS SECTION

BID RESULTS

Completion Date:

135 Working Days

The proposed curve realignment project is located in Pinal County, on SR 177, beginning at milepost 163.80 and ending at milepost 164.40. The project location is approximately 5 miles south of the Town of Superior. The work consists of constructing a new permanent roadway on both a new horizontal and vertical alignment, as well as constructing a temporary detour roadway. The curve realignment work will include roadway excavation, removal of existing pavement, placing new asphaltic concrete pavement, installation of new and extension of existing corrugated metal pipe culverts and related channel realignment, installation of guardrail and barbed wire fence, pavement marking and signing, landscaping, utility relocations, and other related work.

Prequalification Required, Engineer Specialist: Petrillo Robert Bid Opening Date: 10/29/2010,

Proje	Project No.	Highway Termini	Location
177 PN 163 H692101C HES 177-A(003)A	4	WINKELMAN - SUPERIOR HIGHWAY (SR 177)	SR 177 MP 163.8 - 164.40 Globe District 16211
Bid Amount		Contractor Name	Address of Contractor
\$2,101,972.65		FANN CONTRACTING, INC	PO BOX 4356 PRESCOTT, AZ 86302
\$2,133,072.60		SKANSKA USA CIVIL WEST ROCKY MOUNTAIN DISTRICT INC.	1250 W. WASHINGTON ST TEMPE, AZ 85281
\$2,277,684.97		C.S. & W. CONTRACTORS, INC.	6135 N. 7TH STREET PHOENIX, AZ 85014
\$2,278,704.55		BISON CONTRACTING CO., INC.	2449 EAST CHAMBERS STREET PHOENIX, AZ 85040
\$2,445,751.00		DEPARTMENT	
\$2,477,742.00		R.E.MONKS CONSTRUCTION COMPANY, LLC	16646 E LASER DRIVE FOUNTAIN HILLS, AZ 85268
\$2,507,057.00		FNF CONSTRUCTION, INC.	115 S. 48TH ST TEMPE, AZ 85281

Page 2 of 2 Printed: 11/09/2010

Rank	Bid Amount	Contractor Name	Address of Contractor
7	\$2,532,232.76	MARKHAM CONTRACTING CO., INC.	22820 NORTH 19TH AVENUE PHOENIX, AZ 85027
ω	\$2,665,878.00	MERIDIAN ENGINEERING COMPANY	3855 NORTH BUSINESS CENTER DRIVE TUCSON, AZ 85705
თ	\$2,973,404.60	J. BANICKI CONSTRUCTION, INC.	6423 S. ASH AVENUE TEMPE, AZ 85283

Apparent Low Bidder is 14.1% Under Department Estimate (Difference = (\$343,778.35))

ARIZONA DEPARTMENT OF TRANSPORTATION ADVERTISEMENT FOR BIDS

BID OPENING: FRIDAY, OCTOBER 29, 2010, AT 11:00 A.M. (M.S.T.)

TRACS NO 177 PN 163 H692101C PROJ NO HES-177-A(003)A

TERMINI WINKELMAN-SUPERIOR HIGHWAY (SR 177)

LOCATION MP 163.80 – MP 164.40

ROUTE NO. MILEPOST DISTRICT ITEM NO. SR 177 163.80 to 164.40 GLOBE 16211

The amount programmed for this contract is \$ 5,250,000. The location and description of the proposed work and the representative items and approximate quantities are as follows:

The proposed curve realignment project is located in Pinal County, on SR 177, beginning at milepost 163.80 and ending at milepost 164.40. The project location is approximately 5 miles south of the Town of Superior. The work consists of constructing a new permanent roadway on both a new horizontal and vertical alignment, as well as constructing a temporary detour roadway. The curve realignment work will include roadway excavation, removal of existing pavement, placing new asphaltic concrete pavement, installation of new and extension of existing corrugated metal pipe culverts and related channel realignment, installation of guardrail and barbed wire fence, pavement marking and signing, landscaping, utility relocations, and other related work.

REPRESENTATIVE ITEMS	UNIT	QUANTITY
Remove AC Pavement	SQ.YD.	15,000
Remove Guardrail	L.FT.	2,900
Remove Fence	L.FT.	5,540
Roadway Excavation	CU.YD.	74,900
Drainage Excavation	CU.YD.	870
Borrow	CU.YD.	7,300
Trenching & Backfill for Gas Line	L.FT.	1,170
Aggregate Base, Class 2	CU.YD.	3,660
Asphaltic Concrete (Misc. Struct.)(Special N	lix) TON	4,590
Emulsified Asphalt (CRS-2)	TON	26
Cover Material	CU.YD.	140
Pipe, Corrugated Metal (24"–54")	L.FT.	750
Drainage Structure – Headwall	EACH	4
Barbed Wire Fence	L.FT.	5,740
Construct Guard Rail from Salvage	L.FT.	1,150
Guard Rail Terminal	EACH	3
Temporary Pavement Marking (Stripe)	L.FT.	22,800
Permanent Pavement Marking (Painted)	L.FT.	10,950
Permanent Pavement Marking (Thermoplas	•	16,430
Seeding (Class II)	ACRE	12
Cactus (Saguaro)(15 Gallon)	EACH	9
Contractor Quality Control	L.SUM	1
Construction Surveying and Layout	L.SUM	1

Page 1 of 3

Page 189 of 201

The time allowed for the completion of the work included in this project will be 135 working days. In addition, there will be a Landscaping Establishment period of 60 calendar days.

The Arizona Department of Transportation hereby notifies all bidders that pursuant to this advertisement for bids, Disadvantaged Business Enterprises will be afforded full opportunity to submit bids in response to this solicitation and will not be discriminated against on the grounds of race, color, sex, or national origin in consideration for an award.

Project plans, special provisions, and proposal pamphlets may be purchased from Contracts and Specifications Section, 1651 W. Jackson, Room 121F, Phoenix, AZ 85007-3217, (602) 712-7221. Plans and bidding documents should be available for sale to bidders within one week following the advertisement for bids. The cost is \$39.00, payable at time of order by cash, check or money order. Please indicate whether a bid proposal package or a subcontractor/supplier set is desired. An additional fee of \$5.00 will be charged for each set of Special Provisions requested which is not accompanied by the purchase of a related set of project plans. Checks should be made payable to the Arizona Department of Transportation. No refund will be made for plans and specifications returned. We cannot guarantee mail delivery.

This project is eligible for electronic bidding.

Cross sections and/or earthwork quantity sheets may be ordered from the Control Desk of Roadway Design Section at (602) 712-8667. Orders must be placed at least five days prior to bid opening to insure availability. Documents may be picked up and paid for at Contracts & Specifications Section.

A hardcopy of the geotechnical investigation report is available for sale at Contracts and Specifications. The cost of each copy is \$15.00, payable at time of order by cash, check or money order

No contracting firm will be issued a proposal pamphlet until it has become prequalified. The Application for Contractor Prequalification shall be filed at least 15 calendar days prior to the bid opening date. The Application may be obtained from Contracts and Specifications Section.

No award will be made to any contractor who is not a duly licensed contractor in accordance with Arizona Revised Statutes 32-1101 through 32-1170.03.

All labor employed on this project shall be paid in accordance with the minimum wage rates shown in the General Wage Decision. These rates have been determined in accordance with the requirements of the law and issued by the Secretary of Labor for this project. The wage scale is on file in Contracts and Specifications Section and copies may be obtained at all reasonable times.

A proposal guaranty in the form of either a certified or a cashier's check made payable to the State Treasurer of Arizona for not less than ten percent of the amount of the bid or in the form of a surety (bid) bond for ten percent of the amount of the bid shall accompany the proposal.

Surety (bid) bonds will be accepted only on the form provided by the Department and only from corporate sureties authorized to do business in Arizona.

Proposal pamphlets shall be submitted only in the envelope provided by the Department to:

Arizona Department of Transportation Intermodal Transportation Division Contracts and Specifications Section 1651 West Jackson Street, Room 121F Phoenix, Arizona 85007-3217

Sealed bids will be received until the hour indicated and then publicly opened and read. No bids will be received after the time specified.

Engineering Specialist: Robert Petrillo (602) 712 - 8168 Construction Supervisor: Bobby Lall (623) 203 - 7643

> BARRY CROCKETT, Engineer-Manager Contracts & Specifications Section

177 PN 163 H692101C October 5, 2010

ARIZONA DEPARTMENT OF TRANSPORTATION INTERMODAL TRANSPORTATION DIVISION CONTRACTS AND SPECIFICATIONS SECTION

BID RESULTS

Completion Date:

50 Working Days

The proposed sidewalk construction project is located in Maricopa County within the Town of Fountain Hills along Fountain Hills Boulevard from Fayette Drive to the Fountain Hills Middle School. The project includes construction of sidewalk, sidewalk ramps, driveways, PVC conduit for future use by the Town of Fountain Hills, and other related work.

Bid Opening Date: 10/22/2010, Prequalification Required, Engineer Specialist: Petrillo Robert

	Project No.	Highway Termini	Location
M 0000	0000 MA FTH SS66001C CM-FTH0(202)A TOWN OF FOUNT	TOWN OF FOUNTAIN HILLS	FOUNTAIN HILLS BOULEVARD PHX Maintenance District LOCAL
Rank	Bid Amount	Contractor Name	Address of Contractor
_	\$190,000.00	VISUS ENGINEERING CONSTRUCTION, INC.	1831 NORTH ROCHESTER MESA, AZ 85205
7	\$207,610.00	MICHAEL J. VALENTE CONTRACTING, INC.	3635 S. 43RD AVE. PHOENIX, AZ 85009
ო	\$217,521.50	STANDARD CONSTRUCTION COMPANY, INC.	810 E WESTERN AVE AVONDALE, AZ 85323
4	\$218,088.00	INTERMOUNTAIN WEST CIVIL CONSTRUCTORS, INC.	P.O. BOX 2790 PAYSON, AZ 85547
2	\$230,343.10	VALLEY RAIN CONSTRUCTION CORPORATION	1614 E CURRY ROAD TEMPE, AZ 85281
ဖ Page	\$230,800.00	ELS CONSTRUCTION, INC.	3329 E SOUTHERN AVE PHOENIX, AZ 85040
e 192 of 2	\$233,308.00	DEPARTMENT	
► 201	\$245,470.50	R.K. SANDERS, INC.	P.O. BOX 6686 PHOENIX, AZ 85005

Printed: 11/09/2010

	34				
Address of Contractor	4114 EAST WASHINGTON STREET PHOENIX, AZ 85034	3719 W WINDROSE DRIVE PHOENIX, AZ 85029	P.O. BOX 56364 PHOENIX, AZ 85079	1441 E. ALAMEDA PHOENIX, AZ 85024	P.O. BOX 3316 PAYSON, AZ 85547
Contractor Name	CITYWIDE CONTRACTING L.L.C	SANDSTORM - GAM, LTD	ACCURATE,SMART,& AFFORDABLE DBA ASPHALT P.O. BOX 56364 PHOENIX, AZ 85079 SERVICES OF AZ, INC	KNOCHEL BROTHERS, INC.	EMPIRE EXCAVATION INC.
Bid Amount	\$257,270.00	\$283,372.78	\$333,726.00	\$370,872.00	\$376,852.35
Rank	ω	თ	10	7	12

Apparent Low Bidder is 18.6% Under Department Estimate (Difference = (\$43,308.00))

ADVERTISEMENT FOR BIDS

BID OPENING: (FRIDAY, OCTOBER 22, 2010), AT 11:00 A.M. (M.S.T.)

TRACS NO 0000 MA FTH SS66001C

PROJ NO CM-FTH-0(202)A

TERMINI TOWN OF FOUNTAIN HILLS

LOCATION FOUNTAIN HILLS BLVD – FAYETTE DR - MIDDLE SCHOOL

ROUTE NO. MILEPOST DISTRICT ITEM NO. FOUNTAIN N/A PHOENIX LOCAL

HILLS BLVD

The amount programmed for this contract is \$ 506,000. The location and description of the proposed work and the representative items and approximate quantities are as follows:

The proposed sidewalk construction project is located in Maricopa County within the Town of Fountain Hills along Fountain Hills Boulevard from Fayette Drive to the Fountain Hills Middle School. The project includes construction of sidewalk, sidewalk ramps, driveways, PVC conduit for future use by the Town of Fountain Hills, and other related work.

REPRESENTATIVE ITEMS	UNIT	QUANTITY
Remove Concrete Curb	L. FT.	310
Remove Concrete Sidewalks, Driveways, & Slabs	SQ.FT.	790
Remove Asphaltic Concrete Pavement	SQ. YD.	240
Roadway Excavation	CU.YD.	650
Borrow	CU.YD.	132
Asphaltic Concrete (Miscellaneous Structural)	TON	34
Concrete Sidewalk (MAG Det. 230)	SQ.FT.	16,500
Concrete Sidewalk Ramps (MAG Types A, C)	EACH	9
Concrete Driveway	SQ.FT.	2,020
Decomposed Granite (3/4" Screened) – 2" Thick	SQ.YD.	625
PVC Conduit (2" – 3")	L. FT.	870
Pull Boxes (No. 7, No. 9)	EACH	6
Construction Surveying and Layout	L.SUM	1

The time allowed for the completion of the work included in this project will be 50 working days.

The Arizona Department of Transportation hereby notifies all bidders that pursuant to this advertisement for bids, Disadvantaged Business Enterprises will be afforded full opportunity to submit bids in response to this solicitation and will not be discriminated against on the grounds of race, color, sex, or national origin in consideration for an award.

Project plans, special provisions, and proposal pamphlets may be purchased from Contracts and Specifications Section, 1651 W. Jackson, Room 121F, Phoenix, AZ 85007-3217, (602) 712-7221. Plans and bidding documents should be available for sale to bidders within one week following the advertisement for bids. The cost is \$25.00 payable at time of order by cash, check or money order. Please indicate whether a bid proposal package or a subcontractor/supplier set is desired. An additional fee of \$5.00 will be charged for each set of Special Provisions

0000 MA FTH SS66001C CM-FTH-0(202)A 09/09/2010

Page 1 of 2 Page 194 of 201

requested which is not accompanied by the purchase of a related set of project plans. Checks should be made payable to the Arizona Department of Transportation. No refund will be made for plans and specifications returned. We cannot guarantee mail delivery.

This project is eligible for electronic bidding.

No contracting firm will be issued a proposal pamphlet until it has become prequalified. The Application for Contractor Prequalification shall be filed at least 15 calendar days prior to the bid opening date. The Application may be obtained from Contracts and Specifications Section.

No award will be made to any contractor who is not a duly licensed contractor in accordance with Arizona Revised Statutes 32-1101 through 32-1170.03.

All labor employed on this project shall be paid in accordance with the minimum wage rates shown in the General Wage Decision. These rates have been determined in accordance with the requirements of the law and issued by the Secretary of Labor for this project. The wage scale is on file in Contracts and Specifications Section and copies may be obtained at all reasonable times.

A proposal guaranty in the form of either a certified or a cashier's check made payable to the State Treasurer of Arizona for not less than ten percent of the amount of the bid or in the form of a surety (bid) bond for ten percent of the amount of the bid shall accompany the proposal.

Surety (bid) bonds will be accepted only on the form provided by the Department and only from corporate sureties authorized to do business in Arizona.

Proposal pamphlets shall be submitted only in the envelope provided by the Department to:

Arizona Department of Transportation Intermodal Transportation Division Contracts and Specifications Section 1651 West Jackson Street, Room 121F Phoenix, Arizona 85007-3217

Sealed bids will be received until the hour indicated and then publicly opened and read. No bids will be received after the time specified.

Engineering Specialist: Robert Petrillo (602) 712-8168 Construction Supervisor: Brandon DiCarlo (602) 712-8965

BARRY CROCKETT
Engineer-Manager
Contracts & Specifications Section

ARIZONA DEPARTMENT OF TRANSPORTATION INTERMODAL TRANSPORTATION DIVISION CONTRACTS AND SPECIFICATIONS SECTION

BID RESULTS

Completion Date:

80 Working Days

The proposed project is located in Maricopa County along the Skunk Creek between 67th Avenue and 75th Avenue within the City of Glendale. The north boundary of the project is 0.17 miles. The work includes construction of concrete multi-use path, bank protection with riprap slope mattress, signing, striping and other related works.

Engineer Specialist: Mahfuz Anwar Prequalification Required, Bid Opening Date: 10/08/2010,

	Project No.	Highway Termini	Location Lem Item	Ë
0000	0000 MA GLN SS69001C GLN-0-(206)A	CITY OF GLENDALE	SKUNK CREEK AT BELL ROAD Phoenix District LOCAL	SAL
Rank	k Bid Amount	Contractor Name	Address of Contractor	
	\$183,063.00	DEPARTMENT		
—	\$218,293.24	INTERMOUNTAIN WEST CIVIL CONSTRUCTORS, INC.	P.O. BOX 2790 PAYSON, AZ 85547	
8	\$230,747.37	CACTUS TRANSPORT, INC.	8211 WEST SHERMAN STREET TOLLESON, AZ 85353	
က	\$232,515.50	VALLEY RAIN CONSTRUCTION CORPORATION	1614 E CURRY ROAD TEMPE, AZ 85281	
4	\$238,104.52	ELS CONSTRUCTION, INC.	3329 E SOUTHERN AVE PHOENIX, AZ 85040	
ശ Page 1	\$254,233.85	J. BANICKI CONSTRUCTION, INC.	6423 S. ASH AVENUE TEMPE, AZ 85283	
ဖ 96 of 201	\$254,476.00	CITYWIDE CONTRACTING L.L.C	4114 EAST WASHINGTON STREET PHOENIX, AZ 85034	

Printed: 11/09/2010

Pank	Bid Amount	Contractor Name	Address of Contractor
ומווע		Collinaciól Maine	Addless of Collifacion
7	\$262,831.50	D & O CONTRACTORS, INC.	7591 N. 74TH AVENUE GLENDALE, AZ 85303
80	\$265,100.00	NICKLE CONTRACTING L.L.C.	6267 S. 157TH WAY GILBERT, AZ 85298
6	\$277,711.25	BECO CONSTRUCTION CO., INC.	P.O. BOX 1768 IDAHO FALLS, ID 83403
10	\$284,964.00	CARSON CONSTRUCTION CO., INC.	472 E WICKENBURG WAY #106 WICKENBURG, AZ 85390
7	\$290,849.10	SANDSTORM - GAM, LTD	3719 W WINDROSE DRIVE PHOENIX, AZ 85029
12	\$293,534.40	R.K. SANDERS, INC.	P.O. BOX 6686 PHOENIX, AZ 85005
13	\$312,085.95	DCS CONTRACTING, INC.	11525 E. GERMANN ROAD CHANDLER, AZ 85286
4	\$374,347.70	NESBITT CONTRACTING CO., INC.	100 SOUTH PRICE ROAD TEMPE, AZ 85281

Apparent Low Bidder is 19.2% Over Department Estimate (Difference = \$35,230.24)

ADVERTISEMENT FOR BIDS

BID OPENING: FRIDAY, OCTOBER 08, 2010 AT 11:00 A.M. (M.S.T.)

TRACS NO 0000 MA GLN SS69001C

PROJ NO CM-GLN-0(206)A TERMINI CITY OF GLENDALE

LOCATION SKUNK CREEK AT BELL ROAD.

ROUTE NO. MILEPOST DISTRICT ITEM NO. N/A PHOENIX LOCAL

The amount programmed for this contract is \$400,000. The location and description of the proposed work and the representative items and approximate quantities are as follows:

The proposed project is located in Maricopa County along the Skunk Creek between 67th Avenue and 75th Avenue within the City of Glendale. The north boundary of the project is Bell Road and the approximate length of the project is 0.17 miles. The work includes construction of concrete multi-use path, bank protection with riprap slope mattress, signing, striping and other related works.

REPRESENTATIVE ITEMS	UNIT	QUANTITY
CHANNEL EXCAVATION	CU.YD.	1,785
BORROW (IN PLACE)	CU.YD.	691
AGGREGATE BASE, CLASS 2	CU.YD.	27
PIPE, CORRUGATED METAL, 8"	L.FT.	74
METAL HANDRAIL (MAG DTL 145)	L.FT.	584
PAVEMENT MARKING(THERMOPLASTIC)(YELLOW)	L.FT.	919
EROSION CONTROL(WATTLES)(9")	L.FT.	898
CONCRETE SIDEWALK (MAG DTL 230)(6")	SQ.FT.	10,722
RIPRAP (SLOPE MATTRESS)	CU.YD.	508
SEEDING	ACRE	1
CONSTRUCTION SURVEYING AND LAYOUT	L.SUM	1

The time allowed for the completion of the work included in this project will be 80 working days.

The Arizona Department of Transportation hereby notifies all bidders that pursuant to this advertisement for bids, Disadvantaged Business Enterprises will be afforded full opportunity to submit bids in response to this solicitation and will not be discriminated against on the grounds of race, color, sex, or national origin in consideration for an award.

Project plans, special provisions, and proposal pamphlets may be purchased from Contracts and Specifications Section, 1651 W. Jackson, Room 121F, Phoenix, AZ 85007-3217, (602) 712-7221. Plans and bidding documents should be available for sale to bidders within one week following the advertisement for bids. The cost is \$13.00 payable at time of order by cash, check or money order. Please indicate whether a bid proposal package or a subcontractor/supplier set is desired. An additional fee of \$5.00 will be charged for each set of Special Provisions requested which is not accompanied by the purchase of a related set of project plans. Checks should be made payable to the Arizona Department of Transportation. No refund will be made for plans and specifications returned. We cannot guarantee mail delivery.

This project is eligible for electronic bidding.

No contracting firm will be issued a proposal pamphlet until it has become prequalified. The Application for Contractor Prequalification shall be filed at least 15 calendar days prior to the bid opening date. The Application may be obtained from Contracts and Specifications Section.

No award will be made to any contractor who is not a duly licensed contractor in accordance with Arizona Revised Statutes 32-1101 through 32-1170.03.

All labor employed on this project shall be paid in accordance with the minimum wage rates shown in the General Wage Decision. These rates have been determined in accordance with the requirements of the law and issued by the Secretary of Labor for this project. The wage scale is on file in Contracts and Specifications Section and copies may be obtained at all reasonable times.

A proposal guaranty in the form of either a certified or a cashier's check made payable to the State Treasurer of Arizona for not less than ten percent of the amount of the bid or in the form of a surety (bid) bond for ten percent of the amount of the bid shall accompany the proposal.

Surety (bid) bonds will be accepted only on the form provided by the Department and only from corporate sureties authorized to do business in Arizona.

Proposal pamphlets shall be submitted only in the envelope provided by the Department to:

Arizona Department of Transportation Intermodal Transportation Division Contracts and Specifications Section 1651 West Jackson Street, Room 121F Phoenix, Arizona 85007-3217

Sealed bids will be received until the hour indicated and then publicly opened and read. No bids will be received after the time specified.

Engineering Specialist: Mahfuz Anwar (602) 712-7663 Construction Supervisor: Julie Kliewer (602) 712-8965

> BARRY CROCKETT, Engineer-Manager Contracts & Specifications Section

0000 MA GLN SS69001C CM-GLN-0(206)A September 10, 2010

21. Program Development Policy

- 1. Prior to developing a draft tentative Five-Year Transportation Facilities Construction Program, the Board will notify the Transportation Management Areas (TMA) of the estimated amount of funding allocated to those areas for use in developing their Transportation Improvement Plan (TIP). The Board will direct ADOT to work with the TMAs to cooperatively develop a joint listing of the projects proposed for the draft tentative Program within the TMA area. The projects shall be prioritized in accordance with criteria cooperatively developed by ADOT and the TMAs to support the Board's overall policy objectives.
- 2. The Board will direct ADOT to cooperate with Metropolitan Planning Organizations (MPOs), and consult with Council of Governments (COGs), Tribal governments and Transit Operators in development of the draft tentative Program and on proposed projects in their respective areas.
- 3. It is the policy of the Board to endorse the Casa Grande Resolves, which identified seven guiding principles for planning and established the Resource Allocation Advisory Committee (RAAC) to provide advice to the Director of ADOT on the Five Year Construction Program. Furthermore, the Board reiterates the intent of the Resolves to have the long range plan serve as the basis for the five Year Program and to employ the RAAC, or a similar process, to maintain the intent of the guiding principles after the completion of the long range plan.

The seven guiding principles are:

- 1. There will be one multi-modal transportation planning process.
- 2. It will be a process that encourages early and frequent public participation and stakeholder involvement.
- 3. The policy and transportation objectives of the state, regional and local plans will form the foundation for the statewide Long-Range Transportation Plan (20 years).
- 4. The statewide Five-Year Transportation Plan and Programs will be based on clearly defined and agreed to information and assumptions.
- 5. Each project programmed (within the Five-Year Plan) *shall be linked to the statewide Long-Range Transportation Plan* with each project selected to achieve one or more of the Plan objectives.
- 6. Implementation of the Plan and Program shall be monitored using *a common database*.
- 7. There will be a shared responsibility by state, local and tribal governments and regional organizations to ensure that Plan and Program implementation meets the transportation needs of the people of Arizona.

4. While the Board endorses the Casa Grande Resolves, and the recommendations of the RAAC providing advice to the Director of ADOT and the Board, the Board also recognizes the need to have a policy to address emergency funding for projects in the event of a major emergency or catastrophic event. In such case, it will be the policy of the Board to fund such projects, to the extent such funding is available, from the following sources in the following order;

1. From any subprogram funds specifically designated by the Board for Emergency Projects Contingencies

2 From General Program Cost Adjustment Contingency funds

3. From other discretionary project funds or sub-program funds that may be available within the region (Maricopa, Pima or Greater Arizona) in which the emergency project(s) exist.

4. From discretionary projects funds or sub-program funds from regions external to the region in which the emergency project(s) exists, in accordance with all applicable laws including the provisions of ARS 28-304{C}(1).

The Board further directs that the Department, in such emergencies, pursue all opportunities for reimbursement of such emergency expenditures through Federal Aid Emergency funds. The Board further directs that such Federal Aid Emergency funds, if and when received, be used to reimburse those project or sub-program funds within the region from which the funding came.