

Janice K. Brewer, Governor John S. Halikowski, Director

Victor Flores, Chair Stephen W. Christy, Vice Chair Kelly Anderson, Member Hank Rogers, Member Joseph E. La Rue, Member Deanna Beaver, Member William Cuthbertson, Member

Welcome to a meeting of the Arizona State Transportation Board. The Transportation Board consists of seven private citizen members appointed by the Governor, representing specific transportation districts. Board members are appointed for terms of six years each, with terms expiring on the third Monday in January of the appropriate year.

BOARD AUTHORITY

Although the administration of the Department of Transportation is the responsibility of the director, the Transportation Board has been granted certain policy powers in addition to serving in an advisory capacity to the director. In the area of highways the Transportation Board is responsible for establishing a system of state routes. It determines which routes are accepted into the state system and which state routes are to be improved. The Board has final authority on establishing the opening, relocating, altering, vacating or abandoning any portion of a state route of a state highway. The Transportation Board awards construction contracts and monitors the status of construction projects. With respect to aeronautics the Transportation Board distributes monies appropriated to the Aeronautics Division from the State Aviation Fund for planning, design, development, land acquisition, construction and improvement of publicly-owned airport facilities. The Board also approves airport construction.

The Transportation Board has the exclusive authority to issue revenue bonds for financing needed transportation improvements throughout the state. As part of the planning process the Board determines priority planning with respect to transportation facilities and annually adopts the five-year construction program.

CITIZEN INPUT

Citizens may appear before the Transportation Board to be heard on any transportation-related issue. Persons wishing to protest any action taken or contemplated by the Board may appear before this open forum. The Board welcomes citizen involvement, although because of Arizona's open meeting laws, no actions may be taken on items which do not appear on the formal agenda. This does not, however, preclude discussion of other issues.

MEETINGS

The Transportation Board typically meets on the second Friday of each month. Meetings are held in locations throughout the state. In addition to the regular business meetings held each month, the Board also conducts three public hearings each year to receive input regarding the proposed five-year construction program. Meeting dates are established for the following year at the December organization meeting of the Board.

BOARD MEETING PROCEDURE

Board members receive the agenda and all backup information one week before the meeting is held. They have studied each item on the agenda and have consulted with Department of Transportation staff when necessary. If no additional facts are presented at the meeting, they often act on matters, particularly routine ones, without further discussion.

In order to streamline the meetings the Board has adopted the "consent agenda" format, allowing agenda items to be voted on en masse unless discussion is requested by one of the board members or Department of Transportation staff members.

BOARD CONTACT

Transportation Board members encourage citizens to contact them regarding transportation-related issues. Board members may be contacted through the Arizona Department of Transportation, 206 South 17th Avenue, Phoenix, Arizona 85007; Telephone (602) 712-7550.



NOTICE OF PUBLIC MEETING OF THE STATE TRANSPORTATION BOARD

Pursuant to A.R.S. Sec. 38-431.02, notice is hereby given to the members of the State Transportation Board and to the general public that the State Transportation Board will hold a meeting open to the public on Friday, June 14, 2013, at 9:00 A.M., Pinetop/Lakeside Council Chambers, 1360 N. Niels Hansen Lane, Lakeside, Arizona 85929.

The Board may vote to go into Executive Session to discuss certain matters, which will not be open to the public. Members of the Transportation Board will attend either in person or by telephone conference call.

EXECUTIVE SESSION OF THE STATE TRANSPORTATION BOARD

Pursuant to A.R.S. 38-431.02, notice is hereby given to the members of the Arizona State Transportation Board and to the general public that the Board may meet in Executive Session for discussion or consultation of legal advice with legal counsel at its meeting on Friday, June 14, 2013, relating to any items on the agenda. Pursuant to A.R.S. 38-431.03(A), the Board may, at its discretion, recess and reconvene the Executive Session as needed, relating to any items on the agenda.

CIVIL RIGHTS

Pursuant to Title VI of the Civil Rights Act of 1964, and the Americans with Disabilities Act (ADA), the Arizona State Transportation Board does not discriminate on the basis of race, color, national origin, age, gender or disability. Citizens that require a reasonable accommodation based on language or disability should contact ADOT Civil Rights at (602) 712-7761 or civilrightsof-fice@azdot.gov. Requests should be made as early as possible to ensure the state has an opportunity to address the accommodation.

Personas que requieren asistencia o una adaptación razonable por habilidad limitada en inglés o discapacidad deben ponerse en contacto con la Oficina de Derechos Civiles de ADOT al (602) 712-7761 or civilrightsoffice@azdot.gov. Las solicitudes deben hacerse tan pronto como sea posible para asegurar que el estado tiene la oportunidad de abordar el alojamiento.

AGENDA

A copy of the agenda for this meeting will be available at the office of the Transportation Board at 206 South 17th Avenue, Room 135, Phoenix, Arizona at least 24 hours in advance of the meeting.

ORDER DEFERRAL AND ACCELERATIONS OF AGENDA ITEMS, VOTE WITHOUT DISCUSSION.

In the interest of efficiency and economy of time, the Arizona Transportation Board, having already had the opportunity to become conversant with items on its agenda, will likely defer action in relation to certain items until after agenda items requiring discussion have been considered and voted upon by its members. After all such discussional items have been acted upon, the items remaining on the Board's agenda will be expedited and action may be taken on deferred agenda items without discussion. It will be a decision of the Board itself as to which items will require discussion and which may be deferred for expedited action without discussion.

The Chairman will poll the members of the Board at the commencement of the meeting with regard to which items require discussion. Any agenda item identified by any Board member as one requiring discussion will be accelerated ahead of those items not identified as requiring discussion. All such accelerated agenda items will be individually considered and acted upon ahead of all other agenda items. With respect to all agenda items not accelerated. i.e., those items upon which action has been deferred until later in the meeting, the Chairman will entertain a single motion and a single second to that motion and will call for a single vote of the members without any discussion of any agenda items so grouped together and so singly acted upon. Accordingly, in the event any person desires to have the Board discuss any particular agenda item, such person should contact one of the Board members before the meeting or Lila Trimmer, located at 206 South 17th Avenue, Room 135, Phoenix, Arizona 85007, or by phone (602) 712-7550. Please be prepared to identify the specific agenda item or items of interest.

Dated this 7th day of June, 2013 STATE TRANSPORTATION BOARD

By: Lila Trimmer

Arizona Highways, Airports, and Railroads





AGENDA STATE TRANSPORTATION BOARD MEETING

9:00 a.m., Friday, June 14, 2013
Pinetop/Lakeside Council Chambers
1360 N. Niels Hansen Lane
Lakeside, Arizona 85929

Pursuant to A.R.S. Sec. 38-431.02, notice is hereby given to the members of the State Transportation Board and to the general public that the State Transportation Board will hold a meeting open to the public on 9:00 a.m., Friday, June 14, 2013, Pinetop/Lakeside Council Chambers, 1360 N. Niels Hansen Lane, Lakeside, Arizona 85929. The Board may vote to go into Executive Session, which will not be open to the public. Members of the Transportation Board will attend either in person or by telephone conference call.

EXECUTIVE SESSION OF THE STATE TRANSPORTATION BOARD

Pursuant to A.R.S. 38-431.03 (A)(3), notice is hereby given to the members of the Arizona State Transportation Board and to the general public that the Board may meet in Executive Session for discussion or consultation for legal advice with legal counsel at its meeting on Friday, June 14, 2013. The Board may, at its discretion, recess and reconvene the Executive Session as needed, relating to any items on the agenda.

Pledge

The Pledge of Allegiance

Roll Call

Roll call by Lila Trimmer

Opening Remarks

Opening remarks by Victor Flores

Call to the Audience (Information and discussion)

An opportunity for citizens to discuss items of interest with the Board.

Please fill out a Request for Public Input Form and turn it in to the Secretary if you wish to address the Board. <u>Time limits may be imposed</u>.

ITEM 1: District Engineer's Report

Staff will provide an update and overview of issues of regional significance including updates on current and upcoming construction projects, district operations, maintenance activities, and any regional transportation studies.

(For information and discussion only — Jesse Gutierrez, Globe District Engineer)

ITEM 2: Director's Report

The Director will provide a report on current issues and events affecting ADOT. (For information and discussion only — Floyd Roehrich, Jr., Deputy Director for Policy)

A) Last Minute Items to Report

(For information only. The Transportation Board is not allowed to propose, discuss, deliberate or take action on any matter under "Last Minute Items to Report," unless the specific matter is properly noticed for action.)

Page 8

*ITEM 3: Consent Agenda

Consideration by the board of items included in the Consent Agenda.

Any member of the board may ask that any item on the Consent Agenda be pulled for individual discussion and disposition.

(For information and possible action)

Items on the Consent Agenda generally consist of the following:

- Minutes of previous Board meetings
- Right-of-Way Resolutions
- Construction Contracts that have no bidder protest or State Engineer inquiry and meet the following criteria:
- Low bidder is no more than 15% under state estimate
- Low bidder is no more than 10% over state estimate

ITEM 4: Financial Report

Staff will provide an update on financing issues and summaries on the items listed below: (For information and discussion only — Kristine Ward, Chief Financial Officer)

- Revenue Collections for Highway User Revenues
- Maricopa Transportation Excise Tax Revenues
- Aviation Revenues
- Interest Earnings
- HELP Fund status
- Federal-Aid Highway Program
- HURF and RARF Bonding
- GAN issuances
- Board Funding Obligations

*ITEM 5: Final approval of the FY 2014 - 2018 Statewide Transportation Facilities Construction Program.

Staff will present and discuss funding for and proposed changes to the FY2014-2018 Five Year Transportation Program for Board review, discussion, and approval of the program.

http://azdot.gov/FiveYearProgram (The website for the Five Year Program has been updated with the final draft program incorporating staff recommended changes and modifications.)

Scenario A – Focus on Preservation. This scenario focuses the most investment on keeping the existing highway system in good repair with the least investment in programmed major projects in greater Arizona. There would be 81 preservation projects from 2014 to 2016, 39 bridge projects, one major project, and 690 miles of pavement projects. An average of \$184 million per year in preservation from 2014 through 2018 would be allocated. Arizona's interstate system is projected to fall below federal performance measures for pavement quality in 2031 with this scenario.

Scenario B – Focus on Programmed Major Projects. This scenario focuses the most investment on major projects that are programmed in greater Arizona with the lowest investment in keeping existing highways in good repair. There would be nine major projects from 2014 to 2017. From 2014 to 2016, there would be 25 bridge projects and 458 miles of pavement projects. An average of \$142 million per year in preservation from 2014 to 2018 would be allocated. Arizona's interstate system is projected to fall below federal performance measures for pavement quality in 2017 with this scenario.

Page 5 of 266

Department Recommendation

Scenario C – Combination of Preservation and Major Projects. This scenario focuses on some investment in major projects that are programmed in greater Arizona with less investment in keeping existing highways in good repair. There would be four major projects from 2014 to 2017, 39 bridge projects from 2014 to 2018, and 524 miles in pavement projects. An average of \$149 million per year in preservation from 2014 to 2018 would be allocated. Arizona's interstate system is projected to fall below federal performance measures for pavement quality in 2021 with this scenario.

- A. FY 2014 2018 Statewide Transportation Facilities Construction Program Financial Plan (For information and discussion only Kristine Ward, Chief Financial Officer)
- FY 2014 2018 Statewide Subprograms
 (Discussion and possible action Scott Omer, Assistant Director, Multimodal Planning Division)
- C: FY 2014 2018 Statewide Highway Construction Program (Excluding MAG and PAG) (Discussion and possible action—Scott Omer, Assistant Director, Multimodal Planning Division)
- D: FY 2014 2018 PAG Regional Highway Construction Program Recommendations (Discussion and possible action—Scott Omer, Assistant Director, Multimodal Planning Division)
- E: FY 2014 2018 MAG Regional Highway Construction Program Recommendations (Discussion and possible action—Scott Omer, Assistant Director, Multimodal Planning Division)
- F: FY 2014 2018 Airport Development Program Recommendations
 (Discussion and possible action—Scott Omer, Assistant Director, Multimodal Planning Division)

ITEM 6: Multimodal Planning Division Report

Staff will present an update on the Proposed I-11 Corridor Profile Study. (For information and discussion only — Scott Omer, Assistant Director, Multimodal Planning Division)

*ITEM 7: Priority Planning Advisory Committee (PPAC)

Staff will present recommended PPAC actions to the Board including consideration of changes to the FY2013 - 2017 Statewide Transportation facilities Construction Program. (For discussion and possible action — Scott Omer, Assistant Director, Multimodal Planning Division)

ITEM 8: State Engineer's Report

Staff will present a report showing the status of highway projects under construction, including total number and dollar value, and an update of US 89 reconstruction activities. (For information and discussion only — Jennifer Toth, Deputy Director of Transportation/State Engineer)

Page 119

Page 223

BOARD AGENDA

*ITEM 9: Construction Contracts

Page 233

Staff will present any construction awards pulled from the Consent Agenda for individual discussion and disposition.

(For discussion and possible action — Jennifer Toth, Deputy Director of Transportation/State Engineer)

ITEM 10: Comments and Suggestions

Board Members will have the opportunity to suggest items they would like to have placed on future Board Meeting agendas.

*Adjournment

*ITEMS that may require Board Action

Items on the Consent Agenda generally consist of the following:

- Minutes of previous Board meetings
- Right-of-Way Resolutions
- Construction Contracts that have no bidder protest or State Engineer inquiry and meet the following criteria:
 - Low bidder is no more than 15% under state estimate
 - Low bidder is no more than 10% over state estimate

RIGHT OF WAY RESOLUTIONS (action as noted)

ITEM 3a: RES. NO.: 2013–06–A–019

PROJECTS: S-553-701; and 191 GE 174 H7451 01R
HIGHWAYS: MORENCI – FOUR BAR STATE HIGHWAY; and

SAFFORD - SPRINGERVILLE HIGHWAY

SECTIONS: Morenci – Granville; and Sun Ridge Realignment

(Sun Ridge B Alignment)

ROUTE NO.: U. S. Route 191

ENG. DIST.: Safford COUNTY: Greenlee DISPOSAL: D-S-027

RECOMMENDATION: Vacate and extinguish easement right of way no longer needed for

state highway purposes, due to the realignment of U.S. Route 191, in

accordance with JPA No. 11–105, dated January 10, 2013.

ITEM 3b: RES. NO.: 2013–06–A–020

PROJECT: 077-A(204)T / 077 PM 082 H6694
HIGHWAY: TUCSON – ORACLE JCT. – GLOBE
SECTION: Tangerine Road – Pinal County Line

ROUTE NO.: State Route 77

ENG. DIST.: Tucson

COUNTIES: Pima and Pinal

RECOMMENDATION: Establish right of way as a state route and state highway for drainage

facility and maintenance purposes and additional roadway improve-

ments for the convenience and safety of the traveling public.

ITEM 3c: RES. NO.: 2013–06–A–021

PROJECT: 093-B(204)A / 093 MO 139 H8354

HIGHWAY: WICKENBURG – KINGMAN

ROUTE NO.: U. S. Route 93

SECTION: U.S. 93 SB, Burro Creek Bridge

ENG. DIST.: Kingman COUNTY: Mohave PARCEL NO.: 8-1522-A

RECOMMENDATION: Establish a temporary construction easement for bridge rehabilita-

tion, staging and access.

ITEM 3d: RES. NO.: 2013–06–A–022

PROJECTS: F.A.S. 251(1); and S–251–701 / 287 PN 114 H0888 01R

HIGHWAY: CASA GRANDE – LA PALMA

SECTIONS: Florence Blvd.; and Casa Grande – East

ROUTE NO.: State Route 287

ENG. DIST.: Tucson COUNTY: Pinal

RECOMMENDATION: Abandon S. R. 287 west of I–10 to the City of Casa Grande, in accord-

ance with IGA No. 10-068, dated March 09, 2011.

ITEM 3e: RES. NO.: 2013–06–A–023

PROJECT: M-951-6-801 / 040B CN 147 H0888 01R HIGHWAY: SANTA FE AVENUE – FLAGSTAFF URBAN AREA

SECTION: Flagstaff Streets (Ponderosa Parkway)

ROUTE NO.: State Route 40B

ENG. DIST.: Flagstaff COUNTY: Coconino

RECOMMENDATION: Establish as a state route and state highway, right of way along Pon-

derosa Parkway at the intersection with S. R. 40B, incorporating the improvements constructed by the City of Flagstaff to enhance safety

for the traveling public.

ITEM 3f: RES. NO.: 2013–06–A–024

PROJECT: S 303-A-700 / 303L MA 025 H5946 01R HIGHWAY: BOB STUMP MEMORIAL PARKWAY

SECTION: Happy Valley Rd. – I-17 ROUTE NO.: State Route 303 Loop

ENG. DIST.: Phoenix COUNTY: Maricopa

RECOMMENDATION: Establish new right of way as a state route and state highway for im-

provements to accommodate increased traffic capacity for the con-

venience and safety of the traveling public.

ITEM 3g: RES. NO.: 2013–06–A–025

PROJECT: 010 PM 252 H6241 01R
HIGHWAY: CASA GRANDE –TUCSON
SECTION: Ruthrauff Rd. – Prince Rd.
ROUTE NO.: Interstate Route 10

ENG. DIST.: Tucson COUNTY: Pima

RECOMMENDATION: Establish new right of way as a state route and state highway for trac-

tor-trailer equipment movement for the convenience and safety of

the traveling public.

ITEM 3h: RES. NO.: 2013–06–A–026

PROJECT: 101–A(203) / 101L MA 000 H7267 01R

HIGHWAY: AGUA FRIA FREEWAY

SECTION: S. R. 101L at 99th Avenue, I – 10 to M. C. 85

ROUTE NO.: State Route 101 Loop

ENG. DIST.: Phoenix COUNTY: Maricopa

RECOMMENDATION: Abandon right of way no longer needed for state highway purposes

along 99th Avenue to the Cities of Avondale and Tolleson, in accord-

ance with IGA No. 09-147, dated February 09, 2010.

ITEM 3i: RES. NO.: 2013–06–A–027

PROJECT: 303L MA 020 H6896

HIGHWAY: BOB STUMP MEMORIAL PARKWAY SECTION: MP 020 – Happy Valley Parkway

ROUTE NO.: State Route 303 Loop

ENG. DIST.: Phoenix COUNTY: Maricopa

RECOMMENDATION: Establish new right of way as a state route and state highway for im-

provements to accommodate increased traffic capacity for the con-

venience and safety of the traveling public.

ITEM 3j: RES. NO.: 2013–06–A–028

PROJECT: 202L MA 013 H8169

HIGHWAY: RED MOUNTAIN FREEWAY

SECTION: McKellips Road T. I.
ROUTE NO.: State Route 202 Loop

ENG. DIST.: Phoenix COUNTY: Maricopa

RECOMMENDATION: Establish new right of way as a state route and state highway for im-

provements to accommodate increased traffic capacity for the con-

venience and safety of the traveling public.

CONSTRUCTION CONTRACTS (Action As Noted)

Interstate Federal-Aid ("A" "B" "T" "D") projects do not need FHWA concurrence, but must comply with DBE regulations; other projects are subject to FHWA and/or local government concurrence and compliance with DBE regulations.

ITEM 3k: BIDS OPENED: May 17, 2013 Page 238

HIGHWAY: FLAGSTAFF-ASH FORK HIGHWAY (I-40) SECTION: East Ash Fork TI – West Williams TI

COUNTY: Coconino

ROUTE NO.: I-40

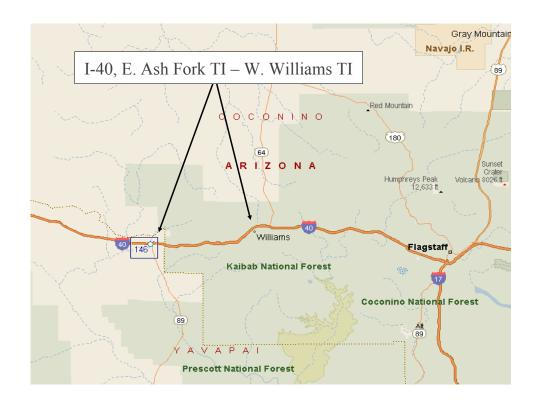
PROJECT: IM-040-C(210)T 040 CN 146 H840201C

FUNDING: 94% Federal 6% State LOW BIDDER: FNF Construction, Inc. LOW BID AMOUNT: \$ 10,486,584.90

STATE ESTIMATE: \$ 9,686,739.30 \$ OVER ESTIMATE: \$ 799,845.60

% OVER ESTMATE: 8.3%
PROJECT DBE GOAL: 1.78%
BIDDER COMMITMENT: 1.90%
NO. BIDDERS: 5

RECOMMENDATION: AWARD



Federal-Aid ("A" "B" "T" "D") projects do not need FHWA concurrence, but must comply with DBE regulations; other projects are subject to FHWA and/or local government concurrence and compliance with DBE regulations.

ITEM 3I: BIDS OPENED: May 17, 2013 Page 241

HIGHWAY: PRESCOTT-ASH FORK HIGHWAY (SR 89)

SECTION: Del Rio Ranch Bridge #20046 SECTION: Big Chino Wash Bridge #979

COUNTY: Yavapai ROUTE NO: SR 89

PROJECT: BR-STP-089-B(208)T 089 YV 332 H791901C PROJECT: BR-STP-089-B(204)T 089 YV 335 H797601C

FUNDING: 94% Federal 6% State

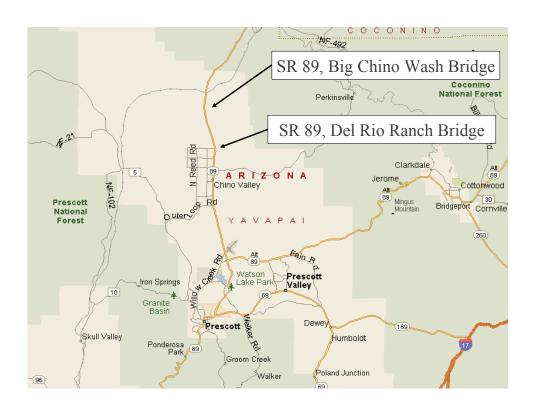
LOW BIDDER: Lawrence Construction Company DBA LCCO Construction Corp.

LOW BID AMOUNT: \$ 4,075,301.79 STATE ESTIMATE: \$ 4,554,501.31 \$ UNDER ESTIMATE: \$ 479,199.52

% UNDER ESTMATE: 10.5% PROJECT DBE GOAL: 6.87% BIDDER COMMITMENT: 10.53%

NO. BIDDERS: 9

RECOMMENDATION: AWARD



ITEM 3m: BIDS OPENED: May 17, 2013 Page 246

HIGHWAY: SAFFORD-SPRINGERVILLE HIGHWAY (US 191)

SECTION: Grey Peak to Juan Miller Road

COUNTY: Greenlee ROUTE NO.: US 191

PROJECT: STP-191-C(215)T 191 GE 184 H841201C

FUNDING: 94% Federal 6% State LOW BIDDER: Cactus Transport, Inc.

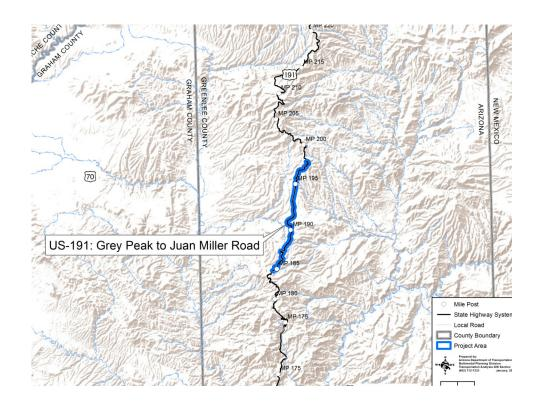
LOW BID AMOUNT: \$ 779,886.90

STATE ESTIMATE: \$ 891,115.50

\$ UNDER ESTIMATE: \$ 111,228.60

% UNDER ESTMATE: 12.5%
PROJECT DBE GOAL: 2.55%
BIDDER COMMITMENT: 2.69%
NO. BIDDERS: 3

RECOMMENDATION: AWARD



RES. NO. 2013-06-A-019

PROJECTS: S-553-701; and 191 GE 174 H7451 01R HIGHWAYS: MORENCI - FOUR BAR STATE HIGHWAY; and

SAFFORD - SPRINGERVILLE HIGHWAY

SECTIONS: Morenci - Granville; and Sun Ridge Realignment

(Sun Ridge B Alignment)

ROUTE NO.: U. S. Route 191

ENG. DIST.: Safford COUNTY: Greenlee DISPOSAL: D-S-027

REPORT AND RECOMMENDATION

TO THE HONORABLE ARIZONA TRANSPORTATION BOARD:

The Intermodal Transportation Division has made a thorough investigation concerning the disposal of a portion of a highway easement for right of way originally acquired for use within the above referenced project.

The existing alignment was previously established as the Coronado Trail, a county highway, and became a state highway by Resolution of the Arizona State Highway Commission, dated May 10, 1928, and entered on Page 186 of its Official Minutes. A relocated right of way was established as a state highway by the Resolution dated September 09, 1949, and set forth on Page 253 of its Official Minutes, designated State Route 666, under Non Federal Aid Secondary Project 101(1950); and was subsequently placed on the Federal Aid Primary System, designated U. S. Route 666, Resolution 65-33, dated April 02, 1965. Resolution 72-93, dated October 20, 1972, established the relocated Morenci Bypass as a state route; which was later established as a state highway by Resolution 73-72, dated September 07, 1973, thereafter amended by Arizona State Transportation Board Resolution 81-07-A-23, dated This segment was designated as U. S. July 17, 1981. Temporary by Resolution 74-10-A-29, dated November 07, 1974; and subsequently established as an Arizona Scenic Roadway, officially designated as the Coronado Trail Scenic Road by Resolution 89-01-C-05, dated January 16, 1989. Thereafter,

RES. NO. 2013-06-A-019

PROJECTS: S-553-701; and 191 GE 174 H7451 01R HIGHWAYS: MORENCI - FOUR BAR STATE HIGHWAY; and

SAFFORD - SPRINGERVILLE HIGHWAY

SECTIONS: Morenci - Granville; and Sun Ridge Realignment

(Sun Ridge B Alignment)

ROUTE NO.: U. S. Route 191

ENG. DIST.: Safford COUNTY: Greenlee DISPOSAL: D-S-027

Resolution 92-09-A-64, dated September 18, 1992, redesignated and renumbered the highway as U. S. Route 191. Resolution 2008-11-A-061, dated November 14, 2008; and Resolution 2013-04-A-012, dated April 12, 2013, established portions of a relocated alignment of said U. S. Route 191 as a state route and state highway, thereby creating the area of disposal depicted in Appendix "A" herein.

Said portion of highway easement right of way is no longer required in the State Transportation System, nor will it be used for public highway purposes. Accordingly, I recommend that said portion of highway easement right of way be removed from the State Transportation System by vacation and extinguishment, in accordance with Joint Project Agreement No. 11-105, dated January 10, 2013.

The portion of highway easement right of way to be vacated and extinguished was acquired by those certain grants recorded October 26, 1973, in Docket 55, Page 249; and in Docket 55, Page 260; by unrecorded Arizona State Land Department Right of Way Grant No. 16-23107, dated October 31, 1973; and by the Easement recorded April 26, 2013, in Document No. 2013-00406, records of Greenlee County, Arizona. Said right of way is also depicted in Appendix "A" herein, and is delineated on maps and plans on file in the office of the State Engineer, Intermodal Transportation Division, Phoenix, Arizona, entitled: "Right of Way Plan of the MORENCI - FOUR BAR STATE HIGHWAY, Morenci - Granville Section, Project S-553-701"; and on the maps and plans entitled: "Right of Way Plans of the SAFFORD - SPRINGERVILLE HIGHWAY, Sun Ridge Realignment, Project 191 GE 174 H7451 O1R"; and is also depicted

RES. NO. 2013-06-A-019

PROJECTS: S-553-701; and 191 GE 174 H7451 01R HIGHWAYS: MORENCI - FOUR BAR STATE HIGHWAY; and

SAFFORD - SPRINGERVILLE HIGHWAY

SECTIONS: Morenci - Granville; and Sun Ridge Realignment

(Sun Ridge B Alignment)

ROUTE NO.: U. S. Route 191

ENG. DIST.: Safford COUNTY: Greenlee DISPOSAL: D-S-027

on the maps and plans entitled: "Right of Way Plans of the SAFFORD - SPRINGERVILLE HIGHWAY, Sun Ridge B Alignment, Project 191 GE 178 H8349".

All other rights of way, easements and appurtenances thereto, subject to the provisions of Arizona Revised Statutes Section 28-7210, shall continue as they existed prior to the disposal of the portion of easement right of way depicted in Appendix "A".

Pursuant to Arizona Revised Statutes Sections 28-7046 and 28-7214, I recommend the adoption of a resolution making this recommendation effective.

Respectfully submitted,

JOHN S. HALIKOWSKI, Director Arizona Department of Transportation ARIZONA DEPARTMENT OF TRANSPORTATION 205 South 17th Avenue R/W Titles Section, MD 612E Phoenix, AZ 85007-3213

June 14, 2013

RES. NO. 2013-06-A-019

PROJECTS: S-553-701; and 191 GE 174 H7451 01R HIGHWAYS: MORENCI - FOUR BAR STATE HIGHWAY; and

SAFFORD - SPRINGERVILLE HIGHWAY

SECTIONS: Morenci - Granville; and Sun Ridge Realignment

(Sun Ridge B Alignment)

ROUTE NO.: U. S. Route 191

ENG. DIST.: Safford COUNTY: Greenlee DISPOSAL: D-S-027

RESOLUTION OF DISPOSAL

JOHN S. HALIKOWSKI, Director of the Arizona Department of Transportation, on June 14, 2013, presented and filed with this Transportation Board his written report under Arizona Revised Statutes Sections 28-7046 and 28-7214, recommending disposal of a portion of a highway easement right of way from the State Transportation System by the vacation and extinguishment thereof.

The portion of highway easement right of way to be disposed is delineated on maps and plans on file in the office of the State Engineer, Intermodal Transportation Division, Phoenix, Arizona, entitled: "Right of Way Plan of the MORENCI - FOUR BAR STATE HIGHWAY, Morenci - Granville Section, Project S-553-701"; and on the maps and plans entitled: "Right of Way Plans of the SAFFORD - SPRINGERVILLE HIGHWAY, Sun Ridge Realignment, Project 191 GE 174 H7451 01R"; and is also depicted on the maps and plans entitled: "Right of Way Plans of the SAFFORD - SPRINGERVILLE HIGHWAY, Sun Ridge B Alignment, Project 191 GE 178 H8349", and is shown in Appendix "A" attached hereto.

WHEREAS said portion of highway easement right of way is no longer needed for State transportation purposes, nor will it be used for public highway purposes; and

WHEREAS a remaining portion of highway easement right of way is still needed for State transportation purposes and is to be used for public highway purposes; and

RES. NO. 2013-06-A-019

PROJECTS: S-553-701; and 191 GE 174 H7451 01R HIGHWAYS: MORENCI - FOUR BAR STATE HIGHWAY; and

SAFFORD - SPRINGERVILLE HIGHWAY

SECTIONS: Morenci - Granville; and Sun Ridge Realignment

(Sun Ridge B Alignment)

ROUTE NO.: U. S. Route 191

ENG. DIST.: Safford COUNTY: Greenlee DISPOSAL: D-S-027

WHEREAS because of these premises, this Board finds public convenience requires that said portion of highway easement right of way be removed from the State Transportation System by vacation and extinguishment, in accordance with Joint Project Agreement No. 11-105, dated January 10, 2013; therefore be it

RESOLVED that the recommendation of the Director is adopted and made a part of this resolution; be it further

RESOLVED that the portion of highway easement right of way no longer needed for State transportation purposes, is removed by vacation and extinguishment from the State Transportation System, in accordance with Joint Project Agreement No. 11-105, dated January 10, 2013; be it further

RESOLVED that the remaining portion of the highway easement right of way not being disposed herein shall remain in the State Transportation System for use as such.

RES. NO. 2013-06-A-019

PROJECTS: S-553-701; and 191 GE 174 H7451 01R

HIGHWAYS: MORENCI - FOUR BAR STATE HIGHWAY; and

SAFFORD - SPRINGERVILLE HIGHWAY

SECTIONS: Morenci - Granville; and Sun Ridge Realignment

(Sun Ridge B Alignment)

ROUTE NO.: U. S. Route 191

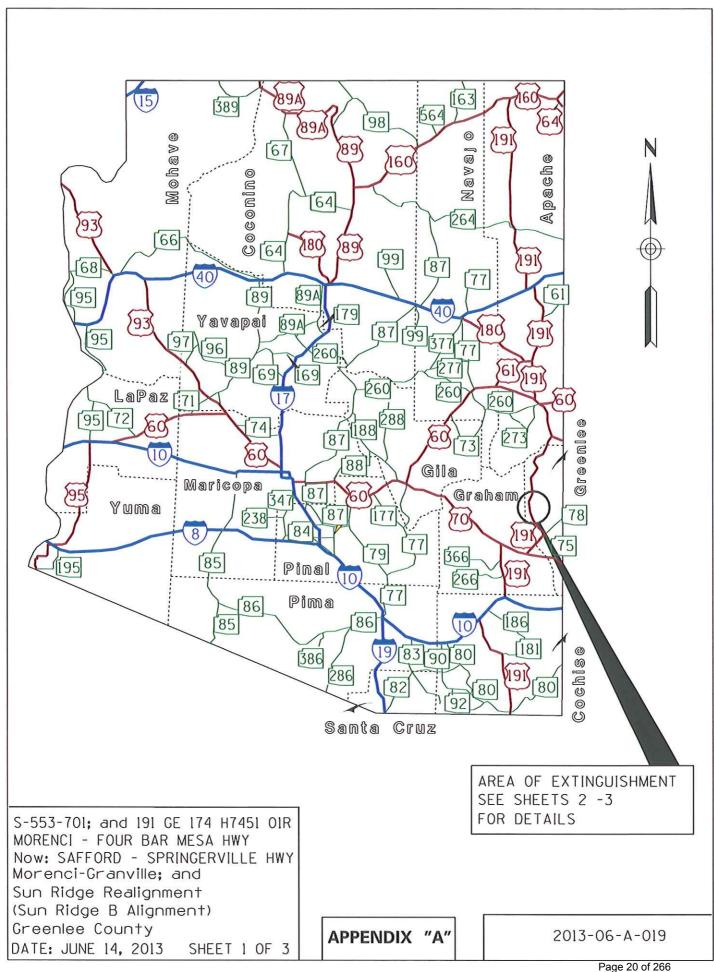
ENG. DIST.: Safford COUNTY: Greenlee DISPOSAL: D-S-027

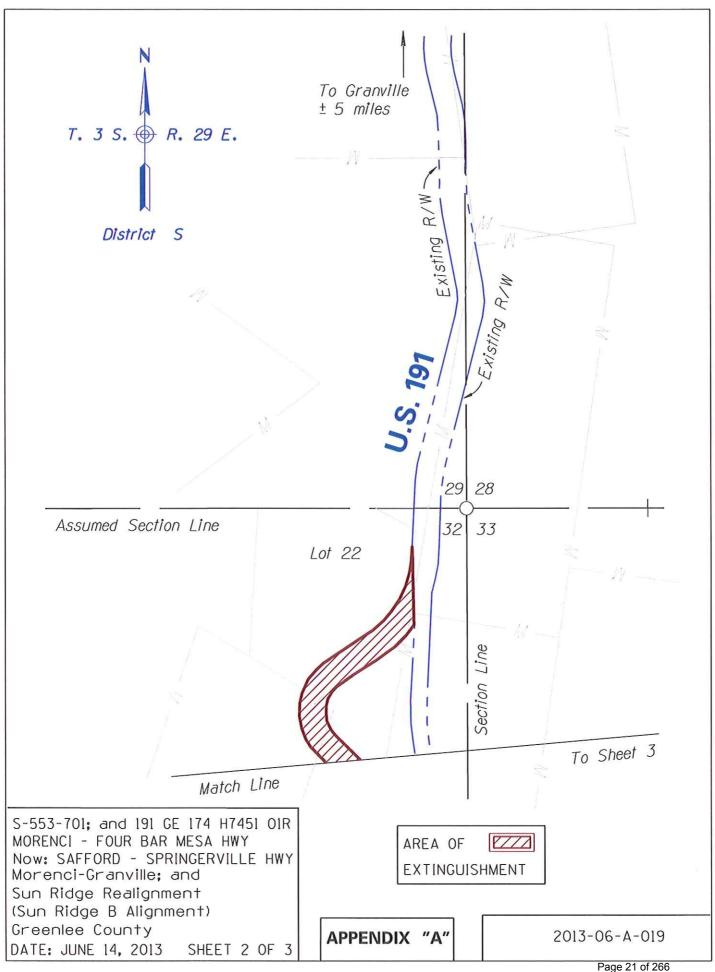
CERTIFICATION

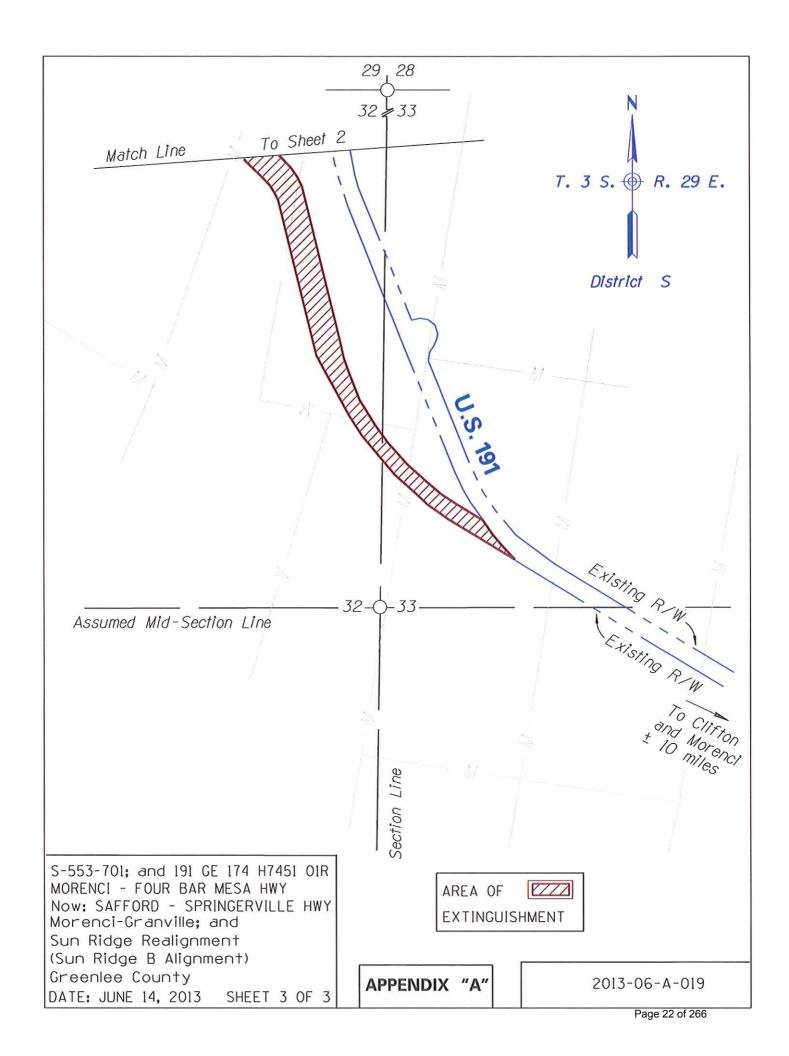
I, JOHN S. HALIKOWSKI, Director of the Arizona Department of Transportation, do hereby certify that the foregoing is a true and correct copy from the minutes of the Transportation Board made in official session on June 14, 2013.

IN WITNESS WHEREOF I have hereunto set my hand and the official seal of the Transportation Board on June 14, 2013.

JOHN S. HALIKOWSKI, Director Arizona Department of Transportation







RES. NO. 2013-06-A-020

PROJECT: 077-A(204)T / 077 PM 082 H6694 HIGHWAY: TUCSON - ORACLE JCT. - GLOBE

SECTION: Tangerine Road - Pinal County Line

ROUTE NO.: State Route 77

ENG. DIST.: Tucson

COUNTIES: Pima and Pinal

REPORT AND RECOMMENDATION

TO THE HONORABLE ARIZONA TRANSPORTATION BOARD:

The Intermodal Transportation Division has made a thorough investigation concerning the establishment of new right of way as a state route and state highway for the improvement of State Route 77 within the above referenced project.

The existing alignment was previously established as a state route and state highway, designated U. S. Route 89, by the Arizona State Highway Commission Resolution dated September 09, 1927, and shown on Page 26 of its Official Minutes. Thereafter, Arizona State Transportation Board Resolution 92-08-A-56, dated August 21, 1992, redesignated and renumbered U. S. Route 89 as State Route 77; Resolution 2011-09-A-063, dated September 15, 2011, established right of way within the above referenced project as a state route.

New right of way is now needed for drainage facility improvements and maintenance purposes, and to construct wildlife crossings, retaining walls, and driveway reconnections throughout the project area. Accordingly, it is necessary to establish and acquire the new right of way as a state route and state highway for this improvement project.

RES. NO. 2013-06-A-020

PROJECT: 077-A(204)T / 077 PM 082 H6694 HIGHWAY: TUCSON - ORACLE JCT. - GLOBE

SECTION: Tangerine Road - Pinal County Line

ROUTE NO.: State Route 77

ENG. DIST.: Tucson

COUNTIES: Pima and Pinal

The new right of way to be established and acquired as a state route and state highway for necessary improvements is depicted in Appendix "A" and delineated on maps and plans on file in the office of the State Engineer, Intermodal Transportation Division, Phoenix, Arizona, entitled "Right of Way Plans of the TUCSON - ORACLE JCT. - GLOBE HIGHWAY, Project 077-A(204)T / 077 PM 082 H6694".

In the interest of public safety, necessity and convenience, I recommend that the new right of way depicted in Appendix "A" be established as a state route and state highway.

I recommend the acquisition of the new right of way, pursuant to Arizona Revised Statutes Sections 28-7092 and 28-7094, an estate in fee, or such other interest as required, to include advance, future and early acquisition, exchanges, donations or such other interest as is required, including material for construction, haul roads and various easements necessary for or incidental to the improvements as delineated on said maps and plans.

I further recommend the immediate establishment of existing county, town and city roadways into the state highway system as a state route and state highway which are necessary for or incidental to the improvement as delineated on said maps and plans, to be effective upon signing of this recommendation. This Resolution is considered the conveying document for such existing county, town and city roadways and no further conveyance is legally required.

RES. NO. 2013-06-A-020

PROJECT: 077-A(204)T / 077 PM 082 H6694 HIGHWAY: TUCSON - ORACLE JCT. - GLOBE

SECTION: Tangerine Road - Pinal County Line

ROUTE NO.: State Route 77

ENG. DIST.: Tucson

COUNTIES: Pima and Pinal

Pursuant to Arizona Revised Statutes Section 28-7046, I recommend the adoption of a resolution making this recommendation effective.

Respectfully submitted,

JOHN S. HALIKOWSKI, Director Arizona Department of Transportation ARIZONA DEPARTMENT OF TRANSPORTATION 205 South 17th Avenue R/W Titles Section, MD 612E Phoenix, AZ 85007-3213

June 14, 2013

RES. NO. 2013-06-A-020

PROJECT: 077-A(204)T / 077 PM 082 H6694 HIGHWAY: TUCSON - ORACLE JCT. - GLOBE

SECTION: Tangerine Road - Pinal County Line

ROUTE NO.: State Route 77

ENG. DIST.: Tucson

COUNTIES: Pima and Pinal

RESOLUTION OF ESTABLISHMENT

JOHN S. HALIKOWSKI, Director of the Arizona Department of Transportation, on June 14, 2013, presented and filed with this Transportation Board his written report under Arizona Revised Statutes Section 28-7046, recommending the establishment and acquisition of new right of way as a state route and state highway for the improvement of State Route 77, as set forth in the above referenced project.

The new right of way to be established as a state route and state highway and acquired for this improvement is depicted in Appendix "A" and delineated on maps and plans on file in the office of the State Engineer, Intermodal Transportation Division, Phoenix, Arizona, entitled "Right of Way Plans of the TUCSON - ORACLE JCT. - GLOBE HIGHWAY, Project 077-A(204)T / 077 PM 082 H6694".

WHEREAS establishment as a state route and state highway, and acquisition of the new right of way as an estate in fee, or such other interest as required, is necessary for this improvement, with authorization pursuant to Arizona Revised Statutes Sections 28-7092 and 28-7094, to include advance, future and early acquisition, exchanges and donations, including material for construction, haul roads and various easements in any property necessary for or incidental to the improvements as delineated on said maps and plans; and

WHEREAS because of these premises, this Board finds public safety, necessity and convenience require the recommended establishment and acquisition of the new right of way as a state route and state highway needed for this improvement; and

RES. NO. 2013-06-A-020

PROJECT: 077-A(204)T / 077 PM 082 H6694 HIGHWAY: TUCSON - ORACLE JCT. - GLOBE

SECTION: Tangerine Road - Pinal County Line

ROUTE NO.: State Route 77

ENG. DIST.: Tucson

COUNTIES: Pima and Pinal

WHEREAS the existing county, town or city roadways as delineated on said maps and plans are hereby established as a state route and state highway by this Resolution action and that no further conveying document is required; therefore, be it

RESOLVED that the recommendation of the Director is adopted and made part of this resolution; be it further

RESOLVED that the right of way depicted in Appendix "A" is hereby designated a state route and state highway, to include any existing county, town or city roadways necessary for or incidental to the improvements as delineated on said maps and plans; be it further

RESOLVED that the Director is hereby authorized to acquire by lawful means, pursuant to Arizona Revised Statutes Sections 28-7092 and 28-7094, an estate in fee, or such other interest as required, to include advance, future and early acquisition, exchanges and donations, including material for construction, haul roads and various easements in any property necessary for or incidental to the improvements, as delineated on said maps and plans; be it further

RESOLVED that written notice be provided to the County Board of Supervisors in accordance with Arizona Revised Statute 28-7043, and to the affected governmental jurisdictions for whose local existing roadways are being immediately established as a state route and state highway herein; be it further

RES. NO. 2013-06-A-020

PROJECT: 077-A(204)T / 077 PM 082 H6694 HIGHWAY: TUCSON - ORACLE JCT. - GLOBE

SECTION: Tangerine Road - Pinal County Line

ROUTE NO.: State Route 77

ENG. DIST.: Tucson

COUNTIES: Pima and Pinal

RESOLVED that the Director secure an appraisal of the property to be acquired and that necessary parties be compensated - with the exception of any existing county, town or city roadways being immediately established herein as a state route and state highway. Upon failure to acquire said lands by other lawful means, the Director is authorized to initiate condemnation proceedings.

RES. NO. 2013-06-A-020

PROJECT: 077-A(204)T / 077 PM 082 H6694 HIGHWAY: TUCSON - ORACLE JCT. - GLOBE

SECTION: Tangerine Road - Pinal County Line

ROUTE NO.: State Route 77

ENG. DIST.: Tucson

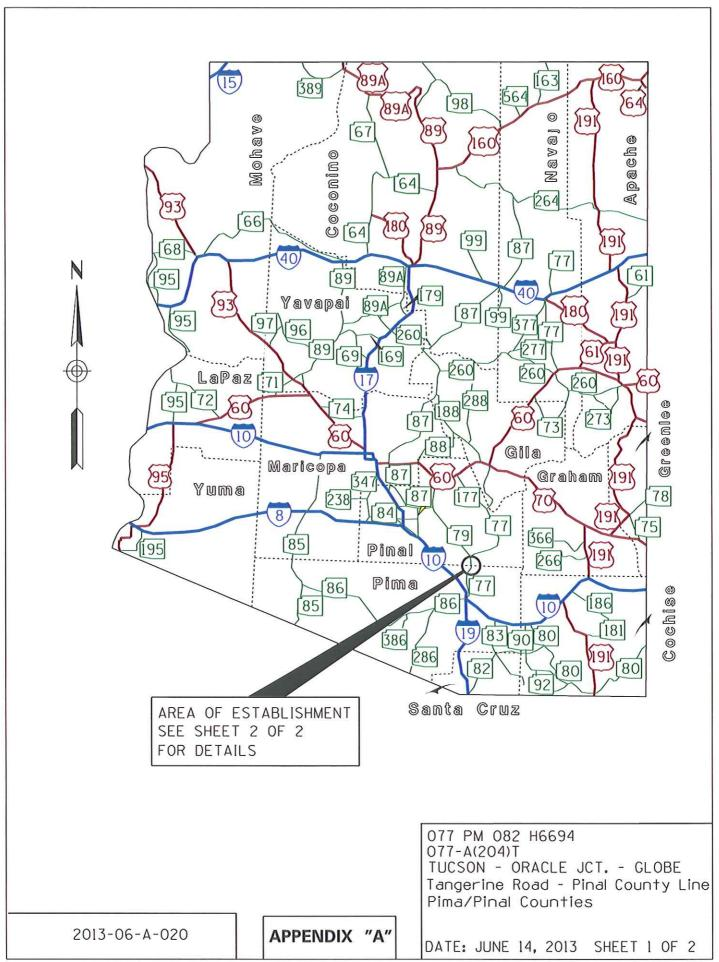
COUNTIES: Pima and Pinal

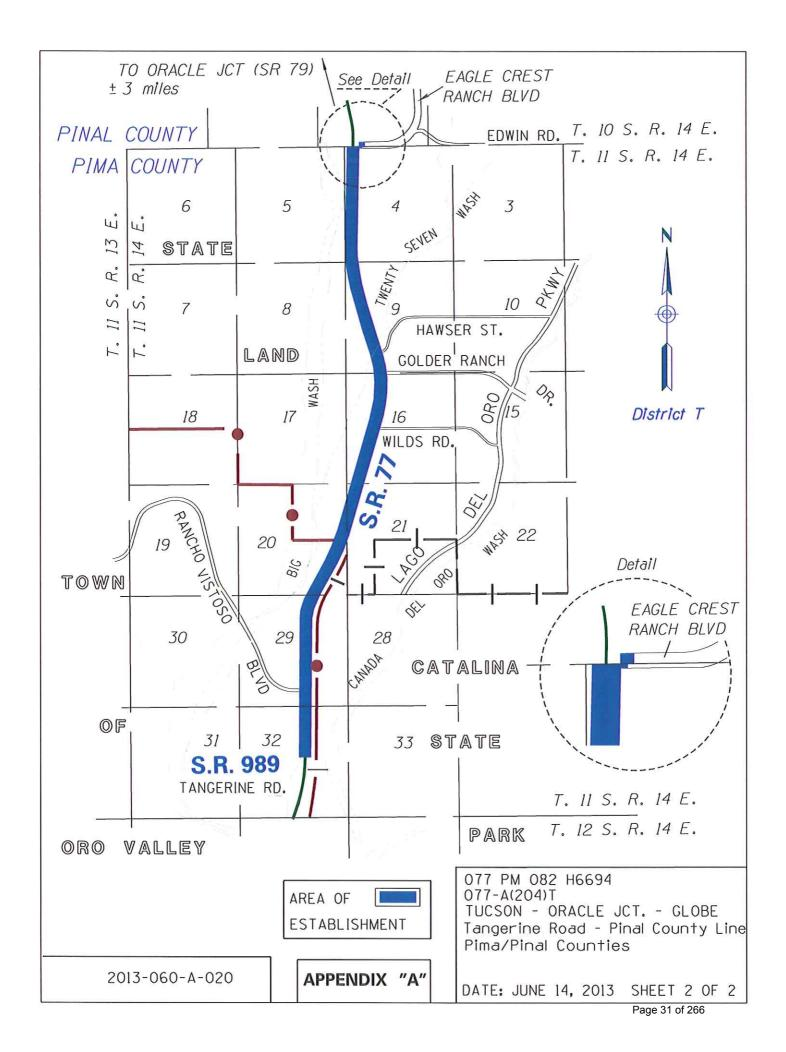
CERTIFICATION

I, JOHN S. HALIKOWSKI, Director of the Arizona Department of Transportation, do hereby certify that the foregoing is a true and correct copy from the minutes of the Transportation Board made in official session on June 14, 2013.

IN WITNESS WHEREOF I have hereunto set my hand and the official seal of the Transportation Board on June 14, 2013.

JOHN S. HALIKOWSKI, Director Arizona Department of Transportation





RES. NO. 2013-06-A-021

PROJECT: 093-B(204)A / 093 MO 139 H8354

HIGHWAY: WICKENBURG - KINGMAN

SECTION: U. S. 93 SB, Burro Creek Bridge

ROUTE NO.: U. S. Route 93

ENG. DIST.: Kingman COUNTY: Mohave PARCEL NO.: 8-1522-A

REPORT AND RECOMMENDATION

TO THE HONORABLE ARIZONA TRANSPORTATION BOARD:

The Intermodal Transportation Division has made a thorough investigation concerning the establishment and improvement of a portion of U. S. Route 93 within the above referenced project.

This portion was previously established as a state route by Resolution of the Arizona State Highway Commission, dated December 27, 1940, shown on Page 95 of its Official Minutes; the Resolution dated October 11, 1946, entered on Page 41 of the Official Minutes established said route as a state highway, designated U. S. Route 93; various resolutions established additional right of way for improvements. Thereafter, Arizona State Transportation Board Resolution 93-01-A-02, dated January 15, 1993, designated this portion of U. S. Route 93 as a Scenic Route; and Resolution 2001-06-A-044, dated June 15, 2001, established additional right of way for improvements thereof.

This project involves improvements in and around the existing right of way. A temporary construction easement outside the existing right of way is needed for bridge rehabilitation, staging and access. Accordingly, it is now necessary to establish and acquire the temporary construction easement needed.

The area of temporary construction easement required for this improvement is depicted in Appendix "A" and delineated on maps and plans on file in the office of the State Engineer, Intermodal Transportation Division, Phoenix, Arizona, entitled "60% Design Plans, dated February 21, 2013, WICKENBURG - KINGMAN HIGHWAY".

RES. NO. 2013-06-A-021

PROJECT: 093-B(204)A / 093 MO 139 H8354

HIGHWAY: WICKENBURG - KINGMAN

SECTION: U. S. 93 SB, Burro Creek Bridge

ROUTE NO.: U. S. Route 93

ENG. DIST.: Kingman COUNTY: Mohave PARCEL NO.: 8-1522-A

In the interest of public safety, necessity and convenience, I recommend that the temporary construction easement depicted in Appendix "A" be acquired in order to improve this portion of U.S. Route 93.

I further recommend the acquisition of material for construction, haul roads and various easements necessary for or incidental to the improvement.

Pursuant to Arizona Revised Statutes Section 28-7046, I recommend the adoption of a resolution making this recommendation effective.

Respectfully submitted,

JOHN S. HALIKOWSKI, Director Arizona Department of Transportation ARIZONA DEPARTMENT OF TRANSPORTATION 205 South 17th Avenue R/W Titles Section, MD 612E Phoenix, AZ 85007-3213

June 14, 2013

RES. NO. 2013-06-A-021

PROJECT: 093-B(204)A / 093 MO 139 H8354

HIGHWAY: WICKENBURG - KINGMAN

SECTION: U. S. 93 SB, Burro Creek Bridge

ROUTE NO.: U. S. Route 93

ENG. DIST.: Kingman COUNTY: Mohave PARCEL NO.: 8-1522-A

RESOLUTION OF ESTABLISHMENT

JOHN S. HALIKOWSKI, Director of the Arizona Department of Transportation, on June 14, 2013, presented and filed with this Transportation Board his written report under Arizona Revised Statutes Section 28-7046, recommending the establishment of a temporary construction easement necessary for the improvement of U. S. Route 93.

The area of the temporary construction easement required for this improvement is depicted in Appendix "A" and delineated on maps and plans on file in the office of the State Engineer, Intermodal Transportation Division, Phoenix, Arizona, entitled "60% Design Plans, dated February 21, 2013, WICKENBURG - KINGMAN HIGHWAY".

WHEREAS a temporary construction easement is needed beyond the existing right of way for bridge rehabilitation, staging and access; and

WHEREAS because of these premises, this Board finds that public safety, necessity and convenience require the recommended improvement of said highway; therefore, be it

RESOLVED that the recommendation of the Director is adopted and made a part of this resolution; be it further

RES. NO. 2013-06-A-021

PROJECT: 093-B(204)A / 093 MO 139 H8354

HIGHWAY: WICKENBURG - KINGMAN

SECTION: U. S. 93 SB, Burro Creek Bridge

ROUTE NO.: U. S. Route 93

ENG. DIST.: Kingman COUNTY: Mohave PARCEL NO.: 8-1522-A

RESOLVED that the Director is hereby authorized to acquire by lawful means including condemnation authority, in accordance with Arizona Revised Statutes Section 28-7092, the temporary construction easement or such other interest as is required, including material for construction, haul roads, and various easements in any property necessary for or incidental to the improvements as delineated on said maps and plans; be it further

RESOLVED that the Director compensate the necessary parties for the temporary construction easement to be acquired. Upon failure to acquire said lands by other lawful means, the Director is authorized to initiate condemnation proceedings.

RES. NO. 2013-06-A-021

PROJECT: 093-B(204)A / 093 MO 139 H8354

HIGHWAY: WICKENBURG - KINGMAN

SECTION: U. S. 93 SB, Burro Creek Bridge

ROUTE NO.: U. S. Route 93

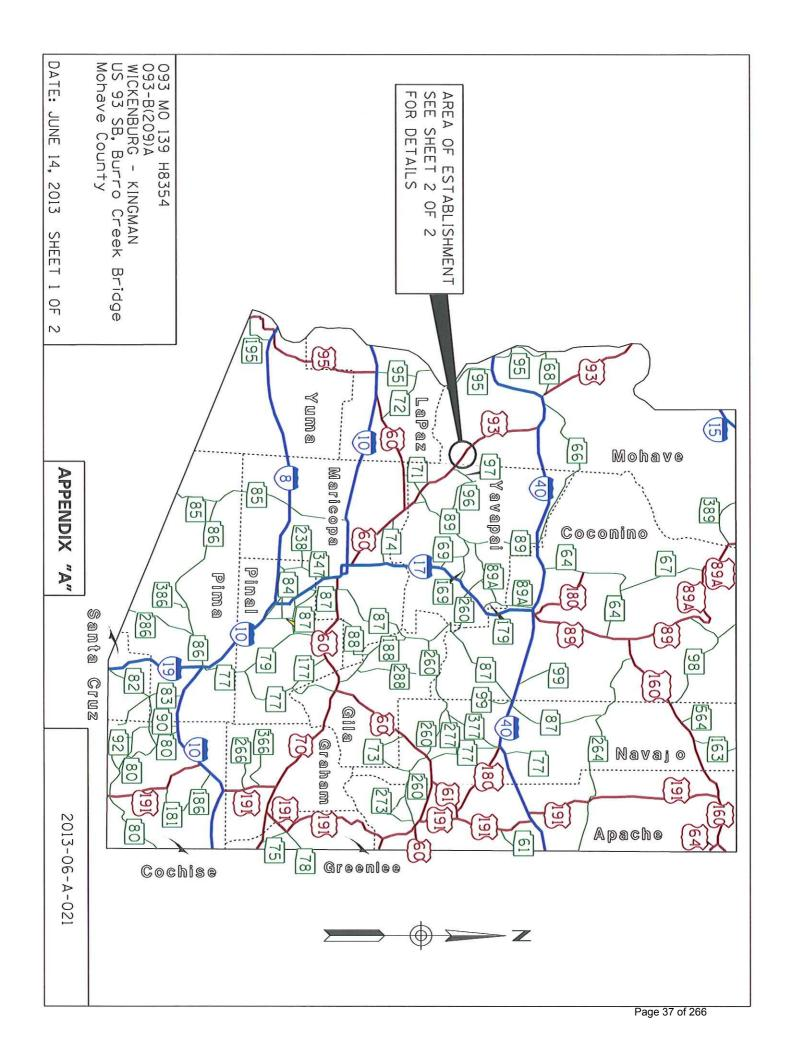
ENG. DIST.: Kingman COUNTY: Mohave PARCEL NO.: 8-1522-A


CERTIFICATION

I, JOHN S. HALIKOWSKI, Director of the Arizona Department of Transportation, do hereby certify that the foregoing is a true and correct copy from the minutes of the Transportation Board made in official session on June 14, 2013.

IN WITNESS WHEREOF, I have hereunto set my hand and the official seal of the Transportation Board on June 14, 2013.

JOHN S. HALIKOWSKI, Director Arizona Department of Transportation





RES. NO. 2013-06-A-022

PROJECTS: F.A.S. 251(1); and S-251-701 / 287 PN 114 H0888 01R

HIGHWAY: CASA GRANDE - LA PALMA

SECTIONS: Florence Blvd.; and Casa Grande - East

ROUTE NO.: State Route 287

ENG. DIST.: Tucson COUNTY: Pinal DISPOSAL: D-T-111

REPORT AND RECOMMENDATION

TO THE HONORABLE ARIZONA TRANSPORTATION BOARD:

The Intermodal Transportation Division has made a thorough investigation concerning the abandonment of right of way acquired for State Route 287 within the above referenced project.

The right of way to be abandoned was previously established as a state route by Resolution 61-4, of the Arizona State Highway Commission, dated July 26, 1960, designating it as State Route 287; and was established as a state highway by Resolution 61-5, also dated July 26, 1960. Subsequently, additional right of way for improvements was established as a state route and state highway by the following: Resolution 62-44, dated November 06, highway by the following: 1961; Resolution 67-17, dated March 09, 1967; Resolution 68-66, dated September 30, 1968; Resolution No. 74-01, dated January 04, 1974; Resolution 74-69, dated June 14, 1974; and thereafter by the following resolutions of the Arizona State Transportation Resolution 99-12-A-058, dated December 17, Resolution 2004-07-A-035, dated July 16, 2004; Resolution 2004-09-A-052, dated September 17, 2004; Resolution 2008-02-A-003, dated February 15, 2008; and by Resolution 2008-12-A-069, dated December 19, 2008.

RES. NO. 2013-06-A-022

PROJECTS: F.A.S. 251(1); and S-251-701 / 287 PN 114 H0888 01R

HIGHWAY: CASA GRANDE - LA PALMA

SECTIONS: Florence Blvd.; and Casa Grande - East

ROUTE NO.: State Route 287

ENG. DIST.: Tucson
COUNTY: Pinal
DISPOSAL: D-T-111

The right of way is no longer needed for state transportation purposes. The City of Casa Grande has agreed to accept jurisdiction, ownership and maintenance of the right of way, in accordance with Intergovernmental Agreement No. 10-068, dated March 09, 2011. Accordingly, I recommend that the State's interest in the right of way be abandoned.

The right of way to be abandoned is delineated on the maps and plans on file in the office of the State Engineer, Intermodal Transportation Division, Phoenix, Arizona, entitled: "Plan and Profile of the CASA GRANDE - LA PALMA HWY., City of Casa Grande Florence Blvd., F.A.S. Project No. 251(1)"; and on maps and plans entitled: "Right of Way Map of CASA GRANDE - LA PALMA HWY., Casa Grande - East, Project Non S-251-701", and lies between the engineering stations shown in Appendix "A" attached hereto.

I further recommend that the right of way depicted in Appendix "A" be removed from the State Highway System and abandoned to the City of Casa Grande, in accordance with Intergovernmental Agreement No. 10-068, dated March 09, 2011, and as provided in Arizona Revised Statutes Sections 28-7207 and 28-7209;

RES. NO. 2013-06-A-022

PROJECTS: F.A.S. 251(1); and S-251-701 / 287 PN 114 H0888 01R

HIGHWAY: CASA GRANDE - LA PALMA

SECTIONS: Florence Blvd.; and Casa Grande - East

ROUTE NO.: State Route 287

ENG. DIST.: Tucson COUNTY: Pinal DISPOSAL: D-T-111

Pursuant to Arizona Revised Statutes Section 28-7046, I recommend that the Transportation Board adopt a resolution making this recommendation effective.

Respectfully submitted,

JOHN S. HALIKOWSKI, Director Arizona Department of Transportation ARIZONA DEPARTMENT OF TRANSPORTATION 205 South 17th Avenue R/W Titles Section, MD 612E Phoenix, AZ 85007-3213

June 14, 2013

RES. NO. 2013-06-A-022

PROJECTS: F.A.S. 251(1); and S-251-701 / 287 PN 114 H0888 01R

HIGHWAY: CASA GRANDE - LA PALMA

SECTIONS: Florence Blvd.; and Casa Grande - East

ROUTE NO.: State Route 287

ENG. DIST.: Tucson COUNTY: Pinal DISPOSAL: D-T-111

RESOLUTION OF ABANDONMENT

JOHN S. HALIKOWSKI, Director of the Arizona Department of Transportation, on June 14, 2013, presented and filed with this Transportation Board his written report under Arizona Revised Statutes Section 28-7046, recommending the abandonment of State Route 287 to the City of Casa Grande, within the above referenced projects, also known as Florence Boulevard.

The right of way to be abandoned is delineated on maps and plans on file in the office of the State Engineer, Intermodal Transportation Division, Phoenix, Arizona, entitled: "Plan and Profile of the CASA GRANDE - LA PALMA HWY., City of Casa Grande Florence Blvd., F.A.S. Project No. 251(1)"; and on maps and plans entitled: "Right of Way Map of CASA GRANDE - LA PALMA HWY., Casa Grande - East, Project Non S-251-701", and lies between the engineering stations shown in Appendix "A" attached hereto.

WHEREAS said right of way is no longer needed for state transportation purposes; and

WHEREAS the City of Casa Grande has agreed to accept jurisdiction, ownership and maintenance of the right of way, in accordance with Intergovernmental Agreement No. 10-068, dated March 09, 2011; and

WHEREAS this Board finds that public safety, necessity and convenience will be served by accepting the Director's report; therefore, be it

RES. NO. 2013-06-A-022

PROJECTS: F.A.S. 251(1); and S-251-701 / 287 PN 114 H0888 01R

HIGHWAY: CASA GRANDE - LA PALMA

SECTIONS: Florence Blvd.; and Casa Grande - East

ROUTE NO.: State Route 287

ENG. DIST.: Tucson COUNTY: Pinal DISPOSAL: D-T-111

RESOLVED that the recommendation of the Director is adopted and made part of this resolution; be it further

RESOLVED that the right of way depicted in Appendix "A" is hereby removed from the State Highway System and abandoned to City of Casa Grande, in accordance with Intergovernmental Agreement No. 10-068, dated March 09, 2011, and as provided in Arizona Revised Statutes Sections 28-7207 and 28-7209; be it further

RESOLVED that the Director provide written notice to the City of Casa Grande evidencing the abandonment of the State's interest.

RES. NO. 2013-06-A-022

PROJECTS: F.A.S. 251(1); and S-251-701 / 287 PN 114 H0888 01R

HIGHWAY: CASA GRANDE - LA PALMA

SECTIONS: Florence Blvd.; and Casa Grande - East

ROUTE NO.: State Route 287

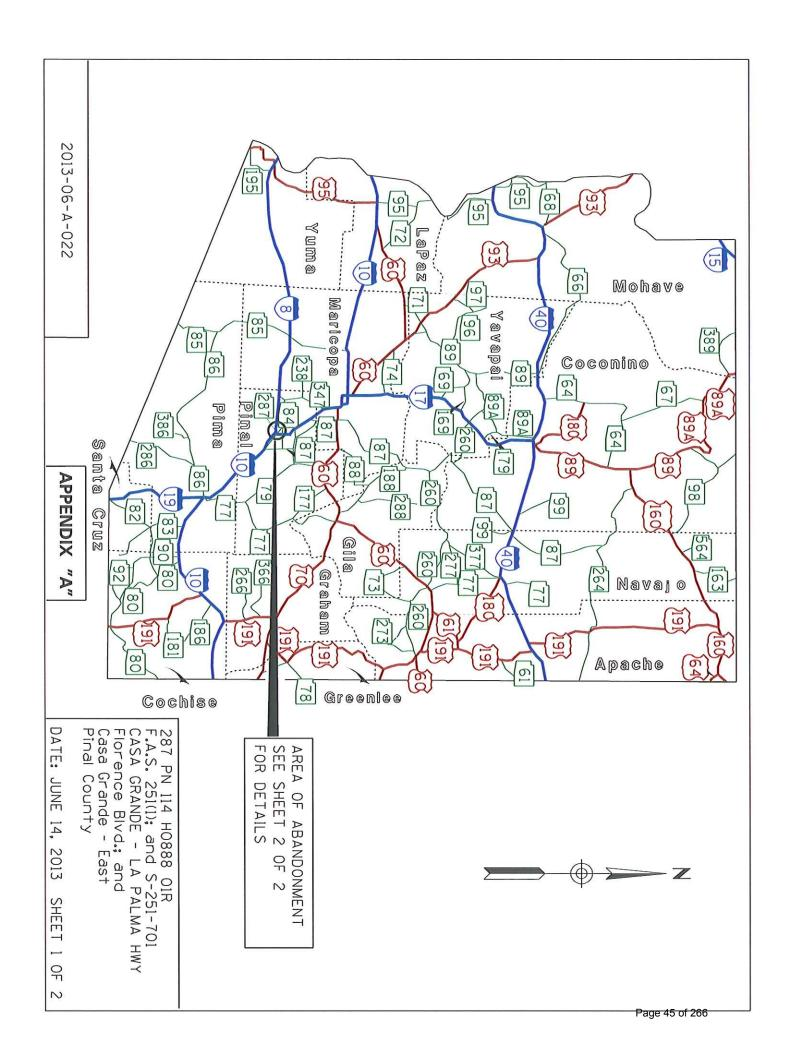
ENG. DIST.: Tucson COUNTY: Pinal DISPOSAL: D-T-111

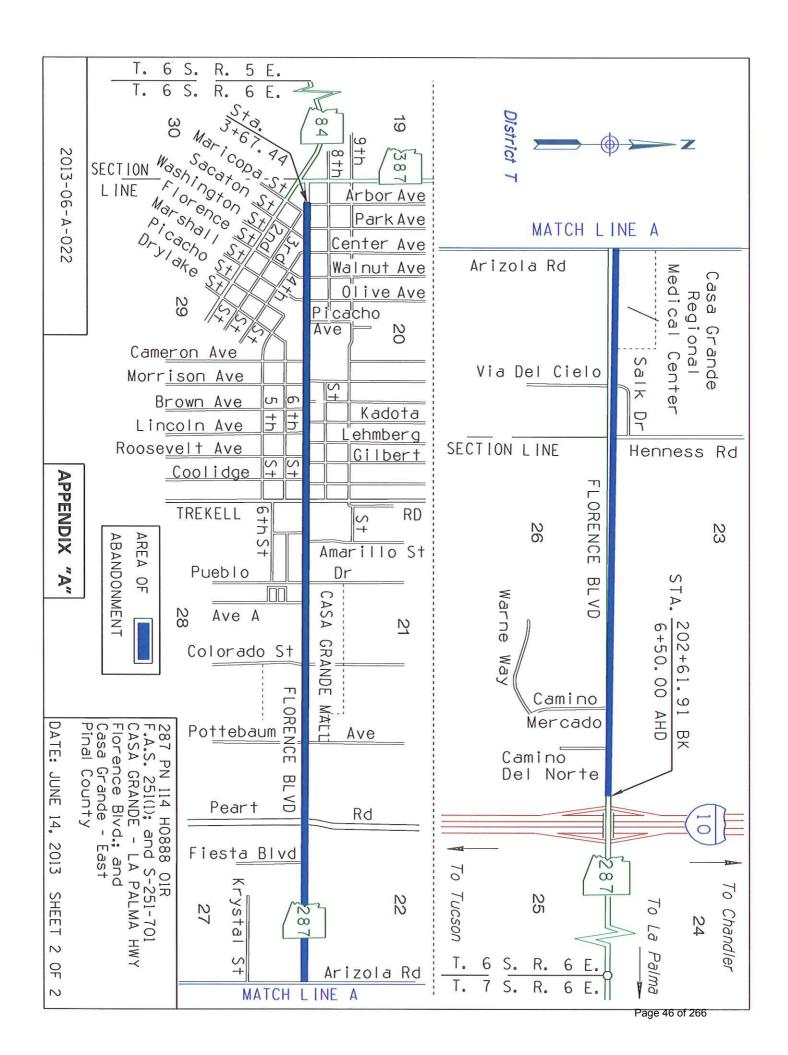
CERTIFICATION

I, JOHN S. HALIKOWSKI, Director of the Arizona Department of Transportation, do hereby certify that the foregoing is a true and correct copy from the minutes of the Transportation Board made in official session on June 14, 2013.

IN WITNESS WHEREOF I have hereunto set my hand and the official seal of the Transportation Board on June 14, 2013.

JOHN S. HALIKOWSKI, Director Arizona Department of Transportation





RES. NO.: 2013-06-A-023

PROJECT: M-951-6-801 / 040B CN 147 H0888 01R HIGHWAY: SANTA FE AVE. - FLAGSTAFF URBAN AREA SECTION: Flagstaff Streets (Ponderosa Parkway)

ROUTE NO.: State Route 40B

ENG. DIST.: Flagstaff COUNTY: Coconino

REPORT AND RECOMMENDATION

TO THE HONORABLE ARIZONA TRANSPORTATION BOARD:

The Intermodal Transportation Division has made a thorough investigation concerning the establishment of new right of way as a state route and state highway for recently constructed improvements made by the City of Flagstaff at the intersection of Ponderosa Parkway and State Route 40B within the above referenced project.

The existing alignment was previously established as a state route and state highway, designated U. S. Route 66, by Resolution of the Arizona State Highway Commission, dated September 09, 1927, and entered on Page 26 of its Official Minutes. Additional right of way was established as a state highway for alteration and relocation by the Commission's Resolution dated November 07, 1941, and set forth on Page 338 of its Official Minutes; and thereafter by the Resolution dated September 13-14, Thereafter, 1956, shown on Page 345 of the Official Minutes. Arizona State Transportation Board Resolution 84-10-A-65, dated October 26, 1984, renumbered said U. S. Route 66, with the overlapping designation of State Route Business 40 within the City of Flagstaff; additional right of way for improvements was established as a state route and state highway by Resolution 87-11-A-103, dated November 20, 1987; and subsequently, this portion of highway was further designated as an Arizona Historic Route by Resolution 94-12-A-66, dated December 16, 1994.

RES. NO.: 2013-06-A-023

PROJECT: M-951-6-801 / 040B CN 147 H0888 01R HIGHWAY: SANTA FE AVE. - FLAGSTAFF URBAN AREA SECTION: Flagstaff Streets (Ponderosa Parkway)

ROUTE NO.: State Route 40B

ENG. DIST.: Flagstaff COUNTY: Coconino

New right of way will be acquired and established to encompass recently constructed improvements made by the City of Flagstaff at the intersection of Ponderosa Parkway and State Route 40B to enhance safety for the traveling public. Accordingly, it is necessary to establish and acquire the new right of way as a state route and state highway for this improvement project.

The new right of way to be acquired and established as a state route and state highway for the improvements is depicted in Appendix "A", and delineated on maps and plans on file in the office of the State Engineer, Intermodal Transportation Division, Phoenix, Arizona, entitled: "Right of Way Plan of the SANTA FE AVE. - FLAGSTAFF URBAN AREA (SR B-40), Project M-951-6-801".

In the interest of public safety, necessity and convenience, I recommend that the new right of way depicted in Appendix "A" be established as a state route and state highway.

I recommend the acquisition of the new right of way, pursuant to Arizona Revised Statutes Sections 28-7092 and 28-7094, an estate in fee, or such other interest as required, to include advance, future and early acquisition, exchanges, donations or such other interest as is required, including material for construction, haul roads and various easements necessary for or incidental to the improvements as delineated on said maps and plans.

RES. NO.: 2013-06-A-023

PROJECT: M-951-6-801 / 040B CN 147 H0888 01R HIGHWAY: SANTA FE AVE. - FLAGSTAFF URBAN AREA SECTION: Flagstaff Streets (Ponderosa Parkway)

ROUTE NO.: State Route 40B

ENG. DIST.: Flagstaff COUNTY: Coconino

I further recommend the immediate establishment of existing county, town and city roadways into the state highway system as a state route and state highway, which are necessary for or incidental to the improvement as delineated on said maps and plans, to be effective upon signing of this recommendation. This Resolution is considered the conveying document for such existing county, town and city roadways and no further conveyance is legally required.

Pursuant to Arizona Revised Statutes Section 28-7046, I recommend the adoption of a resolution making this recommendation effective.

Respectfully submitted,

JOHN S. HALIKOWSKI, Director Arizona Department of Transportation ARIZONA DEPARTMENT OF TRANSPORTATION 205 South 17th Avenue R/W Titles Section, MD 612E Phoenix, AZ 85007-3213

June 14, 2013

RES. NO.: 2013-06-A-023

PROJECT: M-951-6-801 / 040B CN 147 H0888 01R HIGHWAY: SANTA FE AVE. - FLAGSTAFF URBAN AREA SECTION: Flagstaff Streets (Ponderosa Parkway)

ROUTE NO.: State Route 40B

ENG. DIST.: Flagstaff COUNTY: Coconino

RESOLUTION OF ESTABLISHMENT

JOHN S. HALIKOWSKI, Director of the Arizona Department of Transportation, on June 14, 2013, presented and filed with this Transportation Board his written report under Arizona Revised Statutes Section 28-7046, recommending the establishment and acquisition of new right of way as a state route and state highway for recently constructed improvements made by the City of Flagstaff at the intersection of Ponderosa Parkway and State Route 40B, as set forth in the above referenced project.

The new right of way to be acquired and established as a state route and state highway for the improvements is depicted in Appendix "A", and delineated on maps and plans on file in the office of the State Engineer, Intermodal Transportation Division, Phoenix, Arizona, entitled: "Right of Way Plan of the SANTA FE AVE. - FLAGSTAFF URBAN AREA (SR B-40), Project M-951-6-801".

WHEREAS establishment as a state route and state highway, and acquisition of the new right of way as an estate in fee, or such other interest as required, is necessary for this improvement, with authorization pursuant to Arizona Revised Statutes Sections 28-7092 and 28-7094, to include advance, future and early acquisition, exchanges and donations, including material for construction, haul roads and various easements in any property necessary for or incidental to the improvements as delineated on said maps and plans; and

RES. NO.: 2013-06-A-023

PROJECT: M-951-6-801 / 040B CN 147 H0888 01R HIGHWAY: SANTA FE AVE. - FLAGSTAFF URBAN AREA SECTION: Flagstaff Streets (Ponderosa Parkway)

ROUTE NO.: State Route 40B

ENG. DIST.: Flagstaff COUNTY: Coconino

WHEREAS because of these premises, this Board finds public safety, necessity and convenience require the recommended establishment and acquisition of the new right of way as a state route and state highway to encompass recently constructed improvements made by the City of Flagstaff at the intersection of Ponderosa Parkway and State Route 40B; and

WHEREAS the existing county, town or city roadways as delineated on said maps and plans are hereby established as a state route and state highway by this resolution action and that no further conveying document is required; therefore, be it

RESOLVED that the recommendation of the Director is adopted and made part of this resolution; be it further

RESOLVED that the right of way depicted in Appendix "A" is hereby designated a state route and state highway, to encompass recently constructed improvements made by the City of Flagstaff at the intersection of Ponderosa Parkway and State Route 40B, to include any existing county, town or city roadways necessary for or incidental to the improvements as delineated on said maps and plans; be it further

RESOLVED that the Director is hereby authorized to acquire by lawful means, pursuant to Arizona Revised Statutes Sections 28-7092 and 28-7094, an estate in fee, or such other interest as required, to include advance, future and early acquisition, exchanges and donations, including material for construction, haul roads and various easements in any property necessary for or incidental to the improvements as delineated on said maps and plans; be it further

RES. NO.: 2013-06-A-023

PROJECT: M-951-6-801 / 040B CN 147 H0888 01R HIGHWAY: SANTA FE AVE. - FLAGSTAFF URBAN AREA SECTION: Flagstaff Streets (Ponderosa Parkway)

ROUTE NO.: State Route 40B

ENG. DIST.: Flagstaff COUNTY: Coconino

RESOLVED that written notice be provided to the County Board of Supervisors in accordance with Arizona Revised Statute 28-7043, and to the affected governmental jurisdictions for whose local existing roadways are being immediately established as a state route and state highway herein; be it further

RESOLVED that the Director secure an appraisal of the property to be acquired and that necessary parties be compensated - with the exception of any existing county, town or city roadways being immediately established herein as a state route and state highway. Upon failure to acquire said lands by other lawful means, the Director is authorized to initiate condemnation proceedings.

RES. NO.: 2013-06-A-023

PROJECT: M-951-6-801 / 040B CN 147 H0888 01R HIGHWAY: SANTA FE AVE. - FLAGSTAFF URBAN AREA SECTION: Flagstaff Streets (Ponderosa Parkway)

ROUTE NO.: State Route 40B

ENG. DIST.: Flagstaff COUNTY: Coconino

CERTIFICATION

I, JOHN S. HALIKOWSKI, Director of the Arizona Department of Transportation, do hereby certify that the foregoing is a true and correct copy from the minutes of the Transportation Board made in official session on June 14, 2013.

IN WITNESS WHEREOF I have hereunto set my hand and the official seal of the Transportation Board on June 14, 2013.

JOHN S. HALIKOWSKI, Director Arizona Department of Transportation

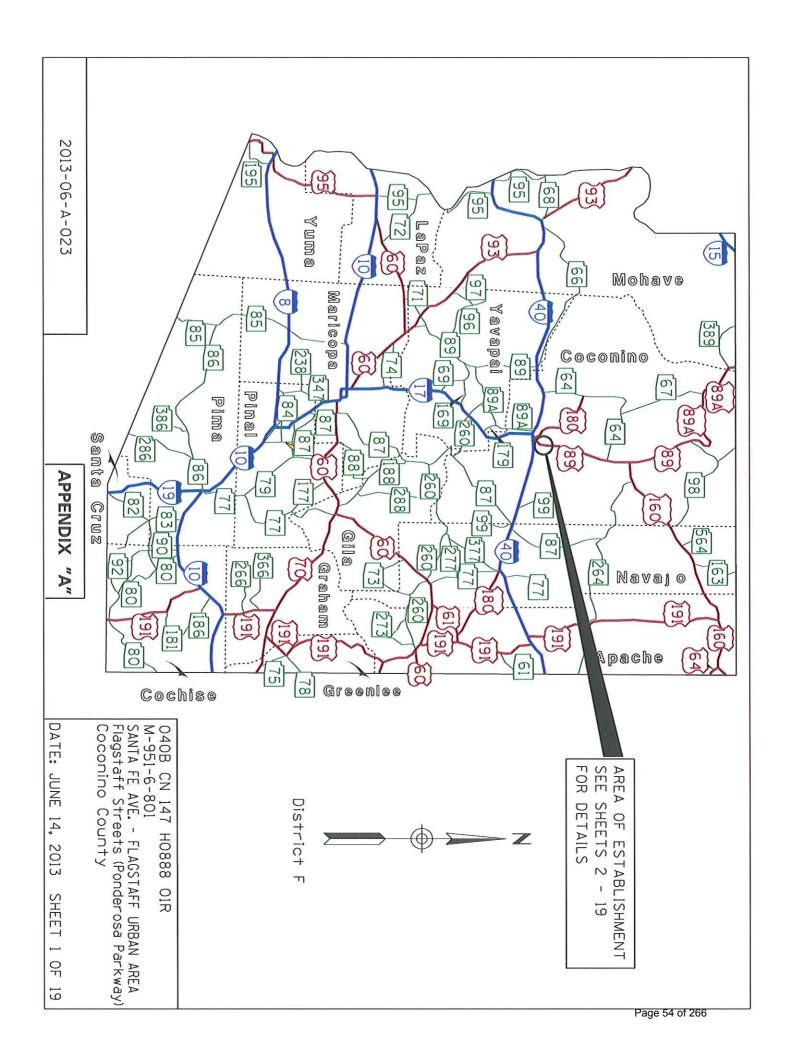


Exhibit F

(Description)

Following is a description of a parcel of land which is a portion of the parcels of land described as Parcel 1 and Parcel 3 in Docket 1827, Page 471, of the records of the Coconino County Recorder's Office. The parcel of land is located in the northwest 1/4 of Section 23, Township 21 North, Range 7 East, Gila and Salt River Baseline and Meridian, Coconino County, Arizona. (Note: All references to recorded instruments refer to the records of the Coconino County Recorder's Office.)

The parcel of land is more particularly described by metes and bounds as follows:

COMMENCING at the northwest corner of Section 23, monumented with a USDI/BLM brass cap, dated 1981. From which point the west 1/4 corner of Section 14, Township 21 North, Range 7 East monumented with a 3 inch aluminum cap, LS 26406, bears North 01°35'29" West, 2720.59 feet (Basis of Bearings for this description):

THENCE North 88°39'25" East along the north line of the northwest 1/4 of Section 23, and along the north line of the parcels of land described in Instrument No. 3101540 and Instrument No. 3086724 and along the south line of the parcel of land described in Instrument No. 3469519, 375.60 feet to the southeast corner of the parcel of land described in Instrument No. 3469519 and to the southwest corner of the parcel of land described as Parcel 1 in Instrument No. 3478120, monumented with a nail in concrete;

THENCE North 88°40'08" East along the north line of the northwest 1/4 of Section 23, and along the north line of the parcel of land described in Instrument No. 3086724 and along the south line of Parcel 1(Instrument No. 3478120), 123.29 feet to the northeast corner of Instrument No. 3086724 and to the northwest corner of the parcel of land described in Docket 2035, Page 815, monumented with a 3/4 inch iron pipe;

THENCE South 18°35'16" East along the east line of the parcel of land described in Instrument No.3086724 and along the west line of the parcel of land described in Docket 2035, Page 815, 111.28 feet to the southwest corner of the parcel of land described in Docket 2035, Page 815 and to the northwest corner of the parcel of land described in Docket 2072, Page 530;

THENCE South 18°35'16" East along the east line of the parcel of land described in Instrument No. 3086724 and along the west line of the parcel of land described in Docket 2072, Page 530, 140.00 feet to the north line of the 105 foot wide right of way for State Route B-40(Route 66), monumented with a 5/8 inch rebar with aluminum cap marked ARENCO LS13010;

THENCE North 71°20'15" East along the south line of the parcel of land described in Docket 2072, Page 530, and along the north right of way line of State Route B-40(Route 66), 100.50 feet to southeast corner of the parcel of land described in Docket 2072, Page 530 and to the southwest corner of the parcel of land described in Docket 1108, Page 138, monumented with a scribed X in concrete:

THENCE North 71°20'15" East, along the south line of the parcel of land described in Docket 1108, Page 138 and along the north right of way line of State Route B-40(Route 66), 108.53 feet

to the southeast corner of the parcel of land described in Docket 1108, Page 138 and to the southwest corner of the parcel of land described as Parcel 3 in Docket 1827, Page 471, to a non-tangent curve whose radius point bears North 38°01'28" East, monumented with a scribed X in concrete, the **TRUE POINT OF BEGINNING** of this description.

THENCE northwesterly along the east line of the parcel of land described in Docket 1108, Page 138 and along the west line of Parcel 3(Docket 1827, Page 471), along a curve to the right having a radius of 23.00 feet and a central angle of 32°03'44", an arc distance of 12.87 feet (Chord bearing North 35°56'40" West, chord distance 12.70 feet), monumented with a scribed X in concrete;

THENCE North 10°37'17" West along the east line of the parcel of land described in Docket 1108, Page 138 and along the west line of Parcel 3(Docket 1827, Page 471), 36.64 feet;

THENCE North 55°11'08" East, 1.19 feet;

THENCE South 57°53'12" East, 42.26 feet to a point which lies 16.00 feet northerly of the north right of way line of State Route B-40(Route 66);

THENCE North 71°20'15" East parallel with and 16.00 feet north of the north right of way line of State Route B-40(Route 66), 97.50 feet to the east line of the parcel of land described as Parcel 1 in Docket 1827, Page 471 and to the west line of the parcel of land described as Parcel 3 in Instrument No. 3227936;

THENCE South 18°35'24" East along the east line of Parcel 1(Docket 1827, Page 471) and along the west line of Parcel 3 (Instrument No. 3227936), 16.00 feet to the southeast corner of Parcel 1(Docket 1827, Page 471) and to the southwest corner of Parcel 3 (Instrument No. 3227936), and to the north right of way line of State Route B-40(Route 66);

THENCE South 71°20'15" West along the south lines of Parcel 1 and Parcel 3 (Docket 1827, Page 471) and along the north right of way line of State Route B-40(Route 66), 126.70 feet to the **TRUE POINT OF BEGINNING** of this description.

The above described parcel of land contains 0.06 acres (2620.33 sq ft), more or less.

For a drawing of the parcel described above, see **Exhibit F (Drawing)**, which by this reference is made part of this description.

Right of Way	
Descriptive Title	
03-09012	
City File No.	



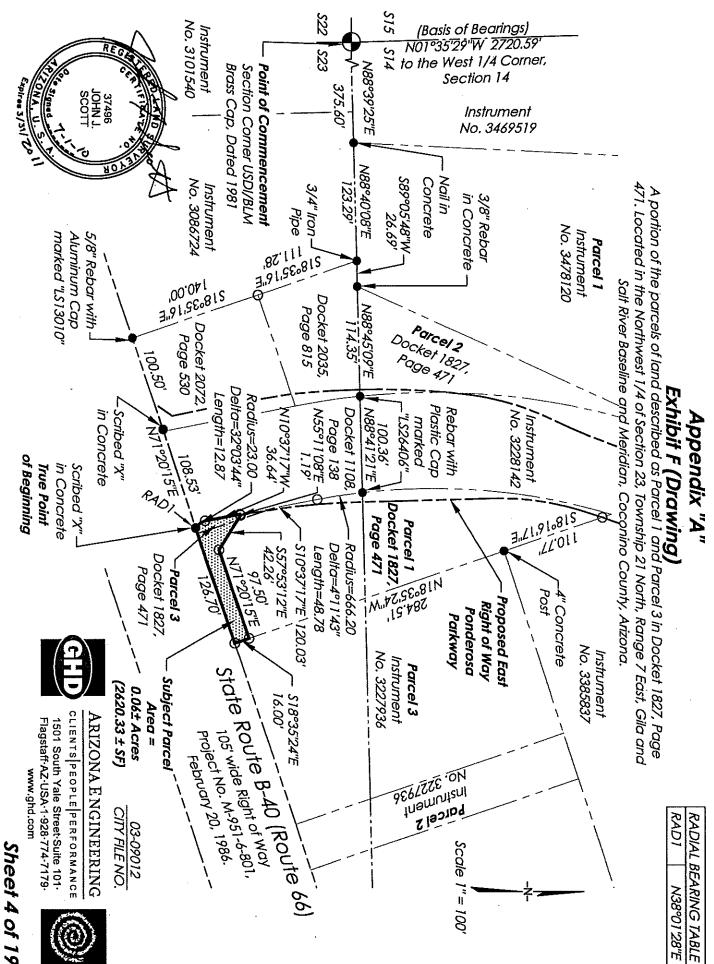


Exhibit J

(Description 1)

Following is a description of a parcel of land which is a portion of the parcel of land described as Parcel 3 in Instrument 3227936, of the records of the Coconino County Recorder's Office. The parcel of land is located in the northwest 1/4 of Section 23, Township 21 North, Range 7 East, Gila and Salt River Baseline and Meridian, Coconino County, Arizona. (Note: All references to recorded instruments refer to the records of the Coconino County Recorder's Office.)

The parcel of land is more particularly described by metes and bounds as follows:

COMMENCING at the northwest corner of Section 23, monumented with a USDI/BLM brass cap, dated 1981. From which point the west 1/4 corner of Section 14, Township 21 North, Range 7 East, monumented with a 3 inch aluminum cap, LS 26406, bears North 01°35'29" West, 2720.59 feet (Basis of Bearings for this description):

THENCE North 88°39'25" East along the north line of the northwest 1/4 of Section 23, and along the north line of the parcels of land described in Instrument No. 3101540 and Instrument No. 3086724 and along the south line of the parcel of land described in Instrument No. 3469519, 375.60 feet to the southeast corner of the parcel of land described in Instrument No. 3469519 and to the southwest corner of the parcel of land described as Parcel 1 in Instrument No. 3478120, monumented with a nail in concrete;

THENCE North 88°40'08" East along the north line of the northwest 1/4 of Section 23, and along the north line of the parcel of land described in Instrument No. 3086724 and along the south line of Parcel 1(Instrument No. 3478120), 123.29 feet to the northeast corner of the parcel of land described in Instrument No. 3086724 and to the northwest corner of the parcel of land described in Docket 2035, Page 815, monumented with a 3/4 inch iron pipe;

THENCE South 18°35'16" East along the east line of the parcel of land described in Instrument No. 3086724 and along the west line of the parcel of land described in Docket 2035, Page 815, 111.28 feet to the southwest corner of the parcel of land described in Docket 2035, Page 815 and to the northwest corner of the parcel of land described in Docket 2072, Page 530;

THENCE South 18°35'16" East along the east line of the parcel of land described in Instrument No. 3086724 and along the west line of the parcel of land described in Docket 2072, Page 530, 140.00 feet to the north line of the 105 foot wide right of way for State Route B-40(Route 66), monumented with a 5/8 inch rebar with aluminum cap marked ARENCO LS13010;

THENCE North 71°20'15" East along the south line of the parcel of land described in Docket 2072, Page 530, and along the north right of way line of State Route B-40(Route 66), 100.50 feet to southeast corner of the parcel of land described in Docket 2072, Page 530 and to the southwest corner of the parcel of land described in Docket 1108, Page 138, monumented with a scribed X in concrete;

THENCE North 71°20'15" East, along the south line of the parcel of land described in Docket 1108, Page 138 and along the north right of way line of State Route B-40(Route 66), 108.53 feet to the southeast corner of the parcel of land described in Docket 1108, Page 138 and to the

southwest corner of the parcel of land described as Parcel 3 in Docket 1827, Page 471, monumented with a scribed X in concrete;

THENCE North 71°20'15" East, along the south line of Parcel 3 (Docket 1827, Page 471) and along the south line of the parcel of land described as Parcel 1 in Docket 1827, Page 471 and along the north right of way line of State Route B-40(Route 66), 126.70 feet to the southeast corner of Parcel 1 (Docket 1827, Page 471) and to the southwest corner of the parcel of land described as Parcel 3 in Instrument No. 3227936, the **TRUE POINT OF BEGINNING** of this description.

THENCE North 18°35'24" West, along the east line of Parcel 1 (Docket 1827, Page 471) and along the west line of Parcel 3 (Instrument No. 3227936), 6.00 feet;

THENCE North 71°20'15" East, parallel with and 6.00 feet north of the north right of way line of State Route B-40(Route 66), 199.31 feet to the east line of Parcel 3 (Instrument No. 3227936) and to the west line of the parcel of land described as Parcel 2 in Instrument No. 3227936;

THENCE South 18°24'47" East, along the east line of Parcel 3 (Instrument No. 3227936) and along the west line of Parcel 2, 6.00 feet to the north right of way line of State Route B-40(Route 66);

THENCE South 71°20'15" West, along the south line of Parcel 3 (Instrument No. 3227936) and along the north right of way line of State Route B-40(Route 66), 199.29 feet to the **TRUE POINT OF BEGINNING** of this description.

The above described parcel of land contains 0.027 acres (1195.81 sq ft), more or less. For a drawing of the parcel described above, see **Exhibit J (Drawing 1)**, which by this reference is made part of this description.

Right of Way	
Descriptive Title	
_03-09012	
City File No	



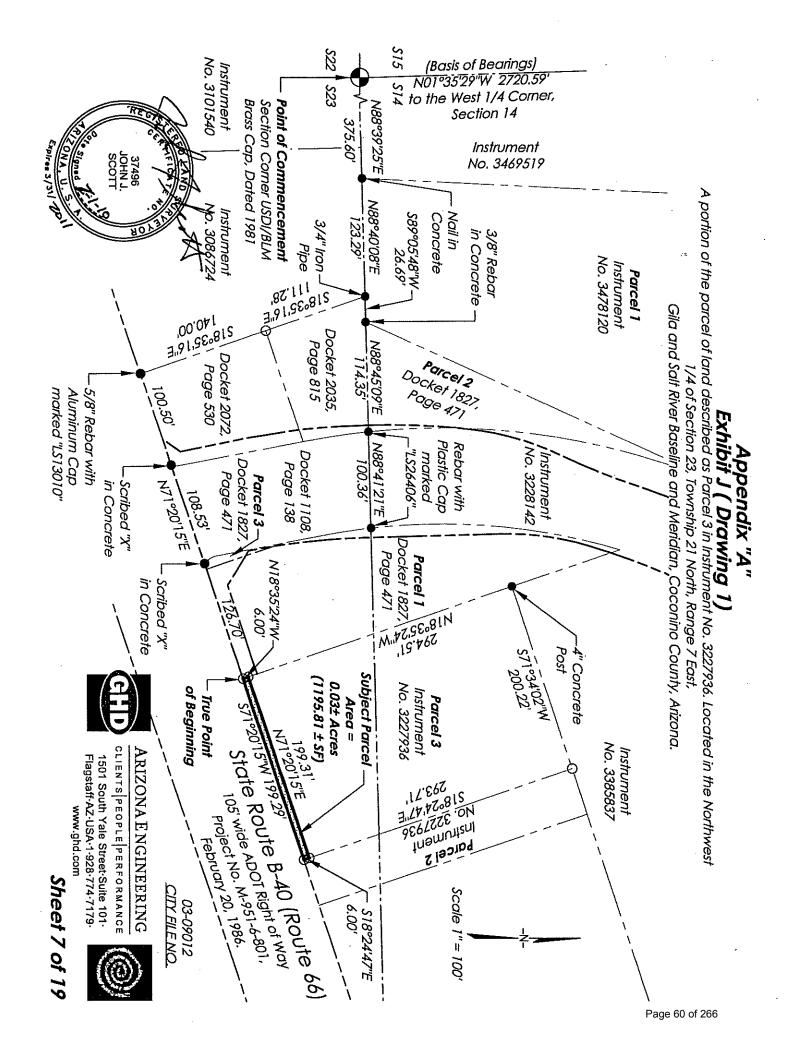


Exhibit J

(Description 2)

Following is a description of a parcel of land which is a portion of the parcel of land described as Parcel 2 in Instrument 3227936, of the records of the Coconino County Recorder's Office. The parcel of land is located in the northwest 1/4 of Section 23, Township 21 North, Range 7 East, Gila and Salt River Baseline and Meridian, Coconino County, Arizona. (Note: All references to recorded instruments refer to the records of the Coconino County Recorder's Office.)

The parcel of land is more particularly described by metes and bounds as follows:

COMMENCING at the northwest corner of Section 23, monumented with a USDI/BLM brass cap, dated 1981. From which point the west 1/4 corner of Section 14, Township 21 North, Range 7 East monumented with a 3 inch aluminum cap, LS 26406, bears North 01°35'29" West, 2720.59 feet (Basis of Bearings for this description):

THENCE North 88°39'25" East along the north line of the northwest 1/4 of Section 23, and along the north line of the parcels of land described in Instrument No. 3101540 and Instrument No. 3086724 and along the south line of the parcel of land described in Instrument No. 3469519, 375.60 feet to the southeast corner of the parcel of land described in Instrument No. 3469519 and to the southwest corner of the parcel of land described as Parcel 1 in Instrument No. 3478120, monumented with a nail in concrete;

THENCE North 88°40'08" East along the north line of the northwest 1/4 of Section 23, and along the north line of the parcel of land described in Instrument No. 3086724 and along the south line of Parcel 1(Instrument No. 3478120), 123.29 feet to the northeast corner of the parcel of land described in Instrument No. 3086724 and to the northwest corner of the parcel of land described in Docket 2035, Page 815, monumented with a 3/4 inch iron pipe;

THENCE South 18°35'16" East along the east line of the parcel of land described in Instrument No. 3086724 and along the west line of the parcel of land described in Docket 2035, Page 815, 111.28 feet to the southwest corner of the parcel of land described in Docket 2035, Page 815 and to the northwest corner of the parcel of land described in Docket 2072, Page 530;

THENCE South 18°35'16" East along the east line of the parcel of land described in Instrument No. 3086724 and along the west line of the parcel of land described in Docket 2072, Page 530, 140.00 feet to the north line of the 105 foot wide right of way for State Route B-40(Route 66), monumented with a 5/8 inch rebar with aluminum cap marked ARENCO LS13010;

THENCE North 71°20'15" East along the south line of the parcel of land described in Docket 2072, Page 530, and along the north right of way line of State Route B-40(Route 66), 100.50 feet to southeast corner of the parcel of land described in Docket 2072, Page 530 and to the southwest corner of the parcel of land described in Docket 1108, Page 138, monumented with a scribed X in concrete;

THENCE North 71°20'15" East, along the south line of the parcel of land described in Docket 1108, Page 138 and along the north right of way line of State Route B-40(Route 66), 108.53 feet to the southeast corner of the parcel of land described in Docket 1108, Page 138 and to the

southwest corner of the parcel of land described as Parcel 3 in Docket 1827, Page 471, monumented with a scribed X in concrete;

THENCE North 71°20'15" East, along the south line of Parcel 3 (Docket 1827, Page 471) and along the south line of the parcel of land described as Parcel 1 in Docket 1827, Page 471 and along the north right of way line of State Route B-40(Route 66), 126.70 feet to the southeast corner of Parcel 1 (Docket 1827, Page 471) and to the southwest corner of the parcel of land described as Parcel 3 in Instrument No. 3227936;

THENCE North 71°20'15" East, along the south line of Parcel 3 (Instrument No. 3227936) and along the north right of way line of State Route B-40(Route 66), 199.29 feet to the southeast corner of Parcel 3 (Instrument No. 3227936) and to the southwest corner of the parcel of land described as Parcel 2 in Instrument No. 3227936, the **TRUE POINT OF BEGINNING** of this description.

THENCE North 18°24'47" West, along the east line of Parcel 3 (Instrument No. 3227936) and along the west line of Parcel 2, 6.00 feet;

THENCE North 71°20'15" East, parallel with and 6.00 feet north of the north right of way line of State Route B-40(Route 66), 50.00 feet to the east line of Parcel 2 and to the west line of the parcel of land described in Instrument No. 3340460;

THENCE South 18°24'47" East, along the east line of Parcel 2 and along the west line of the parcel of land described in Instrument No. 3340460, 6.00 feet to the north right of way line of State Route B-40(Route 66);

THENCE South 71°20'15" West, along the south line of Parcel 2 and along the north right of way line of State Route B-40(Route 66), 50.00 feet to the **TRUE POINT OF BEGINNING** of this description.

The above described parcel of land contains 0.007 acres (300.00 sq ft), more or less. For a drawing of the parcel described above, see **Exhibit J (Drawing 2)**, which by this reference is made part of this description.

Right of Way	_
Descriptive Title	
03-09012	
City File No.	



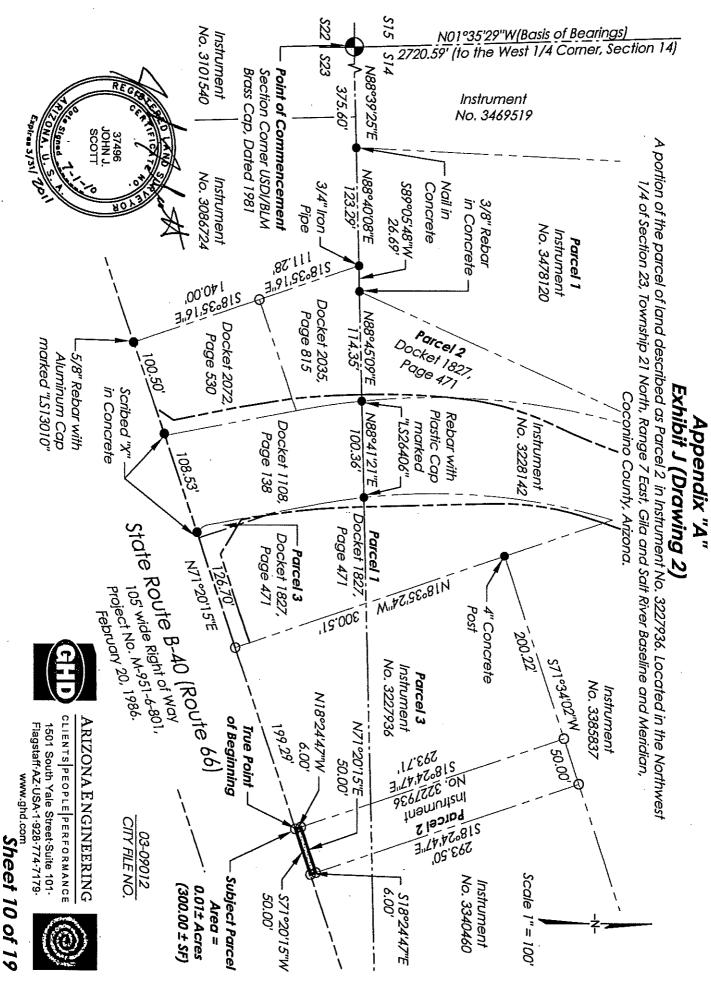


Exhibit J

(Description 3)

Following is a description of a parcel of land which is a portion of the parcel of land described in Instrument No. 3340460, of the records of the Coconino County Recorder's Office. The parcel of land is located in the northwest 1/4 of Section 23 and the southwest 1/4 of Section 14, Township 21 North, Range 7 East, Gila and Salt River Baseline and Meridian, Coconino County, Arizona. (Note: All references to recorded instruments refer to the records of the Coconino County Recorder's Office.)

The parcel of land is more particularly described by metes and bounds as follows:

COMMENCING at the northwest corner of Section 23, monumented with an USDI/BLM brass cap, dated 1981. From which point the west 1/4 corner of Section 14, monumented with a 3 inch aluminum cap, LS 26406, bears North 01°35'29" West, 2720.59 feet (Basis of Bearings for this description):

THENCE North 88°39'25" East along the north line of the northwest 1/4 of Section 23, and along the north line of the parcels of land described in Instrument No. 3101540 and Instrument No. 3086724 and along the south line of the parcel of land described in Instrument No. 3469519, 375.60 feet to the southeast corner of the parcel of land described in Instrument No. 3469519 and to the southwest corner of the parcel of land described as Parcel 1 in Instrument No. 3478120, monumented with a nail in concrete;

THENCE North 88°40'08" East along the north line of the northwest 1/4 of Section 23, and along the north line of the parcel of land described in Instrument No. 3086724 and along the south line of Parcel 1(Instrument No. 3478120), 123.29 feet to the northeast corner of the parcel of land described in Instrument No. 3086724 and to the northwest corner of the parcel of land described in Docket 2035, Page 815, monumented with a 3/4 inch iron pipe;

THENCE South 18°35'16" East along the east line of the parcel of land described in Instrument No. 3086724 and along the west line of the parcel of land described in Docket 2035, Page 815, 111.28 feet to the southwest corner of the parcel of land described in Docket 2035, Page 815 and to the northwest corner of the parcel of land described in Docket 2072. Page 530:

THENCE South 18°35'16" East along the east line of the parcel of land described in Instrument No. 3086724 and along the west line of the parcel of land described in Docket 2072, Page 530, 140.00 feet to the north line of the 105 foot wide right of way for State Route B-40(Route 66), monumented with a 5/8 inch rebar with aluminum cap marked ARENCO LS13010;

THENCE North 71°20'15" East along the north right of way line of State Route B-40(Route 66), 335.73 feet to the southeast corner of the parcel of land described as Parcel 1 in Docket 1827, Page 471 and to the southwest corner of the parcel of land described as Parcel 3 in Instrument No. 3227936;

THENCE North 71°20'15" East, along the south line of Parcel 3 (Instrument No. 3227936) and along the north right of way line of State Route B-40(Route 66), 199.29 feet to the southeast

corner of Parcel 3 (Instrument No. 3227936) and to the southwest corner of the parcel of land described as Parcel 2 in Instrument No. 3227936;

THENCE North 71°20'15" East, along the south line of Parcel 2 and along the north right of way line of State Route B-40(Route 66), 50.00 feet to the southeast corner of Parcel 2 and to the southwest corner of the parcel of land described in Instrument No. 3340460, the **TRUE POINT OF BEGINNING** of this description.

THENCE North 18°24'47" West, along the east line of Parcel 2 and along the west line of the parcel of land described in Instrument No. 3340460, 6.00 feet;

THENCE North 71°20'15" East, parallel with the north right of way line of State Route B-40(Route 66), 249.48 feet to the east line of the parcel of land described in Instrument No. 3340460 and to the west line of the parcel of land described in Docket 1947, Page 830;

THENCE South 01°32'06" East, along the east line of the parcel of land described in Instrument No. 3340460 and along the west line of the parcel of land described in Docket 1947, Page 830, 16.74 feet to the southeast corner of the parcel of land described in Instrument No. 3340460 and to the southwest corner of the parcel of land described in Docket 1947, Page 830 and to the north right of way line of State Route B-40(Route 66);

THENCE South 71°20'15" West, along the south line of the parcel of land described in Instrument No. 3340460 and along the north right of way line of State Route B-40(Route 66), 102.81 feet;

THENCE North 00°44'50" West, along the south line of the parcel of land described in Instrument No. 3340460 and along the north right of way line of State Route B-40(Route 66), 10.51 feet;

THENCE South 71°20'15" West, along the south line of the parcel of land described in Instrument No. 3340460 and along the north right of way line of State Route B-40(Route 66), 145.00 feet to the **TRUE POINT OF BEGINNING** of this description.

The above described parcel of land contains 0.057 acres (2518.79 sq ft), more or less.

For a drawing of the parcel described above, see **Exhibit J(Drawing 3)**, which by this reference is made part of this description.

Right of Way	
Descriptive Title	
03-09012	/ (f ^e (()
City File No.	
	W 8

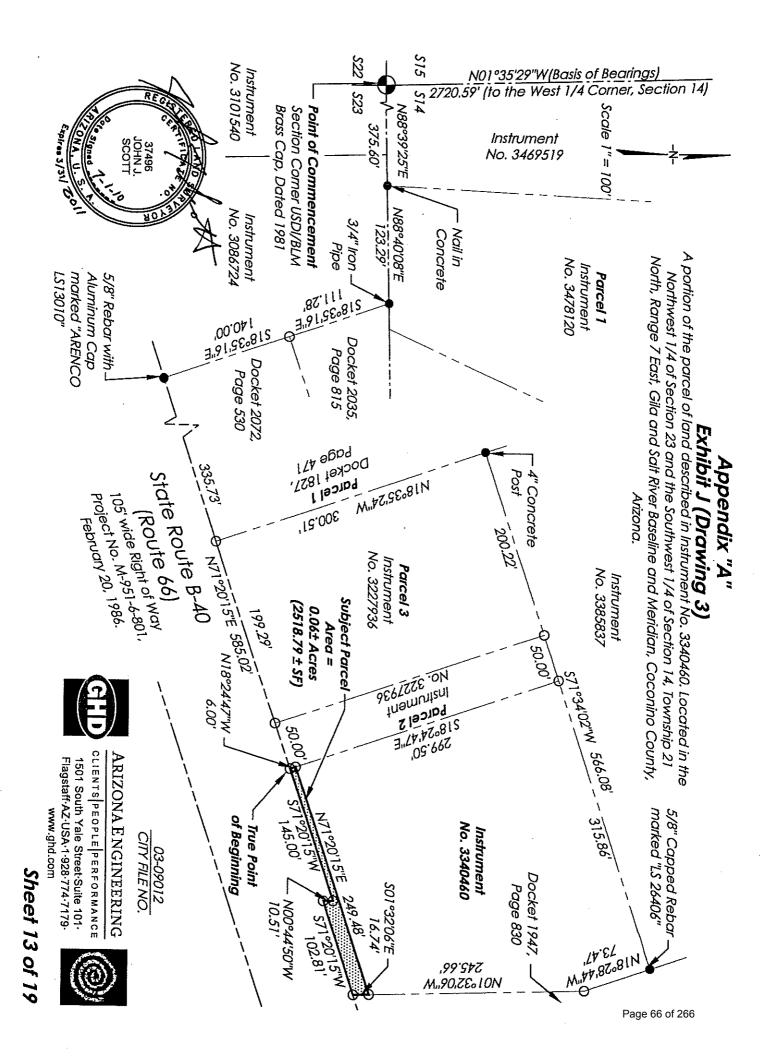


Exhibit O

(Description)

Following is a description of a parcel of land which is a portion of the parcel of land described in Docket 2072, Page 530 of the records of the Coconino County Recorder's Office. The parcel of land is located in the northwest 1/4 of Section 23, Township 21 North, Range 7 East, Gila and Salt River Baseline and Meridian, Coconino County, Arizona. (Note: All references to recorded instruments refer to the records of the Coconino County Recorder's Office.)

The parcel of land is more particularly described by metes and bounds as follows:

COMMENCING at the northwest corner of Section 23, monumented with a USDI/BLM brass cap, dated 1981. From which point the west 1/4 corner of Section 14, Township 21 North, Range 7 East monumented with a 3 inch aluminum cap, LS 26406, bears North 01°35'29" West, 2720.59 feet (Basis of Bearings for this description).

THENCE North 88°39'25" East along the north line of the northwest 1/4 of Section 23, and along the north line of the parcels of land described in Instrument No. 3101540 and Instrument No. 3086724 and along the south line of the parcel of land described in Instrument No. 3469519, 375.60 feet to the southeast corner of the parcel of land described in Instrument No. 3469519 and to the southwest corner of the parcel of land described as Parcel 1 in Instrument No. 3478120, monumented with a nail in concrete;

THENCE North 88°40'08" East along the north line of the northwest 1/4 of Section 23, and along the north line of the parcel of land described in Instrument No. 3086724 and along the south line of Parcel 1, 123.29 feet to the northeast corner of Instrument No. 3086724 and to the northwest corner of the parcel of land described in Docket 2035, Page 815, monumented with a 3/4 inch iron pipe.;

THENCE South 18°35'16" East along the east line of the parcel of land described in Instrument No.3086724 and along the west line of the parcel of land described in Docket 2035, Page 815, 111.28 feet to the southwest corner of the parcel of land described in Docket 2035, Page 815 and to the northwest corner of the parcel of land described in Docket 2072, Page 530;

THENCE South 18°35'16" East along the east line of the parcel of land described in Instrument No. 3086724 and along the west line of the parcel of land described in Docket 2072, Page 530, 140.00 feet to the north line of the 105 foot wide right of way for State Route B-40(Route 66), monumented with a 5/8 inch rebar with aluminum cap marked ARENCO LS13010;

THENCE North 71°20'15" East along the south line of the parcel of land described in Docket 2072, Page 530, and along the north right of way line of State Route B-40(Route 66), 71.93 feet to the **TRUE POINT OF BEGINNING** of this description:

THENCE North 34°47'09" East, 22.89 feet;

THENCE North 55°11'08" East, 15.37 feet to the east line of the parcel of land described in Docket 2072, Page 530 and to the west line of the parcel of land described in Docket 1108, Page 138;

THENCE South 10°37'17" East along the east line of the parcel of land described in Docket 2072, Page 530 and along the west line of the parcel of land described in Docket 1108, Page 138, 12.23 feet to a non-tangent curve whose radius point bears South 89°35'31" West, monumented with a scribed X in concrete;

THENCE southerly along the east line of the parcel of land described in Docket 2072, Page 530 and along the west line of the parcel of land described in Docket 1108, Page 138, along a curve to the right having a radius of 23.00 feet and a central angle of 16°09'27", an arc distance of 6.49 feet (chord bearing South 07°40'15" West, chord distance 6.46 feet) to the southeast corner of the parcel of land described in Docket 2072, Page 530 and to the southwest corner of the parcel of land described in Docket 1108, Page 138, and to the north right of way line of State Route B-40(Route 66), monumented with a scribed X in concrete;

THENCE South 71°20'15" West along the south line of the parcel of land described in Docket 2072, Page 530 and along the north right of way line of State Route B-40(Route 66), 28.57 feet to the **TRUE POINT OF BEGINNING** of this description.

The above described parcel of land contains 0.01 acres (330.50 sq ft), more or less.

For a drawing of the parcel described above, see **Exhibit O (Drawing)**, which by this reference is made part of this description.

Right of Way	
Descriptive Title	
03-09012	
City File No.	



Appendix "A" Exhibit O (Drawing) NO1°35'29"W(Basis of Bearings A portion of the parcel of land described in Docket 2072, Page 530. Located in to the West 1/4 Corner, the Northwest 1/4 of Section 23, Township 21 North, Range 7 East, Gila and Salt River Baseline and Meridian, Coconino County, Arizona. ection 14, Parcel 1 Parcel 2 Instrument Docket 1827. Instrument No. 3478120 Page 471 No. 3228142 3/8" Rebar in Concrete Rebar with Plastic N89°05'48"E Cap marked "LS26406" S15 S14 26.69' N88°39'25"E N88°40'08"E N88°45'09"E 114.35' 123.29' 375.60 **Proposed West** S22 S23 3/4" Iron Nail in Right of Way Pipe Concrete Docket 2035, Ponderosa Page 815 Point of Commencement Parkway Section Corner USDI/BLM Brass Cap, Dated 1981 N71°19'04"E Docket 1108. Page 138 108.98 \$10°37'17"E 123.35' Instrument Instrument No. 3101540 No. 3086724 Subject Parcel Docket 2072, Area = 0.01± Acres Page 530 $(330.5 \pm SF)$ N55°11'08"E 15.37' S10°37'17"E Scale 1" = 60' N34°47'09"E , 22.89' 5/8" Rebar with . Scribed "X" N71°20'15"E Aluminum Cap marked "LS13010" in Concrete RADIAL BEARING TABLE Radius=23.00 True Point RAD1 S89°35'31"W State Route B-40 (Route 66) Delta=16°09'27" of Beginning Length=6.49 S71°20'15"W 28.57 Project No. M-951-6-801, February 20, 1986. 03-09012 CITY FILE NO. JOHN J. ARIZONA ENGINEERING CLIENTS PEOPLE PERFORMANCE 1501 South Yale Street-Suite 101-Expires 3/31/ Flagstaff-AZ-USA-1-928-774-7179-

Sheetgal 6 of 619

www.ghd.com

Exhibit W

(Description)

Following is a description of a parcel of land which is a portion of the parcel of land described in Docket 1108, Page 138 of the records of the Coconino County Recorder's Office. The parcel of land is located in the northwest 1/4 of Section 23, Township 21 North, Range 7 East, Gila and Salt River Baseline and Meridian, Coconino County, Arizona. (Note: All references to recorded instruments refer to the records of the Coconino County Recorder's Office.)

The parcel of land is more particularly described by metes and bounds as follows:

COMMENCING at the northwest corner of Section 23, monumented with an USDI/BLM brass cap, dated 1981. From which point the west 1/4 corner of Section 14, Township 21 North, Range 7 East, monumented with a 3 inch aluminum cap, LS 26406, bears North 01°35'29" West, 2720.59 feet (Basis of Bearings for this description):

THENCE North 88°39'25" East along the north line of the northwest 1/4 of Section 23, and along the north line of the parcels of land described in Instrument No. 3101540 and Instrument No. 3086724 and along the south line of the parcel of land described in Instrument No. 3469519, 375.60 feet to the southeast corner of the parcel of land described in Instrument No. 3469519 and to the southwest corner of the parcel of land described as Parcel 1 in Instrument No. 3478120, monumented with a nail in concrete;

THENCE North 88°40'08" East along the north line of the northwest 1/4 of Section 23, and along the north line of the parcel of land described in Instrument No. 3086724 and along the south line of Parcel 1(Instrument No. 3478120), 123.29 feet to the northeast corner of Instrument No. 3086724 and to the northwest corner of the parcel of land described in Docket 2035, Page 815, monumented with a 3/4 inch iron pipe;

THENCE South 18°35'16" East along the east line of the parcel of land described in Instrument No. 3086724 and along the west line of the parcel of land described in Docket 2035, Page 815, 111.28 feet to the southwest corner of the parcel of land described in Docket 2035, Page 815 and to the northwest corner of the parcel of land described in Docket 2072, Page 530;

THENCE South 18°35'16" East along the east line of the parcel of land described in Instrument No. 3086724 and along the west line of the parcel of land described in Docket 2072, Page 530, 140.00 feet to the north line of the 105 foot wide right of way for State Route B-40(Route 66), monumented with a 5/8 inch rebar with aluminum cap marked ARENCO LS13010;

THENCE North 71°20'15" East along the south line of the parcel of land described in Docket 2072, Page 530, and along the north right of way line of State Route B-40(Route 66), 100.50 feet to southeast corner of the parcel of land described in Docket 2072, Page 530 and to the southwest corner of the parcel of land described in Docket 1108, Page 138 and to a non-tangent curve whose radius point bears North 74°15'02" West, monumented with a scribed X in concrete, the **TRUE POINT OF BEGINNING** of this description:

THENCE northerly along the east line of the parcel of land described in Docket 2072, Page 530 and along the west line of the parcel of land described in Docket 1108, Page 138, along a curve

to the left having a radius of 23.00 feet and a central angle of $16^{\circ}09'27''$, an arc distance of 6.49 feet (chord bearing North $07^{\circ}40'15''$ East, chord distance 6.46 feet), monumented with a scribed X in concrete;

THENCE North 10°37'17" West along the east line of the parcel of land described in Docket 2072, Page 530 and along the west line of the parcel of land described in Docket 1108, Page 138, 12.23 feet;

THENCE North 55°11'08" East, 109.63 feet to the east line of the parcel of land described n Docket 1108, Page 138 and to the west line of the parcel of land described as Parcel 3 in Docket 1827, Page 471;

THENCE South 10°37'17" East along the east line of the parcel of land described in Docket 1108, Page 138 and to the west line of Parcel 3(Docket 1827, Page 471), 36.64 feet to a non-tangent curve whose radius point bears North 70°05'11" East, monumented with a scribed X in concrete;

THENCE southeasterly along the east line of the parcel of land described in Docket 1108, Page 138 and along the west line of Parcel 3(Docket 1827, Page 471), along a curve to the left having a radius of 23.00 feet and a central angle of 32°03'44", an arc distance of 12.87 feet (chord bearing South 35°56'40" East, chord distance 12.70 feet) to the southwest corner of Parcel 3(Docket 1827, Page 471) and to the southeast corner of the parcel of land described in Docket 1108, Page 138 and to the north right of way line of State Route B-40(Route 66), monumented with a scribed X in concrete;

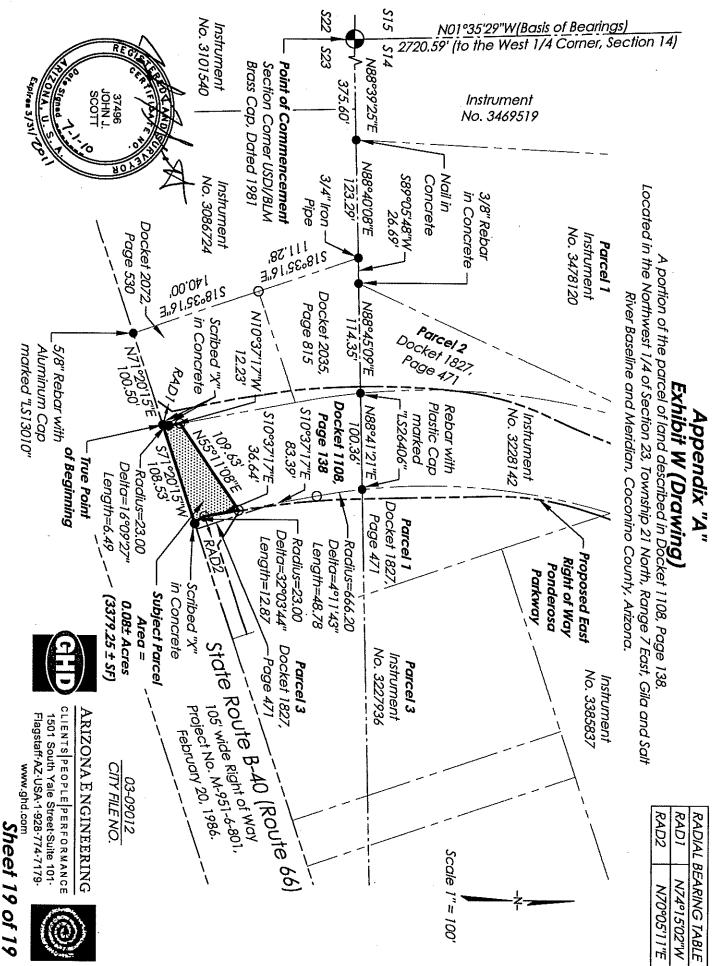
THENCE South 71°20'15" West along the south line of the parcel of land described in Docket 1108, Page 138 and along the north right of way line of State Route B-40(Route 66), 108.53 feet to the **TRUE POINT OF BEGINNING** of this description.

The above described parcel of land contains 0.08 acres (3379.25 sq ft), more or less.

For a drawing of the parcel described above, see **Exhibit W (Drawing)**, which by this reference is made part of this description.

Right of Way	
Descriptive Title	
03-09012	
City File No.	





Page 72 of 266

RES. NO. 2013-06-A-024

PROJECT: S 303-A-700 / 303L MA 025 H5946 01R

HIGHWAY: BOB STUMP MEMORIAL PARKWAY SECTION: Happy Valley Rd. - I-17 ROUTE NO.: State Route 303 Loop

ENG. DIST.: Phoenix
COUNTY: Maricopa

REPORT AND RECOMMENDATION

TO THE HONORABLE ARIZONA TRANSPORTATION BOARD:

The Intermodal Transportation Division has made a thorough investigation concerning the establishment of new right of way as a state route and state highway for the improvement of State Route 303 Loop within the above referenced project.

The existing alignment was previously established by the Arizona Transportation Board by Resolution 85-08-A-59 dated August 16, 1985, as a state route and designated State Route 517; Arizona Transportation Board Resolution 87-11-A-105 dated December 18, 1987, redesignated State Route 517 as State Route 303 Loop; Resolution 2007-01-A-006 dated January 19, 2007, refined the State Route Plan and authorized Advance Acquisition; Resolution 2008-12-A-063, dated December 19, 2008, established additional right of way for improvements thereof.

New right of way is now needed for improvements to accommodate increased traffic capacity for the convenience and safety for the traveling public. Accordingly, it is necessary to establish and acquire the new right of way as a state route and state highway, and that access be controlled as necessary for this improvement project.

RES. NO. 2013-06-A-024

PROJECT: S 303-A-700 / 303L MA 025 H5946 01R

HIGHWAY: BOB STUMP MEMORIAL PARKWAY SECTION: Happy Valley Rd. - I-17 ROUTE NO.: State Route 303 Loop

ENG. DIST.: Phoenix COUNTY: Maricopa

The new right of way to be established as a state route and state highway and acquired for this improvement, to include access control as necessary, is depicted in Appendix "A" and delineated on maps and plans on file in the office of the State Engineer, Intermodal Transportation Division, Phoenix, Arizona, entitled "30% Design Plans, dated April 16, 2012, BOB STUMP MEMORIAL PARKWAY".

In the interest of public safety, necessity and convenience, I recommend that the new right of way depicted in Appendix "A" be established as a state route and state highway, and that access is controlled.

I recommend the acquisition of the new right of way, pursuant to Arizona Revised Statutes Sections 28-7092 and 28-7094, as an estate in fee, or such other interest as is required, including advance, future and early acquisition, access rights, exchanges or donations, including material for construction, haul roads and various easements necessary for or incidental to the improvements, as delineated on said maps and plans.

I further recommend the immediate establishment of existing county, town and city roadways into the state highway system as a controlled access state route and state highway which are necessary for or incidental to the improvement as delineated on said maps and plans, to be effective upon signing of this recommendation. This Resolution is considered the conveying document for such existing county, town and city roadways and no further conveyance is legally required.

RES. NO. 2013-06-A-024

PROJECT: S 303-A-700 / 303L MA 025 H5946 01R

HIGHWAY: BOB STUMP MEMORIAL PARKWAY SECTION: Happy Valley Rd. - I-17 ROUTE NO.: State Route 303 Loop

ENG. DIST.: Phoenix COUNTY: Maricopa

Pursuant to Arizona Revised Statutes Section 28-7046, I recommend the adoption of a resolution making this recommendation effective.

Respectfully submitted,

ARIZONA DEPARTMENT OF TRANSPORTATION 205 South 17th Avenue R/W Titles Section, MD 612E Phoenix, AZ 85007-3213

June 14, 2013

RES. NO. 2013-06-A-024

PROJECT: S 303-A-700 / 303L MA 025 H5946 01R

HIGHWAY: BOB STUMP MEMORIAL PARKWAY SECTION: Happy Valley Rd. - I-17 ROUTE NO.: State Route 303 Loop

ENG. DIST.: Phoenix COUNTY: Maricopa

RESOLUTION OF ESTABLISHMENT

JOHN S. HALIKOWSKI, Director of the Arizona Department of Transportation, on June 14, 2013, presented and filed with this Transportation Board his written report under Arizona Revised Statutes Section 28-7046, recommending the establishment and acquisition of new right of way as a state route and state highway for the improvement of State Route 303 Loop, as set forth in the above referenced project.

The new right of way to be established as a state route and state highway and acquired for this improvement, to include access control as necessary, is depicted in Appendix "A" and delineated on maps and plans on file in the office of the State Engineer, Intermodal Transportation Division, Phoenix, Arizona, entitled "30% Design Plans, dated April 16, 2012, BOB STUMP MEMORIAL PARKWAY".

WHEREAS establishment as a state route and state highway, and acquisition of the new right of way as an estate in fee, or such other interest as required, is necessary for this improvement, with authorization pursuant to Arizona Revised Statutes Sections 28-7092 and 28-7094 to include advance, future and early acquisition, access control, exchanges, donations and material for construction, haul roads and various easements in any property necessary for or incidental to the improvements, as delineated on said maps and plans; and

RES. NO. 2013-06-A-024

PROJECT: S 303-A-700 / 303L MA 025 H5946 01R

HIGHWAY: BOB STUMP MEMORIAL PARKWAY
SECTION: Happy Valley Rd. - I-17
ROUTE NO.: State Route 303 Loop

ENG. DIST.: Phoenix COUNTY: Maricopa

WHEREAS because of these premises, this Board finds public safety, necessity and convenience require the recommended establishment and acquisition of the new right of way as a state route and state highway needed for this improvement and that access to the highway be controlled as delineated on the maps and plans; and

WHEREAS the existing county, town or city roadways as delineated on said maps and plans are hereby established as a state route and state highway by this Resolution action and that no further conveying document is required; therefore, be it

RESOLVED that the recommendation of the Director is adopted and made part of this resolution; be it further

RESOLVED that the right of way depicted in Appendix "A" is hereby designated a state route and state highway, to include any existing county, town or city roadways, and that ingress and egress to and from the highway and to and from abutting, adjacent, or other lands be denied, controlled or regulated as delineated on said maps and plans. Where no access is shown, none will be allowed to exist; be it further

RESOLVED that the Director is hereby authorized to acquire by lawful means, pursuant to Arizona Revised Statutes Sections 28-7092 and 28-7094, an estate in fee, or such other interest as is required, to include advance, future and early acquisition, access rights, exchanges or donations, including material for construction, haul roads, and various easements in any property necessary for or incidental to the improvements, as delineated on said maps and plans; be it further

RES. NO. 2013-06-A-024

PROJECT: S 303-A-700 / 303L MA 025 H5946 01R

HIGHWAY: BOB STUMP MEMORIAL PARKWAY
SECTION: Happy Valley Rd. - I-17
ROUTE NO.: State Route 303 Loop

ENG. DIST.: Phoenix COUNTY: Maricopa

RESOLVED that written notice be provided to the County Board of Supervisors in accordance with Arizona Revised Statute 28-7043, and to the affected governmental jurisdictions for whose local existing roadways are being immediately established as a state route and state highway herein; be it further

RESOLVED that the Director secure an appraisal of the property to be acquired, including access rights, and that necessary parties be compensated - with the exception of any existing county, town or city roadways being immediately established herein as a state route and state highway. Upon failure to acquire said lands by other lawful means, the Director is authorized to initiate condemnation proceedings.

RES. NO. 2013-06-A-024

PROJECT: S 303-A-700 / 303L MA 025 H5946 01R

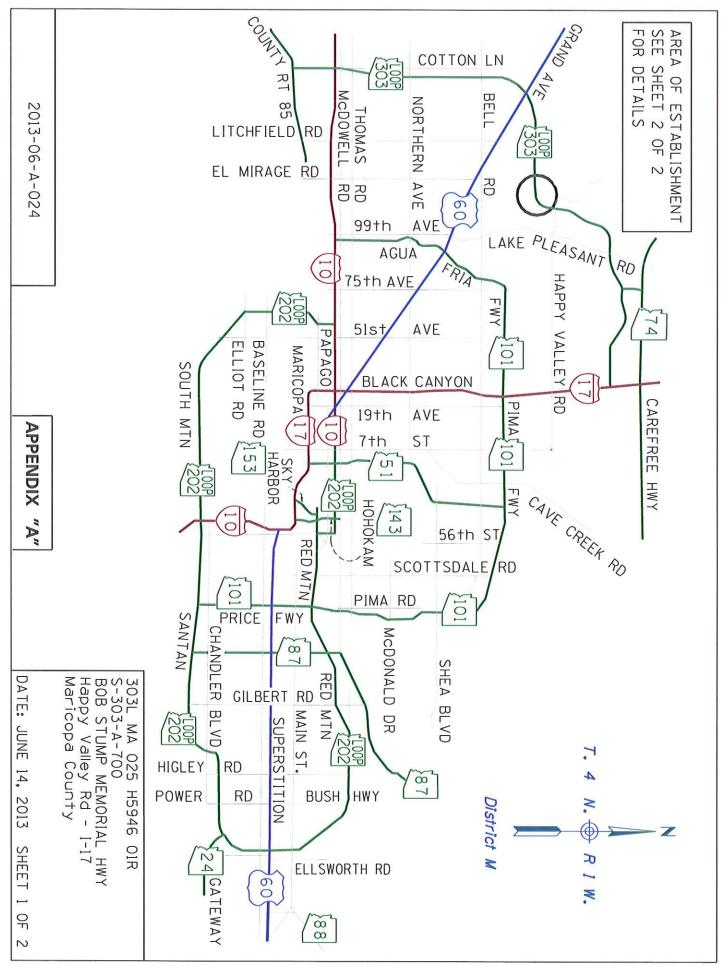
HIGHWAY: BOB STUMP MEMORIAL PARKWAY
SECTION: Happy Valley Rd. - I-17
ROUTE NO.: State Route 303 Loop

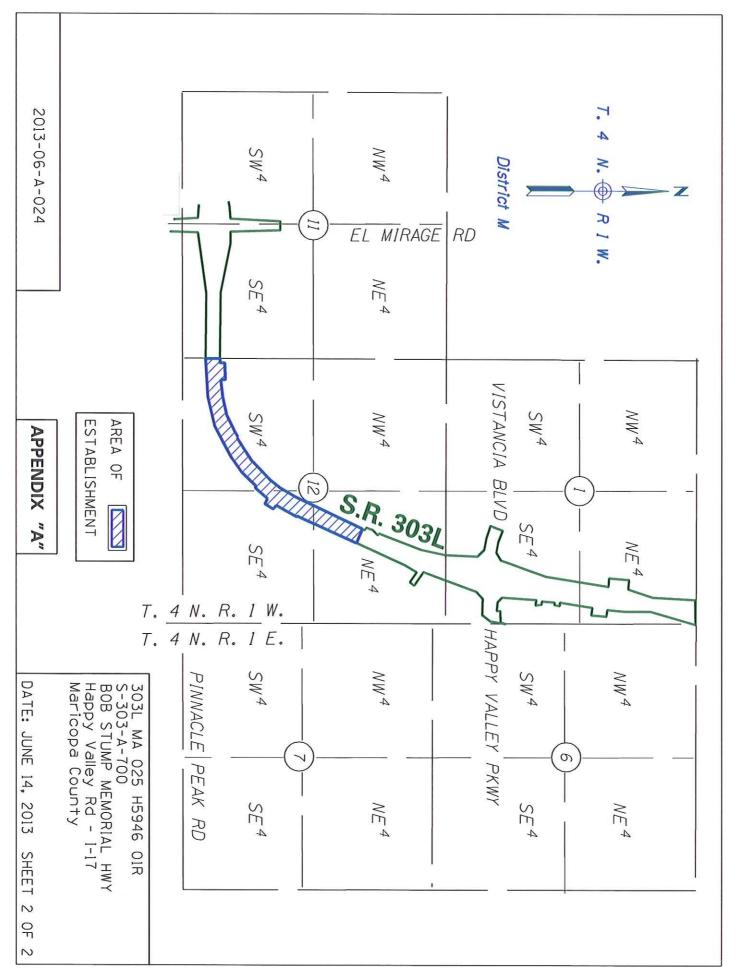
ENG. DIST.: Phoenix COUNTY: Maricopa

CERTIFICATION

I, JOHN S. HALIKOWSKI, Director of the Arizona Department of Transportation, do hereby certify that the foregoing is a true and correct copy from the minutes of the Transportation Board made in official session on June 14, 2013.

IN WITNESS WHEREOF I have hereunto set my hand and the official seal of the Transportation Board on June 14, 2013.





RES. NO. 2013-06-A-025

PROJECT: 010 PM 252 H6241 01R HIGHWAY: CASA GRANDE - TUCSON

SECTION: Ruthrauff Rd. - Prince Rd.

ROUTE NO.: Interstate Route 10

ENG. DIST.: Tucson COUNTY: Pima

REPORT AND RECOMMENDATION

TO THE HONORABLE ARIZONA TRANSPORTATION BOARD:

The Intermodal Transportation Division has made a thorough investigation concerning the establishment of new right of way as a state route and state highway for the improvement of Interstate Route 10 within the above referenced project.

The existing alignment was previously established as a controlled access state route and state highway by Arizona Highway Commission Resolution 62-7, dated July 14, 1961. Thereafter, Arizona Transportation Board Resolution 09-08-A-65, dated August 17, 1990, established a state route plan for widening improvements; Resolution 90-12-A-89, dated December 21, 1990, established a refined state route plan for said widening improvements; Resolution 2010-05-A-041, dated May 21, 2010, established right away as a state highway for traffic interchange improvements; and Resolution 2010-12-A-089, dated December 17, 2010, established additional right of way for improvements thereof.

New right of way is now needed to increase safety for tractortrailer equipment movement. Accordingly, it is necessary to establish and acquire the new right of way as a state route and state highway for this improvement project.

RES. NO. 2013-06-A-025

PROJECT: 010 PM 252 H6241 01R HIGHWAY: CASA GRANDE - TUCSON

SECTION: Ruthrauff Rd. - Prince Rd.

ROUTE NO.: Interstate Route 10

ENG. DIST.: Tucson COUNTY: Pima

The new right of way to be established and acquired as a state route and state highway for necessary improvements is depicted in Appendix "A" and delineated on maps and plans on file in the office of the State Engineer, Intermodal Transportation Division, Phoenix, Arizona, entitled "Right of Way Plans of the CASA GRANDE - TUCSON HIGHWAY, Ruthrauff Rd. - Prince Rd., Project 010 PM 252 H6241 01R".

In the interest of public safety, necessity and convenience, I recommend that the new right of way depicted in Appendix "A" be established as a state route and state highway.

I recommend the acquisition of the new right of way, pursuant to Arizona Revised Statutes Sections 28-7092 and 28-7094, an estate in fee, or such other interest as required, to include advance, future and early acquisition, exchanges, donations or such other interest as is required, including material for construction, haul roads and various easements necessary for or incidental to the improvements as delineated on said maps and plans.

I further recommend the immediate establishment of existing county, town and city roadways into the state highway system as a state route and state highway which are necessary for or incidental to the improvement as delineated on said maps and plans, to be effective upon signing of this recommendation. This Resolution is considered the conveying document for such existing county, town and city roadways and no further conveyance is legally required.

RES. NO. 2013-06-A-025

PROJECT: 010 PM 252 H6241 01R HIGHWAY: CASA GRANDE - TUCSON

SECTION: Ruthrauff Rd. - Prince Rd.

ROUTE NO.: Interstate Route 10

ENG. DIST.: Tucson COUNTY: Pima

Pursuant to Arizona Revised Statutes Section 28-7046, I recommend the adoption of a resolution making this recommendation effective.

Respectfully submitted,

ARIZONA DEPARTMENT OF TRANSPORTATION 205 South 17th Avenue R/W Titles Section, MD 612E Phoenix, AZ 85007-3213

June 14, 2013

RES. NO. 2013-06-A-025

PROJECT: 010 PM 252 H6241 01R HIGHWAY: CASA GRANDE - TUCSON

SECTION: Ruthrauff Rd. - Prince Rd.

ROUTE NO.: Interstate Route 10

ENG. DIST.: Tucson COUNTY: Pima

RESOLUTION OF ESTABLISHMENT

JOHN S. HALIKOWSKI, Director of the Arizona Department of Transportation, on June 14, 2013 presented and filed with this Transportation Board his written report under Arizona Revised Statutes Section 28-7046, recommending the establishment and acquisition of new right of way as a state route and state highway for the improvement of Interstate Route 10, as set forth in the above referenced project.

The new right of way to be established as a state route and state highway and acquired for this improvement is depicted in Appendix "A" and delineated on maps and plans on file in the office of the State Engineer, Intermodal Transportation Division, Phoenix, Arizona, entitled "Right of Way Plans of the CASA GRANDE - TUCSON HIGHWAY, Ruthrauff Rd. - Prince Rd., Project 010 PM 252 H6241 01R".

WHEREAS establishment as a state route and state highway, and acquisition of the new right of way as an estate in fee, or such other interest as required, is necessary for this improvement, with authorization pursuant to Arizona Revised Statutes Sections 28-7092 and 28-7094, to include advance, future and early acquisition, exchanges and donations, including material for construction, haul roads and various easements in any property necessary for or incidental to the improvements as delineated on said maps and plans; and

WHEREAS because of these premises, this Board finds public safety, necessity and convenience require the recommended establishment and acquisition of the new right of way as a state route and state highway needed for this improvement; and

RES. NO. 2013-06-A-025

PROJECT: 010 PM 252 H6241 01R HIGHWAY: CASA GRANDE - TUCSON

SECTION: Ruthrauff Rd. - Prince Rd.

ROUTE NO.: Interstate Route 10

ENG. DIST.: Tucson COUNTY: Pima

WHEREAS the existing county, town or city roadways as delineated on said maps and plans are hereby established as a state route and state highway by this Resolution action and that no further conveying document is required; therefore, be it

RESOLVED that the recommendation of the Director is adopted and made part of this resolution; be it further

RESOLVED that the right of way depicted in Appendix "A" is hereby designated a state route and state highway, to include any existing county, town or city roadways necessary for or incidental to the improvements as delineated on said maps and plans; be it further

RESOLVED that the Director is hereby authorized to acquire by lawful means, pursuant to Arizona Revised Statutes Sections 28-7092 and 28-7094, an estate in fee, or such other interest as required, to include advance, future and early acquisition, exchanges and donations, including material for construction, haul roads and various easements in any property necessary for or incidental to the improvements as delineated on said maps and plans; be it further

RESOLVED that written notice be provided to the County Board of Supervisors in accordance with Arizona Revised Statute 28-7043, and to the affected governmental jurisdictions for whose local existing roadways are being immediately established as a state route and state highway herein; be it further

RES. NO. 2013-06-A-025

PROJECT: 010 PM 252 H6241 01R HIGHWAY: CASA GRANDE - TUCSON

SECTION: Ruthrauff Rd. - Prince Rd.

ROUTE NO.: Interstate Route 10

ENG. DIST.: Tucson COUNTY: Pima

RESOLVED that the Director secure an appraisal of the property to be acquired and that necessary parties be compensated - with the exception of any existing county, town or city roadways being immediately established herein as a state route and state highway. Upon failure to acquire said lands by other lawful means, the Director is authorized to initiate condemnation proceedings.

RES. NO.

2013-06-A-025

PROJECT: HIGHWAY:

010 PM 252 H6241 01R CASA GRANDE - TUCSON

SECTION:

Ruthrauff Rd. - Prince Rd.

ROUTE NO.:

Interstate Route 10

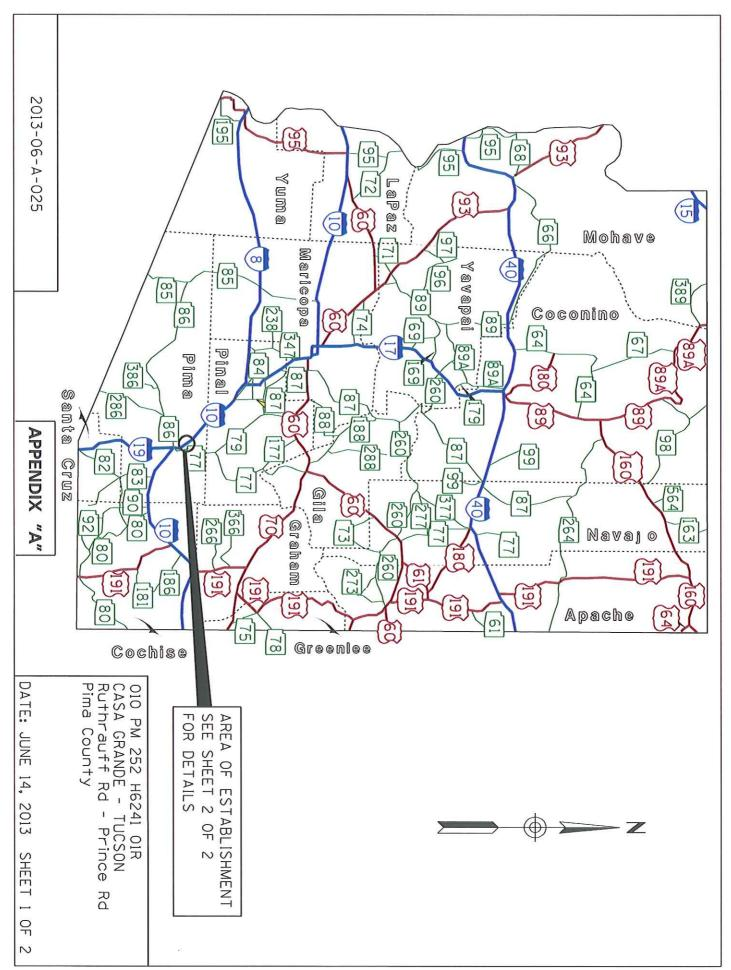
ENG. DIST.: COUNTY:

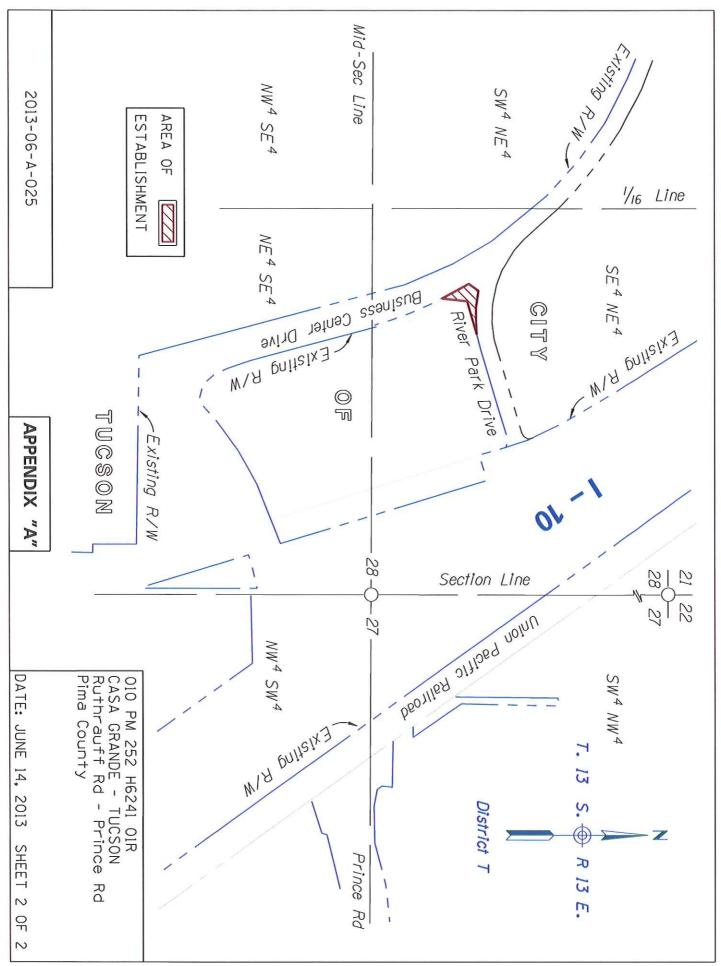
Tucson Pima

CERTIFICATION

I, JOHN S. HALIKOWSKI, Director of the Arizona Department of Transportation, do hereby certify that the foregoing is a true and correct copy from the minutes of the Transportation Board made in official session on June 14, 2013

IN WITNESS WHEREOF, I have hereunto set my hand and the official seal of the Transportation Board on June 14, 2013.





Page 90 of 266

RES. NO. 2013-06-A-026

PROJECT: 101-A(203) / 101L MA 000 H7267 01R

HIGHWAY: AGUA FRIA FREEWAY

SECTION: S.R. 101L at 99th Avenue, I-10 to M.C. 85

ROUTE NO.: State Route 101 Loop

ENG. DIST.: Phoenix COUNTY: Maricopa DISPOSAL: D-M-437

REPORT AND RECOMMENDATION

TO THE HONORABLE ARIZONA TRANSPORTATION BOARD:

The Intermodal Transportation Division has made a thorough investigation concerning the abandonment of right of way along 99th Avenue acquired for State Route 101L within the above referenced project.

The right of way to be abandoned was previously established as a state route and state highway, and designated Interstate 10 Temporary Connection by Arizona State Transportation Board Resolution 83-14-A-63, dated October 21, 1983; and thereafter abandoned as such by Resolution 85-08-A-55, dated August 16, Resolution 84-11-A-73, dated November 16, 1984, adopted and approved the Outer Loop State Route Plan, with advance acquisition authority, and established it as State Route 417; subsequently, Resolution 87-11-A-105, dated December 18, 1987, redesignated State Routes 117, 218, 220, and 417 as State Route 101 Loop; and thereafter, a corridor of refined State Route Plan for the location of the future access controlled state highway was established by Resolution 88-10-A-92, dated October 21, 1988. additional portion of the State Route Preliminary Transportation Corridor of the Agua Fria Freeway, State Route 101 Loop was established as a state highway by Resolution 98-06-A-021, dated June 19, 1998; and later, additional portions were established as a state route and state highway by Resolution dated July 17, 2009, thereafter amended by 2009-07-A-041, Resolution 2010-04-A-032, dated April 16, 2010, and amended by Resolution 2011-01-A-005, dated January 21, 2011.

RES. NO. 2013-06-A-026

PROJECT: 101-A(203) / 101L MA 000 H7267 01R

HIGHWAY: AGUA FRIA FREEWAY

SECTION: S.R. 101L at 99th Avenue, I-10 to M.C. 85

ROUTE NO.: State Route 101 Loop

ENG. DIST.: Phoenix COUNTY: Maricopa DISPOSAL: D-M-437

The right of way is no longer needed for state transportation purposes. The Cities of Avondale and Tolleson have agreed to accept jurisdiction, ownership and maintenance of the right of way, in accordance with Intergovernmental Agreement No. 09-147, dated February 09, 2010. Accordingly, I recommend that the State's interest in the right of way be abandoned.

The right of way to be abandoned is delineated on the maps and plans on file in the office of the State Engineer, Intermodal Transportation Division, Phoenix, Arizona, entitled: "Right of Way Plans of the AGUA FRIA FREEWAY, S.R. 101L at 99th Avenue, I-10 to M.C. 85, Project 101-A(203) / 101L MA 000 H7267 01R", and lies between the engineering stations shown in Appendix "A" attached hereto.

I further recommend that the right of way depicted in Appendix "A" be removed from the State Highway System and abandoned to the Cities of Avondale and Tolleson, in accordance with Intergovernmental Agreement No. 09-147, dated February 09, 2010, and as provided in Arizona Revised Statutes Sections 28-7207 and 28-7209;

RES. NO. 2013-06-A-026

PROJECT: 101-A(203) / 101L MA 000 H7267 01R

HIGHWAY: AGUA FRIA FREEWAY

SECTION: S.R. 101L at 99th Avenue, I-10 to M.C. 85

ROUTE NO.: State Route 101 Loop

ENG. DIST.: Phoenix COUNTY: Maricopa DISPOSAL: D-M-437

Pursuant to Arizona Revised Statutes Section 28-7046, I recommend that the Transportation Board adopt a resolution making this recommendation effective.

Respectfully submitted,

ARIZONA DEPARTMENT OF TRANSPORTATION 205 South 17th Avenue R/W Titles Section, MD 612E Phoenix, AZ 85007-3213

June 14, 2013

RES. NO. 2013-06-A-026

PROJECT: 101-A(203) / 101L MA 000 H7267 01R

HIGHWAY: AGUA FRIA FREEWAY

SECTION: S.R. 101L at 99th Avenue, I-10 to M.C. 85

ROUTE NO.: State Route 101 Loop

ENG. DIST.: Phoenix COUNTY: Maricopa DISPOSAL: D-M-437

RESOLUTION OF ABANDONMENT

JOHN S. HALIKOWSKI, Director of the Arizona Department of Transportation, on June 14, 2013, presented and filed with this Transportation Board his written report under Arizona Revised Statutes Section 28-7046, recommending the abandonment of certain right of way along 99th Avenue to the Cities of Avondale and Tolleson within the above referenced project.

The right of way to be abandoned is delineated on maps and plans on file in the office of the State Engineer, Intermodal Transportation Division, Phoenix, Arizona, entitled: "Right of Way Plans of the AGUA FRIA FREEWAY, S.R. 101L at 99th Avenue, I-10 to M.C. 85, Project 101-A(203) / 101L MA 000 H7267 01R", and lies between the engineering stations shown in Appendix "A" attached hereto.

WHEREAS said right of way is no longer needed for state transportation purposes; and

WHEREAS the Cities of Avondale and Tolleson have agreed to accept jurisdiction, ownership and maintenance of the right of way, in accordance with Intergovernmental Agreement No. 09-147, dated February 09, 2010; and

WHEREAS this Board finds that public safety, necessity and convenience will be served by accepting the Director's report; therefore, be it

RES. NO. 2013-06-A-026

PROJECT: 101-A(203) / 101L MA 000 H7267 01R

HIGHWAY: AGUA FRIA FREEWAY

SECTION: S.R. 101L at 99th Avenue, I-10 to M.C. 85

ROUTE NO.: State Route 101 Loop

ENG. DIST.: Phoenix COUNTY: Maricopa DISPOSAL: D-M-437

RESOLVED that the recommendation of the Director is adopted and made part of this resolution; be it further

RESOLVED that the right of way depicted in Appendix "A" is hereby removed from the State Highway System and abandoned to the Cities of Avondale and Tolleson, in accordance with Intergovernmental Agreement No. 09-147, dated February 09, 2010, and as provided in Arizona Revised Statutes Sections 28-7207 and 28-7209; be it further

RESOLVED that the Director provide written notice to the Cities of Avondale and Tolleson, evidencing the abandonment of the State's interest.

RES. NO. 2013-06-A-026

PROJECT: 101-A(203) / 101L MA 000 H7267 01R

HIGHWAY: AGUA FRIA FREEWAY

SECTION: S.R. 101L at 99th Avenue, I-10 to M.C. 85

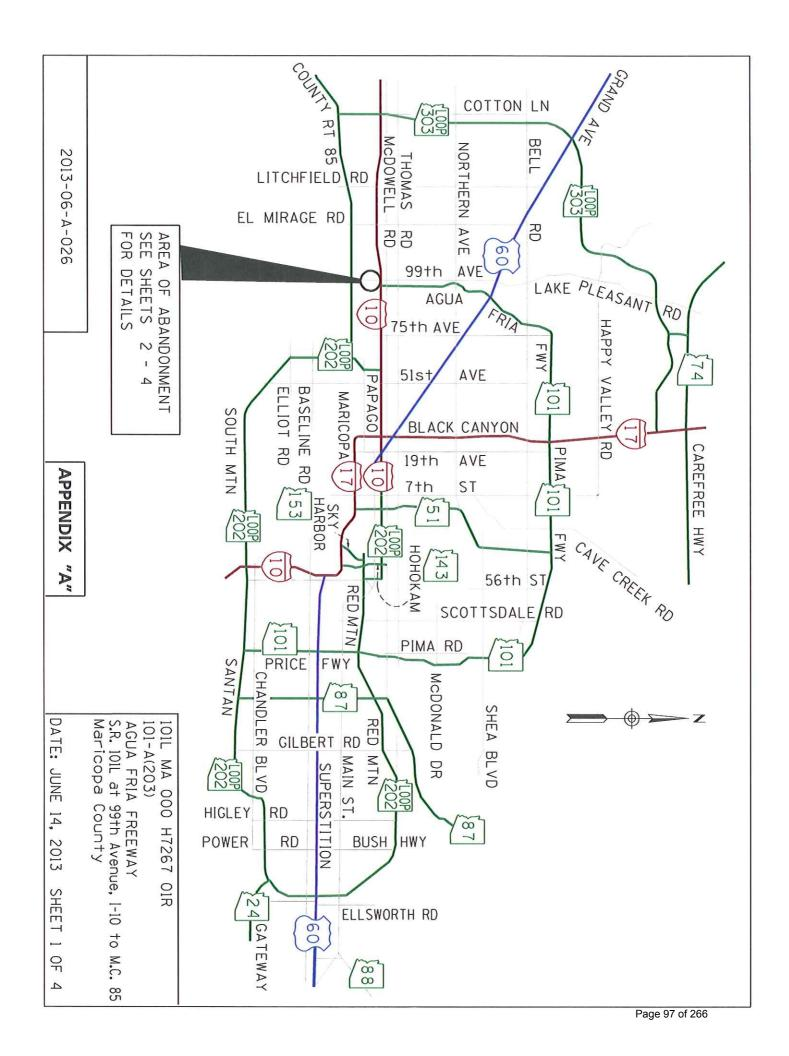
ROUTE NO.: State Route 101 Loop

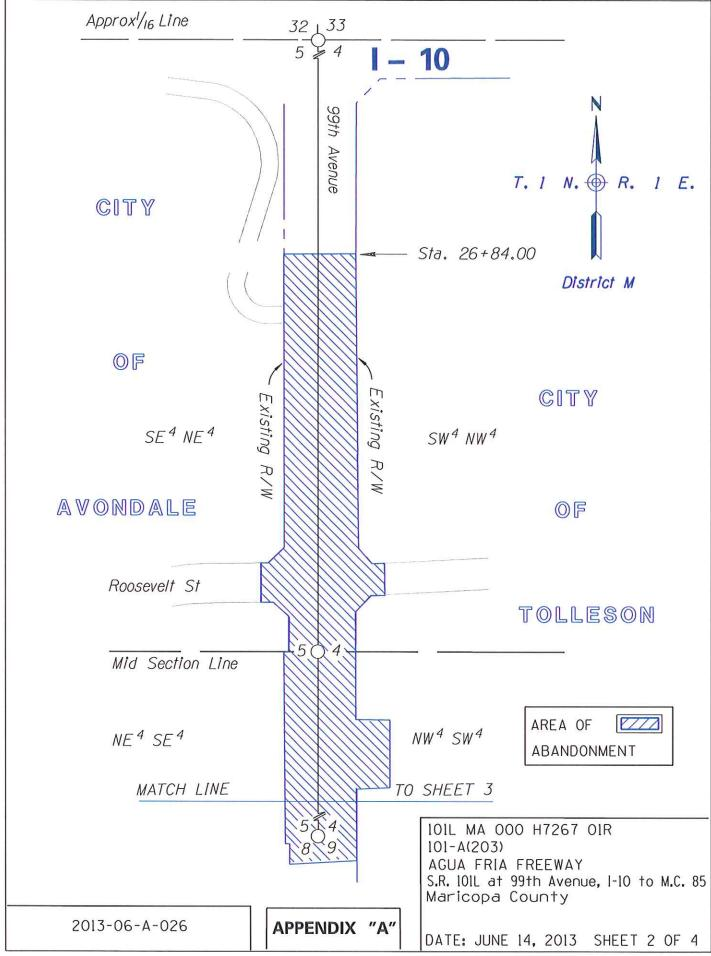
ENG. DIST.: Phoenix COUNTY: Maricopa DISPOSAL: D-M-437

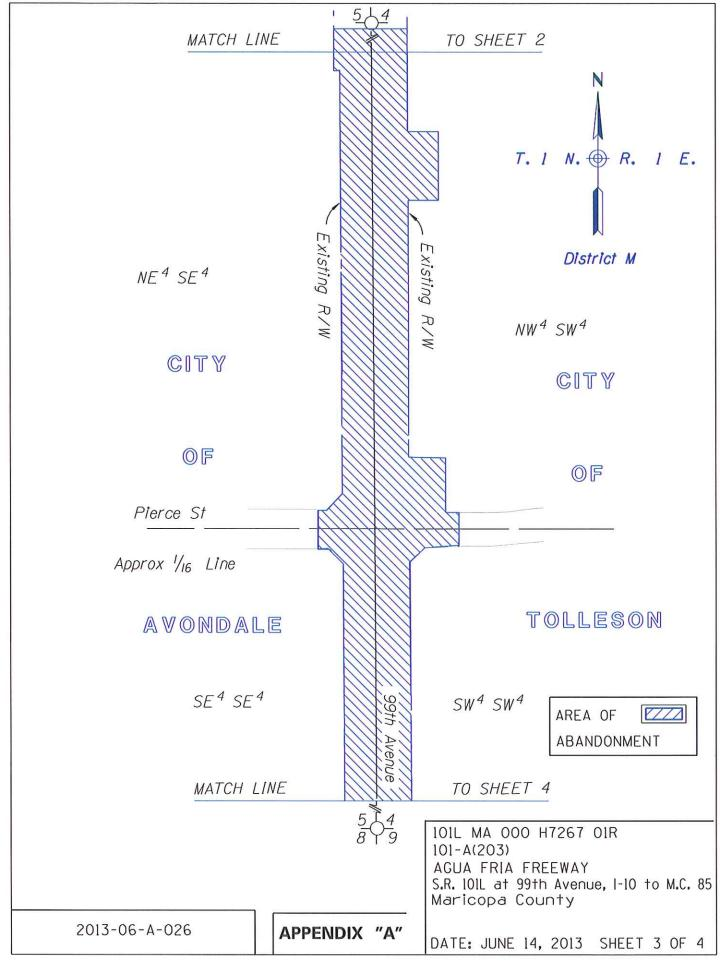
CERTIFICATION

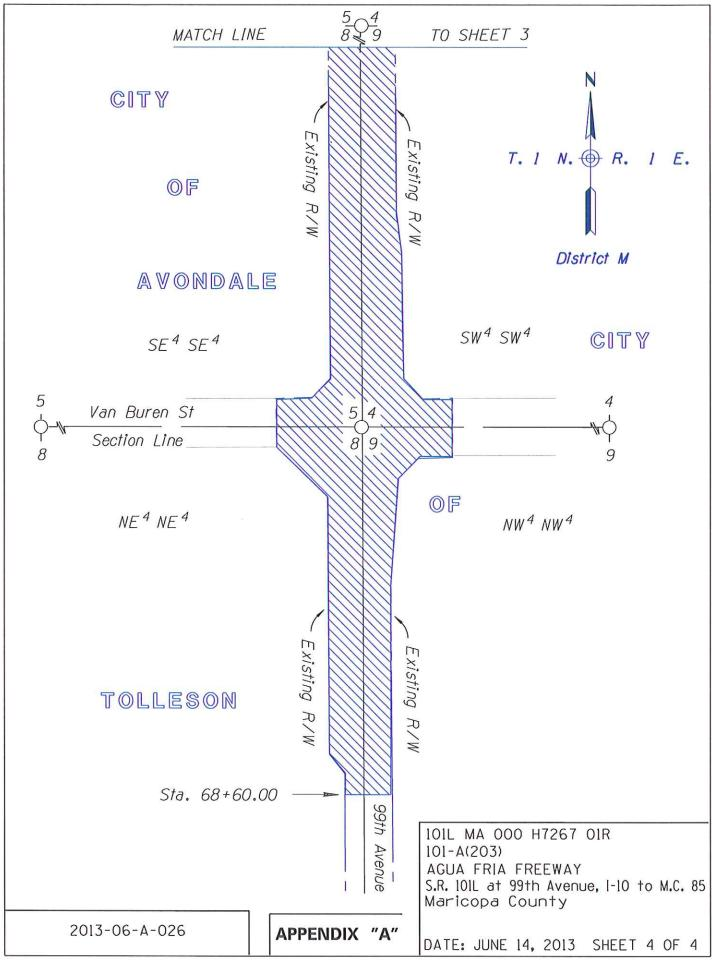
I, JOHN S. HALIKOWSKI, Director of the Arizona Department of Transportation, do hereby certify that the foregoing is a true and correct copy from the minutes of the Transportation Board made in official session on June 14, 2013.

IN WITNESS WHEREOF I have hereunto set my hand and the official seal of the Transportation Board on June 14, 2013.









RES. NO. 2013-06-A-027

PROJECT: 303L MA 020 H6896

HIGHWAY: BOB STUMP MEMORIAL PARKWAY
SECTION: MP 020 - Happy Valley Parkway

ROUTE NO.: State Route 303 Loop

ENG. DIST.: Phoenix COUNTY: Maricopa

REPORT AND RECOMMENDATION

TO THE HONORABLE ARIZONA TRANSPORTATION BOARD:

The Intermodal Transportation Division has made a thorough investigation concerning the establishment of new right of way as a state route and state highway for the improvement of State Route 303 Loop within the above referenced project.

The existing alignment was previously established as a state route by Arizona State Transportation Board Resolution 85-08-A-59, dated August 16, 1985, designated State Route 517, a controlled access state highway; Resolution 87-11-A-105, dated December 18, 1987, redesignated State Route 517 as State Route 303 Loop; thereafter various resolutions established additional right of way for improvements thereof.

New right of way is now needed for improvements to accommodate increased traffic capacity for the convenience and safety of the traveling public. Accordingly, it is necessary to establish and acquire the new right of way as a state route and state highway, and that access be controlled as necessary for this improvement project.

The new right of way to be established as a state route and state highway and acquired for this improvement, to include access control as necessary, is depicted in Appendix "A" and delineated on maps and plans on file in the office of the State Engineer, Intermodal Transportation Division, Phoenix, Arizona, entitled "30% Design Plans, DATED April 16, 2012, BOB STUMP MEMORIAL PARKWAY".

RES. NO. 2013-06-A-027

PROJECT: 303L MA 020 H6896

HIGHWAY: BOB STUMP MEMORIAL PARKWAY
SECTION: MP 020 - Happy Valley Parkway

ROUTE NO.: State Route 303 Loop

ENG. DIST.: Phoenix COUNTY: Maricopa

In the interest of public safety, necessity and convenience, I recommend that the new right of way depicted in Appendix "A" be established as a state route and state highway, and that access is controlled.

I recommend the acquisition of the new right of way, pursuant to Arizona Revised Statutes Sections 28-7092 and 28-7094, as an estate in fee, or such other interest as is required, including advance, future and early acquisition, access rights, exchanges or donations, including material for construction, haul roads and various easements necessary for or incidental to the improvements, as delineated on said maps and plans.

I further recommend the immediate establishment of existing county, town and city roadways into the state highway system as a controlled access state route and state highway which are necessary for or incidental to the improvement as delineated on said maps and plans, to be effective upon signing of this recommendation. This Resolution is considered the conveying document for such existing county, town and city roadways and no further conveyance is legally required.

RES. NO. 2013-06-A-027

PROJECT: 303L MA 020 H6896

HIGHWAY: BOB STUMP MEMORIAL PARKWAY
SECTION: MP 020 - Happy Valley Parkway

ROUTE NO.: State Route 303 Loop

ENG. DIST.: Phoenix COUNTY: Maricopa

Pursuant to Arizona Revised Statutes Section 28-7046, I recommend the adoption of a resolution making this recommendation effective.

Respectfully submitted,

ARIZONA DEPARTMENT OF TRANSPORTATION 205 South 17th Avenue R/W Titles Section, MD 612E Phoenix, AZ 85007-3213

June 14, 2013

RES. NO.

2013-06-A-027

PROJECT:

303L MA 020 H6896

HIGHWAY:

BOB STUMP MEMORIAL PARKWAY

SECTION:

MP 020 - Happy Valley Parkway

ROUTE NO.:

State Route 303 Loop

ENG. DIST.:

Phoenix

COUNTY:

Maricopa

RESOLUTION OF ESTABLISHMENT

HALIKOWSKI, Director of the Arizona Department of S. Transportation, on June 14, 2013, presented and filed with this Transportation Board his written report under Arizona Revised Statutes Section 28-7046, recommending the establishment acquisition of new right of way as a state route and state highway for the improvement of State Route 303 Loop, as set forth in the above referenced project.

The new right of way to be established as a state route and state highway and acquired for this improvement, to include access control as necessary, is depicted in Appendix "A" and delineated on maps and plans on file in the office of the State Engineer, Intermodal Transportation Division, Phoenix, Arizona, entitled "30% Design Plans, dated April 16, 2012, BOB STUMP MEMORIAL PARKWAY".

WHEREAS establishment as a state route and state highway, and acquisition of the new right of way as an estate in fee, or such other interest as required, is necessary for this improvement, with authorization pursuant to Arizona Revised Statutes Sections and 28-7094 to include advance, future and early acquisition, access control, exchanges, donations and material for construction, haul roads and various easements in any property necessary for or incidental to the improvements, delineated on said maps and plans; and

RES. NO. 2013-06-A-027

PROJECT: 303L MA 020 H6896

HIGHWAY: BOB STUMP MEMORIAL PARKWAY
SECTION: MP 020 - Happy Valley Parkway

ROUTE NO.: State Route 303 Loop

ENG. DIST.: Phoenix COUNTY: Maricopa

WHEREAS because of these premises, this Board finds public safety, necessity and convenience require the recommended establishment and acquisition of the new right of way as a state route and state highway needed for this improvement and that access to the highway be controlled as delineated on the maps and plans; and

WHEREAS the existing county, town or city roadways as delineated on said maps and plans are hereby established as a state route and state highway by this Resolution action and that no further conveying document is required; therefore, be it

RESOLVED that the recommendation of the Director is adopted and made part of this resolution; be it further

RESOLVED that the right of way depicted in Appendix "A" is hereby designated a state route and state highway, to include any existing county, town or city roadways, and that ingress and egress to and from the highway and to and from abutting, adjacent, or other lands be denied, controlled or regulated as delineated on said maps and plans. Where no access is shown, none will be allowed to exist; be it further

RESOLVED that the Director is hereby authorized to acquire by lawful means, pursuant to Arizona Revised Statutes Sections 28-7092 and 28-7094, an estate in fee, or such other interest as is required, to include advance, future and early acquisition, access rights, exchanges or donations, including material for construction, haul roads, and various easements in any property necessary for or incidental to the improvements, as delineated on said maps and plans; be it further

RES. NO. 2013-06-A-027

PROJECT: 303L MA 020 H6896

HIGHWAY: BOB STUMP MEMORIAL PARKWAY
SECTION: MP 020 - Happy Valley Parkway

ROUTE NO.: State Route 303 Loop

ENG. DIST.: Phoenix COUNTY: Maricopa

RESOLVED that written notice be provided to the County Board of Supervisors in accordance with Arizona Revised Statute 28-7043, and to the affected governmental jurisdictions for whose local existing roadways are being immediately established as a state route and state highway herein; be it further

RESOLVED that the Director secure an appraisal of the property to be acquired, including access rights, and that necessary parties be compensated — with the exception of any existing county, town or city roadways being immediately established herein as a state route and state highway. Upon failure to acquire said lands by other lawful means, the Director is authorized to initiate condemnation proceedings.

RES. NO.

2013-06-A-027

PROJECT:

303L MA 020 H6896

HIGHWAY:

BOB STUMP MEMORIAL PARKWAY

SECTION:

MP 020 - Happy Valley Parkway

ROUTE NO.: ENG. DIST.:

State Route 303 Loop

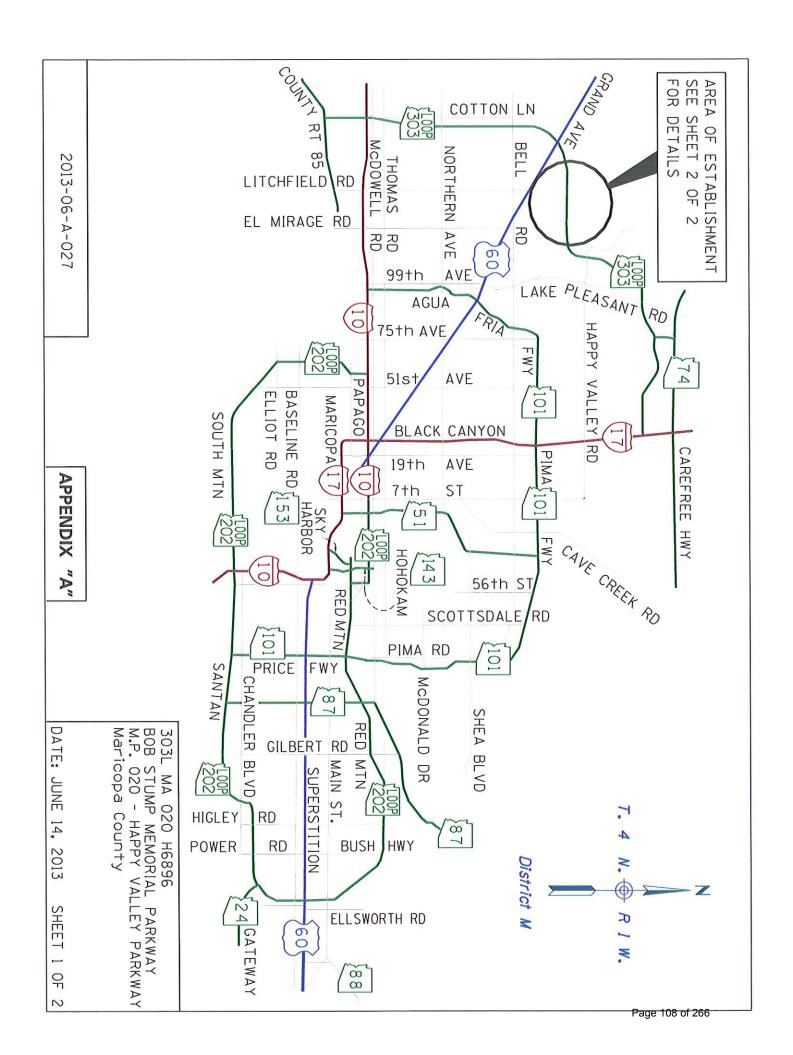
COUNTY:

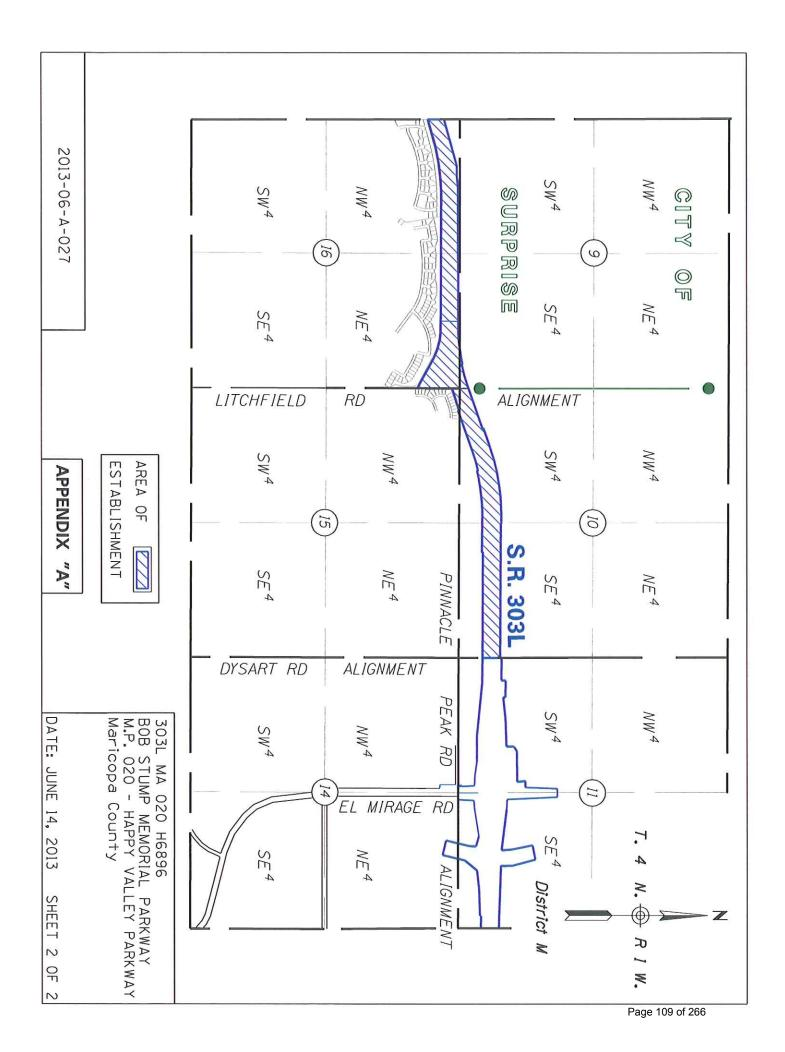
Phoenix Maricopa

CERTIFICATION

I, JOHN S. HALIKOWSKI, Director of the Arizona Department of Transportation, do hereby certify that the foregoing is a true and correct copy from the minutes of the Transportation Board made in official session on June 14, 2013.

IN WITNESS WHEREOF, I have hereunto set my hand and the official seal of the Transportation Board on June 14, 2014.





RES. NO. 2013-06-A-028

PROJECT: 202L MA 013 H8169
HIGHWAY: RED MOUNTAIN FREEWAY
SECTION: McKellips Road T.I.
ROUTE NO.: State Route 202 Loop

ENG. DIST.: Phoenix COUNTY: Maricopa

REPORT AND RECOMMENDATION

TO THE HONORABLE ARIZONA TRANSPORTATION BOARD:

The Intermodal Transportation Division has made a thorough investigation concerning the establishment of new right of way as a state route and state highway for the improvement of State Route 202L within the above referenced project.

The existing alignment was previously adopted and approved as the State Route Plan for the Red Mountain Freeway, and established as State Route 216 by Arizona State Transportation Board Resolution 85-04-A-32, dated April 26, 1985; Resolution 87-11-A-105, dated December 18, 1987, designated State Routes 216, 217, and part of 220 as State Route 202 Loop; and a corridor of refined State Route Plan of the Red Mountain Freeway for the location of the future access controlled state highway, with advance acquisition authority, was established by Resolution 88-12-A-115, dated December 16, 1988. Thereafter, this portion of State Route 202L was established as an access controlled state highway by Resolution 98-11-A-055, dated November 20, 1998.

New right of way is now needed for improvements to accommodate increased traffic capacity for the convenience and safety of the traveling public. Accordingly, it is necessary to establish and acquire the new right of way as a state route and state highway, and that access be controlled as necessary for this improvement project.

RES. NO. 2013-06-A-028

PROJECT: 202L MA 013 H8169
HIGHWAY: RED MOUNTAIN FREEWAY
SECTION: McKellips Road T.I.
ROUTE NO.: State Route 202 Loop

ENG. DIST.: Phoenix COUNTY: Maricopa

The new right of way to be established as a state route and state highway and acquired for this improvement, to include access control as necessary, is depicted in Appendix "A" and delineated on maps and plans on file in the office of the State Engineer, Intermodal Transportation Division, Phoenix, Arizona, entitled "15% Design Plans for the RED MOUNTAIN FREEWAY, McKellips Road T.I., dated March 10, 2013, Project 202L MA 013 H8169".

In the interest of public safety, necessity and convenience, I recommend that the new right of way depicted in Appendix "A" be established as a state route and state highway, and that access is controlled.

I recommend the acquisition of the new right of way, pursuant to Arizona Revised Statutes Sections 28-7092 and 28-7094, as an estate in fee, or such other interest as is required, including advance, future and early acquisition, access rights, exchanges or donations, including material for construction, haul roads and various easements necessary for or incidental to the improvements, as delineated on said maps and plans.

I further recommend the immediate establishment of existing county, town and city roadways into the state highway system as a controlled access state route and state highway which are necessary for or incidental to the improvement as delineated on said maps and plans, to be effective upon signing of this recommendation. This Resolution is considered the conveying document for such existing county, town and city roadways and no further conveyance is legally required.

RES. NO. 2013-06-A-028

PROJECT: 202L MA 013 H8169
HIGHWAY: RED MOUNTAIN FREEWAY
SECTION: McKellips Road T.I.
ROUTE NO.: State Route 202 Loop

ENG. DIST.: Phoenix COUNTY: Maricopa

Pursuant to Arizona Revised Statutes Section 28-7046, I recommend the adoption of a resolution making this recommendation effective.

Respectfully submitted,

JOHN S. HALIKOWSKI, Director Arizona Department of Transportation ARIZONA DEPARTMENT OF TRANSPORTATION 205 South 17th Avenue R/W Titles Section, MD 612E Phoenix, AZ 85007-3213

June 14, 2013

RES. NO. 2013-06-A-028

PROJECT: 202L MA 013 H8169
HIGHWAY: RED MOUNTAIN FREEWAY
SECTION: McKellips Road T.I.
ROUTE NO.: State Route 202 Loop

ENG. DIST.: Phoenix COUNTY: Maricopa

RESOLUTION OF ESTABLISHMENT

JOHN S. HALIKOWSKI, Director of the Arizona Department of Transportation, on June 14, 2013, presented and filed with this Transportation Board his written report under Arizona Revised Statutes Section 28-7046, recommending the establishment and acquisition of new right of way as a state route and state highway for the improvement of State Route 202L, as set forth in the above referenced project.

The new right of way to be established as a state route and state highway and acquired for this improvement, to include access control as necessary, is depicted in Appendix "A" and delineated on maps and plans on file in the office of the State Engineer, Intermodal Transportation Division, Phoenix, Arizona, entitled "15% Design Plans for the RED MOUNTAIN FREEWAY, McKellips Road T.I., dated March 10, 2013, Project 202L MA 013 H8169".

WHEREAS establishment as a state route and state highway, and acquisition of the new right of way as an estate in fee, or such other interest as required, is necessary for this improvement, with authorization pursuant to Arizona Revised Statutes Sections 28-7092 and 28-7094 to include advance, future and early acquisition, access control, exchanges, donations and material for construction, haul roads and various easements in any property necessary for or incidental to the improvements, as delineated on said maps and plans; and

RES. NO. 2013-06-A-028

PROJECT: 202L MA 013 H8169
HIGHWAY: RED MOUNTAIN FREEWAY
SECTION: McKellips Road T.I.
ROUTE NO.: State Route 202 Loop

ENG. DIST.: Phoenix COUNTY: Maricopa

WHEREAS because of these premises, this Board finds public safety, necessity and convenience require the recommended establishment and acquisition of the new right of way as a state route and state highway needed for this improvement and that access to the highway be controlled as delineated on the maps and plans; and

WHEREAS the existing county, town or city roadways as delineated on said maps and plans are hereby established as a state route and state highway by this Resolution action and that no further conveying document is required; therefore, be it

RESOLVED that the recommendation of the Director is adopted and made part of this resolution; be it further

RESOLVED that the right of way depicted in Appendix "A" is hereby designated a state route and state highway, to include any existing county, town or city roadways, and that ingress and egress to and from the highway and to and from abutting, adjacent, or other lands be denied, controlled or regulated as delineated on said maps and plans. Where no access is shown, none will be allowed to exist; be it further

RESOLVED that the Director is hereby authorized to acquire by lawful means, pursuant to Arizona Revised Statutes Sections 28-7092 and 28-7094, an estate in fee, or such other interest as is required, to include advance, future and early acquisition, access rights, exchanges or donations, including material for construction, haul roads, and various easements in any property necessary for or incidental to the improvements, as delineated on said maps and plans; be it further

RES. NO. 2013-06-A-028

PROJECT: 202L MA 013 H8169
HIGHWAY: RED MOUNTAIN FREEWAY
SECTION: McKellips Road T.I.
ROUTE NO.: State Route 202 Loop

ENG. DIST.: Phoenix COUNTY: Maricopa

RESOLVED that written notice be provided to the County Board of Supervisors in accordance with Arizona Revised Statute 28-7043, and to the affected governmental jurisdictions for whose local existing roadways are being immediately established as a state route and state highway herein; be it further

RESOLVED that the Director secure an appraisal of the property to be acquired, including access rights, and that necessary parties be compensated - with the exception of any existing county, town or city roadways being immediately established herein as a state route and state highway. Upon failure to acquire said lands by other lawful means, the Director is authorized to initiate condemnation proceedings.

RES. NO. 2013-06-A-028

PROJECT: 202L MA 013 H8169

HIGHWAY: RED MOUNTAIN FREEWAY SECTION: McKellips Road T.I. ROUTE NO.: State Route 202 Loop

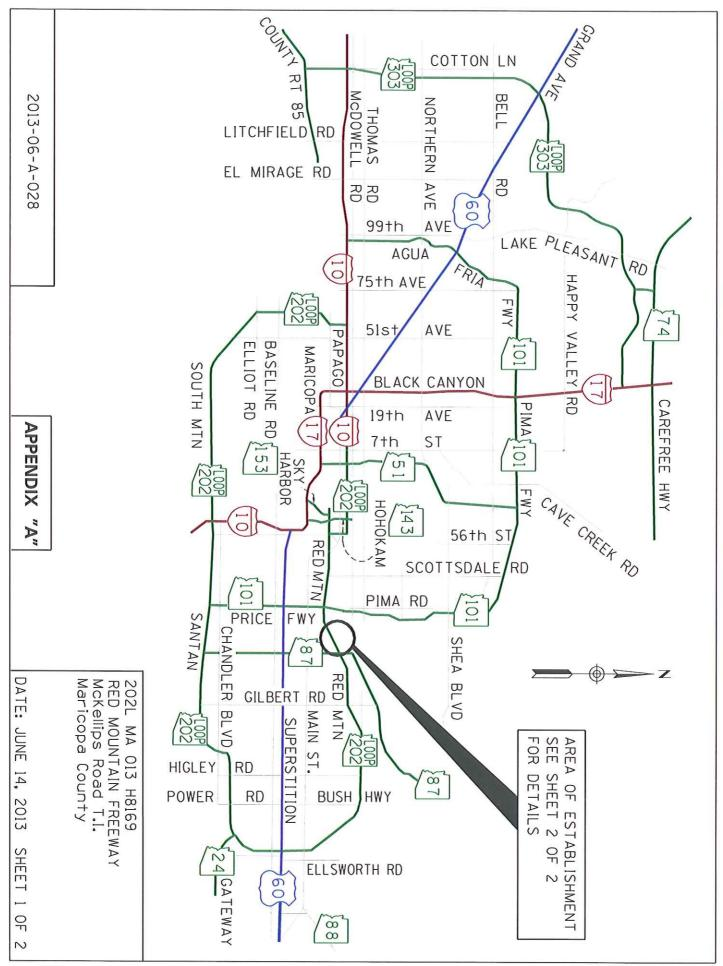
ENG. DIST.: Phoenix COUNTY: Maricopa

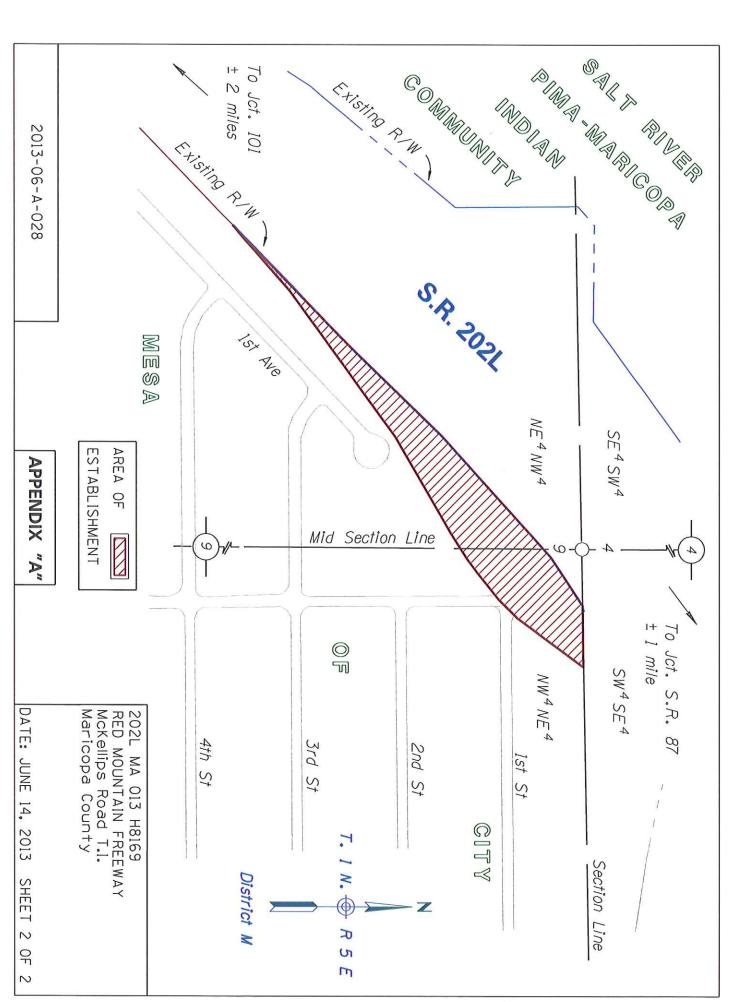
CERTIFICATION

I, JOHN S. HALIKOWSKI, Director of the Arizona Department of Transportation, do hereby certify that the foregoing is a true and correct copy from the minutes of the Transportation Board made in official session on June 14, 2013.

IN WITNESS WHEREOF I have hereunto set my hand and the official seal of the Transportation Board on June 14, 2013.

JOHN S. HALIKOWSKI, Director Arizona Department of Transportation





Page 118 of 266

FY 2013 - 2017 Transportation Facilities Construction Program—Requested Modifications

Project Modifications: *Items 7a through *Items 7ag

New Projects: *Items 7ah through *Items 7at

FY 2013 - 2017 Airport Development Program—Requested Modifications

Airports -New Projects - *Item 7au

Project Modifications

*ITEM 7a: COUNTY: Statewide Page 136

DISTRICT: Flagstaff SCHEDULE: FY 2013

SECTION: Transfer Subprogram Funds

TYPE OF WORK: Transfer to the Statewide Contingency Fund

PROGRAM AMOUNT: \$ 2,481,000 PROJECT MANAGER: Lisa Pounds

REQUESTED ACTION: Transfer ten Subprogram funds for \$2,481,000 from the FY 2013 High-

way Construction Program. Transfer funds to the FY 2013 Statewide

Contingency Fund #72313.

NEW PROGRAM AMOUNT: \$ 0

*ITEM 7b: ROUTE NO: SR 89 @ MP 320.4 Page 139

COUNTY: Yavapai DISTRICT: Prescott SCHEDULE: FY 2014

SECTION: Deep Well Ranch Rd to South Chino Valley

TYPE OF WORK: Construct Roadway Widening

ADVERTISEMENT DATE: 06/28/2013
PROGRAM AMOUNT: \$ 18,000,000
PROJECT MANAGER: Frank Hakari

PROJECT: H803901C, Item # 10116

JPA: 11-202 and 12-117 with the Central Yavapai Metropolitan Planning

Organization

REQUESTED ACTION: Advance the construction project from FY 2014 to FY 2013 in the

Highway Construction Program. Return \$18,000,000 back to FY 2014. **Total funds are now available from the following sources.**

 FY 2013 Statewide Contingency Fund #72313
 \$ 23,301,000

 JPA 12-117 with CYMPO, FY 2014 Contribution
 \$ 633,000

 JPA 12-117 with CYMPO, FY 2015 Contribution
 \$ 633,000

 JPA 12-117 with CYMPO, FY 2016 Contribution
 \$ 633,000

NEW PROGRAM AMOUNT: \$ 25,200,000

*ITEM 7c: ROUTE NO: SR 87 @ MP 323.85 Page 141

COUNTY: Coconino DISTRICT: Holbrook

SCHEDULE: New Project Request

SECTION: Limestone Wash Bridge #20048

TYPE OF WORK: Bridge Replacement

ADVERTISEMENT DATE: 06/28/2013
PROGRAM AMOUNT: \$ 1,700,000
PROJECT MANAGER: Ken Ruffennach

PROJECT: H807701C, Item #16114

REQUESTED ACTION: Advance the bridge project from FY 2014 to FY 2013 in the High-

way Construction Program. Return \$1,700,000 back to FY 2014. Total funds are now available from the FY 2013 Statewide Contin-

gency Fund #72313.

NEW PROGRAM AMOUNT: \$1,900,000

*ITEM 7d: ROUTE NO: SR 77 @ MP 147.6 Page 143

COUNTY: Gila
DISTRICT: Globe
SCHEDULE: FY 2014

SECTION: Dripping Spring Bridge #20068

TYPE OF WORK: Bridge Replacement

ADVERTISEMENT DATE: 06/28/2013
PROGRAM AMOUNT: \$ 3,000,000
PROJECT MANAGER: Ken Ruffennach

PROJECT: H832201C, Item # 15514

REQUESTED ACTION: Advance the construction project from FY 2014 to FY 2013 in the

Highway Construction Program. Return \$3,000,000 back to FY 2014. **Total funds are now available from the FY 2013 Statewide**

Contingency Fund #72313.

NEW PROGRAM AMOUNT: \$ 3,000,000

*ITEM 7e: ROUTE NO: I-40 @ MP 290.2 Page 145

COUNTY: Navajo
DISTRICT: Holbrook
SCHEDULE: FY 2014

SECTION: Holbrook - Sun Valley

TYPE OF WORK: Pavement Preservation

ADVERTISEMENT DATE: 06/28/2013
PROGRAM AMOUNT: \$ 6,400,000
PROJECT MANAGER: Richard Galaska

PROJECT: H813101C, Item # 14614

REQUESTED ACTION: Advance the construction project from FY 2014 to FY 2013 in the

Highway Construction Program. Return \$6,400,000 back to FY 2014. **Total funds are now available from the FY 2013 Statewide**

Contingency Fund #72313.

NEW PROGRAM AMOUNT: \$ 10,517,000

*ITEM 7f: ROUTE NO: I-40 @ MP 290.00 Page 147

COUNTY: Navajo DISTRICT: Holbrook SCHEDULE: FY 2013

SECTION: Holbrook - Sun Valley
TYPE OF WORK: Fencing and Cattle Guards

PROGRAM AMOUNT: \$ 160,000

PROJECT MANAGER: Jaya Velagapudi

PROJECT: 01C, Item # 16913

REQUESTED ACTION: Delete project for \$160,000 from the Highway Construction Pro-

gram. Transfer funds to the FY 2013 Statewide Contingency

Fund #72313.

NEW PROGRAM AMOUNT: \$ 0

*ITEM 7g: ROUTE NO: I-40 @ MP 225.7 Page 149

COUNTY: Navajo
DISTRICT: Holbrook
SCHEDULE: FY 2013

SECTION: East Winslow TI

TYPE OF WORK: Preliminary Engineering, Phase 1 & 2

PROGRAM AMOUNT: \$ 200,000
PROJECT MANAGER: Jaya Velagapudi

PROJECT: 01D, Item # 16613

REQUESTED ACTION: Delete the design project for \$200,000 from of the Highway Con-

struction Program. Transfer funds to the FY 2013 Statewide Con-

tingency Fund #72313.

NEW PROGRAM AMOUNT: \$ 0

*ITEM 7h: ROUTE NO: SR 264 @ MP 450.0 Page 150

COUNTY: Apache
DISTRICT: Holbrook
SCHEDULE: FY 2013

SECTION: Fish Wash - Cross Canyon

TYPE OF WORK: Design

PROGRAM AMOUNT: \$ 995,000

PROJECT MANAGER: Jaya Velagapudi

PROJECT: H813301D, Item # 23713

REQUESTED ACTION: Increase the design project by \$250,000 to \$1,245,000 in the High-

way Construction Program. Funds are available from the FY 2013

Environmental Support Services Fund #77713.

NEW PROGRAM AMOUNT: \$ 1,245,000

\$ 451,000

*ITEM 7i: ROUTE NO: SR 264 @ MP 441.1 Page 152

COUNTY: Apache
DISTRICT: Holbrook
SCHEDULE: FY 2013

SECTION: Burnside to Fish Wash

TYPE OF WORK: Design
PROGRAM AMOUNT: \$ 1,101,000
PROJECT MANAGER: Jaya Velagapudi

PROJECT: H824601D, Item # 18314

REQUESTED ACTION: Increase the design project by \$500,000 to \$1,601,000 in the

Highway Construction Program. Funds are available from the FY

2013 Environmental Support Services Fund #77713.

FY 2013 Federal Agency Support Fund #76513

FY 2013 Environmental Support Services Fund #77713 \$49,000

NEW PROGRAM AMOUNT: \$ 1,601,000

*ITEM 7j: ROUTE NO: SR 89A @ MP 330.0 Page 155

COUNTY: Yavapai DISTRICT: Prescott SCHEDULE: FY 2013

SECTION: Fain Rd to SR 169

TYPE OF WORK: Corridor Location Report for RTE Evaluation

PROGRAM AMOUNT: \$ 400,000
PROJECT MANAGER: Bret Anderson
PROJECT: 01D, Item # 14113

REQUESTED ACTION: Delete the project for \$400,000 from the Highway Construction

Program. Transfer funds to the FY 2013 Statewide Contingen-

cy Fund #72313.

NEW PROGRAM AMOUNT: \$ 0

*ITEM 7k: ROUTE NO: SR 69 @ MP 293.8 Page 156

COUNTY: Yavapai DISTRICT: Prescott

SCHEDULE: New Project Request

SECTION: Prescott Canyon Dr - Prescott Lakes Parkway

TYPE OF WORK: Scoping
PROGRAM AMOUNT: New Project
PROJECT MANAGER: Bret Anderson

PROJECT: 01D

REQUESTED ACTION: Establish a new scoping project for \$400,000 in the Highway Con-

struction Program. Funds are available from the FY 2013

Statewide Contingency Fund #72313.

NEW PROGRAM AMOUNT: \$ 400,000

*ITEM 7I: ROUTE NO: US 89 @ MP 476.6 Page 157

COUNTY: Coconino
DISTRICT: Flagstaff
SCHEDULE: FY 2013

SECTION: Moenkopi Wash - Hidden Springs

TYPE OF WORK: Design Pavement Preservation

PROGRAM AMOUNT: \$ 336,000 PROJECT MANAGER: Chris Puleo

PROJECT: H811601C, Item # 13313

REQUESTED ACTION: Defer the design project from FY 2013 to FY 2014 in the Highway

Construction Program. Transfer \$336,000 to of the FY 2013

Statewide Contingency Fund #72313.

NEW PROGRAM AMOUNT: \$ 0

*ITEM 7m: ROUTE NO: I-10 @ MP 151.00 Page 158

COUNTY: Maricopa

DISTRICT: Phoenix Construction

SCHEDULE: FY 2013

SECTION: Salt River - Baseline Rd
TYPE OF WORK: Advance Acquisition
PROGRAM AMOUNT: \$133,316,000
PROJECT MANAGER: Stephanie Neves

PROJECT: TRACS, Item # 44313

REQUESTED ACTION: Decrease the Right of Way project by \$25,000,000 to \$108,316,000

in the Highway Construction Program. **Return funds to the FY 2013 RTP Cash Flow.** Contingent upon MAG Regional Council approval on

June 19, 2013.

NEW PROGRAM AMOUNT: \$ 108,316,000

*ITEM 7n: COUNTY: Statewide Page 160

DISTRICT: Statewide SCHEDULE: FY 2013

SECTION: Local Government Manual

TYPE OF WORK: Create Manual PROGRAM AMOUNT: \$ 383,000 PROJECT MANAGER: Mary Hewitt PROJECT: P740019P

REQUESTED ACTION: Increase the project by \$102,000 to \$485,000 in the Highway Con-

struction Program. Funds are available from the FY 2013

Statewide Contingency Fund #72313.

NEW PROGRAM AMOUNT: \$ 485,000

*ITEM 7o: COUNTY: Statewide Page 162

DISTRICT: Statewide SCHEDULE: FY 2013

SECTION: Hydraulic Manual Update
TYPE OF WORK: Manual on Highway Drainage

PROGRAM AMOUNT: \$ 150,000
PROJECT MANAGER: Ken Akoh-Arrey

PROJECT: M501501X

REQUESTED ACTION: Increase the project by \$83,000 to \$233,000 in the Highway Con-

struction Program. Funds are available from the FY 2013 Design

Contract Modifications Fund #70513.

NEW PROGRAM AMOUNT: \$ 233,000

*ITEM 7p: ROUTE NO: I-40 @ MP 144.0 Page 164

COUNTY: Yavapai DISTRICT: Kingman SCHEDULE: FY 2013

SECTION: Ash Fork RR Bridge - Jct. SR 89 Str #807, #440,

#1760, & #1761

TYPE OF WORK: Design Bridge Deck Rehabilitation

PROGRAM AMOUNT: \$ 640,000
PROJECT MANAGER: Ken Ruffennach

PROJECT: H851501D, Item # 27912

REQUESTED ACTION: Increase design project by \$250,000 to \$890,000 in the Highway

Construction Program. Funds are available from the FY 2013 Bridge Replacement and Rehabilitation Fund #76213 (Local 125.9). Change Project Name to "Ash Fork at SF RR - East Ash

Fork TI Overpass."

NEW PROGRAM AMOUNT: \$890,000

*ITEM 7q: ROUTE NO: SR 89 @ MP 328.0 Page 166

COUNTY: Yavapai
DISTRICT: Prescott
SCHEDULE: FY 2013

SECTION: Perkinsville Road Roundabout

TYPE OF WORK: Design for Roundabout

PROJECT: H833001D

PROGRAM AMOUNT: \$ 394,000 PROJECT MANAGER: Vivian Li

REQUESTED ACTION: Increase the design project by \$448,000 to \$842,000 in the Highway

Construction Program. Funds are available from the FY 2013

Statewide Contingency Fund #72313.

NEW PROGRAM AMOUNT: \$ 842,000

*ITEM 7r: ROUTE NO: SR 169 @ MP 4.5 Page 169

COUNTY: Yavapai DISTRICT: Prescott SCHEDULE: FY 2013

SECTION: At Cherry / Orme Road

TYPE OF WORK: Design for Intersection Improvement

PROGRAM AMOUNT: \$ 100,000 PROJECT MANAGER: Vivian Li

PROJECT: H857201D, Item # 17813

REQUESTED ACTION: Increase the design project by \$150,000 to \$250,000 in the High-

way Construction Program. Funds are available from the FY 2013

Statewide Contingency Fund #72313.

NEW PROGRAM AMOUNT: \$ 250,000

*ITEM7 s: ROUTE NO: SR 169 @ MP 4.8 Page 171

COUNTY: Yavapai
DISTRICT: Prescott
SCHEDULE: FY 2013
SECTION: Cherry Road

TYPE OF WORK: Preliminary Engineering, Phases 1 & 2

PROGRAM AMOUNT: \$ 30,000 PROJECT MANAGER: Vivian Li

PROJECT: H851601D, Item # 19913

REQUESTED ACTION: Increase the design project by \$150,000 to \$180,000 in the High-

way Construction Program. Change Project Location to Cherry Creek / Old Cherry Rd. Change type of work to "Design for Intersection Improvement." Change the Beginning Milepost of 9.3 and the project length to 0.7 mile. Funds are available from the

following sources.

FY 2013 Statewide Contingency Fund #72313
FY 2013 Design Contract Modifications Fund #70513

\$ 70,000

\$80,000

NEW PROGRAM AMOUNT: \$ 180,000

*ITEM 7t: ROUTE NO: SR 260 @ MP 268.3 Page 173

COUNTY: Gila
DISTRICT: Prescott
SCHEDULE: FY 2013

SECTION: Tonto Creek Bridge to Wildlife Underpass #2

TYPE OF WORK: Repair Approach Slab

ADVERTISEMENT DATE: 06/28/2013
PROGRAM AMOUNT: \$ 1,500,000
PROJECT MANAGER: Vivian Li

PROJECT: H863701C, Item # 20513

REQUESTED ACTION: Increase the construction project by \$3,165,000 to \$4,665,000 in

the Highway Construction Program. Funds are available from the

FY 2013 Statewide Contingency Fund.

NEW PROGRAM AMOUNT: \$ 4,665,000

*ITEM 7u: ROUTE NO: US 60 @ MP 115.5 Page 175

COUNTY: Maricopa DISTRICT: Prescott SCHEDULE: FY 2013

SECTION: Monarch Wash Bridge Str #204 and #759

TYPE OF WORK: Design Scour Retrofit

PROGRAM AMOUNT: \$ 112,000
PROJECT MANAGER: Mahmud Hasan

PROJECT: H841801D, Item #77612

REQUESTED ACTION: Increase the design project by \$36,000 to \$148,000 in the Highway

Construction Program. Funds are available from the FY 2013
Bridge Replacement and Rehabilitation Fund #76213 (Local
125.9). Contingent upon MAG Regional Council approval on June

19, 2013.

NEW PROGRAM AMOUNT: \$ 148,000

*ITEM 7v: COUNTY: Pima Page 177

DISTRICT: Tucson SCHEDULE: FY 2013

SECTION: City of Tucson - 4th / Congress / Toole

TYPE OF WORK: Implement Safety Improvements Based on Road

Safety

PROGRAM AMOUNT: \$ 75,000
PROJECT MANAGER: James Reeves

PROJECT: SH56803D

REQUESTED ACTION: Increase the design project by \$62,000 to \$137,000 in the Highway

Construction Program. Funds are available from the following

sources. Identified in the PAG TIP as #3.12

FY 2013 Highway Safety Improvement program #72813 (Local 132.9) \$ 44,000

FY 2013 Statewide Contingency Fund #72313 \$ 18,000

NEW PROGRAM AMOUNT: \$ 137,000

*ITEM 7w: ROUTE NO: SR 85 @ MP 120.3 Page 179

COUNTY: Maricopa

DISTRICT: Phoenix Construction

SCHEDULE: FY 2013
SECTION: At Gila Bend

TYPE OF WORK: Utility Relocation Agreements

PROGRAM AMOUNT: \$ 102,000
PROJECT MANAGER: James Reeves

PROJECT: H640701U, Item #13607

Increase the utility project by \$40,000 to \$142,000 in the Highway Construction Program. Funds are available from the FY 2013 Utility Location and Utility Relocation Services #70813. Contingent

REQUESTED ACTION: upon MAG Regional Council approval on June 19, 2013.

NEW PROGRAM AMOUNT: \$ 142,000

*ITEM 7x: ROUTE NO: US 93 @ MP 101.0 Page 181

COUNTY: Mohave DISTRICT: Kingman SCHEDULE: FY 2013

SECTION: Antelope Wash

TYPE OF WORK: Design Roadway Reconstruction

PROGRAM AMOUNT: \$ 1,559,000
PROJECT MANAGER: Larry Doescher
PROJECT: H738802D

REQUESTED ACTION: Increase the design project by \$93,000 to \$1,652,000 in the Highway

Construction Program. Funds are available from the FY 2013 Design

Contract Modifications Fund #70513.

NEW PROGRAM AMOUNT: \$ 1,652,000

*ITEM 7y: ROUTE NO: US 89 @ MP 551.0 Page 184

COUNTY: Coconino
DISTRICT: Flagstaff
SCHEDULE: FY 2013

SECTION: Page Maintenance Yard

TYPE OF WORK: Design Widening for Turn Lanes

PROGRAM AMOUNT: \$31,000

PROJECT MANAGER: George Wallace

PROJECT: H829001D

REQUESTED ACTION: Increase the design project by \$95,000 to \$126,000 in the Highway

Construction Program. Funds are available from the FY 2013

Statewide Contingency Fund #72313.

NEW PROGRAM AMOUNT: \$ 126,000

*ITEM 7z: ROUTE NO: I-10 @ MP 47.0 Page 185

COUNTY: La Paz
DISTRICT: Yuma
SCHEDULE: FY 2013

SECTION: Dike Repair at MP 47 to MP 48

TYPE OF WORK: Design

PROGRAM AMOUNT: \$ 21,000

PROJECT MANAGER: Jeffrey Miles

PROJECT: H808201D

REQUESTED ACTION: Increase the design project by \$25,000 to \$46,000 in the Highway

Construction Program. Funds are available from the FY 2013

Statewide Contingency Fund #72313.

NEW PROGRAM AMOUNT: \$ 46,000

*ITEM 7aa: ROUTE NO: I-10 @ MP 47.0 Page 187

COUNTY: La Paz DISTRICT: Yuma SCHEDULE: FY 2013

SECTION: Dike Repair at MP 47 to MP 48

TYPE OF WORK: Safety Improvements

ADVERTISEMENT DATE: 06/28/2013
PROGRAM AMOUNT: \$ 210,000
PROJECT MANAGER: Jeffrey Miles
PROJECT: H808202C

Increase the construction project by \$829,000 to \$1,039,000 in the Highway Construction Program. **Funds are available from the FY**

REQUESTED ACTION: 2013 Statewide Contingency Fund #72313.

NEW PROGRAM AMOUNT: \$ 1,039,000

*ITEM 7ab: ROUTE NO: US 89 @ MP 526.0 Page 189

COUNTY: Coconino DISTRICT: Flagstaff SCHEDULE: FY 2013

SECTION: MP 526 – MP 527 South of Page TYPE OF WORK: Geotechnical Investigation

PROGRAM AMOUNT: \$ 1,500,000
PROJECT MANAGER: Michael Andazola

PROJECT: H864101D

REQUESTED ACTION: Increase the geotechnical project by \$1,792,000 to \$3,292,000 in the

Highway Construction Program. Funds are available from the FY

2013 Statewide Contingency Fund #72313.

NEW PROGRAM AMOUNT: \$ 3,292,000

*ITEM 7ac: ROUTE NO: US 89T @ MP 0 Page 191

COUNTY: Coconino
DISTRICT: Flagstaff
SCHEDULE: FY 2013

SECTION: US 89 to SR 98
TYPE OF WORK: Design Roadway
PROGRAM AMOUNT: \$ 1,000,000
PROJECT MANAGER: Michael Andazola

PROJECT: H864501D, Item # 33113

REQUESTED ACTION: Increase the design project by \$850,000 to \$1,850,000 in the High-

way Construction Program. Funds are available from the follow-

ing sources.

FY 2013 Design Contract Modifications Fund #70513

\$ 559,000

FY 2013 Statewide Contingency Fund #72313

\$ 291.000

NEW PROGRAM AMOUNT:

\$ 1,850,000

*ITEM 7ad: ROUTE NO: SR 303L @ MP 114.0 Page 193

COUNTY: Maricopa

DISTRICT: Phoenix Construction

SCHEDULE: FY 2013

SECTION: Waddell Road to Mountain View Road

TYPE OF WORK: Construct Landscape

ADVERTISEMENT DATE: 06/28/2013
PROGRAM AMOUNT: \$ 4,500,000
PROJECT MANAGER: Joseph Salazar

PROJECT: H833201C, Item # 45212

JPA: 12-128 I with the City of Surprise

Decrease the construction project by \$300,000 to \$4,200,000 in the Highway Construction Program. **Transfer funds to the FY 2013 RTP Cash Flow.** Contingent upon MAG Regional Council ap-

REQUESTED ACTION: proval on June 19, 2013.

NEW PROGRAM AMOUNT: \$ 4,200,000

*ITEM 7ae: ROUTE NO: SR 303L @ MP 112.0 Page 194

COUNTY: Maricopa

DISTRICT: Phoenix Construction

SCHEDULE: FY 2013

SECTION: Peoria Ave to Waddell Rd TYPE OF WORK: Landscape Construction

ADVERTISEMENT DATE: 06/28/2013
PROGRAM AMOUNT: \$ 2,400,000
PROJECT MANAGER: Joseph Salazar

PROJECT: H833101C, Item # 45112

JPA: 12-127 I with the City of Surprise

REQUESTED ACTION: Increase the construction project by \$300,000 to \$2,700,000 in

the Highway Construction Program. Funds are available from the FY 2013 RTP Cash Flow. Contingent upon MAG Regional Council

approval on June 19, 2013.

NEW PROGRAM AMOUNT: \$ 2,700,000

*ITEM 7af: ROUTE NO: SR 303L @ MP 119.0 Page 195

COUNTY: Maricopa

DISTRICT: Phoenix Construction

SCHEDULE: FY 2013

SECTION: US 60 to Happy Valley Parkway TYPE OF WORK: Reconstruction – Design Build

PROGRAM AMOUNT: \$ 4,021,000
PROJECT MANAGER: Steve Beasley
PROJECT: H689601D

REQUESTED ACTION: Increase the design project by \$800,000 to \$4,821,000 in the High-

way Construction Program. Funds are available from the FY 2013 RTP Cash Flow. Contingent upon MAG Regional Council approval

on June 19, 2013.

NEW PROGRAM AMOUNT: \$4,821,000

*ITEM 7ag: ROUTE NO: SR 202L @ MP 9.0 (Red Mountain) Page 197

COUNTY: Maricopa

DISTRICT: Phoenix Construction

SCHEDULE: New Project

SECTION: Loop 101 to Broadway

TYPE OF WORK: Major Widening PROGRAM AMOUNT: \$ 4,300,000 PROJECT MANAGER: Stephen Beasley

PROJECT: H816901D

REQUESTED ACTION: Increase the design-build project by \$1,766,000 to \$6,066,000 in

the Highway Construction Program. Funds are available from the FY 2013 RTP Cash Flow. Contingent upon MAG Regional Council

approval on June 19, 2013.

NEW PROGRAM AMOUNT: \$ 6,066,000

New Projects:

*ITEM 7ah: ROUTE NO: SR 303L @ MP 119.0 Page 199

COUNTY: Maricopa

DISTRICT: Phoenix Construction SCHEDULE: New Project Request

SECTION: US 60 to Happy Valley Parkway

TYPE OF WORK: Capacity Additions - Reconstruction

ADVERTISEMENT DATE: 08/01/2013
PROGRAM AMOUNT: New Project
PROJECT MANAGER: Steve Beasley

PROJECT: H689601C

REQUESTED ACTION: Establish a new construction project for \$52,100,000 in the High-

way Construction Program. Funds are available from the FY 2013 RTP Cash Flow. Contingent upon MAG Regional Council approval

on June 19, 2013.

NEW PROGRAM AMOUNT: \$ 52,100,000

*ITEM 7ai: ROUTE NO: SR 202L @ MP 9.0 (Red Mountain) Page 200

COUNTY: Maricopa

DISTRICT: Phoenix Construction
SCHEDULE: New Project Request
SECTION: 101 Loop to Broadway
TYPE OF WORK: Major Widening

ADVERTISEMENT DATE: 08/01/2013
PROGRAM AMOUNT: New Project
PROJECT MANAGER: Stephen Beasley

PROJECT: H816901C

REQUESTED ACTION: Establish a new construction project for \$115,934,000 in the High-

way Construction Program. Funds are available from the FY 2013 RTP Cash Flow. Contingent upon MAG Regional Council approval

on June 19, 2013.

 FY 2013 RTP Cash Flow
 \$ 85,934,000

 FY 2014 RTP Cash Flow
 \$ 30,000,000

 NEW PROGRAM AMOUNT:
 \$ 115,934,000

*ITEM 7aj: COUNTY: Statewide Page 202

DISTRICT: Statewide

SCHEDULE: New Project Request

SECTION: Narrative Cost Allocation Methodology -

LPA Oversight

TYPE OF WORK: Innovative Finance Research Project

PROGRAM AMOUNT: New Project PROJECT MANAGER: Jodi Rooney

PROJECT: M511101X

REQUESTED ACTION: Establish a new research project for \$500,000 in the Highway Con-

struction Program. Funds are available from the FY 2013

Statewide Contingency Fund #72313.

NEW PROGRAM AMOUNT: \$ 500,000

*ITEM 7ak: COUNTY: Maricopa Page 204

DISTRICT: Phoenix Construction

SCHEDULE: FY 2013

SECTION: Bridge Inspection Software TYPE OF WORK: Bridge Inspection Software

PROGRAM AMOUNT: New Project PROJECT MANAGER: Patrick Stone

PROJECT: SB452

REQUESTED ACTION: Establish a new bridge management software for \$94,000 in the

Highway Construction Program. Funds are available from the fol-

lowing sources. Identified in the MAG TIP as PHX13-106.

FY 2013 Bridge Replacement & Rehabilitation Fund #76213 (Local 125.9) \$87,000

FY 2013 Statewide Contingency Fund #72313 \$7,000

NEW PROGRAM AMOUNT: \$ 94,000

*ITEM 7al: COUNTY: Maricopa Page 206

DISTRICT: Phoenix Construction SCHEDULE: New Project Request

SECTION: Bridge Inspection Equipment Rental

TYPE OF WORK: Bridge Inspection PROGRAM AMOUNT: New Project PROJECT MANAGER: Patrick Stone

PROJECT: SB453

REQUESTED ACTION: Establish a new bridge inspection project for \$195,000 in the High-

way Construction Program. Funds are available from the FY 2013 Statewide Contingency Fund #72313. Identified in the MAG TIP as

PHX13-107.

NEW PROGRAM AMOUNT: \$ 195,000

*ITEM 7am: COUNTY: Maricopa Page 208

DISTRICT: Phoenix Construction SCHEDULE: New Project Request

SECTION: Bridge Inspection - Various Locations

TYPE OF WORK: Bridge Inspection PROGRAM AMOUNT: New Project PROJECT MANAGER: Patrick Stone

PROJECT: SB454

REQUESTED ACTION: Establish a new bridge inspection project for \$401,000 in the High-

way Construction Program. Funds are available from the FY 2013 Statewide Contingency Fund #72313. Identified in the MAG TIP as

PHX13-933.

NEW PROGRAM AMOUNT: \$ 401,000

*ITEM 7an: COUNTY: Maricopa Page 210

DISTRICT: Phoenix Construction

SCHEDULE: FY 2013

SECTION: Broadway Rd and Priest Dr. Intersection

TYPE OF WORK: Road Intersection Improvements

PROGRAM AMOUNT: New Project

PROJECT MANAGER: Kaveh Behbahani

PROJECT: SH53801C

REQUESTED ACTION: Establish a new construction project for \$217,000 in the Highway

Construction Program. Funds are available from the following

sources. Identified in the MAG TIP as TMP12-119

FY 2013 Highway Safety Improvement Program #72813 (Local 132.9) \$ 134,000
FY 2013 Highway Safety Improvement Program #72813 (State 132.0) \$ 70,000
Local Match from the City of Tempe \$ 13,000
NEW PROGRAM AMOUNT: \$ 217,000

*ITEM 7ao: ROUTE NO: I-8 @ MP 12.0 Page 212

COUNTY: Yuma DISTRICT: Yuma

SCHEDULE: New Project Request

SECTION: Fortuna TI

TYPE OF WORK: Signal Coordination

PROGRAM AMOUNT: New Project PROJECT MANAGER: Ann Phillips

PROJECT: HX248

REQUESTED ACTION: Establish a new signal coordination project for \$35,000 in Highway

Construction Program. Funds are available from the FY 2013 Traf-

fic Signals Fund #71213.

NEW PROGRAM AMOUNT: \$ 35,000

*ITEM 7ap: ROUTE NO: SR 189 @ MP 2.0 Page 214

COUNTY: Santa Cruz DISTRICT: Tucson

SCHEDULE: New Project Request

SECTION: SR 189 / I-19

TYPE OF WORK: Design Dual Left Turn Lane

PROGRAM AMOUNT: New Project PROJECT MANAGER: Steve Mishler

PROJECT: H866001D

REQUESTED ACTION: Establish a new design project for \$50,000 in the Highway Con-

struction Program. Funds are available from the FY 2013

Statewide Contingency Fund #72313.

NEW PROGRAM AMOUNT: \$ 50,000

*ITEM 7aq: ROUTE NO: US 89 @ MP 467.48 Page 216

COUNTY: Coconino DISTRICT: Flagstaff

SCHEDULE: New Project Request
SECTION: Wash Bridge Str #696
TYPE OF WORK: Design Scour Retrofit

PROGRAM AMOUNT: New Project
PROJECT MANAGER: Mahmud Hasan

PROJECT: H862801D

REQUESTED ACTION: Establish a new design project for \$173,000 in the Highway Con-

struction Program. Funds are available from the FY 2013 Bridge Replacement and Rehabilitation Fund #76213 (Local 125.9).

NEW PROGRAM AMOUNT: \$ 173,000

*ITEM 7ar: ROUTE NO: SR 89A @ MP 349.0 Page 218

COUNTY: Yavapai DISTRICT: Prescott SCHEDULE: FY 2013

SECTION: At SR 260 Intersection

TYPE OF WORK: Intersection Improvement

ADVERTISEMENT DATE: 06/27/2013
PROGRAM AMOUNT: New Project
PROJECT MANAGER: Michael Andazola

PROJECT: H830101C

REQUESTED ACTION: Establish a new construction project for \$224,000 in the Highway

Construction Program. Funds are available from the FY 2013 Traffic

Signal Fund #71213.

NEW PROGRAM AMOUNT: \$ 224,000

*ITEM 7as: ROUTE NO: SR 95 @ MP 190.0 Page 219

COUNTY: Mohave DISTRICT: Kingman

SCHEDULE: New Project Request
SECTION: London Bridge Rd to I-40
TYPE OF WORK: Right of Way Fencing

ADVERTISEMENT DATE: 06/28/2013
PROGRAM AMOUNT: New Project
PROJECT MANAGER: Michael Andazola

PROJECT: H846301C

REQUESTED ACTION: Establish a new fencing project for \$1,400,000 in the Highway Con-

struction Program. Funds are available from the FY 2013 Statewide

Contingency Fund #72313.

NEW PROGRAM AMOUNT: \$ 1,400,000

*ITEM 7at: COUNTY: Graham Page 220

DISTRICT: Safford SCHEDULE: FY 2013

SECTION: Graham County Reay Lane Ditch Relocation

TYPE OF WORK: Design

PROGRAM AMOUNT: New Project
PROJECT MANAGER: Trent Thatcher

PROJECT: SH57103D

JPA: 12-133 with the South Eastern Arizona Governments Organization

REQUESTED ACTION: Establish a new design project for \$73,000 in the Highway Construc-

tion Program. Funds are available from the FY 2013 High Risk Rural

Roads Fund #72713.

Assigned TIP Number is GGH13-04.

NEW PROGRAM AMOUNT: \$ 73,000

Airports:

*ITEM 7au: AIRPORT NAME: Tucson International Page 222

SPONSOR: Tucson Airport Authority

AIRPORT CATEGORY: Commercial Service

SCHEDULE: FY 2013 – 2017

PROJECT #: E2S1W

PROGRAM AMOUNT: Change Project PROJECT MANAGER: Nancy Wiley

Install Taxiway Lighting & Lighted Signs: Taxiway A13 (S of Rwy 11R), Taxiway D1 (W of Rwy 21 to PP2), GA Ramp at ATCT, Taxiway A5 (Rwy 11R to Bombardier): Replace remaining Taxiway Edge Light recabling;

PROJECT DESCRIPTION: Grounding Signs/P.

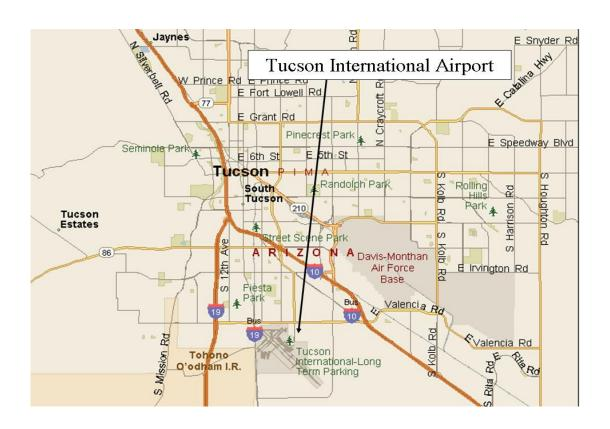
REQUESTED ACTION: Recommend STB approval.

FUNDING SOURCES: FAA \$0

 Sponsor
 \$90,819

 State
 \$817,379

Total Program \$908,198



PRB Item #: 46

ARIZONA DEPARTMENT OF TRANSPORTATION INTERMODAL TRANSPORTATION DIVISION WEB PRB REQUEST FORM (version 3.0)

1. PRB MEETING DATE:05/21/2013

2. Phone Teleconference?No Video Teleconference?No At Phone #:

GENERAL INFORMATION

4. Project Manager / Presenter Information: 3. Form Date:

05/24/2013 Lisa Pounds (602) 712-8088

5. Form Created By:

9000 Division Director-Highways Lisa Pounds

205 S 17th Ave, 1ST F, 102A

PROJECT INFORMATION

6. Project Location / Name: 7. Type of Work:

Transfer Subprogram Funds N/A

8. CPS Id: 9. District: 10. Route: **11. County:** 12. Beg MP: 13. TRACS #: 14. Len (mi.): 15. Fed ID #:

(Tracs# not in Adv)

PROJECT REQUEST SUMMARY

17. Original Program Item # (Current 5 Yr Program):

18b. Total Program Budget 18. Current Approved 18a. (+/-) Program Budget Program Budget (in \$000): Request (in \$000): After Request (in \$000):

2,481 0 2.481

19. Currently Approved Budget Funding List: 19a. New / Budget Change Request Funding List:

Amount (in \$000): Comments:	150	Fund Item #: 71313 Details: FY:2013-SIGNAL WAREHOUSE-Signal Warehouse & RPMs	Amount (in \$000): -150 Comments:	Fund Item #: 71313 Details: FY:2013-SIGNAL WAREHOUSE-Signal Warehouse & RPMs
Amount (in \$000): Comments:	268	Fund Item #: 72913 Details: FY:2013-STATE PLANNING & RESEARCH-Planning Support	Amount (in \$000): -268 Comments:	Fund Item #: 72913 Details: FY:2013-STATE PLANNING & RESEARCH-Planning Support
Amount (in \$000): Comments:	100	Fund Item #: 74513 Details: FY:2013-PRIVITIZATION-Alter native Funding / Public Private Partnerships (P3)	Amount (in \$000): -100 Comments:	Fund Item #: 74513 Details: FY:2013-PRIVITIZATION-Alter native Funding / Public Private Partnerships (P3)
Amount (in \$000): Comments:	39	Fund Item #: 75313 Details: FY:2013-TRANSPORTATION ENHANCEMENT IMPROVEMENTS-Constructio n / Design	Amount (in \$000): -39 Comments:	Fund Item #: 75313 Details: FY:2013-TRANSPORTATION ENHANCEMENT IMPROVEMENTS-Constructio n / Design
Amount (in \$000): Comments:	814	Fund Item #: 77813 Details: FY:2013-STATE PLANNING & RESEARCH-Planning Support (State Match)	Amount (in \$000): -814 Comments:	Fund Item #: 77813 Details: FY:2013-STATE PLANNING & RESEARCH-Planning Support (State Match)
Amount (in \$000): Comments:	33	Fund Item #: 78613 Details: FY:2013-RECREATIONAL TRAILS PROGRAM-Recreational Trails Program	Amount (in \$000): -33 Comments:	Fund Item #: 78613 Details: FY:2013-RECREATIONAL TRAILS PROGRAM-Recreational Trails Program
Amount (in \$000): Comments:	100	Fund Item #: 79813 Details: FY:2013-ENVIRONMENTAL STEWARDSHIP-Environment al	Amount (in \$000): -100 Comments:	Fund Item #: 79813 Details: FY:2013-ENVIRONMENTAL STEWARDSHIP-Environment al
Amount (in \$000): Comments:	272	Fund Item #: 76513 Details: FY:2013-FEDERAL AGENCY SUPPORT-Resource Agency Supplemental Support	Amount (in \$000): -272 Comments:	Fund Item #: 76513 Details: FY:2013-FEDERAL AGENCY SUPPORT-Resource Agency Supplemental Support
Amount (in \$000): Comments:	439	Fund Item #: 72713 Details: FY:2013-HIGH RISK RURAL ROADS-Safety	Amount (in \$000): -439 Comments:	Fund Item #: 72713 Details: FY:2013-HIGH RISK RURAL ROADS-Safety
Amount (in \$000): Comments:	266	Fund Item #: 78613 Details: FY:2013-RECREATIONAL TRAILS PROGRAM-Recreational Trails Program	Amount (in \$000): -266 Comments:	Fund Item #: 78613 Details: FY:2013-RECREATIONAL TRAILS PROGRAM-Recreational Trails Program

Amount (in \$000): 2,481

Comments:

72313 Fund Item #:

Details:

FY:2013-CONTINGENCY-Pro gram Cost Adjustments

20. JPA #s:

CURRENTLY APPROVED SCHEDULE	CHANGE REQUEST / NEW PROJECT SCHEDULE
21. Current Fiscal Year:	21a. Request Fiscal Year to:
22. Current Bid Pkg Ready Date:	22a. Request Bid Pkg Ready Date to:
23. Current Bid Adv Date:	23a. Request Bid Adv Date to:

ADDITIONAL DETAILS

24a. Scope Changed?No	24c. Work Type Changed?No
24b. Project Name/Location Changed?No	24d. What is the current Stage?N/A
Have ENVIRONMENTAL Clearance?NO	Have MATERIALS Memo?NO
Have U&RR Clearance?NO	Have C&S Approval?NO
Have R/W Clearance?NO	Have CUSTOMIZED Schedule?NO
Scoping Document Completed?NO	

25. DESCRIPTION OF REQUEST:

Transfer funds from subprograms to 72313 Contingency Fund

26. JUSTIFICATION:

Funds in these subprograms will not be needed before June 30, 2013. By moving funds to contingency the monies can be transferred to FY 13 Projects that are ready to proceed.

27. CONCERNS OF THE PROJECT TEAM REGARDING THE REQUEST:

28. OTHER ALTERNATIVES:

REQUESTED ACTIONS:	APPROVED/RECOMMENDED ACTIONS:

PRB Item #: 09

ARIZONA DEPARTMENT OF TRANSPORTATION INTERMODAL TRANSPORTATION DIVISION

WEB PRB REQUEST FORM (version 3.0)

At Phone #:

1. PRB MEETING DATE:05/21/2013

2. Phone Teleconference?No

Video Teleconference?No

Click here to view all previous PRB Actions for this project

GENERAL INFORMATION

4. Project Manager / Presenter Information: 3. Form Date:

05/30/2013 Frank Hakari (602) 712-7468

Frank Hakari

9235 Proj Mgmt Grp-Const Chrgs 5. Form Created By:

205 S 17th Ave, 295, 614E

PROJECT INFORMATION

6. Project Location / Name: 7. Type of Work:

DEEP WELL RANCH ROAD TO SOUTH CHINO VALLEY CONSTRUCT ROADWAY WIDENING

13. TRACS #: 8. CPS Id: 9. District: 10. Route: **11. County:** 12. Beg MP: 14. Len (mi.): 15. Fed ID #:

TE1J Prescott Yavapai 320.4 H803901C 4.97 STP-089-B(203

)S

PROJECT REQUEST SUMMARY

10116 17. Original Program Item # (Current 5 Yr Program):

18. Current Approved 18a. (+/-) Program Budget 18b. Total Program Budget Program Budget (in \$000): Request (in \$000): After Request (in \$000):

18.000 7.200 25.200

19. Currently Approved Budget Funding List: 19a. New / Budget Change Request Funding List: Amount (in \$000): 18,000 Fund Item #: 10116 Amount (in \$000): -18,000 Fund Item #: OTHR14 Comments: Details: Details: Comments: **RURAL CORRIDOR** FY:2014-DEEP WELL RANCH FY:0-.-. RECONSTRUCTION ROAD TO SOUTH CHINO VALLEY LIMITS-Widen Amount (in \$000): 633 Fund Item #: OTHR13 corridor to improve capacity, Comments: Details: operations and safety FY:0-.-. 633 Fund Item #: OTHR14 Amount (in \$000): Comments: Details: FY:0-.-. 633 Fund Item #: OTHR15 Amount (in \$000): Details: Comments: FY:0-.-. Amount (in \$000): 23,301 Fund Item #: 72313 Comments: Details: FY:2013-CONTINGENCY-Pro gram Cost Adjustments

20. JPA #s: 11-202, 12117

ALL of the JPA(s) been signed? Yes ADOT will advertise this project? Yes

CURRENTLY APPROVED SCHEDULE CHANGE REQUEST / NEW PROJECT SCHEDULE

21. Current Fiscal Year: 14 21a. Request Fiscal Year to: 13

 22. Current Bid Pkg Ready Date:
 06/01/2013
 22a. Request Bid Pkg Ready Date to:
 06/06/2013

 23. Current Bid Adv Date:
 07/01/2013
 23a. Request Bid Adv Date to:
 06/28/2013

ADDITIONAL DETAILS

24a. Scope Changed?No	24c. Work Type Changed?No
24b. Project Name/Location Changed?No	24d. What is the current Stage? Post Stage IV
Have ENVIRONMENTAL Clearance? YES	Have MATERIALS Memo? YES
Have U&RR Clearance?NO	Have C&S Approval?YES
Have R/W Clearance? YES	Have CUSTOMIZED Schedule? YES
Scoping Document Completed? YES	

25. DESCRIPTION OF REQUEST:

Change FY from FY14 to FY13

Increase budget.

26. JUSTIFICATION:

Construction cost increase is due to additional construction of Deep Well Ranch Road, a new roundabout, and the ICAP.

Funding is available in FY13 to advance the project. FY14 funding will remain in FY14.

Construction Cost Estimate \$23M

ICAP \$2.2M

27. CONCERNS OF THE PROJECT TEAM REGARDING THE REQUEST:

28. OTHER ALTERNATIVES:

REQUESTED ACTIONS:

Change in FY.

Update/Establish Schedule.

Request to be in PPAC Agenda for 5/29/2013.

Change in Budget.

APPROVED/RECOMMENDED ACTIONS:

Item(s) Approved. Subject to PPAC Approval.





ARIZONA DEPARTMENT OF TRANSPORTATION INTERMODAL TRANSPORTATION DIVISION

WEB PRB REQUEST FORM (version 3.0)

1. PRB MEETING DATE:05/21/2013

2. Phone Teleconference?No

At Phone #:

Video Teleconference?No

Click here to view all previous PRB Actions for this project

GENERAL INFORMATION

4. Project Manager / Presenter Information: 3. Form Date:

05/30/2013 Ken Ruffennach (602) 712-8938 9775 Bridge Management Section 205 S 17th Ave, 633E

5. Form Created By:

Ken Ruffennach

PROJECT INFORMATION

6. Project Location / Name: 7. Type of Work:

LIMESTONE WASH BRIDGE #20048 **BRIDGE REPLACEMENT**

11. County: 13. TRACS #: 14. Len (mi.): 8. CPS Id: 9. District: 10. Route: 12. Beg MP: 15. Fed ID #: VM1K Holbrook 87 Coconino 323.85 H807701C 0.14 087-C(203)A

PROJECT REQUEST SUMMARY

16114 17. Original Program Item # (Current 5 Yr Program):

18. Current Approved 18a. (+/-) Program Budget 18b. Total Program Budget Program Budget (in \$000): Request (in \$000): After Request (in \$000):

200 1.900 1.700

19a. New / Budget Change Request Funding List: 19. Currently Approved Budget Funding List:

Amount (in \$000): 1,700 Fund Item #: 16114 Amount (in \$000): -1,700 Fund Item #: OTHR14

Comments: Details: Comments: Details:

FY:2014-LIMESTONE WASH FY:0-.-. BRIDGE, STR #244-Bridge

Replacement Amount (in \$000): 1,900 Fund Item #: 72313

> Details: Comments:

FY:2013-CONTINGENCY-Pro

gram Cost Adjustments

I certify that I have verified AND received approval for ALL of the new Funding Sources listed above.

20. JPA #s:

CURRENTLY APPROVED SCHEDULE CHANGE REQUEST / NEW PROJECT SCHEDULE 21. Current Fiscal Year: 14 21a. Request Fiscal Year to: 13 22. Current Bid Pkg Ready Date: 22a. Request Bid Pkg Ready Date to: 06/01/2013 06/28/2013 23. Current Bid Adv Date: 23a. Request Bid Adv Date to:

ADDITIONAL DETAILS

24a. Scope Changed?No	24c. Work Type Changed?No
24b. Project Name/Location Changed?No	24d. What is the current Stage? Post Stage IV
Have ENVIRONMENTAL Clearance? YES	Have MATERIALS Memo?YES
Have U&RR Clearance?YES	Have C&S Approval? YES
Have R/W Clearance?YES	Have CUSTOMIZED Schedule?YES
Scoping Document Completed? YES	

25. DESCRIPTION OF REQUEST:

- Move project from FY14 to FY13.
- Increase Budget.

26. JUSTIFICATION:

- Project has all clearances and will be ready to advertise in June 2013.
- Additional \$200k needed based on Final Construction Cost Estimate.

Funding is available in FY13 to advance the project. FY14 funding will remain in FY14.

27. CONCERNS OF THE PROJECT TEAM REGARDING THE REQUEST:

28. OTHER ALTERNATIVES:

REQUESTED ACTIONS:

Change in FY.
Update/Establish Schedule.
Request to be in PPAC Agenda for 5/29/2013.
Change in Budget.

APPROVED/RECOMMENDED ACTIONS:

Item(s) Approved. Subject to PPAC Approval.





ARIZONA DEPARTMENT OF TRANSPORTATION INTERMODAL TRANSPORTATION DIVISION

WEB PRB REQUEST FORM (version 3.0)

At Phone #:

1. PRB MEETING DATE:05/21/2013

2. Phone Teleconference?No

Video Teleconference?No

Click here to view all previous PRB Actions for this project

GENERAL INFORMATION

4. Project Manager / Presenter Information: 3. Form Date:

05/30/2013 Ken Ruffennach (602) 712-8938 9775 Bridge Management Section 205 S 17th Ave, , 633E 5. Form Created By:

Ken Ruffennach

6. Project Location / Name:

PROJECT INFORMATION

7. Type of Work: **DRIPPING SPRING BRIDGE #20068 BRIDGE REPLACEMENT**

8. CPS Id: 9. District: 10. Route: **11. County:** 12. Beg MP: 13. TRACS #: 14. Len (mi.): 15. Fed ID #: NH1L Globe Gila 147.6 H832201C 1.0 077-A(207)A

PROJECT REQUEST SUMMARY

17. Original Program Item # (Current 5 Yr Program):

18. Current Approved 18a. (+/-) Program Budget 18b. Total Program Budget Program Budget (in \$000): Request (in \$000): After Request (in \$000):

3.000 0 3.000

19. Currently Approved Budget Funding List: 19a. New / Budget Change Request Funding List:

Amount (in \$000): 3,000 Fund Item #: 15514 Amount (in \$000): -3,000Fund Item #: OTHR14

Comments: Details: Details: Comments: FY:2014-DRIPPING SPRINGS FY:0-.-.

BR, STR #398-Bridge

Replacement Amount (in \$000): 3,000 Fund Item #:

Details: Comments:

FY:2013-CONTINGENCY-Pro

gram Cost Adjustments

72313

I certify that I have verified AND received approval for ALL of the new Funding Sources listed above.

20. JPA #s:

CURRENTLY APPROVED SCHEDULE CHANGE REQUEST / NEW PROJECT SCHEDULE

21. Current Fiscal Year: 14 21a. Request Fiscal Year to: 13

22. Current Bid Pkg Ready Date: 22a. Request Bid Pkg Ready Date to: 06/01/2013 06/28/2013 23. Current Bid Adv Date: 23a. Request Bid Adv Date to:

ADDITIONAL DETAILS

24a. Scope Changed?No	24c. Work Type Changed?No
24b. Project Name/Location Changed?No	24d. What is the current Stage? Post Stage IV
Have ENVIRONMENTAL Clearance? YES	Have MATERIALS Memo? YES
Have U&RR Clearance?YES	Have C&S Approval?NO
Have R/W Clearance? YES	Have CUSTOMIZED Schedule?YES
Scoping Document Completed? YES	

25. DESCRIPTION OF REQUEST:

Move project from FY14 to FY13.

26. JUSTIFICATION:

Project will be ready to advertise in June 2013. Funding is available in FY13 to advance the project. FY14 funding will remain in

27. CONCERNS OF THE PROJECT TEAM REGARDING THE REQUEST:

28. OTHER ALTERNATIVES:

REQUESTED ACTIONS:

Change in FY. Update/Establish Schedule. Request to be in PPAC Agenda for 5/29/2013.

APPROVED/RECOMMENDED ACTIONS:

Item(s) Approved. Subject to PPAC Approval.





ARIZONA DEPARTMENT OF TRANSPORTATION INTERMODAL TRANSPORTATION DIVISION WER DRR DECLIEST FORM (version 2.0)

WEB PRB REQUEST FORM (version 3.0)

At Phone #:

1. PRB MEETING DATE:05/21/2013

2. Phone Teleconference?No

Video Teleconference?No

Click here to view all previous PRB Actions for this project

GENERAL INFORMATION

3. Form Date: 4. Project Manager / Presenter Information:

 05/30/2013
 Richard Galaska
 (602) 712-7989

 5. Form Created By:
 9575 Roadway Grp-Const Chrgs
 205 S 17th Ave, 129E, 615E

Richard Galaska

PROJECT INFORMATION

6. Project Location / Name: 7. Type of Work:

HOLBROOK - SUN VALLEY RR (5"TL, 3"PL) & AR-ACFC

9. District: 11. County: 12. Beg MP: 15. Fed ID #: 8. CPS Id: 10. Route: 13. TRACS #: 14. Len (mi.): SJ1K Holbrook 40 Navajo 290.2 H813101C 67 IM-040-D(219)T

PROJECT REQUEST SUMMARY

17. Original Program Item # (Current 5 Yr Program): 14614

 18. Current Approved
 18a. (+/-) Program Budget
 18b. Total Program Budget

 Program Budget (in \$000):
 Request (in \$000):
 After Request (in \$000):

 6.400
 4.117
 10.517

4,117

19. Currently Approved Budget Funding List: 19a. New / Budget Change Request Funding List:

Amount (in \$000): 6,400 Fund Item #: 14614 Amount (in \$000): -6,400 Fund Item #: OTHR14

Comments:Details:Comments:Details:FY:2014-HOLBROOK - SUNFY:0-,-.

VALLEY-RR (5" TL, 3" PL) &

AR-ACFC Amount (in \$000): 10,517 Fund Item #: 72313

Comments: Details:

FY:2013-CONTINGENCY-Pro

gram Cost Adjustments

I certify that I have verified AND received approval for ALL of the new Funding Sources listed above.

20. JPA #s:

CURRENTLY APPROVED SCHEDULE CHANGE REQUEST / NEW PROJECT SCHEDULE

21. Current Fiscal Year: 14 21a. Request Fiscal Year to: 13

 22. Current Bid Pkg Ready Date:
 06/03/2013
 22a. Request Bid Pkg Ready Date to:
 05/28/2013

 23. Current Bid Adv Date:
 07/01/2013
 23a. Request Bid Adv Date to:
 06/28/2013

ADDITIONAL DETAILS

24a. Scope Changed?No	24c. Work Type Changed?No
24b. Project Name/Location Changed?No	24d. What is the current Stage? Post Stage IV
Have ENVIRONMENTAL Clearance?NO	Have MATERIALS Memo? YES
Have U&RR Clearance?YES	Have C&S Approval?YES
Have R/W Clearance? YES	Have CUSTOMIZED Schedule? YES
Scoping Document Completed? YES	

25. DESCRIPTION OF REQUEST:

Move the project fiscal year from FY 14 to FY 13

Increase budget.

26. JUSTIFICATION:

Increase in budget is due to programming project before final scoping was completed. Funding is available in FY13 to advance the project. FY14 funding will remain in FY14.

27. CONCERNS OF THE PROJECT TEAM REGARDING THE REQUEST:

Environmental clearance is slated to be delivered in late May.

28. OTHER ALTERNATIVES:

REQUESTED ACTIONS:

Change in FY.
Update/Establish Schedule.
Request to be in PPAC Agenda for 5/29/2013.
Change in Budget.

APPROVED/RECOMMENDED ACTIONS:





WEB PRB REQUEST FORM (version 3.0)

1. PRB MEETING DATE:05/07/2013

2. Phone Teleconference?No

At Phone #:

Video Teleconference?No

Click here to view all previous PRB Actions for this project

GENERAL INFORMATION

4. Project Manager / Presenter Information: 3. Form Date:

05/10/2013 Jaya Velagapudi (602) 712-7653 5. Form Created By:

Jaya Velagapudi

9235 Proj Mgmt Grp-Const Chrgs

205 S 17th Ave, 295, 614E

PROJECT INFORMATION

6. Project Location / Name:

HOLBROOK - SUN VALLEY

7. Type of Work:

FENCING AND CATTLE GUARDS

9. District: 11. County: 13. TRACS #: 8. CPS Id: 10. Route: 12. Beg MP: 14. Len (mi.): 15. Fed ID #:

CL1M Holbrook 40 Navajo 290.0 6.8 IM

(Tracs# not in Adv)

PROJECT REQUEST SUMMARY

17. Original Program Item # (Current 5 Yr Program): 16913

18. Current Approved 18a. (+/-) Program Budget 18b. Total Program Budget Program Budget (in \$000): Request (in \$000): After Request (in \$000):

-160

19. Currently Approved Budget Funding List: 19a. New / Budget Change Request Funding List:

Amount (in \$000): 160 Fund Item #: 16913 Amount (in \$000): Fund Item #: 72313

Comments: Details: Comments: Details:

FY:2013-HOLBROOK-SUN FY:2013-CONTINGENCY-Pro

VALLEY-Fencing & Cattle gram Cost Adjustments

Guards

I certify that I have verified AND received approval for ALL of the new Funding Sources listed above.

20. JPA #s:

CURRENTLY APPROVED SCHEDULE CHANGE REQUEST / NEW PROJECT SCHEDULE

21. Current Fiscal Year: 13 21a. Request Fiscal Year to:

22. Current Bid Pkg Ready Date: **TBD** 22a. Request Bid Pkg Ready Date to:

23. Current Bid Adv Date: **TBD** 23a. Request Bid Adv Date to:

ADDITIONAL DETAILS

24a. Scope Changed?No	24c. Work Type Changed? No
24b. Project Name/Location Changed?No	24d. What is the current Stage? N/A
Have ENVIRONMENTAL Clearance?NO	Have MATERIALS Memo?NO
Have U&RR Clearance?NO	Have C&S Approval?NO
Have R/W Clearance?NO	Have CUSTOMIZED Schedule?NO
Scoping Document Completed?NO	

25. DESCRIPTION OF REQUEST:

Delete the project.

26. JUSTIFICATION:

Holbrook District has requested to add this District Minor scope of work to H8131 I-40 Holbrook-Sun Valley Pavement Preservation Project - programmed for FY-14 construction. Funding for construction of this District Minor project is set aside in the tentative program in FY-14.

27. CONCERNS OF THE PROJECT TEAM REGARDING THE REQUEST:

28. OTHER ALTERNATIVES:

REQUESTED ACTIONS:

Delete Project.

Request to be in PPAC Agenda for 5/29/2013.

APPROVED/RECOMMENDED ACTIONS:



PRB Item #: 06

ARIZONA DEPARTMENT OF TRANSPORTATION INTERMODAL TRANSPORTATION DIVISION

WEB PRB REQUEST FORM (version 3.0)

1. PRB MEETING DATE:04/23/2013 2. Phone Teleconference?No At Phone #:

Video Teleconference?No Click here to view all previous PRB Actions for this project

GENERAL INFORMATION

4. Project Manager / Presenter Information: 3. Form Date:

04/24/2013 Jaya Velagapudi (602) 712-7653 9235 Proj Mgmt Grp-Const Chrgs 205 S 17th Ave, 295, 614E 5. Form Created By:

Jaya Velagapudi

PROJECT INFORMATION

6. Project Location / Name: 7. Type of Work: EAST WINSLOW TI PE PH 1 & 2

8. CPS Id: 9. District: 11. County: 10. Route: 12. Beg MP: 13. TRACS #: 14. Len (mi.): 15. Fed ID #:

CK1M Holbrook 40 Navajo 225.7 IM

(Tracs# not in Adv)

PROJECT REQUEST SUMMARY

17. Original Program Item # (Current 5 Yr Program): 16613

18. Current Approved 18a. (+/-) Program Budget 18b. Total Program Budget Program Budget (in \$000): Request (in \$000): After Request (in \$000):

-200

19. Currently Approved Budget Funding List: 19a. New / Budget Change Request Funding List:

Amount (in \$000): 200 Fund Item #: 16613 Amount (in \$000): Fund Item #: 72313

Comments: Details: **Details:** Comments:

FY:2013-EAST WINSLOW FY:2013-CONTINGENCY-Pro

TI-PE, PH 1 & 2 gram Cost Adjustments

I certify that I have verified AND received approval for ALL of the new Funding Sources listed above.

20. JPA #s:

CURRENTLY APPROVED SCHEDULE CHANGE REQUEST / NEW PROJECT SCHEDULE

21. Current Fiscal Year: 13 21a. Request Fiscal Year to:

22. Current Bid Pkg Ready Date: **TBD** 22a. Request Bid Pkg Ready Date to:

TBD 23. Current Bid Adv Date: 23a. Request Bid Adv Date to:

ADDITIONAL DETAILS

24a. Scope Changed?No	24c. Work Type Changed?No
24b. Project Name/Location Changed? No	24d. What is the current Stage?N/A
Have ENVIRONMENTAL Clearance?NO	Have MATERIALS Memo?NO
Have U&RR Clearance?NO	Have C&S Approval?NO
Have R/W Clearance?NO	Have CUSTOMIZED Schedule?NO
Scoping Document Completed?NO	

25. DESCRIPTION OF REQUEST:

Delete project.

Delete Project.

26. JUSTIFICATION:

This is not a high priority project for the Holbrook District. The \$1,000k programmed for Construction in FY15 will be reprioritized in the Five Year Program.

27. CONCERNS OF THE PROJECT TEAM REGARDING THE REQUEST:

28. OTHER ALTERNATIVES:

REQUESTED ACTIONS:

Request to be in PPAC Agenda for 5/29/2013.

APPROVED/RECOMMENDED ACTIONS:

Item(s) Approved. Subject to PPAC Approval.



Page 149 of 266



WEB PRB REQUEST FORM (version 3.0)

At Phone #:

Design

1. PRB MEETING DATE:05/21/2013

2. Phone Teleconference?No

Video Teleconference?No Click here to view all previous PRB Actions for this project

GENERAL INFORMATION

4. Project Manager / Presenter Information: 3. Form Date:

05/24/2013 Jaya Velagapudi (602) 712-7653 9235 Proj Mgmt Grp-Const Chrgs 205 S 17th Ave, 295, 614E 5. Form Created By:

Jaya Velagapudi

PROJECT INFORMATION

6. Project Location / Name: 7. Type of Work:

FISH WASH - CROSS CANYON

11. County: 15. Fed ID #: 8. CPS Id: 9. District: 10. Route: 12. Beg MP: 13. TRACS #: 14. Len (mi.):

SL1K Holbrook 264 Apache 450.0 H813301D 9.0 STP

PROJECT REQUEST SUMMARY

23713 17. Original Program Item # (Current 5 Yr Program):

18. Current Approved 18a. (+/-) Program Budget 18b. Total Program Budget Program Budget (in \$000): Request (in \$000): After Request (in \$000): 250 1.245

19a. New / Budget Change Request Funding List: 19. Currently Approved Budget Funding List:

Amount (in \$000): 320 Fund Item #: 23713 Amount (in \$000): 250 Fund Item #: 77713

Comments: Details: Comments: Details:

FY:2013-FISH WASH -FY:2013-ENVIRONMENTAL

CROSS CANYON-PE, PH 1 & SUPPORT 2, Design SERVICES-Support Services

Amount (in \$000): 675 Fund Item #: 72813

Comments: Details:

FY:2013-HIGHWAY SAFETY

IMPROVEMENT

PROGRAM-Safety

I certify that I have verified AND received approval for ALL of the new Funding Sources listed above.

20. JPA #s:

CURRENTLY APPROVED SCHEDULE CHANGE REQUEST / NEW PROJECT SCHEDULE

21. Current Fiscal Year: 15 21a. Request Fiscal Year to:

22. Current Bid Pkg Ready Date: **TBD** 22a. Request Bid Pkg Ready Date to:

TBD 23. Current Bid Adv Date: 23a. Request Bid Adv Date to:

ADDITIONAL DETAILS

24a. Scope Changed? No	24c. Work Type Changed?No
24b. Project Name/Location Changed?No	24d. What is the current Stage?N/A
Have ENVIRONMENTAL Clearance?NO	Have MATERIALS Memo?NO
Have U&RR Clearance?NO	Have C&S Approval?NO
Have R/W Clearance?NO	Have CUSTOMIZED Schedule?NO
Scoping Document Completed?NO	

25. DESCRIPTION OF REQUEST:

Increase budget.

26. JUSTIFICATION:

Budget increase needed to cover environmental data recovery expenses which were still in the early discovery phases when the budget was established. Data recovery is for shoulder widening.

Consultant - \$221k ICAP - \$29k

27. CONCERNS OF THE PROJECT TEAM REGARDING THE REQUEST:

28. OTHER ALTERNATIVES:

REQUESTED ACTIONS:

Request to be in PPAC Agenda for 5/29/2013 . Change in Budget.

APPROVED/RECOMMENDED ACTIONS:





ARIZONA DEPARTMENT OF TRANSPORTATION INTERMODAL TRANSPORTATION DIVISION WEB PRB REQUEST FORM (version 3.0)

1. PRB MEETING DATE:05/21/2013 2. Phone Teleconference?No At Phone #:

Video Teleconference?No Click here to view all previous PRB Actions for this project

GENERAL INFORMATION

4. Project Manager / Presenter Information: 3. Form Date:

05/24/2013 Jaya Velagapudi (602) 712-7653 9235 Proj Mgmt Grp-Const Chrgs 205 S 17th Ave, , 614E 5. Form Created By:

Giuly Caceres

PROJECT INFORMATION

6. Project Location / Name: 7. Type of Work: **BURNSIDE TO FISH WASH DESIGN**

8. CPS Id: 9. District: 11. County: 12. Beg MP: 14. Len (mi.): 15. Fed ID #: 10. Route: 13. TRACS #:

HR1L Holbrook 264 Apache 441.1 H824601D 9.0 **HSIP**

PROJECT REQUEST SUMMARY

18314 17. Original Program Item # (Current 5 Yr Program):

18. Current Approved 18a. (+/-) Program Budget 18b. Total Program Budget Program Budget (in \$000): Request (in \$000): After Request (in \$000):

1,101 500 1,601

19. Currently Approved Budget Funding List: 19a. New / Budget Change Request Funding List:

Amount (in \$000): Comments:	375	Fund Item #: Details: FY:2013-HIGH IMPROVEMEN PROGRAM-Sa	NT	Amount (in \$000): Comments:	49	Fund Item #: 77713 Details: FY:2013-ENVIRONMENTAL SUPPORT SERVICES-Support Services
Amount (in \$000): Comments:	24	Fund Item #: Details: FY:0	70111	Amount (in \$000): Comments:	451	Fund Item #: 76513 Details: FY:2013-FEDERAL AGENCY SUPPORT-Resource Agency
Amount (in \$000): Comments:	5	Fund Item #: Details: FY:0	70211			Supplemental Support
Amount (in \$000): Comments:	15	Fund Item #: Details: FY:0	70311			
Amount (in \$000): Comments:	11	Fund Item #: Details: FY:0	70511			
Amount (in \$000): Comments:	272	Fund Item #: Details: FY:0	70711			
Amount (in \$000): Comments:	5	Fund Item #: Details: FY:0	71111			
Amount (in \$000): Comments:	2	Fund Item #: Details: FY:0	72011			
Amount (in \$000): Comments:	343	Fund Item #: Details: FY:0	72811			
Amount (in \$000): Comments:	49	Fund Item #: Details: FY:0	77611			

I certify that I have verified AND received approval for ALL of the new Funding Sources listed above.

20. JPA #s:

CURRENTLY APPROVED SCHEDULE	CHANGE REQUEST / NEW PROJECT SCHEDULE
21. Current Fiscal Year: 13	21a. Request Fiscal Year to:
22. Current Bid Pkg Ready Date: TBD	22a. Request Bid Pkg Ready Date to:
23. Current Bid Adv Date: TBD	23a. Request Bid Adv Date to:

ADDITIONAL DETAILS

24a. Scope Changed?No	24c. Work Type Changed?No
24b. Project Name/Location Changed?No	24d. What is the current Stage? N/A
Have ENVIRONMENTAL Clearance?NO	Have MATERIALS Memo?NO
Have U&RR Clearance?NO	Have C&S Approval?NO
Have R/W Clearance?NO	Have CUSTOMIZED Schedule?NO
Scoping Document Completed?NO	

25. DESCRIPTION OF REQUEST:

Increase budget.

26. JUSTIFICATION:

Budget increase needed to cover environmental data recovery expenses which were still in the early discovery phases when the budget was established. Data recovery is for shoulder widening.

Consultant - \$452 ICAP - \$48

27. CONCERNS OF THE PROJECT TEAM REGARDING THE REQUEST:

28. OTHER ALTERNATIVES:

REQUESTED ACTIONS:

Request to be in PPAC Agenda for 5/29/2013 . Change in Budget.

APPROVED/RECOMMENDED ACTIONS:





At Phone #:

WEB PRB REQUEST FORM (version 3.0)

1. PRB MEETING DATE:04/23/2013

2. Phone Teleconference?No

Video Teleconference?No

Click here to view all previous PRB Actions for this project

GENERAL INFORMATION

3. Form Date: 4. Project Manager / Presenter Information:

04/24/2013 Bret Anderson (602) 712-8144 3011 Mpd Admin Direct 206 S 17th Ave, 371, 310B 5. Form Created By:

Bret Anderson

PROJECT INFORMATION

6. Project Location / Name: 7. Type of Work:

FAIN ROAD TO SR-169 CORRIDOR LOCATION REPORT FOR RTE EVALUATION

9. District: 8. CPS Id: 10. Route: **11. County:** 12. Beg MP: 13. TRACS #: 14. Len (mi.): 15. Fed ID #:

DK1M Prescott 89A Yavapai 330.0 15.0 STP

PROJECT REQUEST SUMMARY

14113 17. Original Program Item # (Current 5 Yr Program):

(Tracs# not in Adv)

18. Current Approved 18a. (+/-) Program Budget 18b. Total Program Budget Request (in \$000): Program Budget (in \$000): After Request (in \$000):

-400

19. Currently Approved Budget Funding List: 19a. New / Budget Change Request Funding List:

Amount (in \$000): 400 14113 Amount (in \$000): 72313 Fund Item #: Fund Item #:

Comments: Details: Comments: Details:

FY:2013-Fain Road to FY:2013-CONTINGENCY-Pro

SR-169-Corridor Location gram Cost Adjustments

Report for Route Evaluation

20. JPA #s:

CURRENTLY APPROVED SCHEDULE CHANGE REQUEST / NEW PROJECT SCHEDULE

21. Current Fiscal Year: 13 21a. Request Fiscal Year to:

22. Current Bid Pkg Ready Date: 22a. Request Bid Pkg Ready Date to:

23a. Request Bid Adv Date to: 23. Current Bid Adv Date:

ADDITIONAL DETAILS

24a. Scope Changed?No 24c. Work Type Changed?No 24b. Project Name/Location Changed? No 24d. What is the current Stage? N/A **Have ENVIRONMENTAL Clearance?**NO Have MATERIALS Memo?NO Have U&RR Clearance?NO Have C&S Approval?NO Have R/W Clearance?NO Have CUSTOMIZED Schedule?NO

25. DESCRIPTION OF REQUEST:

Delete the project. Move money to Contingency Fund.

26. JUSTIFICATION:

Request from CYMPO to delete the project and use the funding on State Route 69 project from Prescott Canyon Drive to Prescott Lakes Parkway which is a higher priority project. The District Engineer supports CYMPO's request.

27. CONCERNS OF THE PROJECT TEAM REGARDING THE REQUEST:

Scoping Document Completed?NO

28. OTHER ALTERNATIVES:

REQUESTED ACTIONS: APPROVED/RECOMMENDED ACTIONS:

Request to be in PPAC Agenda for 5/29/2013. Item(s) Approved. Subject to PPAC Approval.

Change in Budget.



ARIZONA DEPARTMENT OF TRANSPORTATION INTERMODAL TRANSPORTATION DIVISION WEB PRB REQUEST FORM (version 3.0)

1. PRB MEETING DATE:04/23/2013 At Phone #:

2. Phone Teleconference?No Video Teleconference?No

GENERAL INFORMATION

4. Project Manager / Presenter Information: 3. Form Date:

04/25/2013 Bret Anderson (602) 712-8144

5. Form Created By:

Jason Hafner

3011 Mpd Admin Direct 206 S 17th Ave, 371, 310B

PROJECT INFORMATION

6. Project Location / Name: 7. Type of Work:

Prescott Canyon Dr - Prescott Lakes Pkwy Scoping

14. Len (mi.): 8. CPS Id: 9. District: 10. Route: **11. County:** 12. Beg MP: 13. TRACS #: 15. Fed ID #:

> Prescott Yavapai 293.8

> > (Tracs# not in Adv)

PROJECT REQUEST SUMMARY

17. Original Program Item # (Current 5 Yr Program):

18. Current Approved 18a. (+/-) Program Budget 18b. Total Program Budget Request (in \$000): After Request (in \$000): Program Budget (in \$000):

400

19. Currently Approved Budget Funding List: 19a. New / Budget Change Request Funding List:

Amount (in \$000): Fund Item #: Amount (in \$000): 400 Fund Item #: 72313

Comments: Details: Comments: Details:

FY:2013-CONTINGENCY-Pro

gram Cost Adjustments

20. JPA #s:

CURRENTLY APPROVED SCHEDULE CHANGE REQUEST / NEW PROJECT SCHEDULE

21. Current Fiscal Year: 21a. Request Fiscal Year to:

22. Current Bid Pkg Ready Date: 22a. Request Bid Pkg Ready Date to:

23. Current Bid Adv Date: 23a. Request Bid Adv Date to:

ADDITIONAL DETAILS

24a. Scope Changed? No 24c. Work Type Changed? No 24b. Project Name/Location Changed? No 24d. What is the current Stage? N/A **Have ENVIRONMENTAL Clearance?**NA **Have MATERIALS Memo?**NA Have U&RR Clearance?NA Have C&S Approval?NA Have CUSTOMIZED Schedule?NA Have R/W Clearance?NA

Scoping Document Completed?NA

25. DESCRIPTION OF REQUEST:

Establish a new Project.

26. JUSTIFICATION:

CYMPO requested this project be Scoped in place of the 89A Fain Rd - SR-189 because it has a higher priority. The District Engineer supports CYMPO's request.

27. CONCERNS OF THE PROJECT TEAM REGARDING THE REQUEST:

28. OTHER ALTERNATIVES:

REQUESTED ACTIONS:

Establish a New Project.

Request to be in PPAC Agenda for 5/29/2013.

APPROVED/RECOMMENDED ACTIONS:

Item(s) Approved. Subject to PPAC Approval.



Page 156 of 266



WEB PRB REQUEST FORM (version 3.0)

1. PRB MEETING DATE:05/21/2013

2. Phone Teleconference?No

At Phone #:

Video Teleconference?No Click here to view all previous PRB Actions for this project

GENERAL INFORMATION

4. Project Manager / Presenter Information: 3. Form Date:

05/30/2013 Chris Puleo (602) 712-7992

Lisa Pounds

9575 Roadway Grp-Const Chrgs 5. Form Created By:

205 S 17th Ave, 113E, 615E

PROJECT INFORMATION

6. Project Location / Name: 7. Type of Work:

Moenkopi Wash - Hidden Springs 2.5" AC OVERLAY AND 1/2" AR-ACFC

11. County: 15. Fed ID #: 8. CPS Id: 9. District: 10. Route: 12. Beg MP: 13. TRACS #: 14. Len (mi.): RR1K Flagstaff 89 Coconino 476.6 H811601C 84 STP-089-D(203

(Tracs# not in Adv)

)T

PROJECT REQUEST SUMMARY

17. Original Program Item # (Current 5 Yr Program):

18. Current Approved 18a. (+/-) Program Budget 18b. Total Program Budget Program Budget (in \$000): Request (in \$000): After Request (in \$000):

-336

19. Currently Approved Budget Funding List: 19a. New / Budget Change Request Funding List:

Amount (in \$000): 336 Fund Item #: 13313 Amount (in \$000): Fund Item #: 72313

Comments: Details: Comments: Details:

District Minor FY:0-.-. FY:2013-CONTINGENCY-Pro gram Cost Adjustments

20. JPA #s:

CURRENTLY APPROVED SCHEDULE CHANGE REQUEST / NEW PROJECT SCHEDULE

21. Current Fiscal Year: 2013 21a. Request Fiscal Year to:

22. Current Bid Pkg Ready Date: 22a. Request Bid Pkg Ready Date to:

23. Current Bid Adv Date: 23a. Request Bid Adv Date to:

ADDITIONAL DETAILS

24a. Scope Changed? No 24c. Work Type Changed? No 24b. Project Name/Location Changed? No 24d. What is the current Stage? Stage III **Have ENVIRONMENTAL Clearance?**NO **Have MATERIALS Memo?**NO Have U&RR Clearance? YES Have C&S Approval?NO Have CUSTOMIZED Schedule?NO Have R/W Clearance?YES **Scoping Document Completed?**NO

25. DESCRIPTION OF REQUEST:

Defer the project for FY 13.

26. JUSTIFICATION:

The project was moved to FY 14 and the funds are being used on higher district priorities.

27. CONCERNS OF THE PROJECT TEAM REGARDING THE REQUEST:

28. OTHER ALTERNATIVES:

REQUESTED ACTIONS:

Reguest to be in PPAC Agenda for 5/29/2013.

Change in Budget.

APPROVED/RECOMMENDED ACTIONS:

PRB Item #: 05

ARIZONA DEPARTMENT OF TRANSPORTATION INTERMODAL TRANSPORTATION DIVISION

WEB PRB REQUEST FORM (version 3.0)

1. PRB MEETING DATE:05/14/2013

2. Phone Teleconference?No

At Phone #:

Video Teleconference?No

Click here to view all previous PRB Actions for this project

GENERAL INFORMATION

4. Project Manager / Presenter Information: 3. Form Date:

05/21/2013 Stephanie Neves (602) 712-4353 9385 Right Of Way Group 205 S 17th Ave, , 612E 5. Form Created By:

Stephanie Neves

Comments:

PROJECT INFORMATION

6. Project Location / Name: 7. Type of Work: Salt River - Baseline Rd Advance Acquisition

8. CPS Id: 9. District: 11. County: 10. Route: 12. Beg MP: 13. TRACS #: 14. Len (mi.): 15. Fed ID #:

HC1L Phoenix 10 Maricopa 151 H744101R 5.6

PROJECT REQUEST SUMMARY

17. Original Program Item # (Current 5 Yr Program):

18. Current Approved 18a. (+/-) Program Budget 18b. Total Program Budget Program Budget (in \$000): Request (in \$000): After Request (in \$000):

133.316 -25.000 108.316

19. Currently Approved Budget Funding List: 19a. New / Budget Change Request Funding List:

Amount (in \$000): 29 Fund Item #: 43210 Amount (in \$000): -25,000 Fund Item #: OTHR13

Comments: Details: Details: Comments:

FY:0-.-. FY:0-.-. 44313 - line item in 5 yr plan

Amount (in \$000): 42,828 Fund Item #: 44810

FY:0-.-.

Amount (in \$000): 65,558 Fund Item #: 44911 Comments: Details:

Details:

FY:0-.-.

Amount (in \$000): 190 Fund Item #: 427UW

Details: Comments:

FY:0-.-.

Amount (in \$000): 30 Fund Item #: 17206

Comments: Details:

FY:0-.-.

Amount (in \$000): 16,235 Fund Item #: 17206

Comments: Details:

FY:0-.-.

Amount (in \$000): 53 Fund Item #: 42710

Comments: Details:

FY:0-.-.

Amount (in \$000): 8,393 Fund Item #: 44911

Comments: Details: FY:0-.-.

20. JPA #s:

CURRENTLY APPROVED SCHEDULE	CHANGE REQUEST / NEW PROJECT SCHEDULE
21. Current Fiscal Year:	21a. Request Fiscal Year to:
22. Current Bid Pkg Ready Date:	22a. Request Bid Pkg Ready Date to:
23. Current Bid Adv Date:	23a, Request Bid Adv Date to:

ADDITIONAL DETAILS

24a. Scope Changed? No	24c. Work Type Changed?No
24b. Project Name/Location Changed?No	24d. What is the current Stage?N/A
Have ENVIRONMENTAL Clearance?NO	Have MATERIALS Memo?NO
Have U&RR Clearance?NO	Have C&S Approval?NO
Have R/W Clearance?NO	Have CUSTOMIZED Schedule?NO
Scoping Document Completed?NO	

25. DESCRIPTION OF REQUEST:

Decrease budget.

26. JUSTIFICATION:

Advance acquisition was placed on hold due to route under going new studies. Funds returned to RTP cash flow. Adjustments have been accounted for in the rebalancing of the current program.

27. CONCERNS OF THE PROJECT TEAM REGARDING THE REQUEST:

28. OTHER ALTERNATIVES:

D	\sim 1		C	rer	^ ^	\sim	Γ	NS:
К	w	JE	J	ᄄ	JH		IIU	. כעוי

Request to be in PPAC Agenda for 5/29/2013 . Change in Budget.

APPROVED/RECOMMENDED ACTIONS:





ARIZONA DEPARTMENT OF TRANSPORTATION INTERMODAL TRANSPORTATION DIVISION WEB PRB REQUEST FORM (version 3.0)

1. PRB MEETING DATE:05/14/2013

2. Phone Teleconference?No Video Teleconference?No At Phone #:

GENERAL INFORMATION

4. Project Manager / Presenter Information: 3. Form Date:

05/22/2013 Mary Hewitt (602) 712-4220 9221 Proj Mgmt Local Gov't Cons 1615 W Jackson St., EM11 5. Form Created By:

Mary Hewitt

PROJECT INFORMATION

6. Project Location / Name: 7. Type of Work: Local Government Manual Manual Creation

12. Beg MP: 8. CPS Id: 11. County: 13. TRACS #: 15. Fed ID #: 9. District: 10. Route: 14. Len (mi.):

> Statewide P740019P

PROJECT REQUEST SUMMARY

17. Original Program Item # (Current 5 Yr Program):

18. Current Approved 18a. (+/-) Program Budget 18b. Total Program Budget Program Budget (in \$000): Request (in \$000): After Request (in \$000): 102 485

19. Currently Approved Budget Funding List: 19a. New / Budget Change Request Funding List:

Amount (in \$000): 200 Fund Item #: 72910 Amount (in \$000): 102 Fund Item #: 72313

Comments: Details: Details: Comments:

FY:0-.-. FY:2013-CONTINGENCY-Pro

gram Cost Adjustments

Amount (in \$000): 183 Fund Item #: OTHR11

Details: Comments: FY:0-.-.

I certify that I have verified AND received approval for ALL of the new Funding Sources listed above.

20. JPA #s:

CURRENTLY APPROVED SCHEDULE CHANGE REQUEST / NEW PROJECT SCHEDULE

21. Current Fiscal Year: 21a. Request Fiscal Year to:

22. Current Bid Pkg Ready Date: 22a. Request Bid Pkg Ready Date to:

23. Current Bid Adv Date: 23a. Request Bid Adv Date to:

ADDITIONAL DETAILS

24a. Scope Changed? No	24c. Work Type Changed?No
24b. Project Name/Location Changed?No	24d. What is the current Stage?N/A
Have ENVIRONMENTAL Clearance?NA	Have MATERIALS Memo?NA
Have U&RR Clearance?NA	Have C&S Approval?NA
Have R/W Clearance?NA	Have CUSTOMIZED Schedule?NA
Scoping Document Completed?NA	

25. DESCRIPTION OF REQUEST:

Increase budget.

26. JUSTIFICATION:

The Local Public Agency section is seeking additional state funds to pay the final invoice for Logan Simpson Design. FHWA reviews resulted in more comments than was anticipated. The comments to the Manual required additional work, resulting in substantial schedule delays and extensive editing, formatting and FHWA-requested content verification. ADOT has already been instructed by FHWA that the final invoice is not eligible for federal reimbursement. Therefore, state funds must be used.

The Local Public Agency section is seeking an additional \$102,000 of state funds. On Sept 22, 2011, FHWA posted a memorandum that indicate State DOT's can no longer use Federal-aid Highway funds for development of internal manuals. FHWA has instructed the final invoice is not eligible for federal reimbursement because the costs incurred were after Sept 22, 2011.

27. CONCERNS OF THE PROJECT TEAM REGARDING THE REQUEST:

28. OTHER ALTERNATIVES:

REQUESTED ACTIONS:

Request to be in PPAC Agenda for 5/29/2013 . Change in Budget.

APPROVED/RECOMMENDED ACTIONS:





WEB PRB REQUEST FORM (version 3.0)

1. PRB MEETING DATE:05/14/2013

2. Phone Teleconference?No

At Phone #:

Video Teleconference?No Click here to view all previous PRB Actions for this project

GENERAL INFORMATION

PROJECT INFORMATION 6. Project Location / Name:

4. Project Manager / Presenter Information: 3. Form Date:

05/22/2013 Kenneth Akoh Arrey (602) 712-8660 9500 Administration-Roadway Group 205 S 17th Ave, 281, 634E

5. Form Created By:

Kenneth Akoh Arrev

7. Type of Work:

HYDRAULICS MANUAL UPDATE HIGHWAY DRAINAGE DESIGN UPDATE

9. District: 11. County: 8. CPS Id: 10. Route: 12. Beg MP: 13. TRACS #: 14. Len (mi.): 15. Fed ID #:

PN1K 9999 Statewide 0.0 M501501X

PROJECT REQUEST SUMMARY

17. Original Program Item # (Current 5 Yr Program):

18. Current Approved 18a. (+/-) Program Budget 18b. Total Program Budget Program Budget (in \$000): Request (in \$000): After Request (in \$000):

83

19a. New / Budget Change Request Funding List: 19. Currently Approved Budget Funding List:

Amount (in \$000): 150 Fund Item #: 70013 Amount (in \$000): Fund Item #: 70513

Comments: Details: Details: Comments:

> FY:2013-ENGINEERING FY:2013-ENGINEERING **SUPPORT-Construction DEVELOPMENT-Design** Contract Modifications (ECS)

Preparation: Technical **Engineering Group**

I certify that I have verified AND received approval for ALL of the new Funding Sources listed above.

20. JPA #s:

CURRENTLY APPROVED SCHEDULE CHANGE REQUEST / NEW PROJECT SCHEDULE

21a. Request Fiscal Year to: 21. Current Fiscal Year: 2013

22. Current Bid Pkg Ready Date: 22a. Request Bid Pkg Ready Date to:

23. Current Bid Adv Date: 23a. Request Bid Adv Date to:

ADDITIONAL DETAILS

24a. Scope Changed?No 24c. Work Type Changed? No 24b. Project Name/Location Changed? No 24d. What is the current Stage? N/A Have ENVIRONMENTAL Clearance?NA **Have MATERIALS Memo?NA** Have U&RR Clearance?NA Have C&S Approval?NA Have CUSTOMIZED Schedule?NA Have R/W Clearance?NA

Scoping Document Completed?NA

25. DESCRIPTION OF REQUEST:

Increase budget.

26. JUSTIFICATION:

The manual schedule needs to be extended to allow more time for the manual panel to review assessment reports and add new chapters, and conduct additional workshops.

An additional subject matter expert consultant will be added to augment the manual review panel.

The consultant will be given additional tasks to identify policy issues and criteria within the manual and create a list of the criteria. In addition, the consultant will be asked to expand research to include interview sessions with all the Districts.

The new completion schedule is July, 22nd 2014.

Consultant - \$76k ICAP - \$7k

27. CONCERNS OF THE PROJECT TEAM REGARDING THE REQUEST:

28. OTHER ALTERNATIVES:

REQUESTED ACTIONS:

Request to be in PPAC Agenda for 5/29/2013 . Change in Budget.

APPROVED/RECOMMENDED ACTIONS:





WEB PRB REQUEST FORM (version 3.0)

1. PRB MEETING DATE:05/14/2013

2. Phone Teleconference?No

Video Teleconference?No

At Phone #:

Click here to view all previous PRB Actions for this project

GENERAL INFORMATION

4. Project Manager / Presenter Information: 3. Form Date:

05/22/2013 Ken Ruffennach (602) 712-8938 5. Form Created By:

Ken Ruffennach

9775 Bridge Management Section 205 S 17th Ave, , 633E

PROJECT INFORMATION

6. Project Location / Name: 7. Type of Work:

ASH FORK RR BR - JCT SR 89, #807, #440, #1760, #1761 DESIGN BRIDGE DECK REHABILITATION

11. County: 13. TRACS #: 15. Fed ID #: 8. CPS Id: 9. District: 10. Route: 12. Beg MP: 14. Len (mi.): WT1L Kingman 40 Yavapai 144.0 H851501D 4.0 040-B(214)T

PROJECT REQUEST SUMMARY

27912 17. Original Program Item # (Current 5 Yr Program):

18. Current Approved 18a. (+/-) Program Budget 18b. Total Program Budget Program Budget (in \$000): Request (in \$000): After Request (in \$000):

250 890

19a. New / Budget Change Request Funding List: 19. Currently Approved Budget Funding List:

Amount (in \$000): 640 Fund Item #: 72312 Amount (in \$000): 250 Fund Item #: 76213

Comments: Details: Comments: Details:

> FY:2013-BRIDGE **REPLACEMENT &** REHABILITATION (LOCAL PROJECTS)-Bridge

Replacement & Rehabilitation

20. JPA #s:

CURRENTLY APPROVED SCHEDULE CHANGE REQUEST / NEW PROJECT SCHEDULE

21. Current Fiscal Year: 21a. Request Fiscal Year to:

22. Current Bid Pkg Ready Date: 22a. Request Bid Pkg Ready Date to:

23. Current Bid Adv Date: 23a. Request Bid Adv Date to:

ADDITIONAL DETAILS

24a. Scope Changed? Yes 24c. Work Type Changed? No 24b. Project Name/Location Changed?Yes 24d. What is the current Stage? Pre Stage II Have ENVIRONMENTAL Clearance?NA **Have MATERIALS Memo?**NO Have U&RR Clearance?NA Have C&S Approval?NO Have R/W Clearance?NA Have CUSTOMIZED Schedule?NO

25. DESCRIPTION OF REQUEST:

Increase budget.

Change project name to ASH FORK ATSFRR - EAST ASH FORK TIOP

Scoping Document Completed?NO

FY:0-.-.

26. JUSTIFICATION:

The scope of the project is to rehabilitate eight bridge decks. Two additional bridge decks were recently identified to be experiencing severe deterioration. The two bridge decks are very close to the original eight. Change the project name and Scope to include two additional bridge deck rehabilitations. The tentative FY14 Construction amount appears to have sufficient funds for added scope.

On-call Consultant = \$231k ICAP = \$19k Total Increase = \$250k

27. CONCERNS OF THE PROJECT TEAM REGARDING THE REQUEST:

28. OTHER ALTERNATIVES:

REQUESTED ACTIONS:

Change in Project Name/Location.

Change in Scope.

Request to be in PPAC Agenda for 5/29/2013.

Change in Budget.

APPROVED/RECOMMENDED ACTIONS:





ARIZONA DEPARTMENT OF TRANSPORTATION INTERMODAL TRANSPORTATION DIVISION WEB PRB REQUEST FORM (version 3.0)

1. PRB MEETING DATE:05/21/2013

2. Phone Teleconference?No

At Phone #:

Video Teleconference?No

Click here to view all previous PRB Actions for this project

GENERAL INFORMATION

3. Form Date: 4. Project Manager / Presenter Information:

05/24/2013 Vivian Li (602) 712-8708

5. Form Created By:

3y: 9235 Proj Mgmt Grp-Const Chrgs

205 S 17th Ave, , 605E

Vivian Li

PROJECT INFORMATION

6. Project Location / Name:7. Type of Work:PERKINSVILLE RD ROUNDABOUTDesign for Roundabout

8. CPS Id: 9. District: 10. Route: 11. County: 12. Beg MP: 13. TRACS #: 14. Len (mi.): 15. Fed ID #:

JE1L Prescott 89 Yavapai 328.0 H833001D 1.0 089-B(210)A

PROJECT REQUEST SUMMARY

17. Original Program Item # (Current 5 Yr Program):

18. Current Approved18a. (+/-) Program Budget18b. Total Program BudgetProgram Budget (in \$000):Request (in \$000):After Request (in \$000):

394 448 842

19. Currently Approved Budget Funding List: 19a. New / Budget Change Request Funding List:

Amount (in \$000): Comments:	10	Fund Item #: Details: FY:0	70511	Amount (in \$000): Comments:
Amount (in \$000): Comments:	222	Fund Item #: Details: FY:0	74411	
Amount (in \$000): Comments:	25	Fund Item #: Details: FY:0	72811	
Amount (in \$000): Comments:	14	Fund Item #: Details: FY:0	72011	
Amount (in \$000): Comments:	27	Fund Item #: Details: FY:0	70111	
Amount (in \$000): Comments:	69	Fund Item #: Details: FY:0	77611	
Amount (in \$000): Comments:	3	Fund Item #: Details: FY:0	72812	
Amount (in \$000): Comments:	3	Fund Item #: Details: FY:0	70311	
Amount (in \$000): Comments:	15	Fund Item #: Details: FY:0	70211	
Amount (in \$000): Comments:	6	Fund Item #: Details: FY:0	72012	

20. JPA #s:

CURRENTLY APPROVED SCHEDULE

21. Current Fiscal Year:

22. Current Bid Pkg Ready Date:

23. Current Bid Adv Date:

24. Current Bid Adv Date:

25. Current Bid Adv Date:

26. Current Bid Adv Date to:

27. Current Bid Adv Date to:

ADDITIONAL DETAILS

24a. Scope Changed?No	24c. Work Type Changed?No
24b. Project Name/Location Changed?No	24d. What is the current Stage?N/A
Have ENVIRONMENTAL Clearance?NO	Have MATERIALS Memo?NO
Have U&RR Clearance?NO	Have C&S Approval?NO
Have R/W Clearance?NO	Have CUSTOMIZED Schedule?NO
Scoping Document Completed?NO	

25. DESCRIPTION OF REQUEST:

Increase budget.

Fund Item #: 72313

FY:2013-CONTINGENCY-Pro gram Cost Adjustments

Details:

448

26. JUSTIFICATION:

Prescott District is in the process of programing the construction project under District Minor in FY15. Construction contribution participation is anticipated from Chino Valley in FY 15. Additional funding is necessary to complete the design project. The original funding was for Scoping to Stage 2 and NEPA. The new roundabout will improve public safety and operational characteristics for the major intersection in Chino Valley.

Consultant - \$224k ADOT staff - \$190k ICAP - \$34k

27. CONCERNS OF THE PROJECT TEAM REGARDING THE REQUEST:

28. OTHER ALTERNATIVES:

REQUESTED ACTIONS:

Request to be in PPAC Agenda for 5/29/2013 . Change in Budget.

APPROVED/RECOMMENDED ACTIONS:





WEB PRB REQUEST FORM (version 3.0)

At Phone #:

1. PRB MEETING DATE:05/21/2013

2. Phone Teleconference?No

Video Teleconference?No Click here to view all previous PRB Actions for this project

GENERAL INFORMATION

4. Project Manager / Presenter Information: 3. Form Date:

05/24/2013 Vivian Li (602) 712-8708 9235 Proj Mgmt Grp-Const Chrgs 205 S 17th Ave, , 605E 5. Form Created By:

Vivian Li

PROJECT INFORMATION

6. Project Location / Name: 7. Type of Work:

SR 169 at Cherry/Orme Rd Design for Intersection Improvement

11. County: 8. CPS Id: 9. District: 10. Route: 12. Beg MP: 13. TRACS #: 14. Len (mi.): 15. Fed ID #: DR1M Prescott 169 Yavapai 4.5 H857201D 0.9 169-A(205)T

PROJECT REQUEST SUMMARY

17813 17. Original Program Item # (Current 5 Yr Program):

18. Current Approved 18a. (+/-) Program Budget 18b. Total Program Budget Program Budget (in \$000): Request (in \$000): After Request (in \$000): 150 250 100

19. Currently Approved Budget Funding List: 19a. New / Budget Change Request Funding List:

Amount (in \$000): 100 Fund Item #: 17813 Amount (in \$000): 150 Fund Item #: 72313

Comments: Details: Comments: Details:

FY:2013-CHERRY CREEK RD FY:2013-CONTINGENCY-Pro

INTERSECTION-PE, PH 1 & 2 gram Cost Adjustments

20. JPA #s:

CURRENTLY APPROVED SCHEDULE CHANGE REQUEST / NEW PROJECT SCHEDULE

21. Current Fiscal Year: 13 21a. Request Fiscal Year to:

22. Current Bid Pkg Ready Date: 22a. Request Bid Pkg Ready Date to:

23. Current Bid Adv Date: 23a. Request Bid Adv Date to:

ADDITIONAL DETAILS

24a. Scope Changed? No 24c. Work Type Changed? Yes 24b. Project Name/Location Changed?Yes 24d. What is the current Stage? N/A **Have ENVIRONMENTAL Clearance?**NO **Have MATERIALS Memo?**NO Have U&RR Clearance?NO Have C&S Approval?NO Have CUSTOMIZED Schedule?NO Have R/W Clearance?NO **Scoping Document Completed?**NO

25. DESCRIPTION OF REQUEST:

Increase budget.

26. JUSTIFICATION:

Prescott District has requested the Construction of this project in FY15 as a District Minor project in the new Five Year Program. This request for additional funds is to develop a high level scoping document with sufficient detailed cost in order to discuss with Yavapai County the contribution of funds to the Construction of this project.

Consultant - \$116k

Staff - \$115k ICAP - \$19k

27. CONCERNS OF THE PROJECT TEAM REGARDING THE REQUEST:

28. OTHER ALTERNATIVES:

Page 169 of 266

REQUESTED ACTIONS:

Change in Project Name/Location.
Change in Work Type.
Request to be in PPAC Agenda for 5/29/2013.
Change in Budget.

APPROVED/RECOMMENDED ACTIONS:





WEB PRB REQUEST FORM (version 3.0)

1. PRB MEETING DATE:05/21/2013

2. Phone Teleconference?No

At Phone #: Video Teleconference?No

Click here to view all previous PRB Actions for this project

GENERAL INFORMATION

4. Project Manager / Presenter Information: 3. Form Date:

05/24/2013 Vivian Li (602) 712-8708

5. Form Created By: Vivian Li

9235 Proj Mgmt Grp-Const Chrgs

205 S 17th Ave, , 605E

PROJECT INFORMATION

6. Project Location / Name: 7. Type of Work: **CHERRY ROAD** PE Phase I and II

12. Beg MP: 8. CPS Id: 9. District: 11. County: 13. TRACS #: 10. Route: 14. Len (mi.): 15. Fed ID #: DS1M Prescott 169 Yavapai 4.8 H851601D 0.2 169-A(203)T

PROJECT REQUEST SUMMARY

19913 17. Original Program Item # (Current 5 Yr Program):

18. Current Approved 18a. (+/-) Program Budget 18b. Total Program Budget Program Budget (in \$000): Request (in \$000): After Request (in \$000):

150 180

19. Currently Approved Budget Funding List:

19a. New / Budget Change Request Funding List:

Amount (in \$000): 30 Fund Item #: 19913 Amount (in \$000): 70 Fund Item #: 70513

Comments: Details: Details: Comments:

> FY:2013-CHERRY CREEK / FY:2013-ENGINEERING **OLD CHERRY RD-Design DEVELOPMENT-Design** Intersection Improvements

Contract Modifications (ECS)

Amount (in \$000): 80 Fund Item #: 72313

Comments: Details:

FY:2013-CONTINGENCY-Pro gram Cost Adjustments

20. JPA #s:

CURRENTLY APPROVED SCHEDULE CHANGE REQUEST / NEW PROJECT SCHEDULE

21. Current Fiscal Year: 13 21a. Request Fiscal Year to:

22. Current Bid Pkg Ready Date: **TBD** 22a. Request Bid Pkg Ready Date to:

TBD 23. Current Bid Adv Date: 23a. Request Bid Adv Date to:

ADDITIONAL DETAILS

24a. Scope Changed?No	24c. Work Type Changed? Yes
24b. Project Name/Location Changed? Yes	24d. What is the current Stage?N/A
Have ENVIRONMENTAL Clearance?NO	Have MATERIALS Memo?NO
Have U&RR Clearance?NO	Have C&S Approval?NO
Have R/W Clearance?NO	Have CUSTOMIZED Schedule?NO
Scoping Document Completed?NO	

25. DESCRIPTION OF REQUEST:

Change the Project Location/Name to SR169 at Cherry Creek/Old Cherry Rd Change the Type of Work to Design Intersection Improvement

Increase budget

Change BegMP to 9.3

Change Length to 0.7

26. JUSTIFICATION:

Prescott District has requested the Construction of this project in FY15 as a District Minor project in the new Five Year Program. This request for additional funds is to develop a high level scoping document with sufficient detailed cost in order to discuss with Yavapai County the contribution of funds to the Construction of this project.

Consultant - \$74k Staff - \$65k ICAP - \$11k

27. CONCERNS OF THE PROJECT TEAM REGARDING THE REQUEST:

28. OTHER ALTERNATIVES:

REQUESTED ACTIONS:

Change in Project Name/Location.
Change in Work Type.
Request to be in PPAC Agenda for 5/29/2013.
Change in Budget.

APPROVED/RECOMMENDED ACTIONS:





WEB PRB REQUEST FORM (version 3.0)

1. PRB MEETING DATE:05/21/2013

2. Phone Teleconference?No

At Phone #:

Video Teleconference?No Click here to view all previous PRB Actions for this project

GENERAL INFORMATION

4. Project Manager / Presenter Information: 3. Form Date:

05/24/2013 Vivian Li (602) 712-8708

5. Form Created By:

Vivian Li

9235 Proj Mgmt Grp-Const Chrgs 205 S 17th Ave, , 605E

PROJECT INFORMATION

6. Project Location / Name: Tonto Creek Bridge to Wildlife Underpass # 2 7. Type of Work:

CONSTRUCTION OF REPAIR APPROACH SLAB

9. District: 14. Len (mi.): 8. CPS Id: 10. Route: **11. County:** 12. Beg MP: 13. TRACS #: 15. Fed ID #: EB1M Prescott 260 Gila 268.3 H863701C 260-B(219)T

PROJECT REQUEST SUMMARY

17. Original Program Item # (Current 5 Yr Program):

18. Current Approved 18a. (+/-) Program Budget 18b. Total Program Budget Program Budget (in \$000): Request (in \$000): After Request (in \$000): 3.165 4.665 1.500

19. Currently Approved Budget Funding List:

19a. New / Budget Change Request Funding List:

Amount (in \$000): 1,500 Fund Item #: 20513 Amount (in \$000):

Comments: Details:

> FY:2013-TONTO CREEK **BRIDGE - WILDLIFE**

UNDERPASS #2-Repair BR

Approaches

3,165 Fund Item #: 72313

Comments: Details:

FY:2013-CONTINGENCY-Pro

gram Cost Adjustments

20. JPA #s:

CURRENTLY APPROVED SCHEDULE CHANGE REQUEST / NEW PROJECT SCHEDULE

21a. Request Fiscal Year to: 21. Current Fiscal Year: 13

22. Current Bid Pkg Ready Date: 22a. Request Bid Pkg Ready Date to: 05/30/2013 23. Current Bid Adv Date: 23a. Request Bid Adv Date to: 06/28/2013

ADDITIONAL DETAILS

24a. Scope Changed? No 24c. Work Type Changed? No 24b. Project Name/Location Changed? No 24d. What is the current Stage? Stage IV Have ENVIRONMENTAL Clearance? YES **Have MATERIALS Memo?**YES Have U&RR Clearance?YES Have C&S Approval?NO **Have CUSTOMIZED Schedule?**YES Have R/W Clearance?YES **Scoping Document Completed?**NO

25. DESCRIPTION OF REQUEST:

Increase budget.

26. JUSTIFICATION:

This construction project will address the current need for repairing several bridge distressed approach slabs on SR260. The original funding was to do two or three approach slab locations. Funding is available in FY13 to do all eight locations. Construction for this project is listed in the 2013-2017 ADOT Five-Year Transportation Facilities Construction Program for fiscal year 2013 as Item No. 20513.

27. CONCERNS OF THE PROJECT TEAM REGARDING THE REQUEST:

28. OTHER ALTERNATIVES:

REQUESTED ACTIONS:

Update/Establish Schedule. Request to be in PPAC Agenda for 5/29/2013 . Change in Budget.

APPROVED/RECOMMENDED ACTIONS:



PRB Item #: 09

ARIZONA DEPARTMENT OF TRANSPORTATION INTERMODAL TRANSPORTATION DIVISION

At Phone #:

WEB PRB REQUEST FORM (version 3.0)

1. PRB MEETING DATE:05/07/2013

2. Phone Teleconference?No

Video Teleconference?No Click here to view all previous PRB Actions for this project

GENERAL INFORMATION

4. Project Manager / Presenter Information: 3. Form Date:

05/24/2013 Mahmud Hasan (602) 712-6908 5. Form Created By: 9775 Bridge Hydraulics Section 205 S 17th Ave, , 613E

Mahmud Hasan

PROJECT INFORMATION

6. Project Location / Name: 7. Type of Work:

MONARCH WASH BR, STR # 204 & 759 **DESIGN SCOUR RETROFIT**

8. CPS Id: 11. County: 12. Beg MP: 13. TRACS #: 9. District: 10. Route: 14. Len (mi.): 15. Fed ID #:

RE1L Prescott 60 Maricopa 115.5 H841801D 060-B(209)T

(Tracs# not in Adv)

PROJECT REQUEST SUMMARY

77612 17. Original Program Item # (Current 5 Yr Program):

18. Current Approved 18a. (+/-) Program Budget 18b. Total Program Budget Program Budget (in \$000): Request (in \$000): After Request (in \$000):

> 36 148

19. Currently Approved Budget Funding List: 19a. New / Budget Change Request Funding List:

Amount (in \$000): Fund Item #: 71112 Amount (in \$000): 36 Fund Item #: 76213

Comments: Details: Comments: Details:

FY:0-.-. FY:2013-BRIDGE 125.9

REPLACEMENT & REHABILITATION (LOCAL Amount (in \$000): Fund Item #: 70212

PROJECTS)-Bridge Details: Comments:

Amount (in \$000): Fund Item #: 72012 Comments: Details:

FY:0-.-.

Amount (in \$000): 42 Fund Item #: 77612

Comments: Details:

FY:0-.-.

Amount (in \$000): 19 Fund Item #: 77713

Comments: **Details:**

FY:2013-ENVIRONMENTAL

SUPPORT

SERVICES-Support Services

FY:0-.-.

Amount (in \$000): 37 Fund Item #: 71412

Comments: **Details:**

FY:0-.-.

Amount (in \$000): Fund Item #: 70812

Comments: **Details:** FY:0-.-.

Replacement & Rehabilitation

20. JPA #s:

CURRENTLY APPROVED SCHEDULE	CHANGE REQUEST / NEW PROJECT SCHEDULE
21. Current Fiscal Year:	21a. Request Fiscal Year to:
22. Current Bid Pkg Ready Date:	22a. Request Bid Pkg Ready Date to:
23. Current Bid Adv Date:	23a. Request Bid Adv Date to:

ADDITIONAL DETAILS

24a. Scope Changed? No	24c. Work Type Changed?No
24b. Project Name/Location Changed?No	24d. What is the current Stage? Stage III
Have ENVIRONMENTAL Clearance?NO	Have MATERIALS Memo?NO
Have U&RR Clearance?NO	Have C&S Approval?NO
Have R/W Clearance?NO	Have CUSTOMIZED Schedule?YES
Scoping Document Completed?YES	

25. DESCRIPTION OF REQUEST:

Increase budget.

26. JUSTIFICATION:

The Project Assessment Report indicates no effects to the flood plain. However the Maricopa County Flood Control District requested a Study. Additional funds are needed to do Pier repair work that was identified during a field visit and is being added to the project. Project is scheduled for Construction in FY14. Place funds in subphase B1D.

Staff - \$33k ICAP \$3k

27. CONCERNS OF THE PROJECT TEAM REGARDING THE REQUEST:

28. OTHER ALTERNATIVES:

REQUESTED ACTIONS:

Request to be in PPAC Agenda for 5/29/2013 . Change in Budget.

APPROVED/RECOMMENDED ACTIONS:

Item(s) Approved. Subject to PPAC Approval. Pending MAG Approval





WEB PRB REQUEST FORM (version 3.0)

1. PRB MEETING DATE:05/21/2013

2. Phone Teleconference?No

At Phone #:

Video Teleconference?No Click here to view all previous PRB Actions for this project

GENERAL INFORMATION

4. Project Manager / Presenter Information: 3. Form Date:

05/21/2013 James Reeves (602) 712-8283 9620 Traffic Hes 1615 W Jackson St,, 065R 5. Form Created By:

James Reeves

PROJECT INFORMATION

6. Project Location / Name: 7. Type of Work:

CITY OF TUCSON - 4TH/CONGRESS/TOOLE IMPLEMENT SAFETY IMPROVEMENTS BASED ON ROAD

SAFETY

12. Beg MP: 14. Len (mi.): 8. CPS Id: 9. District: 10. Route: **11. County:** 13. TRACS #: 15. Fed ID #: MV1M Tucson 0000 Pima TUC SH56803D 1.0 HSIP-TUC-0(24

7)A

PROJECT REQUEST SUMMARY

17. Original Program Item # (Current 5 Yr Program):

18. Current Approved 18a. (+/-) Program Budget 18b. Total Program Budget Request (in \$000): After Request (in \$000): Program Budget (in \$000):

62

19. Currently Approved Budget Funding List: 19a. New / Budget Change Request Funding List:

Amount (in \$000): Fund Item #: 72812 Amount (in \$000): 18 Fund Item #: 72313

Comments: Details: Comments: Details:

132.9 FY:0-.-. FY:2013-CONTINGENCY-Pro

gram Cost Adjustments

Fund Item #: Amount (in \$000): 72813

Comments: Details:

(132.9)FY:2013-HIGHWAY SAFETY

> **IMPROVEMENT** PROGRAM-Safety

20. JPA #s:

CURRENTLY APPROVED SCHEDULE CHANGE REQUEST / NEW PROJECT SCHEDULE

21. Current Fiscal Year: 21a. Request Fiscal Year to:

22. Current Bid Pkg Ready Date: **TBD** 22a. Request Bid Pkg Ready Date to:

23. Current Bid Adv Date: **TBD** 23a. Request Bid Adv Date to:

ADDITIONAL DETAILS

24a. Scope Changed?No 24c. Work Type Changed? No 24b. Project Name/Location Changed?No 24d. What is the current Stage?N/A Have ENVIRONMENTAL Clearance?NA **Have MATERIALS Memo?**NA Have U&RR Clearance?NA Have C&S Approval?NA Have R/W Clearance?NA Have CUSTOMIZED Schedule?NA Scoping Document Completed?NA

25. DESCRIPTION OF REQUEST:

Increase budget.

26. JUSTIFICATION:

City of Tucson requires additional HSIP funding due to additional work elements being determined during the scoping phase.

The additional funding will be needed to complete design.

Local Match 5.7pct \$3,534

Eligibility (REV. 5/14/13)

PAG TIP No. 3.12

Page 177 of 266

27. CONCERNS OF THE PROJECT TEAM REGARDING THE REQUEST:

28. OTHER ALTERNATIVES:

REQUESTED ACTIONS:

Request to be in PPAC Agenda for 5/29/2013 . Change in Budget.

APPROVED/RECOMMENDED ACTIONS:





At Phone #:

WEB PRB REQUEST FORM (version 3.0)

1. PRB MEETING DATE:05/07/2013

2. Phone Teleconference?No

Video Teleconference?No

Click here to view all previous PRB Actions for this project

GENERAL INFORMATION

4. Project Manager / Presenter Information: 3. Form Date:

05/10/2013 James Reeves (602) 712-8283 9620 Traffic Hes 1615 W Jackson St,, 065R 5. Form Created By:

James Reeves

PROJECT INFORMATION

6. Project Location / Name: 7. Type of Work: SR 85 AT GILA BEND Utility Relocation

11. County: 12. Beg MP: 15. Fed ID #: 8. CPS Id: 9. District: 10. Route: 13. TRACS #: 14. Len (mi.): AJ1G Yuma 85 Maricopa 120.3 H640701U 1.3 085-T(203)A

PROJECT REQUEST SUMMARY

13607 17. Original Program Item # (Current 5 Yr Program):

18. Current Approved 18a. (+/-) Program Budget 18b. Total Program Budget Program Budget (in \$000): Request (in \$000): After Request (in \$000):

> 40 142

19a. New / Budget Change Request Funding List: 19. Currently Approved Budget Funding List:

Amount (in \$000): 102 Fund Item #: 72010 Amount (in \$000): Fund Item #: 70813

Comments: Details: Comments: Details:

FY:0-.-. FY:2013-UTILITY **GROUP-Utility Location** Services & Utility Relocation

(relocation of utilities with prior

rights)

20. JPA #s:

CURRENTLY APPROVED SCHEDULE CHANGE REQUEST / NEW PROJECT SCHEDULE

21. Current Fiscal Year: 21a. Request Fiscal Year to:

22. Current Bid Pkg Ready Date: 06/29/2010 22a. Request Bid Pkg Ready Date to: 23. Current Bid Adv Date: 06/30/2010 23a, Request Bid Adv Date to:

ADDITIONAL DETAILS

24a. Scope Changed?No 24c. Work Type Changed? No 24b. Project Name/Location Changed?No 24d. What is the current Stage?N/A **Have ENVIRONMENTAL Clearance?**YES **Have MATERIALS Memo?**YES Have U&RR Clearance?YES Have C&S Approval?NA Have R/W Clearance?YES Have CUSTOMIZED Schedule?NA Scoping Document Completed? YES

25. DESCRIPTION OF REQUEST:

Increase budget.

26. JUSTIFICATION:

Additional funding is needed to complete a utility agreement to relocate utility poles with prior rights associated with the project.

27. CONCERNS OF THE PROJECT TEAM REGARDING THE REQUEST:

28. OTHER ALTERNATIVES:

REQUESTED ACTIONS:

Request to be in PPAC Agenda for 5/29/2013 . Change in Budget.

APPROVED/RECOMMENDED ACTIONS:





ARIZONA DEPARTMENT OF TRANSPORTATION INTERMODAL TRANSPORTATION DIVISION WEB PRB REQUEST FORM (version 3.0)

1. PRB MEETING DATE:05/07/2013 2. Phone Teleconference?No At Phone #:

Video Teleconference?No

Click here to view all previous PRB Actions for this project

GENERAL INFORMATION

4. Project Manager / Presenter Information: 3. Form Date:

05/10/2013 Larry Doescher (602) 712-7551 9235 Proj Mgmt Grp-Const Chrgs 205 S 17th Ave, 295 E, 614E 5. Form Created By:

Larry Doescher

PROJECT INFORMATION

7. Type of Work: 6. Project Location / Name:

US 93, Antelope Wash Design Roadway Reconstruction (2 lanes to 4 lanes)

9. District: 11. County: 13. TRACS #: 8. CPS Id: 10. Route: 12. Beg MP: 14. Len (mi.): 15. Fed ID #:

LE1G Kingman Mohave 101 H738802D 2.6 093-B(204)A

PROJECT REQUEST SUMMARY

17. Original Program Item # (Current 5 Yr Program):

18. Current Approved 18a. (+/-) Program Budget 18b. Total Program Budget Program Budget (in \$000): Request (in \$000): After Request (in \$000):

1,559 93 1,652

19. Currently Approved Budget Funding List: 19a. New / Budget Change Request Funding List:

Amount (in \$000): Comments:	1	Fund Item #: Details: FY:0	70011
Amount (in \$000): Comments:	79	Fund Item #: Details: FY:0	70109
Amount (in \$000): Comments:	10	Fund Item #: Details: FY:0	70110
Amount (in \$000): Comments:	101	Fund Item #: Details: FY:0	70111
Amount (in \$000): Comments:	44	Fund Item #: Details: FY:0	70211
Amount (in \$000): Comments:	288	Fund Item #: Details: FY:0	70310
Amount (in \$000): Comments:	6	Fund Item #: Details: FY:0	70311
Amount (in \$000): Comments:	43	Fund Item #: Details: FY:0	70411
Amount (in \$000): Comments:	3	Fund Item #: Details: FY:0	70511
Amount (in \$000): Comments:	5	Fund Item #: Details: FY:0	72011
Amount (in \$000): Comments:	140	Fund Item #: Details: FY:0	72312
Amount (in \$000): Comments:	198	Fund Item #: Details: FY:0	75611
Amount (in \$000): Comments:	15	Fund Item #: Details: FY:0	77611
Amount (in \$000): Comments:	22	Fund Item #: Details: FY:0	77711
Amount (in \$000): Comments:	104	Fund Item #: Details: FY:2013-ENVIF SUPPORT SERVICES-Su	

Amount (in \$000): 93

Comments: Details:
FY:2013-ENGINEERING
DEVELOPMENT-Design
Contract Modifications (ECS)

Amount (in \$000): 500

Fund Item #:

78011

Comments:

<u>Details:</u> FY:0-.-.

20. JPA #s:

CURRENTLY APPROVED SCHEDULE CHANGE REQUEST / NEW PROJECT SCHEDULE

21. Current Fiscal Year: 21a. Request Fiscal Year to:

22. Current Bid Pkg Ready Date: 22a. Request Bid Pkg Ready Date to:

23. Current Bid Adv Date: 23a. Request Bid Adv Date to:

ADDITIONAL DETAILS

24a. Scope Changed?No	24c. Work Type Changed?No
24b. Project Name/Location Changed?No	24d. What is the current Stage? Post Stage IV
Have ENVIRONMENTAL Clearance? YES	Have MATERIALS Memo?YES
Have U&RR Clearance?YES	Have C&S Approval?NO
Have R/W Clearance?YES	Have CUSTOMIZED Schedule? YES
Scoping Document Completed?YES	

25. DESCRIPTION OF REQUEST:

Increase budget.

26. JUSTIFICATION:

USCOE requested/required ADOT to revise Moss Wash Bridges location by 45 to 50 feet. The bank protection will also be modified from a railbank to CSA system. These revisions will minimize impacts to the JD. This input/guidance from USCOE was not received until this year. Revision necessitates action from Bridge, Environmental, Materials, Roadway, Drainage, Traffic, C&S and SPMG resources.

Consultant - \$52k Staff \$34k ICAP - \$7k

27. CONCERNS OF THE PROJECT TEAM REGARDING THE REQUEST:

28. OTHER ALTERNATIVES:

REQUESTED ACTIONS:

Request to be in PPAC Agenda for 5/29/2013 . Change in Budget.

APPROVED/RECOMMENDED ACTIONS:



PRB Item #: 42

ARIZONA DEPARTMENT OF TRANSPORTATION INTERMODAL TRANSPORTATION DIVISION

WEB PRB REQUEST FORM (version 3.0)

1. PRB MEETING DATE:05/21/2013

2. Phone Teleconference?Yes

At Phone #: (928) 779-7580

Video Teleconference?No Click here to view all previous PRB Actions for this project

GENERAL INFORMATION

4. Project Manager / Presenter Information: 3. Form Date:

05/24/2013 George Wallace (928) 779-7580 9235 Proj Mgmt Grp-Const Chrgs 1901 S Milton Rd, , F500 5. Form Created By:

George Wallace

PROJECT INFORMATION

6. Project Location / Name: 7. Type of Work:

Page Maintenance Yard Design Widening for Turn Lanes

15. Fed ID #: 8. CPS Id: 9. District: 10. Route: **11. County:** 12. Beg MP: 13. TRACS #: 14. Len (mi.): HG1L Flagstaff Coconino 551.0 H829001D 0.5 NH-089-E(201)

PROJECT REQUEST SUMMARY

17. Original Program Item # (Current 5 Yr Program):

18. Current Approved 18a. (+/-) Program Budget 18b. Total Program Budget Request (in \$000): After Request (in \$000): Program Budget (in \$000):

95 126

19. Currently Approved Budget Funding List: 19a. New / Budget Change Request Funding List:

Amount (in \$000): Fund Item #: 70412 Amount (in \$000): Fund Item #: 72313

Comments: Details: Comments: Details:

FY:0-.-. FY:2013-CONTINGENCY-Pro

gram Cost Adjustments

20. JPA #s:

CURRENTLY APPROVED SCHEDULE CHANGE REQUEST / NEW PROJECT SCHEDULE

21. Current Fiscal Year: 21a. Request Fiscal Year to:

22. Current Bid Pkg Ready Date: 22a. Request Bid Pkg Ready Date to:

23. Current Bid Adv Date: 23a. Request Bid Adv Date to:

ADDITIONAL DETAILS

24a. Scope Changed? No	24c. Work Type Changed?No
24b. Project Name/Location Changed?No	24d. What is the current Stage?N/A
Have ENVIRONMENTAL Clearance?NO	Have MATERIALS Memo?NO
Have U&RR Clearance?NO	Have C&S Approval?NO
Have R/W Clearance?NO	Have CUSTOMIZED Schedule?NO
Scoping Document Completed?NO	

25. DESCRIPTION OF REQUEST:

Increase Design budget.

26. JUSTIFICATION:

Scoping nearly complete and will need to get design and related activities underway to meet FY 14 construction date. Increase 01D subphase from \$30,500 to \$125,500 including icap.

27. CONCERNS OF THE PROJECT TEAM REGARDING THE REQUEST:

28. OTHER ALTERNATIVES:

REQUESTED ACTIONS:

Request to be in PPAC Agenda for 5/29/2013.

Change in Budget.

APPROVED/RECOMMENDED ACTIONS:

Item(s) Approved. Subject to PPAC Approval.



Page 184 of 266



WEB PRB REQUEST FORM (version 3.0)

1. PRB MEETING DATE:05/21/2013

2. Phone Teleconference?No

At Phone #:

Video Teleconference?No Click here to view all previous PRB Actions for this project

GENERAL INFORMATION

4. Project Manager / Presenter Information: 3. Form Date:

05/24/2013 Jeffrey Miles (602) 712-8336

5. Form Created By:

Jeffrey Miles

9235 Proj Mgmt Grp-Const Chrgs 205 S 17th Ave, 295, 614E

PROJECT INFORMATION

6. Project Location / Name: 7. Type of Work:

I-10 DIKE REPAIR BMP 47 TO EMP 48 SYSTEM ENHANCEMENT - SAFETY IMPROVEMENTS

9. District: 11. County: 14. Len (mi.): 8. CPS Id: 10. Route: 12. Beg MP: 13. TRACS #: 15. Fed ID #:

OI1K Yuma 10 I a Paz 47.0 H808201D 1.0 ER-010-A(207) Α

PROJECT REQUEST SUMMARY

17. Original Program Item # (Current 5 Yr Program):

18. Current Approved 18a. (+/-) Program Budget 18b. Total Program Budget Program Budget (in \$000): Request (in \$000): After Request (in \$000):

25

19. Currently Approved Budget Funding List: 19a. New / Budget Change Request Funding List:

Amount (in \$000): Fund Item #: 70111 Amount (in \$000): 25 Fund Item #: 72313

Comments: Details: Comments: Details:

FY:0-.-. FY:2013-CONTINGENCY-Pro

gram Cost Adjustments

20. JPA #s:

CURRENTLY APPROVED SCHEDULE CHANGE REQUEST / NEW PROJECT SCHEDULE

21. Current Fiscal Year: 13 21a. Request Fiscal Year to:

22. Current Bid Pkg Ready Date: 22a. Request Bid Pkg Ready Date to:

23. Current Bid Adv Date: 23a. Request Bid Adv Date to:

ADDITIONAL DETAILS

24a. Scope Changed? No 24c. Work Type Changed? No 24b. Project Name/Location Changed? No 24d. What is the current Stage? Post Stage IV Have ENVIRONMENTAL Clearance?YES **Have MATERIALS Memo?**YES Have U&RR Clearance? YES Have C&S Approval?YES Have CUSTOMIZED Schedule?YES Have R/W Clearance?YES Scoping Document Completed?YES

25. DESCRIPTION OF REQUEST:

Increase budget.

26. JUSTIFICATION:

Additional funding is needed for Design to prepare this project for re-Advertisement.

Staff \$23k

ICAP - \$2k

27. CONCERNS OF THE PROJECT TEAM REGARDING THE REQUEST:

Request to be in PPAC Agenda for 5/29/2013 . Change in Budget.

APPROVED/RECOMMENDED ACTIONS:





ARIZONA DEPARTMENT OF TRANSPORTATION INTERMODAL TRANSPORTATION DIVISION WER DRR DECLIEST FORM (version 2.0)

WEB PRB REQUEST FORM (version 3.0)

1. PRB MEETING DATE:05/21/2013

2. Phone Teleconference?No

ference?No At Phone #:

Video Teleconference?No Click here to view all previous PRB Actions for this project

GENERAL INFORMATION

3. Form Date: 4. Project Manager / Presenter Information:

05/30/2013 Jeffrey Miles (602) 712-8336

5. Form Created By: 9235 Proj Mgmt Grp-Const Chrgs 205 S 17th Ave, 295, 614E

Jeffrey Miles

PROJECT INFORMATION

6. Project Location / Name: 7. Type of Work:

I-10 DIKE REPAIR BMP 47 TO EMP 48 SYSTEM ENHANCEMENT - SAFETY IMPROVEMENTS

 8. CPS Id:
 9. District:
 10. Route:
 11. County:
 12. Beg MP:
 13. TRACS #:
 14. Len (mi.):
 15. Fed ID #:

 OI1K
 Yuma
 10
 La Paz
 47.0
 H808202C
 1.0
 ER-010-A(207)

1K Yuma 10 La Paz 47.0 H808202C 1.0 ER-010-A(207) A

PROJECT REQUEST SUMMARY

17. Original Program Item # (Current 5 Yr Program):

18. Current Approved18a. (+/-) Program Budget18b. Total Program BudgetProgram Budget (in \$000):Request (in \$000):After Request (in \$000):

210 829 1,039

19. Currently Approved Budget Funding List:

19a. New / Budget Change Request Funding List:

Amount (in \$000): 210 Fund Item #: 72112 Amount (in \$000): 829 Fund Item #: 72313

<u>Comments:</u> <u>Details:</u> <u>Comments:</u> <u>Details:</u>

FY:0-.-. FY:2013-CONTINGENCY-Pro

gram Cost Adjustments

20. JPA #s:

CURRENTLY APPROVED SCHEDULE CHANGE REQUEST / NEW PROJECT SCHEDULE

21. Current Fiscal Year:1221a. Request Fiscal Year to:201322. Current Bid Pkg Ready Date:22a. Request Bid Pkg Ready Date to:05/28/2013

23. Current Bid Adv Date: 10/07/2011 23a. Request Bid Adv Date to: 06/28/2013

ADDITIONAL DETAILS

24a. Scope Changed? No	24c. Work Type Changed?No
24b. Project Name/Location Changed?No	24d. What is the current Stage? Post Stage IV
Have ENVIRONMENTAL Clearance?YES	Have MATERIALS Memo?YES
Have U&RR Clearance?YES	Have C&S Approval?YES
Have R/W Clearance?YES	Have CUSTOMIZED Schedule? YES
Scoping Document Completed? YES	

25. DESCRIPTION OF REQUEST:

Increase budget.

26. JUSTIFICATION:

This project was previously Advertised and Awarded for Construction. Due to some challenges the Contract was Terminated for Convenience. The project has been redesigned to address the issues and the majority of the cost increases are due to the need for borrow material.

Subphase 01C funds of \$210k will be moved into subphase 02C.

27. CONCERNS OF THE PROJECT TEAM REGARDING THE REQUEST:

Change in FY.
Update/Establish Schedule.
Request to be in PPAC Agenda for 5/29/2013.
Change in Budget.

APPROVED/RECOMMENDED ACTIONS:





WEB PRB REQUEST FORM (version 3.0)

1. PRB MEETING DATE:05/21/2013

2. Phone Teleconference?No

At Phone #:

Video Teleconference?No Click here to view all previous PRB Actions for this project

GENERAL INFORMATION

4. Project Manager / Presenter Information: 3. Form Date:

05/29/2013 Mike Andazola (602) 712-7629

9235 Proj Mgmt Grp-Const Chrgs 205 S 17th Ave, , 614E 5. Form Created By:

Mike Andazola

PROJECT INFORMATION

6. Project Location / Name: 7. Type of Work:

MP 526 - MP 527 SOUTH OF PAGE GEOTECHNICAL INVESTIGATION

11. County: 12. Beg MP: 13. TRACS #: 8. CPS Id: 9. District: 10. Route: 14. Len (mi.): 15. Fed ID #: KE1M Flagstaff 89 Coconino 526.0 H864101D 1 0 089-E(205)T

PROJECT REQUEST SUMMARY

17. Original Program Item # (Current 5 Yr Program):

18. Current Approved 18a. (+/-) Program Budget 18b. Total Program Budget Program Budget (in \$000): Request (in \$000): After Request (in \$000):

1.792 3.292 1.500

19a. New / Budget Change Request Funding List: 19. Currently Approved Budget Funding List:

Amount (in \$000): 1,500 Fund Item #: 72313 Amount (in \$000): 1,792 Fund Item #: 72313

Comments: Details: Details: Comments:

FY:2013-CONTINGENCY-Pro FY:2013-CONTINGENCY-Pro

gram Cost Adjustments gram Cost Adjustments

20. JPA #s:

CURRENTLY APPROVED SCHEDULE CHANGE REQUEST / NEW PROJECT SCHEDULE

21. Current Fiscal Year: 13 21a. Request Fiscal Year to:

22. Current Bid Pkg Ready Date: **TBD** 22a. Request Bid Pkg Ready Date to:

23. Current Bid Adv Date: **TBD** 23a. Request Bid Adv Date to:

ADDITIONAL DETAILS

24a. Scope Changed? No 24c. Work Type Changed? No 24b. Project Name/Location Changed? No 24d. What is the current Stage? N/A **Have ENVIRONMENTAL Clearance?**NO **Have MATERIALS Memo?**NO Have U&RR Clearance?NO Have C&S Approval?NO Have CUSTOMIZED Schedule?NO Have R/W Clearance?NO Scoping Document Completed?NO

25. DESCRIPTION OF REQUEST:

Increase budget.

26. JUSTIFICATION:

Additional funding is requested to cover the following:

Consultant \$800

Staff \$855

ICAP - \$137

27. CONCERNS OF THE PROJECT TEAM REGARDING THE REQUEST:

Request to be in PPAC Agenda for 5/29/2013 . Change in Budget.

APPROVED/RECOMMENDED ACTIONS:





WEB PRB REQUEST FORM (version 3.0)

1. PRB MEETING DATE:05/21/2013

2. Phone Teleconference?No

At Phone #: Video Teleconference?No

Click here to view all previous PRB Actions for this project

GENERAL INFORMATION

4. Project Manager / Presenter Information: 3. Form Date:

FY:0-.-.

05/24/2013 Mike Andazola (602) 712-7629 9235 Proj Mgmt Grp-Const Chrgs

5. Form Created By:

Mike Andazola

205 S 17th Ave, , 614E

PROJECT INFORMATION

6. Project Location / Name: 7. Type of Work: US 89 TO SR 98 **DESIGN ROADWAY**

8. CPS Id: 9. District: 10. Route: **11. County:** 12. Beg MP: 13. TRACS #: 14. Len (mi.): 15. Fed ID #:

LX1M Flagstaff 89T Coconino 0.0 H864501D 45.0 ER

089-D(205)T

PROJECT REQUEST SUMMARY

17. Original Program Item # (Current 5 Yr Program):

18. Current Approved 18a. (+/-) Program Budget 18b. Total Program Budget Request (in \$000): After Request (in \$000): Program Budget (in \$000):

> 850 1.850 1.000

19. Currently Approved Budget Funding List: 19a. New / Budget Change Request Funding List:

Amount (in \$000): 1,000 Fund Item #: 33113 Amount (in \$000): 559 Fund Item #: 70513

Comments: Details: Comments: Details:

> FY:2013-ENGINEERING **DEVELOPMENT-Design** Contract Modifications (ECS)

Amount (in \$000): 291 Fund Item #: 72313

Comments: Details:

FY:2013-CONTINGENCY-Pro

gram Cost Adjustments

20. JPA #s:

CURRENTLY APPROVED SCHEDULE CHANGE REQUEST / NEW PROJECT SCHEDULE

21. Current Fiscal Year: 13 21a. Request Fiscal Year to:

22. Current Bid Pkg Ready Date: **TBD** 22a. Request Bid Pkg Ready Date to:

TBD 23. Current Bid Adv Date: 23a. Request Bid Adv Date to:

ADDITIONAL DETAILS

24a. Scope Changed?No	24c. Work Type Changed?No
24b. Project Name/Location Changed?No	24d. What is the current Stage? Post Stage IV
Have ENVIRONMENTAL Clearance?YES	Have MATERIALS Memo?YES
Have U&RR Clearance?YES	Have C&S Approval?YES
Have R/W Clearance?YES	Have CUSTOMIZED Schedule?NO
Scoping Document Completed? YES	

25. DESCRIPTION OF REQUEST:

Increase budget.

26. JUSTIFICATION:

Increase is neccessary to cover preconstruction phase costs(Design Consultant and Preconstruction Services).

Staff - \$120k Consultant - \$660k ICAP - \$70k

Page 191 of 266

27. CONCERNS OF THE PROJECT TEAM REGARDING THE REQUEST:

28. OTHER ALTERNATIVES:

REQUESTED ACTIONS:

Request to be in PPAC Agenda for 5/29/2013 . Change in Budget.

APPROVED/RECOMMENDED ACTIONS:





WEB PRB REQUEST FORM (version 3.0)

1. PRB MEETING DATE:05/21/2013

2. Phone Teleconference?No

At Phone #: Video Teleconference?No

Click here to view all previous PRB Actions for this project

GENERAL INFORMATION

4. Project Manager / Presenter Information: 3. Form Date:

05/30/2013 Joseph Salazar (602) 712-7077

Org 9575, Roadway Grp-Const 1611 W Jackson St 5. Form Created By:

Joseph Salazar

PROJECT INFORMATION

6. Project Location / Name: 7. Type of Work:

WADDELL ROAD TO MOUNTAIN VEIW ROAD CONSTRUCT LANDSCAPE

13. TRACS #: 8. CPS Id: 9. District: 10. Route: **11. County:** 12. Beg MP: 14. Len (mi.): 15. Fed ID #:

OF1L Phoenix 303 Maricopa 114.0 H833201C 4.0 303-A(213)T

(Tracs# not in Adv)

PROJECT REQUEST SUMMARY

45212 17. Original Program Item # (Current 5 Yr Program):

18. Current Approved 18a. (+/-) Program Budget 18b. Total Program Budget Request (in \$000): After Request (in \$000): Program Budget (in \$000):

> -300 4.200 4.500

19. Currently Approved Budget Funding List: 19a. New / Budget Change Request Funding List:

Amount (in \$000): 4,500 Fund Item #: 45212 Amount (in \$000): Fund Item #: OTHR13

Comments: Details: Details: Comments:

FY:0-.-. FY:2013-WADDELL RD -RTP Cashflow

MOUNTAIN VIEW RD-Construct Landscape

20. JPA #s: 12-128-1

ALL of the JPA(s) been signed? Yes ADOT will advertise this project? Yes

CURRENTLY APPROVED SCHEDULE CHANGE REQUEST / NEW PROJECT SCHEDULE

21. Current Fiscal Year: 13 21a. Request Fiscal Year to:

22. Current Bid Pkg Ready Date: 04/29/2013 22a. Request Bid Pkg Ready Date to:

23a. Request Bid Adv Date to: 23. Current Bid Adv Date: 06/28/2013

ADDITIONAL DETAILS

24a. Scope Changed?No 24c. Work Type Changed?No 24b. Project Name/Location Changed? No 24d. What is the current Stage? Stage IV **Have ENVIRONMENTAL Clearance?**YES Have MATERIALS Memo?NA Have U&RR Clearance?YES Have C&S Approval?NA Have CUSTOMIZED Schedule?NA Have R/W Clearance?YES **Scoping Document Completed?NA**

25. DESCRIPTION OF REQUEST:

Decrease budget.

26. JUSTIFICATION:

Transfer \$300,000.00 construction funding from this project to H833101C PEORIA TO WADDELL ROAD construction funding. Construction estimate for this project is lower than the programed amount.

27. CONCERNS OF THE PROJECT TEAM REGARDING THE REQUEST:

28. OTHER ALTERNATIVES:

REQUESTED ACTIONS: APPROVED/RECOMMENDED ACTIONS:

Request to be in PPAC Agenda for 5/29/2013. Item(s) Approved. Subject to PPAC Approval.

Change in Budget.



WEB PRB REQUEST FORM (version 3.0)

At Phone #:

1. PRB MEETING DATE:05/21/2013

2. Phone Teleconference?No

Video Teleconference?No

Click here to view all previous PRB Actions for this project

GENERAL INFORMATION

4. Project Manager / Presenter Information: 3. Form Date:

05/30/2013 Joseph Salazar (602) 712-7077

5. Form Created By: Joseph Salazar

9575 Roadway Grp-Const Chrgs

1611 W Jackson St, , 617E

PROJECT INFORMATION

6. Project Location / Name: 7. Type of Work: Peoria Ave to Waddell Road Landscape Construction

9. District: 11. County: 8. CPS Id: 10. Route: 12. Beg MP: 13. TRACS #: 14. Len (mi.): 15. Fed ID #: WB1L Phoenix 303 Maricopa 112 H833101C 303-A(212)T

(Tracs# not in Adv)

PROJECT REQUEST SUMMARY

17. Original Program Item # (Current 5 Yr Program):

18. Current Approved 18a. (+/-) Program Budget 18b. Total Program Budget Request (in \$000): After Request (in \$000): Program Budget (in \$000):

300 2.400 2.700

19. Currently Approved Budget Funding List: 19a. New / Budget Change Request Funding List:

Amount (in \$000): 2,400 Fund Item #: 45112 300 Fund Item #: OTHR13 Amount (in \$000):

Comments: Details: Details: Comments:

FY:2013-PEORIA AVE -RTP Cashflow FY:0-.-. WADDELL RD-Construct

Landscape

20. JPA #s: 12-127-1

ALL of the JPA(s) been signed? Yes ADOT will advertise this project? Yes

CURRENTLY APPROVED SCHEDULE CHANGE REQUEST / NEW PROJECT SCHEDULE

21. Current Fiscal Year: 2013 21a. Request Fiscal Year to:

22. Current Bid Pkg Ready Date: 04/29/2013 22a. Request Bid Pkg Ready Date to:

23. Current Bid Adv Date: 06/28/2013 23a. Request Bid Adv Date to:

ADDITIONAL DETAILS

24a. Scope Changed?No 24c. Work Type Changed?No 24b. Project Name/Location Changed? No 24d. What is the current Stage? N/A **Have ENVIRONMENTAL Clearance?**YES Have MATERIALS Memo?NA Have U&RR Clearance?YES Have C&S Approval?NA Have CUSTOMIZED Schedule?NA Have R/W Clearance?YES **Scoping Document Completed?NA**

25. DESCRIPTION OF REQUEST:

Increase budget.

26. JUSTIFICATION:

Add \$300,000.00 constuction funding to this project from H832201C WADDELL RD TO MOUNTAIN VIEW. Construction estimate for this project is higher than the programed amount.

27. CONCERNS OF THE PROJECT TEAM REGARDING THE REQUEST:

28. OTHER ALTERNATIVES:

REQUESTED ACTIONS:

Request to be in PPAC Agenda for 5/29/2013. Item(s) Approved. Subject to PPAC Approval.

Change in Budget.

APPROVED/RECOMMENDED ACTIONS:





WEB PRB REQUEST FORM (version 3.0)

1. PRB MEETING DATE:05/21/2013

2. Phone Teleconference?No

At Phone #: Video Teleconference?No

Click here to view all previous PRB Actions for this project

GENERAL INFORMATION

4. Project Manager / Presenter Information: 3. Form Date:

05/30/2013 Steve Beasley (602) 712-7645

9019 Valley Proj Const Direct 1611 W Jackson St, 28, EM01 5. Form Created By:

Steve Beasley

PROJECT INFORMATION

6. Project Location / Name: 7. Type of Work: US60 to Happy Valley Parkway Design Reconstruction

11. County: 13. TRACS #: 8. CPS Id: 9. District: 10. Route: 12. Beg MP: 14. Len (mi.): 15. Fed ID #: WC1J Phoenix 303 Maricopa 119 H689601D NH-303-B(AXX)

PROJECT REQUEST SUMMARY

17. Original Program Item # (Current 5 Yr Program):

22a. Request Bid Pkg Ready Date to:

18. Current Approved 18a. (+/-) Program Budget 18b. Total Program Budget Program Budget (in \$000): Request (in \$000): After Request (in \$000): 800 4.821 4.021

19. Currently Approved Budget Funding List: 19a. New / Budget Change Request Funding List:

Amount (in \$000): 236 Fund Item #: VARSP10 Amount (in \$000): 800 Fund Item #: OTHR13

Comments: Details: Details: Comments: FY:0-.-. FY:0-.-. RTP Cashflow 2013

Amount (in \$000): 3,144 Fund Item #: VARSP11

Details: Comments: FY:0-.-.

Amount (in \$000): 404 Fund Item #: VARSP12

Comments: Details:

FY:0-.-.

Amount (in \$000): 237 Fund Item #: VARSP13

Details: Comments:

FY:0-.-.

I certify that I have verified AND received approval for ALL of the new Funding Sources listed above.

20. JPA #s:

CURRENTLY APPROVED SCHEDULE CHANGE REQUEST / NEW PROJECT SCHEDULE 21. Current Fiscal Year: 2013 21a. Request Fiscal Year to: 22. Current Bid Pkg Ready Date: **TBD**

23. Current Bid Adv Date: 23a. Request Bid Adv Date to: **TBD**

ADDITIONAL DETAILS

24a. Scope Changed?No	24c. Work Type Changed?No
24b. Project Name/Location Changed?No	24d. What is the current Stage? Stage II
Have ENVIRONMENTAL Clearance?NO	Have MATERIALS Memo?NO
Have U&RR Clearance?NO	Have C&S Approval?NO
Have R/W Clearance?NO	Have CUSTOMIZED Schedule?NO
Scoping Document Completed?NO	

25. DESCRIPTION OF REQUEST:

Increase budget. Page 195 of 266

26. JUSTIFICATION:

FY13 federal funds will be used to advance the funding for construction of this segment using design-build method of project delivery.

Funding has not received final MAG approval. Anticipated on June 19th, 2013.

Staff - \$246k Consultant - \$484k ICAP - \$70k

27. CONCERNS OF THE PROJECT TEAM REGARDING THE REQUEST:

28. OTHER ALTERNATIVES:

REQUESTED ACTIONS:

Change in FY.
Update/Establish Schedule.
Request to be in PPAC Agenda for 5/29/2013.
Change in Budget.

APPROVED/RECOMMENDED ACTIONS:



PRB Item #: 36

ARIZONA DEPARTMENT OF TRANSPORTATION INTERMODAL TRANSPORTATION DIVISION WER DRR DECUEST FORM (vorsion 3.0)

WEB PRB REQUEST FORM (version 3.0)

At Phone #:

1. PRB MEETING DATE:05/21/2013

2. Phone Teleconference?No

Video Teleconference?No

Click here to view all previous PRB Actions for this project

GENERAL INFORMATION

3. Form Date: 4. Project Manager / Presenter Information:

05/30/2013 Steve Beasley (602) 712-7645

5. Form Created By: 9019 Valley Proj Const Direct 1611 W Jackson St, 28, EM01

Steve Beasley

PROJECT INFORMATION

6. Project Location / Name: 7. Type of Work:
SR 202L RED MTN. (101-BROADWAY RD) Design Major Widening

8. CPS Id: 9. District: 10. Route: 11. County: 12. Beg MP: 13. TRACS #: 14. Len (mi.): 15. Fed ID #:

YR1K Phoenix 202 Maricopa 9 H816901D 20

PROJECT REQUEST SUMMARY

17. Original Program Item # (Current 5 Yr Program):

18. Current Approved18a. (+/-) Program Budget18b. Total Program BudgetProgram Budget (in \$000):Request (in \$000):After Request (in \$000):

4,300 1,766 6,066

19. Currently Approved Budget Funding List: 19a. New / Budget Change Request Funding List:

Amount (in \$000): 1,839 Fund Item #: 42210 Amount (in \$000): 1,766 Fund Item #: OTHR13

<u>Comments:</u> <u>Details:</u> <u>Comments:</u> <u>Details:</u>

FY:0-.-. RTP Cashflow 2013 FY:0-.-.

Amount (in \$000). 1 001 Fund Hom # 42242

 Amount (in \$000):
 1,881
 Fund Item #:
 42213

 Comments:
 Details:

REGIONWIDE-Preliminary Engineering (Management

Consultants, 30% Plans

Design)

FY:2013-MAG

Amount (in \$000): 303 Fund Item #: 42312

<u>Comments:</u> <u>Details:</u> FY:0-.-.

Amount (in \$000): 4 Fund Item #: 42412

Comments: Details:

FY:0-.-.

Amount (in \$000): 153 Fund Item #: 42213

Comments: Details: FY:2013-MAG

REGIONWIDE-Preliminary Engineering (Management

Consultants, 30% Plans

Design)

<u>Amount (in \$000):</u> 120 <u>Fund Item #:</u> VARSP12

<u>Comments:</u>
. <u>Details:</u>
. FY:0-.-.

I certify that I have verified AND received approval for ALL of the new Funding Sources listed above.

20. JPA #s:

CURRENTLY APPROVED SCHEDULE	CHANGE REQUEST / NEW PROJECT SCHEDULE	
21. Current Fiscal Year:	21a. Request Fiscal Year to: 2013	
22. Current Bid Pkg Ready Date:	22a. Request Bid Pkg Ready Date to:	
23. Current Bid Adv Date:	23a. Request Bid Adv Date to: 08/01/2013	

ADDITIONAL DETAILS

24a. Scope Changed?No	24c. Work Type Changed?No
24b. Project Name/Location Changed?No	24d. What is the current Stage? Pre Stage II
Have ENVIRONMENTAL Clearance?YES	Have MATERIALS Memo?NO
Have U&RR Clearance?NO	Have C&S Approval?NO
Have R/W Clearance?NO	Have CUSTOMIZED Schedule?NO
Scoping Document Completed?YES	

25. DESCRIPTION OF REQUEST:

Increase budget.

26. JUSTIFICATION:

Federal funds will be used to accelerate the construction from the current planned years. Establish a design-build project to be advertised in August 2013.

Staff - \$537k Consultant - \$1,076k ICAP - \$153k

27. CONCERNS OF THE PROJECT TEAM REGARDING THE REQUEST:

28. OTHER ALTERNATIVES:

REQUESTED ACTIONS:

Change in FY.
Update/Establish Schedule.
Request to be in PPAC Agenda for 5/29/2013.
Change in Budget.

APPROVED/RECOMMENDED ACTIONS:



PRB Item #: 35

ARIZONA DEPARTMENT OF TRANSPORTATION INTERMODAL TRANSPORTATION DIVISION WER BER BEQUEST FORM (vorsion 2.0)

WEB PRB REQUEST FORM (version 3.0)

1. PRB MEETING DATE:05/21/2013
2. Phone Teleconference?No At Phone #:

Video Teleconference?No Click here to view all previous PRB Actions for this project

GENERAL INFORMATION

3. Form Date: 4. Project Manager / Presenter Information:

05/24/2013 Steve Beasley (602) 712-7645

5. Form Created By: 9019 Valley Proj Const Direct 1611 W Jackson St, 28, EM01

Steve Beasley

PROJECT INFORMATION

<u>6. Project Location / Name:</u> <u>7. Type of Work:</u>

US60 to Happy Valley Parkway Capacity Additions - Reconstruction

8. CPS Id: 9. District: 10. Route: 11. County: 12. Beg MP: 13. TRACS #: 14. Len (mi.): 15. Fed ID #:

WC1J Phoenix 303 Maricopa 119 H689601C 6 NH-303-B(AXX)

(Tracs# not in Adv)

PROJECT REQUEST SUMMARY

17. Original Program Item # (Current 5 Yr Program):

18. Current Approved18a. (+/-) Program Budget18b. Total Program BudgetProgram Budget (in \$000):Request (in \$000):After Request (in \$000):

0 52,100 52,100

19. Currently Approved Budget Funding List: 19a. New / Budget Change Request Funding List:

Amount (in \$000): Fund Item #: Amount (in \$000): 52,100 Fund Item #: OTHR13

Comments:Details:Comments:Details:RTP Cash FlowFY:0---

I certify that I have verified AND received approval for ALL of the new Funding Sources listed above.

20. JPA #s:

CURRENTLY APPROVED SCHEDULE CHANGE REQUEST / NEW PROJECT SCHEDULE

21. Current Fiscal Year: 2013

22. Current Bid Pkg Ready Date: 22a. Request Bid Pkg Ready Date to:

23. Current Bid Adv Date: 08/01/2013

ADDITIONAL DETAILS

 24a. Scope Changed?No
 24c. Work Type Changed?No

 24b. Project Name/Location Changed?No
 24d. What is the current Stage? Stage II

 Have ENVIRONMENTAL Clearance?NO
 Have MATERIALS Memo?NO

 Have U&RR Clearance?NO
 Have C&S Approval?NO

 Have R/W Clearance?NO
 Have CUSTOMIZED Schedule?NO

 Scoping Document Completed?NO

25. DESCRIPTION OF REQUEST:

Establish a new project.

26. JUSTIFICATION:

This project will use Design build as an alternative delivery method. FY13 Federal funds are available to accelerate the construction project from the current planned years.

Funding has not received final MAG approval. Anticipated on June 19th, 2013.

27. CONCERNS OF THE PROJECT TEAM REGARDING THE REQUEST:

28. OTHER ALTERNATIVES:

REQUESTED ACTIONS:

Establish a New Project.

Request to be in PPAC Agenda for 5/29/2013.

APPROVED/RECOMMENDED ACTIONS:

Item(s) Approved. Subject to PPAC Approval.



Page 199 of 266



ARIZONA DEPARTMENT OF TRANSPORTATION INTERMODAL TRANSPORTATION DIVISION WER BER BEQUEST FORM (vorsion 2.0)

WEB PRB REQUEST FORM (version 3.0)

1. PRB MEETING DATE:05/21/2013

2. Phone Teleconference?No

onference?No At Phone #:

Video Teleconference?No Click here to view all previous PRB Actions for this project

GENERAL INFORMATION

3. Form Date: 4. Project Manager / Presenter Information:

05/24/2013 Steve Beasley (602) 712-7645

5. Form Created By: 9019 Valley Proj Const Direct 1611 W Jackson St, 28, EM01

Steve Beasley

PROJECT INFORMATION

6. Project Location / Name: 7. Type of Work:

SR 202 RED MTN. (SR 101-BROADWAY RD)

Capacity Additions (Major Widening)

8. CPS Id: 9. District: 10. Route: 11. County: 12. Beg MP: 13. TRACS #: 14. Len (mi.): 15. Fed ID #:

YR1K Phoenix 202 Maricopa 9 H816901C 20

PROJECT REQUEST SUMMARY

17. Original Program Item # (Current 5 Yr Program):

(Tracs# not in Adv)

18. Current Approved18a. (+/-) Program Budget18b. Total Program BudgetProgram Budget (in \$000):Request (in \$000):After Request (in \$000):

0 115,934 115,934

19. Currently Approved Budget Funding List:

19a. New / Budget Change Request Funding List:

Amount (in \$000): Fund Item #: Amount (in \$000): 85,934 Fund Item #: OTHR13

 Comments:
 Details:
 Comments:
 Details:

 RTP Cash Flow 2013
 FY:0-.-.

Amount (in \$000): 30,000 Fund Item #: OTHR14

Comments: Details: RTP Cash Flow 2014 FY:0-.-

I certify that I have verified AND received approval for ALL of the new Funding Sources listed above.

20. JPA #s:

CURRENTLY APPROVED SCHEDULE CHANGE REQUEST / NEW PROJECT SCHEDULE

21. Current Fiscal Year: 2013

22. Current Bid Pkg Ready Date: 22a. Request Bid Pkg Ready Date to:

23. Current Bid Adv Date: 23a. Request Bid Adv Date to: 08/01/2013

ADDITIONAL DETAILS

24a. Scope Changed?No	24c. Work Type Changed?No
24b. Project Name/Location Changed?No	24d. What is the current Stage? Pre Stage II
Have ENVIRONMENTAL Clearance? YES	Have MATERIALS Memo?NO
Have U&RR Clearance?NO	Have C&S Approval?NO
Have R/W Clearance?NO	Have CUSTOMIZED Schedule?NO
Scoping Document Completed? YES	

25. DESCRIPTION OF REQUEST:

Establish a new project.

26. JUSTIFICATION:

This project will use Design build as an alternative delivery method. FY13 Federal funds are available to accelerate the construction project from the current planned years.

Funding has not received final MAG approval. Anticipated on June 19th, 2013.

27. CONCERNS OF THE PROJECT TEAM REGARDING THE REQUEST:

Establish a New Project.
Request to be in PPAC Agenda for 5/29/2013.

APPROVED/RECOMMENDED ACTIONS:





ARIZONA DEPARTMENT OF TRANSPORTATION INTERMODAL TRANSPORTATION DIVISION WEB PRB REQUEST FORM (version 3.0)

1. PRB MEETING DATE:05/21/2013

2. Phone Teleconference?No

Video Teleconference?No

At Phone #:

GENERAL INFORMATION

4. Project Manager / Presenter Information: 3. Form Date:

05/21/2013 Jodi Rooney (602) 206-3524 9221 Proj Mgmt Local Gov't Cons 1615 W Jackson St, EM11 5. Form Created By:

Jodi Rooney

PROJECT INFORMATION

6. Project Location / Name: 7. Type of Work:

Narrative Cost Allocation Methodology - LPA Oversight Innovative Finance Research Project

12. Beg MP: 8. CPS Id: 9. District: 10. Route: **11. County:** 13. TRACS #: 14. Len (mi.): 15. Fed ID #:

> Statewide M511101X

PROJECT REQUEST SUMMARY

17. Original Program Item # (Current 5 Yr Program):

18. Current Approved 18a. (+/-) Program Budget 18b. Total Program Budget Program Budget (in \$000): Request (in \$000): After Request (in \$000):

> 500 500

19. Currently Approved Budget Funding List: 19a. New / Budget Change Request Funding List:

Amount (in \$000): Fund Item #: Amount (in \$000): 500 Fund Item #: 72313

Comments: **Details:** Details: Comments:

> FY:2013-CONTINGENCY-Pro gram Cost Adjustments

I certify that I have verified AND received approval for ALL of the new Funding Sources listed above.

20. JPA #s:

CURRENTLY APPROVED SCHEDULE CHANGE REQUEST / NEW PROJECT SCHEDULE

21. Current Fiscal Year: 21a. Request Fiscal Year to:

22. Current Bid Pkg Ready Date: 22a. Request Bid Pkg Ready Date to:

23. Current Bid Adv Date: 23a. Request Bid Adv Date to:

ADDITIONAL DETAILS

24a. Scope Changed?No	24c. Work Type Changed?No
24b. Project Name/Location Changed?No	24d. What is the current Stage?N/A
Have ENVIRONMENTAL Clearance?NO	Have MATERIALS Memo?NO
Have U&RR Clearance?NO	Have C&S Approval?NO
Have R/W Clearance?NO	Have CUSTOMIZED Schedule?NO
Scoping Document Completed?NO	

25. DESCRIPTION OF REQUEST:

Establish a new project.

26. JUSTIFICATION:

Approval was granted by FHWA for a Narrative Cost Allocation Methodology (NCAM) for Local Public Agency (LPA) Oversight and Monitoring. This requires a means of funding to implement essential oversight and monitoring activities. ADOT will develop and provide a written account for the basis by which costs associated with the monitoring and oversight on local public agency Federal-aid projects will be allocated. Furthermore, the NCAM will document, measure, evaluate, and report on the methodology effectiveness. ADOT will be reimbursed for the Federal share of the LPA monitoring and oversight costs using eligible Federal funds in accordance with the NCAM.

27. CONCERNS OF THE PROJECT TEAM REGARDING THE REQUEST:

Establish a New Project.
Request to be in PPAC Agenda for 5/29/2013.

APPROVED/RECOMMENDED ACTIONS:





ARIZONA DEPARTMENT OF TRANSPORTATION INTERMODAL TRANSPORTATION DIVISION WEB PRB REQUEST FORM (version 3.0)

1. PRB MEETING DATE:05/21/2013

2. Phone Teleconference?No

Video Teleconference?No

At Phone #:

GENERAL INFORMATION

4. Project Manager / Presenter Information: 3. Form Date:

05/21/2013 Patrick Stone (602) 712-4428 9215 Statewide Project Mgmt-Rarf

5. Form Created By:

Patrick Stone

1615 W Jackson St., EM11

PROJECT INFORMATION

6. Project Location / Name: 7. Type of Work:

Bridge Inspection Software Bridge Inspection Software

11. County: 12. Beg MP: 13. TRACS #: 8. CPS Id: 9. District: 10. Route: 14. Len (mi.): 15. Fed ID #:

> Phoenix 0000 Maricopa SB452

> > (Tracs# not in Adv)

PROJECT REQUEST SUMMARY

17. Original Program Item # (Current 5 Yr Program):

18. Current Approved 18a. (+/-) Program Budget 18b. Total Program Budget Program Budget (in \$000): Request (in \$000): After Request (in \$000):

94

19. Currently Approved Budget Funding List: 19a. New / Budget Change Request Funding List:

Amount (in \$000): Fund Item #: Amount (in \$000): Fund Item #: 76213

Comments: Details: Comments: Details:

FY:2013-BRIDGE **REPLACEMENT &** REHABILITATION (LOCAL

PROJECTS)-Bridge

Replacement & Rehabilitation

Amount (in \$000): Fund Item #: 72313

Comments: Details:

FY:2013-CONTINGENCY-Pro

gram Cost Adjustments

I certify that I have verified AND received approval for ALL of the new Funding Sources listed above.

20. JPA #s:

CURRENTLY APPROVED SCHEDULE CHANGE REQUEST / NEW PROJECT SCHEDULE

21. Current Fiscal Year: 13 21a. Request Fiscal Year to:

22. Current Bid Pkg Ready Date: 22a. Request Bid Pkg Ready Date to:

23. Current Bid Adv Date: 23a. Request Bid Adv Date to:

ADDITIONAL DETAILS

24a. Scope Changed?No	24c. Work Type Changed?No
24b. Project Name/Location Changed?No	24d. What is the current Stage?N/A
Have ENVIRONMENTAL Clearance?NO	Have MATERIALS Memo?NO
Have U&RR Clearance?NO	Have C&S Approval?NA
Have R/W Clearance?NO	Have CUSTOMIZED Schedule?NA
Scoping Document Completed?NO	

25. DESCRIPTION OF REQUEST:

Establish a new project.

26. JUSTIFICATION:

The request is for an annual maintenance fee for AASHTOWare Bridge Management, AASHTOWare Bridge Rating and BRASS Load Rating software used in conjunction with the inventory and inspection of bridges in compliance with FHWA requirments listed in 23 CFR 650 (c). The request includes a service unit with AASHTOWare for customization of the Bridge Management software.

MAG TIP PHX13-106

27. CONCERNS OF THE PROJECT TEAM REGARDING THE REQUEST:

28. OTHER ALTERNATIVES:

REQUESTED ACTIONS:

Establish a New Project.

Request to be in PPAC Agenda for 5/29/2013 .

APPROVED/RECOMMENDED ACTIONS:





ARIZONA DEPARTMENT OF TRANSPORTATION INTERMODAL TRANSPORTATION DIVISION WEB PRB REQUEST FORM (version 3.0)

1. PRB MEETING DATE:05/21/2013

2. Phone Teleconference?No Video Teleconference?No At Phone #:

GENERAL INFORMATION

4. Project Manager / Presenter Information: 3. Form Date:

05/21/2013 Patrick Stone (602) 712-4428 9215 Statewide Project Mgmt-Rarf 1615 W Jackson St,, EM11 5. Form Created By:

Patrick Stone

PROJECT INFORMATION

6. Project Location / Name: 7. Type of Work: **Bridge Inspection Equipment Rental Bridge Inspection**

11. County: 13. TRACS #: 8. CPS Id: 9. District: 10. Route: 12. Beg MP: 14. Len (mi.): 15. Fed ID #:

> Phoenix 0000 Maricopa SB453

> > (Tracs# not in Adv)

PROJECT REQUEST SUMMARY

17. Original Program Item # (Current 5 Yr Program):

18. Current Approved 18a. (+/-) Program Budget 18b. Total Program Budget Program Budget (in \$000): Request (in \$000): After Request (in \$000):

195 195

19. Currently Approved Budget Funding List: 19a. New / Budget Change Request Funding List:

Amount (in \$000): Fund Item #: Amount (in \$000): Fund Item #: 72313

Comments: **Details:** Comments: Details:

FY:2013-CONTINGENCY-Pro

gram Cost Adjustments

I certify that I have verified AND received approval for ALL of the new Funding Sources listed above.

N/A 20. JPA #s:

ALL of the JPA(s) been signed? ADOT will advertise this project?

CURRENTLY APPROVED SCHEDULE CHANGE REQUEST / NEW PROJECT SCHEDULE

21. Current Fiscal Year: 21a. Request Fiscal Year to: 13

22. Current Bid Pkg Ready Date: 22a. Request Bid Pkg Ready Date to: 23. Current Bid Adv Date: 23a. Request Bid Adv Date to:

ADDITIONAL DETAILS

24a. Scope Changed?No	24c. Work Type Changed?No
24b. Project Name/Location Changed? No	24d. What is the current Stage? N/A
Have ENVIRONMENTAL Clearance?NO	Have MATERIALS Memo?NO
Have U&RR Clearance?NO	Have C&S Approval?NA
Have R/W Clearance?NO	Have CUSTOMIZED Schedule?NA
Scoping Document Completed?NO	

25. DESCRIPTION OF REQUEST:

Establish a new project.

26. JUSTIFICATION:

This is a request to create a new local project for Bridge Inspection Equipment Rentals for the City of Phoenix. The equipment rentals are used in conjunction with the inventory and inspection of bridges as required in 23 CFR 650 (c).

MAG TIP PHX13-107

27. CONCERNS OF THE PROJECT TEAM REGARDING THE REQUEST:

Establish a New Project.
Request to be in PPAC Agenda for 5/29/2013.

APPROVED/RECOMMENDED ACTIONS:





ARIZONA DEPARTMENT OF TRANSPORTATION INTERMODAL TRANSPORTATION DIVISION WEB PRB REQUEST FORM (version 3.0)

1. PRB MEETING DATE:05/21/2013

2. Phone Teleconference?No Video Teleconference?No At Phone #:

GENERAL INFORMATION

4. Project Manager / Presenter Information: 3. Form Date:

05/21/2013 Patrick Stone (602) 712-4428 9215 Statewide Project Mgmt-Rarf 1615 W Jackson St,, EM11

5. Form Created By: Patrick Stone

PROJECT INFORMATION

6. Project Location / Name: 7. Type of Work: Bridge Inspection - Various Locations **Bridge Inspection**

11. County: 13. TRACS #: 8. CPS Id: 9. District: 10. Route: 12. Beg MP: 14. Len (mi.): 15. Fed ID #:

> Phoenix 0000 Maricopa SB454

> > (Tracs# not in Adv)

PROJECT REQUEST SUMMARY

17. Original Program Item # (Current 5 Yr Program):

18. Current Approved 18a. (+/-) Program Budget 18b. Total Program Budget Program Budget (in \$000): Request (in \$000): After Request (in \$000):

401 401

19. Currently Approved Budget Funding List: 19a. New / Budget Change Request Funding List:

Amount (in \$000): Fund Item #: Amount (in \$000): 401 Fund Item #: 72313

Comments: **Details:** Comments: Details:

FY:2013-CONTINGENCY-Pro

gram Cost Adjustments

I certify that I have verified AND received approval for ALL of the new Funding Sources listed above.

N/A 20. JPA #s:

ALL of the JPA(s) been signed? ADOT will advertise this project?

CURRENTLY APPROVED SCHEDULE CHANGE REQUEST / NEW PROJECT SCHEDULE

21. Current Fiscal Year: 21a. Request Fiscal Year to: 13

22. Current Bid Pkg Ready Date: 22a. Request Bid Pkg Ready Date to: 23. Current Bid Adv Date: 23a. Request Bid Adv Date to:

ADDITIONAL DETAILS

,	
24a. Scope Changed? No	24c. Work Type Changed?No
24b. Project Name/Location Changed?No	24d. What is the current Stage? N/A
Have ENVIRONMENTAL Clearance?NO	Have MATERIALS Memo?NO
Have U&RR Clearance?NO	Have C&S Approval?NA
Have R/W Clearance?NO	Have CUSTOMIZED Schedule?NA
Scoping Document Completed?NO	

25. DESCRIPTION OF REQUEST:

Establish a new project.

26. JUSTIFICATION:

This is a request to create a new local project for Bridge Inspections for the City of Phoenix. These services are used to inventory and inspect bridges in compliance with FHWA requirements listed in 23 CFR 650 (c).

MAG TIP PHX13-933

27. CONCERNS OF THE PROJECT TEAM REGARDING THE REQUEST:

Establish a New Project.
Request to be in PPAC Agenda for 5/29/2013.

APPROVED/RECOMMENDED ACTIONS:





WEB PRB REQUEST FORM (version 3.0)

At Phone #:

1. PRB MEETING DATE:05/21/2013

2. Phone Teleconference?No

Video Teleconference?No

Click here to view all previous PRB Actions for this project

GENERAL INFORMATION

4. Project Manager / Presenter Information: 3. Form Date:

05/24/2013 Kaveh Behbahani (602) 712-8895 9620 Traffic Hes 1615 W Jackson St,, 065R 5. Form Created By:

Kaveh Behbahani

PROJECT INFORMATION

6. Project Location / Name: 7. Type of Work:

BROADWAY RD & PRIEST DR INTERSECTION ROAD INTERSECTION IMPROVEMENTS

9. District: 11. County: 12. Beg MP: 13. TRACS #: 15. Fed ID #: 8. CPS Id: 10. Route: 14. Len (mi.): GF1M Phoenix 0000 Maricopa TMP SH53801C TMP-0(225)A

PROJECT REQUEST SUMMARY

17. Original Program Item # (Current 5 Yr Program):

18. Current Approved 18a. (+/-) Program Budget 18b. Total Program Budget Program Budget (in \$000): Request (in \$000): After Request (in \$000):

217

19. Currently Approved Budget Funding List:

19a. New / Budget Change Request Funding List:

Amount (in \$000): Fund Item #: Amount (in \$000): Fund Item #: 72813 Comments: Details: Comments: Details:

FY:2013-HIGHWAY SAFETY Resource code 132.0

> **IMPROVEMENT** PROGRAM-Safety

Amount (in \$000): Fund Item #: 72813 134

Details: Comments:

FY:2013-HIGHWAY SAFETY Resource code 132.9

> **IMPROVEMENT** PROGRAM-Safety

Amount (in \$000): Fund Item #: OTHR13

Comments: Details: Local Match City of Tempe FY:0-.-.

20. JPA #s:

CHANGE REQUEST / NEW PROJECT SCHEDULE CURRENTLY APPROVED SCHEDULE

21. Current Fiscal Year: 2013 21a. Request Fiscal Year to:

22. Current Bid Pkg Ready Date: 22a. Request Bid Pkg Ready Date to:

23. Current Bid Adv Date: 23a. Request Bid Adv Date to:

ADDITIONAL DETAILS

24a. Scope Changed?No	24c. Work Type Changed?No
24b. Project Name/Location Changed?No	24d. What is the current Stage?N/A
Have ENVIRONMENTAL Clearance?NO	Have MATERIALS Memo?NA
Have U&RR Clearance?YES	Have C&S Approval?NA
Have R/W Clearance?YES	Have CUSTOMIZED Schedule?NA
Scoping Document Completed?NO	

25. DESCRIPTION OF REQUEST:

26. JUSTIFICATION:

Establish a new Safety Project for construction of intersection safety improvements at Broadway Rd and Priest Dr in the city of Tempe in the Phoenix district. The proposed safety improvements will consist of the installation of a widened eastbound right turn lane from 8 ft to 12 ft, ADA sidewalk ramp improvements, and a southbound bus pull out in the amount of \$215,946.00. TIP Number - TMP12-119

Eligibility 11/09/2011

27. CONCERNS OF THE PROJECT TEAM REGARDING THE REQUEST:

28. OTHER ALTERNATIVES:

REQUESTED ACTIONS:

Establish a New Project.

Request to be in PPAC Agenda for 5/29/2013.

APPROVED/RECOMMENDED ACTIONS:





At Phone #:

WEB PRB REQUEST FORM (version 3.0)

1. PRB MEETING DATE:05/07/2013

2. Phone Teleconference?No

Video Teleconference?No Click here to view all previous PRB Actions for this project

GENERAL INFORMATION

4. Project Manager / Presenter Information: 3. Form Date:

05/14/2013 Ann Phillips (602) 712-7004

9660 Traffic Operations Section 2104 S 22nd Ave, 106, 013R 5. Form Created By:

Ann Phillips

PROJECT INFORMATION

6. Project Location / Name: 7. Type of Work: Fortuna TI Signal Coordination

8. CPS Id: 9. District: 11. County: 13. TRACS #: 10. Route: 12. Beg MP: 14. Len (mi.): 15. Fed ID #: PD1M Yuma Yuma 12 HX248 0.1 008-A(221)T

(Tracs# not in Adv)

PROJECT REQUEST SUMMARY

17. Original Program Item # (Current 5 Yr Program):

18. Current Approved 18a. (+/-) Program Budget 18b. Total Program Budget Request (in \$000): After Request (in \$000): Program Budget (in \$000):

35

19. Currently Approved Budget Funding List: 19a. New / Budget Change Request Funding List:

Amount (in \$000): Fund Item #: Amount (in \$000): 35 Fund Item #: 72313

Comments: Details: Comments: Details:

FY:2013-CONTINGENCY-Pro

gram Cost Adjustments

20. JPA #s:

CURRENTLY APPROVED SCHEDULE CHANGE REQUEST / NEW PROJECT SCHEDULE

21. Current Fiscal Year: 21a. Request Fiscal Year to: 13

22. Current Bid Pkg Ready Date: 22a. Request Bid Pkg Ready Date to:

23. Current Bid Adv Date: 23a. Request Bid Adv Date to:

ADDITIONAL DETAILS

24a. Scope Changed?No	24c. Work Type Changed?No
24b. Project Name/Location Changed?No	24d. What is the current Stage?N/A
Have ENVIRONMENTAL Clearance?NA	Have MATERIALS Memo?NA
Have U&RR Clearance?NA	Have C&S Approval?NA
Have R/W Clearance?NA	Have CUSTOMIZED Schedule?NA
10 11 10	

Scoping Document Completed?NA

25. DESCRIPTION OF REQUEST:

Establish a new project.

26. JUSTIFICATION:

Hire an on-call consultant to develop a traffic signal coordination project. There will be no Construction project from this signal coordination work from the Consultant. The Consultant will produce timing plans and the District will adjust the signal coordination.

\$25k Consultant

\$5k Staff

\$5k ICAP

27. CONCERNS OF THE PROJECT TEAM REGARDING THE REQUEST:

Establish a New Project.
Request to be in PPAC Agenda for 5/29/2013.

APPROVED/RECOMMENDED ACTIONS:





ARIZONA DEPARTMENT OF TRANSPORTATION INTERMODAL TRANSPORTATION DIVISION WEB PRB REQUEST FORM (version 3.0)

1. PRB MEETING DATE:05/21/2013

2. Phone Teleconference?Yes At Phone #: 520,429,4993

Video Teleconference?No Click here to view all previous PRB Actions for this project

GENERAL INFORMATION

4. Project Manager / Presenter Information: 3. Form Date:

05/29/2013 Steve Mishler (520) 388-4227

8195 Tucson Dist Const Chrgs 1221 S 2nd Ave, 113, T100 5. Form Created By:

Jason Hafner

PROJECT INFORMATION

6. Project Location / Name: 7. Type of Work:

SR189/ I-19 Design Dual Left Turn Lane

9. District: 8. CPS Id: 10. Route: **11. County:** 12. Beg MP: 13. TRACS #: 14. Len (mi.): 15. Fed ID #:

RI1M Tucson 189 Santa Cruz 2 H866001D 0.2

PROJECT REQUEST SUMMARY

17. Original Program Item # (Current 5 Yr Program):

18. Current Approved 18a. (+/-) Program Budget 18b. Total Program Budget Request (in \$000): After Request (in \$000): Program Budget (in \$000):

50

19. Currently Approved Budget Funding List: 19a. New / Budget Change Request Funding List:

Amount (in \$000): Fund Item #: Amount (in \$000): 50 Fund Item #: 72313

Comments: Details: Comments: Details:

FY:2013-CONTINGENCY-Pro

gram Cost Adjustments

20. JPA #s:

CURRENTLY APPROVED SCHEDULE CHANGE REQUEST / NEW PROJECT SCHEDULE

21. Current Fiscal Year: 21a. Request Fiscal Year to:

22. Current Bid Pkg Ready Date: 22a. Request Bid Pkg Ready Date to:

23. Current Bid Adv Date: 23a. Request Bid Adv Date to:

ADDITIONAL DETAILS

24a. Scope Changed?No	24c. Work Type Changed?No
24b. Project Name/Location Changed?No	24d. What is the current Stage?N/A
Have ENVIRONMENTAL Clearance?NO	Have MATERIALS Memo?NO
Have U&RR Clearance?NO	Have C&S Approval?NO
Have R/W Clearance?NO	Have CUSTOMIZED Schedule?NO
Scoping Document Completed?NO	

25. DESCRIPTION OF REQUEST:

Establish a new project.

26. JUSTIFICATION:

The port of entry is expanding to handle large volume of truck movement and dual left turn lanes will improve the increased flow of traffic. Construction project will be programmed in new FY Program in FY14. This project will use State funds.

\$46k Staff

\$4k ICAP

27. CONCERNS OF THE PROJECT TEAM REGARDING THE REQUEST:

Establish a New Project.
Request to be in PPAC Agenda for 5/29/2013.

APPROVED/RECOMMENDED ACTIONS:





WEB PRB REQUEST FORM (version 3.0)

1. PRB MEETING DATE:05/07/2013

2. Phone Teleconference?No

At Phone #:

Video Teleconference?No Click here to view all previous PRB Actions for this project

GENERAL INFORMATION

4. Project Manager / Presenter Information: 3. Form Date:

05/13/2013 Mahmud Hasan (602) 712-6908 9775 Bridge Hydraulics Section

5. Form Created By:

Mahmud Hasan

205 S 17th Ave, , 613E

PROJECT INFORMATION

6. Project Location / Name: 7. Type of Work: Wash Bridge, Str # 696 Design Scour Retrofit

9. District: 8. CPS Id: 10. Route: **11. County:** 12. Beg MP: 13. TRACS #: 14. Len (mi.): 15. Fed ID #: 089-D(204)T

JT1M Flagstaff Coconino 467.48 H862801D (Tracs# not in Adv)

PROJECT REQUEST SUMMARY

17. Original Program Item # (Current 5 Yr Program):

18. Current Approved 18a. (+/-) Program Budget 18b. Total Program Budget Request (in \$000): After Request (in \$000): Program Budget (in \$000):

> 173 173

19. Currently Approved Budget Funding List: 19a. New / Budget Change Request Funding List:

Amount (in \$000): Fund Item #: Amount (in \$000): Fund Item #: 76213

Comments: Details: Comments: Details:

125.9 FY:2013-BRIDGE **REPLACEMENT &** REHABILITATION (LOCAL

PROJECTS)-Bridge

Replacement & Rehabilitation

20. JPA #s:

CURRENTLY APPROVED SCHEDULE CHANGE REQUEST / NEW PROJECT SCHEDULE

21. Current Fiscal Year: 21a. Request Fiscal Year to:

22. Current Bid Pkg Ready Date: 22a. Request Bid Pkg Ready Date to:

23. Current Bid Adv Date: 23a. Request Bid Adv Date to:

ADDITIONAL DETAILS

24a. Scope Changed? No 24c. Work Type Changed? No 24b. Project Name/Location Changed?No 24d. What is the current Stage?N/A **Have ENVIRONMENTAL Clearance?**NO **Have MATERIALS Memo?**NO Have U&RR Clearance?NO Have C&S Approval?NO Have R/W Clearance?NO Have CUSTOMIZED Schedule?NO Scoping Document Completed?NO

25. DESCRIPTION OF REQUEST:

Establish a new design project.

26. JUSTIFICATION:

The purpose of this project is to construct scour countermeasures under the Wash Bridge in order to protect the foundations and subsequently the entire bridge structure from failure due to scour. This project is planned to be programmed for construction in FY 2017.

Current established design funding reflects pre-scoping estimates for scoping development, preliminary design and staff review.

Consultant - \$34k

Staff - \$126k

ICAP - 13k

Page 216 of 266

27. CONCERNS OF THE PROJECT TEAM REGARDING THE REQUEST:

28. OTHER ALTERNATIVES:

REQUESTED ACTIONS:

Establish a New Project. Request to be in PPAC Agenda for 5/29/2013 . APPROVED/RECOMMENDED ACTIONS:

Item(s) Approved. Subject to PPAC Approval.



PRB Item #: 23

ARIZONA DEPARTMENT OF TRANSPORTATION INTERMODAL TRANSPORTATION DIVISION WEB PRB REQUEST FORM (version 3.0)

1. PRB MEETING DATE:05/07/2013

2. Phone Teleconference?No

At Phone #:

Video Teleconference?No Click here to view all previous PRB Actions for this project

GENERAL INFORMATION

4. Project Manager / Presenter Information: 3. Form Date:

05/29/2013 Mike Andazola (602) 712-7629

Mike Andazola

9235 Proj Mgmt Grp-Const Chrgs 5. Form Created By:

205 S 17th Ave, , 614E

PROJECT INFORMATION

6. Project Location / Name: 7. Type of Work: SR 89A AT SR 260 INTERSECTION Add Turn Lane

12. Beg MP: 8. CPS Id: 11. County: 9. District: 10. Route: 13. TRACS #: 14. Len (mi.): 15. Fed ID #: WI1L Prescott **APR** Yavapai 349 H830101C 0.2 A89-A(208)A

PROJECT REQUEST SUMMARY

17. Original Program Item # (Current 5 Yr Program):

18. Current Approved 18a. (+/-) Program Budget 18b. Total Program Budget Request (in \$000): After Request (in \$000): Program Budget (in \$000): 224

19. Currently Approved Budget Funding List: 19a. New / Budget Change Request Funding List:

Amount (in \$000): Fund Item #: Amount (in \$000): 224 Fund Item #: 71213

Comments: Details: Comments: Details:

FY:2013-TRAFFIC

ENGINEERING-Traffic Signals

20. JPA #s:

CURRENTLY APPROVED SCHEDULE CHANGE REQUEST / NEW PROJECT SCHEDULE

21. Current Fiscal Year: 21a. Request Fiscal Year to: 13

05/15/2013 22. Current Bid Pkg Ready Date: 22a. Request Bid Pkg Ready Date to: 23. Current Bid Adv Date: 23a. Request Bid Adv Date to: 06/27/2013

ADDITIONAL DETAILS

24a. Scope Changed? No 24c. Work Type Changed? No 24b. Project Name/Location Changed?No 24d. What is the current Stage? Post Stage IV **Have MATERIALS Memo?**YES Have ENVIRONMENTAL Clearance?YES Have U&RR Clearance? YES Have C&S Approval?NO Have CUSTOMIZED Schedule?NO Have R/W Clearance?YES **Scoping Document Completed?**YES

25. DESCRIPTION OF REQUEST:

Establish a new project.

26. JUSTIFICATION:

Project is 100pct completed with clearances completed and is available for construction with balance from Traffic Signals funding source. Adding right turn lane to handle high right turn traffic during PM traffic.

27. CONCERNS OF THE PROJECT TEAM REGARDING THE REQUEST:

28. OTHER ALTERNATIVES:

REQUESTED ACTIONS:

Establish a New Project.

Request to be in PPAC Agenda for 5/29/2013.

APPROVED/RECOMMENDED ACTIONS:

Item(s) Approved. Subject to PPAC Approval.



Page 218 of 266



ARIZONA DEPARTMENT OF TRANSPORTATION INTERMODAL TRANSPORTATION DIVISION WEB PRB REQUEST FORM (version 3.0)

At Phone #:

1. PRB MEETING DATE:05/21/2013

2. Phone Teleconference?No

Video Teleconference?No Click here to view all previous PRB Actions for this project

GENERAL INFORMATION

4. Project Manager / Presenter Information: 3. Form Date:

05/30/2013 Mike Andazola (602) 712-7629

9210 Statewide Project Management 205 S 17th Ave, , 614E 5. Form Created By:

Mike Andazola

PROJECT INFORMATION

6. Project Location / Name: 7. Type of Work: London Bridge Road to I-40 Right of Way Fencing

9. District: 8. CPS Id: 10. Route: **11. County:** 12. Beg MP: 13. TRACS #: 14. Len (mi.): 15. Fed ID #: SK1L Kingman 95 Mohave 190 H846301C 095-C(213)A

PROJECT REQUEST SUMMARY

17. Original Program Item # (Current 5 Yr Program):

18. Current Approved 18a. (+/-) Program Budget 18b. Total Program Budget Program Budget (in \$000): Request (in \$000): After Request (in \$000):

1.400 1.400

19. Currently Approved Budget Funding List: 19a. New / Budget Change Request Funding List:

Amount (in \$000): Fund Item #: Amount (in \$000): 1,400 Fund Item #: 72313

Comments: Details: Comments: Details:

FY:2013-CONTINGENCY-Pro Kingman DM project

gram Cost Adjustments

20. JPA #s:

CURRENTLY APPROVED SCHEDULE CHANGE REQUEST / NEW PROJECT SCHEDULE

21. Current Fiscal Year: 21a. Request Fiscal Year to: 2013 06/01/2013 22. Current Bid Pkg Ready Date: 22a. Request Bid Pkg Ready Date to: 23. Current Bid Adv Date: 23a. Request Bid Adv Date to: 06/28/2013

ADDITIONAL DETAILS

24a. Scope Changed? No 24c. Work Type Changed? No 24b. Project Name/Location Changed? No 24d. What is the current Stage? Post Stage IV Have ENVIRONMENTAL Clearance?YES **Have MATERIALS Memo?**NA Have U&RR Clearance?NO Have C&S Approval?NO Have CUSTOMIZED Schedule?NO Have R/W Clearance?YES **Scoping Document Completed?**YES

25. DESCRIPTION OF REQUEST:

Establish a new project.

26. JUSTIFICATION:

Fencing will be placed on the Right of Way line to improve safety.

27. CONCERNS OF THE PROJECT TEAM REGARDING THE REQUEST:

28. OTHER ALTERNATIVES:

REQUESTED ACTIONS:

Establish a New Project.

Request to be in PPAC Agenda for 5/29/2013.

APPROVED/RECOMMENDED ACTIONS:

Item(s) Approved. Subject to PPAC Approval.

PRB Item #: 26

ARIZONA DEPARTMENT OF TRANSPORTATION INTERMODAL TRANSPORTATION DIVISION

At Phone #:

Design

WEB PRB REQUEST FORM (version 3.0)

1. PRB MEETING DATE:05/21/2013

2. Phone Teleconference?No

Video Teleconference?No

Click here to view all previous PRB Actions for this project

GENERAL INFORMATION

4. Project Manager / Presenter Information: 3. Form Date:

05/24/2013 Trent Thatcher (602) 712-4544 9620 Traffic Hsip 1615 W Jackson St,, 065R 5. Form Created By:

Trent Thatcher

PROJECT INFORMATION

7. Type of Work: 6. Project Location / Name:

Graham County Reay Lane Ditch Relocation

9. District: 10. Route: 8. CPS Id: **11. County:** 12. Beg MP: 13. TRACS #: 14. Len (mi.): 15. Fed ID #:

LU1M Safford Graham SH57103D GGH-0(205)T

PROJECT REQUEST SUMMARY

17. Original Program Item # (Current 5 Yr Program):

18. Current Approved 18a. (+/-) Program Budget 18b. Total Program Budget Program Budget (in \$000): Request (in \$000): After Request (in \$000):

73

19a. New / Budget Change Request Funding List: 19. Currently Approved Budget Funding List:

Amount (in \$000): Fund Item #: Amount (in \$000): Fund Item #: 72713

Comments: **Details:** Details: Comments:

FY:2013-HIGH RISK RURAL

ROADS-Safety

I certify that I have verified AND received approval for ALL of the new Funding Sources listed above.

2012-133 20. JPA #s:

ALL of the JPA(s) been signed? ADOT will advertise this project?

CURRENTLY APPROVED SCHEDULE CHANGE REQUEST / NEW PROJECT SCHEDULE

21. Current Fiscal Year: 21a. Request Fiscal Year to: 2013

22. Current Bid Pkg Ready Date: 22a. Request Bid Pkg Ready Date to: 23. Current Bid Adv Date: 23a. Request Bid Adv Date to:

ADDITIONAL DETAILS

24a. Scope Changed? No 24c. Work Type Changed? No 24b. Project Name/Location Changed?No 24d. What is the current Stage? N/A **Have ENVIRONMENTAL Clearance?**NO **Have MATERIALS Memo?**NO Have U&RR Clearance?NO Have C&S Approval?NO Have CUSTOMIZED Schedule?NO Have R/W Clearance?NO **Scoping Document Completed?**NO

25. DESCRIPTION OF REQUEST:

Establish a new safety project.

26. JUSTIFICATION:

Funding was allocated to SEAGO for FY13 High Risk Rural Road (HRRR)Program to be used for this Safford District project.

Graham County is aware that additional funds are needed and are working toward securing those funds.

Staff - \$13k

Consultant - \$60k

FY13 PE \$73K

FY14 ROW \$22K

FY17 Construction

JPA Executed 4/19/13

TIP Number GGH13-04

HSIP Eligibility granted 04/24/2012

Page 220 of 266

27. CONCERNS OF THE PROJECT TEAM REGARDING THE REQUEST:

28. OTHER ALTERNATIVES:

REQUESTED ACTIONS:

Establish a New Project. Request to be in PPAC Agenda for 5/29/2013 .

APPROVED/RECOMMENDED ACTIONS:

Item(s) Approved. Subject to PPAC Approval.



ARIZONA DEPARTMENT OF TRANSPORTATION MPD - Aeronautics Group

Project Committee Recommendations

AIRPORT:	TUCSON IN		UTUODITY			New Proje	ct
SPONSOR: CATEGORY: PROJECT NUMBER: AIP NUMBER:	TUCSON AI Commercial 2S1W		AUTHORITY		•	Changed I	Project
DATE:	May 3, 2013						
Current Prog Descriptio		Fiscal Year	State Share	Sponsor Share	FAA Share	Total Amount	Priority Number
Install Twy lighting & ligh B (W of Rwy 21 to WR 6, (Rwy 21 & D 1,500 lf), Tv Rwy 11R 3,000 lf), Twy D 21 to PR 1,000 lf), GA ra 1,000 lf), Twy A5 (Twy A Bombardier 7,600 lf)	,000 lf), Twy B vy A13 (S of 01 (W of Rwy mp (at ATCT	2012	\$817,379.00	\$90,819.00	\$0.00	\$908,198.00	75
Revised Prog Descriptio		Fiscal Year	State Share	Sponsor Share	FAA Share	Total Amount	Priority Number
Install Twy lighting and lig Twy A13 (S of Rwy 11R, D1 (W of Rwy 21 to PR2, ramp (at ATCT, 400 lf), T 11R to Bombardier, 3,800 remaining Twy Edge Ligh (50,000 lf); Grounding sig	3,000 lf), Twy , 2,000 lf), GA wy A5 (Rwy 0 lf); Replace nt recabling	2013	\$817,379.00	\$90,819.00	\$0.00	\$908,198.00	75
Justification For Rec Recent Master Plan L had been slated for lig	Jpdate and Ai	rfield Safe					
Source of Funds:		2013 - St	ate/Local Progra	ım (State Match)		A STATE OF THE STA	
Original Set-Aside	Amoun	t commi	tted to date	Present Ba	lance	Balance if App	oroved
\$10,085,872		\$8,202,	175	\$1,883,6	97	\$1,883,69	7
Aeronautics Proj	ect Develop	ment C	ommittee Rec	ommends to PF		Date: N	/lay 3, 2013
Aeronautics Repres	entative:	11/a	nay W	iles			
Priority Planning	Committee	Recom	mends to Trai	nsportation Boa	ard:		
		[] A	oproval [] Disapproval		Date: M	ay 29, 2013
State Transporta	tion Board	Action:					
		[] A _l	oproval [] Disapproval		Date: Jui	ne 14, 2013

STATE ENGINEER'S REPORT May 2013

The Status of Projects Under Construction report for May 2013 shows 102 projects under construction valued at \$984,453,191.62. The transportation board awarded 4 projects during May valued at approximately \$7.2 million.

During May the Department finalized 18 projects valued at \$32,274,358.30. Projects where the final cost exceeded the contractors bid amount by more than 5% are detailed in your board package.

Year to date we have finalized 241 projects. The total cost of these 241 projects has exceeded the contractors bid amount by 6.7%. Deducting incentive/bonus payments, revisions, omissions and additional work paid for by others, fiscal year to date reduces this percentage to 4.3%.

MONTHLY CONSTRUCTION REPORT

May-13

PROJECTS UNDER CONSTRUCTION	102
MONETARY VALUE OF CONTRACTS	\$984,453,191.62
PAYMENTS MADE TO DATE	\$688,503,194.74
INTERSTATE	30
PRIMARY	54
LOCAL GOVERNMENT	15
NON-FEDERAL AID	3
OTHER	0
CONTRACTS EXECUTED IN MAY 2013	3
MONETARY AMOUNT OF CONTRACTS EXECUTED	\$6,503,065.05

FIELD REPORTS SECTION

EXT. 7301

Arizona Department of Transportation Field Reports Section Completed Contracts Fiscal Year 2013 May, 2013

Project Number	Location District	State Estimate	Contractor	Bid Amount	Final Cost	Monetary Percent
IM 017-B(008)A H613601C Working Days: 52 = 0 Days Used: 377	MCGUIREVILLE REST AREA TO YV C Flagstaff District + 52					
		7,359,123.35	FISHER SAND & GRAVEL CO. DBA SOUTHWEST ASPHALT PAVING	Low Bid = (\$1,02) \$6,333,333.33	(\$1,025,790.02) or 13.94% under State Estimate \$6,391,706.08	\$58,372.75 0.9%
040-A-(209)A MP H721201C Kin Working Days: 134 = 110 Days Used: 134	MP 21 - WALNUT CREEK (WB) Kingman District 110 + 12 + 12					
		5,797,100.00	FNF CONSTRUCTION, INC.	Low Bid = (\$704, \$5,092,425.13	(\$704,674.87) or 12.16% under State Estimate \$5,617,633.96	\$525,208.83 10.3 %
068-A-(200)T H774401C Working Days: 125 Days Used: 102	MP 8.15 TO JUNCTION US 93 Kingman District					
		1,521,221.00	RUMMEL CONSTRUCTION, INC	Low Bid = (\$182, \$1,338,642.40	(\$182,578.60) or 12.00% under State Estimate \$1,340,737.69	\$2,095.29 0.2%
CM-888-A(207)A 1-1 H789501C Ph Working Days: 278 = 160 Days Used: 277	I-10. I-17, VARIOUS LOCATIONS Phoenix District 160 + 112 + 6					
Page 225 of 266		1,509,885.00	C S CONSTRUCTION, INC.	Low Bid = (\$197, \$1,312,642.00	(\$197,243.00) or 13.06% under State Estimate \$1,393,341.96	\$80,699.96 6.1 %

Arizona Department of Transportation Field Reports Section Completed Contracts Fiscal Year 2013 May, 2013

	Final Cost
	Bid Amount
	Contractor
	State Estimate
Location	District
	Project Number

Project Number	Location District	State Estimate	Contractor	Bid Amount	Final Cost	Monetary Percent	ent
SR H749001C Ph Working Days: 338 = 240 Days Used: 333	SR202/SR101 TI TO GILBERT ROAD Phoenix District 240 + 98						
	ed e deservi	2,022,594.70	C S CONSTRUCTION, INC.	Low Bid = \$144,19 \$2,166,751.05	\$144,156.35 or 7.13% over State Estimate \$2,263,531.42	\$96,780.37 4.5 %	%
070-A-(205)A U; HX23101C Ss Working Days: 155 = 135 Days Used: 153	US 70 AT REAY LANE INTERSECTIO Safford District 135 + 20						
		234,246.50	C S CONSTRUCTION, INC.	Low Bid = (\$251.9) \$233,994.60	(\$251.90) or 0.11% under State Estimate \$251,581.31	\$17,586.71 7.5 %	%
087-D-(201)A H786101C Working Days: 90 Days Used: 59	NAVAJO NATION BOUNDARY - DRAW Holbrook District						
		1,244,990.00	SUNLAND, INC. ASPHALT & SEAL COATING	Low Bid = \$157,71 \$1,402,691.15	\$157,701.15 or 12.67% over State Estimate \$1,466,122.02	\$63,430.87 4.5 %	%
017-A-(225)T H799101C Working Days: 120 = 75 Days Used: 91	AGUA FRIA RIVER BRIDGES NB, SB Prescott District 75 + 45						
Page 22		325,001.00	ROCKY CONSTRUCTION, INC.	Low Bid = (\$55,78 \$269,219.57	(\$55,781.43) or 17.16% under State Estimate \$271,293.37	\$2,073.80 0.8 %	%
26 o							

Arizona Department of Transportation Field Reports Section Completed Contracts Fiscal Year 2013

May, 2013

Project Number	Location District	State Estimate	Contractor	Bid Amount	Final Cost	Monetary	Percent
A89-B-(208)A H755401C Working Days: 130 Days Used: 128	SR 894, SEDONA SHADOWS INTERSE Flagstaff District						
in a committee (Arthur execution)	THE PROPERTY OF THE PROPERTY O	432,787.02	COMBS CONSTRUCTION COMPANY, INC.	Low Bid = (\$8,85 \$423,927.54	(\$8,859.48) or 2.05% under State Estimate \$416,569.66	(\$7,357.88)	-1.7 %
SLW-0-(200)A SS67301C Working Days: 180 Days Used: 176	SCOTT RANCH ROAD Globe District						
We will provide the contract of the contract o		1,414,620.00	SHOW LOW CONSTRUCTION, INC.	Low Bid = (\$80,0 \$1,334,607.25	(\$80,012.75) or 5.66% under State Estimate \$1,358,703.69	\$24,096.44	1.8 %
US H798801C Working Days: 160 = 100 Days Used: 144	US 160, 5 MILES WEST OF TUBA C Flagstaff District 100 + 60						
		948,083.00	FANN CONTRACTING, INC	Low Bid = \$41,1 \$989,271.00	\$41,188.00 or 4.34% over State Estimate \$1,143,537.93	\$154,266.93	15.6 %
087-D-(202)A H831701C Working Days: 35 Days Used: 26	SR 87; MP 368.0 TO MP 385.0 Holbrook District						
Page 227 of 2		1,215,404.95	FANN CONTRACTING, INC	Low Bid = \$41,9.	\$41,981.95 or 3.45% over State Estimate \$1,448,116.28	\$190,729.38	15.2 %
:66							

Arizona Department of Transportation Field Reports Section Completed Contracts Fiscal Year 2013

Monetary Percent		\$53,168.71 2.2%		\$15,431.80 2.0%		(\$6,009.66) -6.0 %		(\$17,317.66) -0.7 %
Final Cost	\$174,264.54 or 7.88% over State Estimate	\$2,439,898.25		(\$113,783.70) or 12.71% under State Estimate \$796,997.10		(\$21,133.42) or 17.36% under State Estimate \$94,607.12		(\$2,330.95) or 0.09% under State Estimate \$2,477,451.39
Bid Amount	Low Bid =	\$2,386,729.54		Low Bid = \$781,565.30		Low Bid = \$100,616.78		Low Bid = \$2,494,769.05
Contractor	FANN CONTRACTING, INC			INTERNATIONAL SURFACING SYSTEMS		ITS ENGINEERS AND CONSTRUCTORS OF UTAH INC.		INTERMOUNTAIN WEST CIVIL CONSTRUCTORS, INC.
State Estimate		2,212,465.00		895,349.00		121,750.20		2,497,100.00
Location District	@ BILL WILLIAMS RIVER NWR RD Yuma District = 180 + 14 + 6 + 8 + 21	BRADY WASH -	CACTUS FOREST RD · Tucson District		VARIOUS LOCATIONS Phoenix District		SR 87, JCT 202L-GILBERT RD Phoenix District + 43	
Project Number	NH-095-C(209)A @ H779401C Yu Working Days: 229 = 180 Days Used: 228	STP-079-A(207)T	H841501C Working Days: 55 Days Used: 48		GDY-0-(204)T SS94901C Working Days: 90	Days Used: 69	087-B-(216)A H811101C Working Days: 98 = 55 Days Used: 98	Page 22 8 of

Arizona Department of Transportation Field Reports Section Completed Contracts Fiscal Year 2013 May, 2013

Percent			3.6 %			-1.1%
Monetary			\$98,900.45 3.6%			(\$3,135.44) -1.1 %
Final Cost		Low Bid = \$41,737.05 or 1.56% over State Estimate	\$2,823,953.51			\$9,703.40 or 3.57% over State Estimate \$278,575.56
Bid Amount		Low Bid = {	\$2,725,053.06			Low Bid = \$
Contractor		FANN CONTRACTING, INC	ing in the property of the control o			EAST VALLEY GOLF, LTD. DBA REVEGETATION SERVICES
State Estimate			2,683,316.01			272,007.60
Location District	SUNFLOWER (MP 218.1) TO MP 224 Phoenix District 60 + 3			RIO RICO TI TO CHAVES SIDING R Tucson District		THE STATE AND ADDRESS OF THE STATE ADDRESS OF THE STATE AND ADDRESS OF THE STATE ADDRESS OF THE STATE AND ADDRESS OF THE ADDRESS OF THE STATE AND ADDRESS OF THE STATE AND
Project Number	087-B-(213)A H827201C Working Days: 63 = 60 Days Used: 63			ARRA-019A(202)A H780502C	Working Days: 100 Days Used: 80	

Completed Contracts (FiscalYear 2013)

May, 2013

Final Cost	\$32,274,358.30	Monetary	\$1,349,021.65
Bid Amount	\$30,925,336.65		
State Estimate	\$32,707,044.33	Monetary	(\$1.781.707.68)
No. of Contracts	18		

Totals # of Projects: 18

Accumulation to Date (FiscalYear 2013 ONLY)

É	Percent	6.7%			ı
;	Monetary	\$66,402,844.93			Hickes.
į	Final Cost	\$1,051,463,436.38	theolean Dr.	Circava Dy.	Lenyne Hickon, Manager Field Reports Unit, X7301
	Bid Amount	\$985,060,591.45			
Accumulative	State Estimate	\$1,080,978,350.46	. G	riepateu by.	Yvonne Navarro Field Reports Unit, X6849
	No. of Contracts	232			

				"	FINAL CO	AL COST VS BID ADJUSTED	3	STED				
				j 		FISCAL YEAR 2013	6					
			LESS	ESS ADJUST	'MENTS	FOR		t —				
TINOPA	CUMULATIVE	Č	REVISIONS/	INCEN	INCENTIVE/	ADD'L WORK PD	밍	CUMULATIVE C	ZUML	CUMULATIVE BID	ADJUSTED FINAL COST	ADICIM
	I IIIAL COSI	5	s						CI .	I NOOM		2000
Jul-12 \$	103,778,480	S	855,636	↔	626,837	\$ 799,032	क	2,281,505	↔	98,969,982	\$ 101,496,975	2.6%
L			362,066	εs	1,390,532	\$ 68,603	↔			319,554,388	\$ 325,711,856	1.9%
Sep-12 \$	3 438,094,660	မာ	1,955,749	₩	1,275,467	\$ 357,109	↔	7,691,031	· •>	421,109,535	\$ 430,403,629	2.2%
	:	-	324,731	↔	430,922	٠	᠕	8,446,684		458,388,454	\$ 472,321,859	3.0%
Nov-12			127,557	မာ	81,217	\$ 30,451	₩	8,685,909		481,774,904	\$ 496,632,995	3.1%
Dec-12 \$	1	မှာ	1,478,878	↔	89,754	\$ 307,213	↔		υ	584,137,224	\$ 605,111,172	3.6%
Jan-13	1	1	1,028,546	↔	609,528	\$ 254,806	↔	12,454,634		639,560,438	\$ 662,252,123	3.5%
	:		3,012,703	υ	605,808	·	ᡐ		&>	782,633,999	\$ 815,900,782	4.3%
Mar-13 \$	847,309,118	υ	133,620	s	609'86	\$ 47,933	↔	16,348,307	\$	796,482,333	\$ 830,960,812	4.3%
Apr-13 \$	1,022,658,936	↔	3,298,366	↔	2,643,019	\$ 2,336	↔	22,292,028		957,322,422	\$ 1,000,366,908	4.5%
May-13 \$	\$ 1,051,463,436	↔	399,465	ઝ	940,655	\$ 117,789	↔	23,749,937	↔	985,060,591	\$1,027,713,500	4.3%
Jun-13												
					The second secon							
		69	12,977,317	s	8,787,348	\$ 1,985,272	49	23,749,937				
							ļ					
									ì			
		!										
G:\F_rpts\Board	soard Report FY	13										
				:								
e-mail to Jर	e-mail to Jason Hafner								ļ			

Construction Contracts: (Action As Noted)

Interstate Federal-Aid ("A" "B" "T" "D") projects do not need FHWA concurrence, but must comply with DBE regulations; other projects are subject to FHWA and/or local government concurrence and compliance with DBE regulations.

*ITEM 9a: BIDS OPENED: May 3, 2013 Page 249

HIGHWAY: CITY OF AVONDALE

SECTION: 3RD Avenue, Rancho Santa Fe Boulevard

COUNTY: Maricopa

ROUTE NO.: N/A

PROJECT: SRS-999-A(229)T 0000 MA AVN PSRTS01C

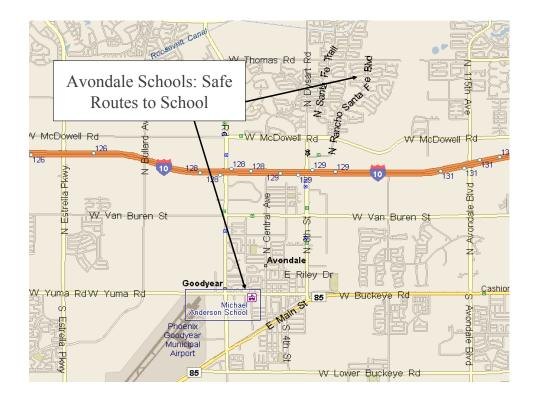
FUNDING: 100% Federal

LOW BIDDER: Standard Construction Company, Inc.

LOW BID AMOUNT: \$ 79,122.40 STATE ESTIMATE: \$ 112,521.00 \$ UNDER ESTIMATE: \$ 33,398.60

% UNDER ESTMATE: 29.7% PROJECT DBE GOAL: 6.51% BIDDER COMMITMENT: 6.91%

NO. BIDDERS: 2



*ITEM 9b: BIDS OPENED: May 17, 2013 Page 252

HIGHWAY: GILA COUNTY
SECTION: Various Rural Roads

SECTION: Various Rural and Urban Roads

COUNTY: Gila ROUTE NO.: N/A

PROJECT: HRRRP-GGI-0(209)T 0000 GI GGI SH48601C

FUNDING: 100% Federal

PROJECT: STP-GGI-0(210)T 0000 GI GGI SS98101C

FUNDING: 94% Federal 6% State

LOW BIDDER: Pavement Marking, Inc.

LOW BID AMOUNT: \$ 558,603.10 STATE ESTIMATE: \$ 313,875.00 \$ OVER ESTIMATE: \$ 244,728.10

% OVER ESTMATE: 78.0%
PROJECT DBE GOAL: NA
BIDDER COMMITMENT: NA
NO. BIDDERS: 1

RECOMMENDATION: REJECT BID

COMMENTS:

Pavement Marking, Inc. submitted the only bid. The bid is 78% higher than the Department estimate and approximately \$250,000 more than the amount of federal funds and Gila County funds allocated and available for this project. The project cannot proceed because there are insufficient funds to complete the work. Further, a bid opening with only one bidder raises concerns as to whether it represents the best interests of the public or whether a lower price might result from a more competitive bidding environment.

Arizona Statutes give the Board discretion concerning award of a project. ARS §28-6932(I) states in part "If a bid that is satisfactory to the board is received, it shall let a contract to the lowest responsible bidder..." The Department recommends that the Board find the bid from Pavement Marking, Inc. not satisfactory because it exceeds the amount of funds available for the project. Further, subsection 103.01 of the Standard Specifications states in part "The right is reserved to reject any or all proposals, to waive technicalities or to advertise for new proposals if, in the judgment of the Department, the best interests of the Department will be promoted thereby."

For the reasons noted above, it does not serve the best interests of the Department, Gila County, or the public to proceed with award of this contract, and the Department recommends that the Board reject the bid of Pavement Marking, Inc.

GILA COUNTY - VARIOUS LOCAL ROADS Houston Mess Rd Forest Service Road 512 (Young Road) Gisela Road Main Street Russell Road Ragus Road Ragus Road Ragus Road Rallroad Ave SH48601C SS98101C

*ITEM 9c: BIDS OPENED: May 17, 2013 Page 255

HIGHWAY: DEWEY-COPPER CANYON HIGHWAY (SR 169)

SECTION: East Old Cherry Road–West Cherry Creek Road

COUNTY: Yavapai ROUTE NO.: SR 169

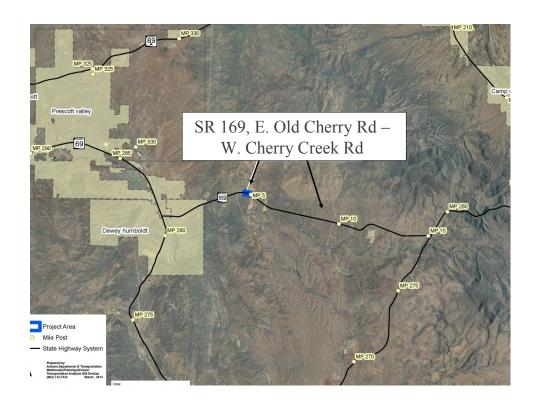
PROJECT: STP-169-A(204)T 169 YV 005 H853601C

FUNDING: 94% Federal 6% State LOW BIDDER: Southwest Slurry Seal, Inc.

LOW BID AMOUNT: \$ 260,611.80 STATE ESTIMATE: \$ 328,430.80 \$ UNDER ESTIMATE: \$ 67,819.00

% UNDER ESTMATE: 20.6% PROJECT DBE GOAL: 2.07% BIDDER COMMITMENT: 3.66%

NO. BIDDERS: 3



*ITEM 9d: BIDS OPENED: May 17, 2013 Page 258

HIGHWAY: CHAMBERS-MEXCAN WATER HIGHWAY (US 191) SECTION: Milepost 446.36 to Milepost 447.49, In Chinle

COUNTY: Apache ROUTE NO.: US 191

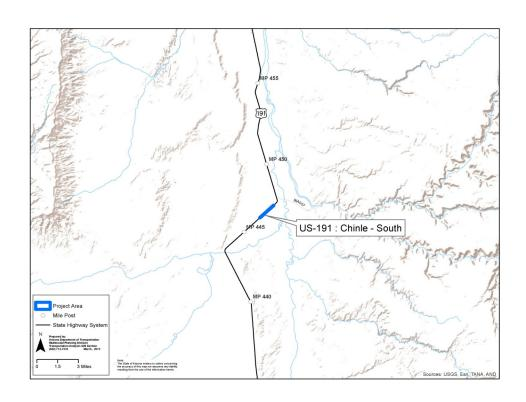
PROJECT: STP-191-E(205)T 191 AP 446 H543801C

FUNDING: 94% Federal 6% State

LOW BIDDER: Meadow Valley Contractors, Inc.

LOW BID AMOUNT: \$ 3,620,176.00 STATE ESTIMATE: \$ 2,684,369.55 \$ OVER ESTIMATE: \$ 935,806.45

% OVER ESTMATE: 34.9%
PROJECT DBE GOAL: 4.82%
BIDDER COMMITMENT: 13.02%
NO. BIDDERS: 4



*ITEM 9e: BIDS OPENED: May 3, 2013 Page 262

HIGHWAY: JUNCTION I-10 - MESA HIGHWAY (SR 587)

SECTION: SR 87 to I-10

COUNTY: Pinal ROUTE NO.: SR 587

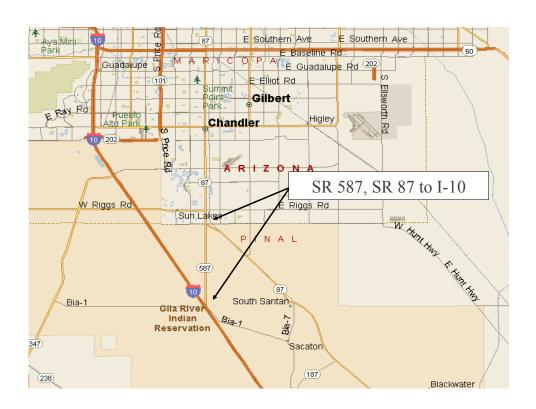
PROJECT: STP-587-A(200)T 587 PN 218 H811301C

FUNDING: 94% Federal 6% State LOW BIDDER: Nesbitt Contracting Co., Inc.

LOW BID AMOUNT: \$ 2,596,957.85 STATE ESTIMATE: \$ 3,680,839.00 \$ UNDER ESTIMATE: \$ 1,083,881.15

% UNDER ESTMATE: 29.4% PROJECT DBE GOAL: 0.89% BIDDER COMMITMENT: 2.92%

NO. BIDDERS: 6



ARIZONA DEPARTMENT OF TRANSPORTATION INTERMODAL TRANSPORTATION DIVISION CONTRACTS AND SPECIFICATIONS SECTION

BID RESULTS

Completion Date:

95 Working Days

The proposed project is located between east Ash fork TI and west Williams TI on I-40 starting at MP 146.24 and ending at MP 162.35, in Mohave and Coconino Counties. The work includes milling bituminous pavement and overlaying with AC-ACFC, guardrail, bridge deck repair, pavement markings, and other related items.

Bid Opening Date: 05/17/2013, Prequalification Required, Engineer Specialist: Pirooz Brian

	Project No.	Highway Termini	Location
040 CN 1	040 CN 146 H840201C 040-C-(210)T	FLAGGSTAFF - ASH FORK HIGHWAY	EAST ASH FORK TI - WEST WILLIA Flagstaff District 12613
Rank	Bid Amount	Contractor Name	Address of Contractor
	\$9,686,739.30	DEPARTMENT	
~	\$10,486,584.90	FNF CONSTRUCTION, INC.	115 S. 48TH ST TEMPE, AZ 85281
7	\$10,813,000.00	FISHER SAND & GRAVEL CO. DBA SOUTHWEST ASPHALT PAVING	1302 W. DRIVERS WAY TEMPE, AZ 85284
ო	\$11,129,355.43	FANN CONTRACTING, INC	1403 INDUSTRIAL WAY PRESCOTT, AZ 86301

Apparent Low Bidder is 8.3% Over Department Estimate (Difference = \$799,845.60)

2425 NORTH GLASSFORD HILL RD PRESCOTT VALLEY, AZ 86314

4602 E. THOMAS RD. PHOENIX, AZ 85018

MEADOW VALLEY CONTRACTORS, INC.

\$11,919,861.71

4

ASPHALT PAVING & SUPPLY, INC.

\$13,499,027.08

2

ARIZONA DEPARTMENT OF TRANSPORTATION

ADVERTISEMENT FOR BIDS

BID OPENING: FRIDAY MAY 17, 2013, AT 11:00 A.M. (M.S.T.)

TRACS NO 040 CN 146 H8402 01C

PROJ NO IM 040 C(210)T

TERMINI FLAGSTAFF-ASH FORK HIGHWAY (I-40) LOCATION EAST ASH FORK TI-WEST WILLIAMS TI

ROUTE NO. MILEPOST DISTRICT ITEM NO. 1-40 146.24 TO 162.35 FLAGSTAFF 12613

The amount programmed for this contract is \$16,000,000.00. The location and description of the proposed work and the representative items and approximate quantities are as follows:

The proposed project is located between east Ash fork TI and west Williams TI on I-40 starting at MP 146.24 and ending at MP 162.35, in Mohave and Coconino Counties. The work includes milling bituminous pavement and overlaying with AC-ACFC, guardrail, bridge deck repair, pavement markings, and other related items.

REPRESENTATIVE ITEMS	UNIT	QUANTITY
Remove Bituminous Pavement by Milling	Sq.Yd.	600,000
Asphalt Binder (PG 70-22 TR+)	Ton	2,400
Asphalt Binder (PG 70-22)	Ton	3,000
ACFC Special with PG 76-22 TR+	Ton	37,000
AC ¾" Mix EP Special Mix	Ton	61,000
Bridge Deck Seal	Sq.Yd.	2,000
Bridge Concrete Barrier	L.Ft.	590
Deck Joint Assembly	L.Ft.	88
Pavement Marking	L.Ft.	130,000
Loop Detectors	Each	5
Reconstruct Guard Rail	L.Ft.	25,000
Embankment Curb	L.Ft.	4,500
Provide on the Job Training	Hour	1,500
Contractor Quality Control	L.Sum.	1
Construction Survey and Layout	L.Sum.	1
Ground – in Rumble Strip	L.Ft.	300,000

The time allowed for the completion of the work included in this project will be 95 working days.

The Arizona Department of Transportation hereby notifies all bidders that pursuant to this advertisement for bids, Disadvantaged Business Enterprises will be afforded full opportunity to submit bids in response to this solicitation and will not be discriminated against on the grounds of race, color, sex, or national origin in consideration for an award.

The minimum contract-specified goal for participation by Disadvantaged Business Enterprises in the work, as a percentage of the total amount bid, shall be **1.78%**.

Project plans, special provisions, and proposal pamphlets may be purchased from Contracts and Specifications Section, 1651 W. Jackson, Room 121F, Phoenix, AZ 85007-3217, (602) 712-7221. Plans and bidding documents should be available for sale to bidders within one week following the advertisement for bids. The cost is **\$57**, payable at time of order by cash, check or money order. Please indicate whether a bid proposal package or a subcontractor/supplier set is

desired. An additional fee of \$5 will be charged for each set of Special Provisions requested which is not accompanied by the purchase of a related set of project plans. Checks should be made payable to the Arizona Department of Transportation. No refund will be made for plans and specifications returned. We cannot guarantee mail delivery.

No contracting firm will be issued a proposal pamphlet until it has become prequalified. The Application for Contractor Prequalification shall be filed at least 15 calendar days prior to the bid opening date. The Application may be obtained from Contracts and Specifications Section.

No award will be made to any contractor who is not a duly licensed contractor in accordance with Arizona Revised Statutes 32-1101 through 32-1170.03.

All labor employed on this project shall be paid in accordance with the minimum wage rates shown in the General Wage Decision. These rates have been determined in accordance with the requirements of the law and issued by the Secretary of Labor for this project. The wage scale is on file in Contracts and Specifications Section and copies may be obtained at all reasonable times.

A proposal guaranty in the form of either a certified or a cashier's check made payable to the State Treasurer of Arizona for not less than ten percent of the amount of the bid or in the form of a surety (bid) bond for ten percent of the amount of the bid shall accompany the proposal.

Surety (bid) bonds will be accepted only on the form provided by the Department and only from corporate sureties authorized to do business in Arizona.

Proposal pamphlets shall be submitted only in the envelope provided by the Department to:

Arizona Department of Transportation Intermodal Transportation Division Contracts and Specifications Section 1651 West Jackson Street, Room 121F Phoenix, Arizona 85007-3217

Sealed bids will be received until the hour indicated and then publicly opened and read. No bids will be received after the time specified.

Engineering Specialist: Brian Pirooz (602) 712 8269 Construction Supervisor: David Sikes (928)266 2688 Cell

> STEVE HULL, Engineer-Manager Contracts & Specifications Section

040 CN 146 H8402 01C IM 040 C(210)T Advertise: April 17, 2013 BP

ARIZONA DEPARTMENT OF TRANSPORTATION INTERMODAL TRANSPORTATION DIVISION CONTRACTS AND SPECIFICATIONS SECTION

BID RESULTS

Completion Date:

175 Working Days

The proposed work for project 089 YV 332 H791901C is located in Yavapai County, on State Route 89, between milepost 332.79 and milepost 333.35, approximately 5 miles north of the Town of Chino Valley at Del Rio Ranch bridge. The proposed work consists of removing existing six-span reinforced concrete continuous slab bridge and replacing with six-span cast-in-place closed-frame bridge. Additional work includes approach slab, pavement markings, and other miscellaneous work.

The proposed work for project 089 YV 335 H797601C is located in Yavapai County, on SR 89, between milepost 335.89 and milepost 336.19, approximately 8 miles north of the Town of Chino Valley at Big Chino Wash bridge. The proposed work includes widening the existing bridge and replacing the existing bridge deck. Additional work includes approach slab, pavement markings, and other miscellaneous work.

Engineer Specialist: Patwary Mohammed Prequalification Required, Bid Opening Date: 05/17/2013,

	Project No.	Highway Termini	Location
VY 680	089 YV 335 H797601C 089-B-(204)T	PRESCOTT-ASH FORK HWY (SR 89)	BIG CHINO WASH BRIDGE #979 Prescott District 18313
VY 680	089 YV 333 H791901C 089-B-(208)T	PRESCOTT - ASHFORK HWY (SR 89)	DEL RIO RANCH BRIDGE #20046 Prescott District 18713
Rank	Bid Amount	Contractor Name	Address of Contractor
~	\$4,075,301.79	LAWRENCE CONSTRUCTION COMPANY DBA LCCO CONSTRUCTION CORP.	1301 WEST WATKINS STREET PHOENIX, AZ 85007-4312
7	\$4,079,747.30	VASTCO, INC.	425 INDUSTRIAL DRIVE CHINO VALLEY, AZ 86323
က	\$4,129,217.69	AMES CONSTRUCTION, INC.	8333 E. HARTFORD DRIVE SCOTTSDALE, AZ 85255
4	\$4,154,112.87	SKANSKA USA CIVIL WEST ROCKY MOUNTAIN DISTRICT INC.	14050 N. 83RD AVENUE SUITE #280 PEORIA, AZ 85381
2	\$4,431,999.00	C S CONSTRUCTION, INC.	22023 N 20TH AVE SUITE A PHOENIX, AZ 85027

Page 2 of 2

Printed: 05/31/2013

Address of Contractor	4602 E. THOMAS RD. PHOENIX, AZ 85018	1403 INDUSTRIAL WAY PRESCOTT, AZ 86301		115 S. 48TH ST TEMPE, AZ 85281	
Contractor Name	MEADOW VALLEY CONTRACTORS, INC.	FANN CONTRACTING, INC	DEPARTMENT	FNF CONSTRUCTION, INC.	
Bid Amount	\$4,451,241.16	\$4,523,297.76	\$4,554,501.31	\$4,634,071.18	
Rank	9	7		œ	,

Apparent Low Bidder is 10.5% Under Department Estimate (Difference = (\$479,199.52))

ARIZONA DEPARTMENT OF TRANSPORTATION

ADVERTISEMENT FOR BIDS

BID OPENING: FRIDAY, MAY 17, 2013, AT 11:00 A.M. (M.S.T.)

TRACS NO 089 YV 332 H791901C PROJ NO BR-STP-089-B(208)T

TERMINI PRESCOTT-ASH FORK HWY (SR-89)
LOCATION DEL RIO RANCH BRIDGE # 20046

TRACS NO 089 YV 335 H797601C PROJ NO BR-STP-089-B(204)T

TERMINI PRESCOTT-ASH FORK HWY (SR-89)
LOCATION BIG CHINO WASH BRIDGE # 979

ROUTE NO.	MILEPOST	DISTRICT	ITEM NO.
SR 89	332.79 to 333.35	PRESCOTT	18713
SR 89	335.89 to 336.19	PRESCOTT	18313

The amount programmed for this contract is \$5,900,000. The location and description of the proposed work and the representative items and approximate quantities are as follows:

The proposed work for project 089 YV 332 H791901C is located in Yavapai County, on State Route 89, between milepost 332.79 and milepost 333.35, approximately 5 miles north of the Town of Chino Valley at Del Rio Ranch bridge. The proposed work consists of removing existing six-span reinforced concrete continuous slab bridge and replacing with six-span cast-in-place closed-frame bridge. Additional work includes approach slab, pavement markings, and other miscellaneous work.

The proposed work for project 089 YV 335 H797601C is located in Yavapai County, on SR 89, between milepost 335.89 and milepost 336.19, approximately 8 miles north of the Town of Chino Valley at Big Chino Wash bridge. The proposed work includes widening the existing bridge and replacing the existing bridge deck. Additional work includes approach slab, pavement markings, and other miscellaneous work.

REPRESENTATIVE ITEMS	UNIT	QUANTITY
Remove Bituminous Pavement (Milling) (Various Depths)	Sq. Yd.	4,000
Roadway Excavation	Cu. Yd.	8,800
Drainage Excavation	Cu. Yd.	2,800
Aggregate Base, Class 2	Cu. Yd.	2,700
Asphaltic Concrete (Misc. Structural)	Ton	3,900
Structural Concrete (Class S)	Cu. Yd.	2,050
F-Shape Bridge Concrete Barrier And Transition (34")	L. Ft.	1,140
Deck Joint Assembly (4x4 Compression Seal)	L. Ft.	130
Approach Slab	Sq. Ft.	5,340
Structural Steel	Lb.	127,900
Reinforcing Steel	Lb.	407,100
Drilled Shaft (various Sizes)	L. Ft.	370
Pavement Marking (Paint)	L. Ft.	61,000
Pavement Marking (Epoxy)	L. Ft.	14,000
Seeding (Class II)	Acre	11
Contractor Quality Control	L. Sum	1
Construction Surveying and Layout	L. Sum	1
Ground-In Rumble Strip (8 Inch)	L. Ft.	3,870

The time allowed for the completion of the work included in this project will be 175 working days.

The Arizona Department of Transportation hereby notifies all bidders that pursuant to this advertisement for bids, Disadvantaged Business Enterprises will be afforded full opportunity to submit bids in response to this solicitation and will not be discriminated against on the grounds of race, color, sex, or national origin in consideration for an award.

The minimum contract-specified goal for participation by Disadvantaged Business Enterprises in the work, as a percentage of the total amount bid, shall be 6.87.

Project plans, special provisions, and proposal pamphlets may be purchased from Contracts and Specifications Section, 1651 W. Jackson, Room 121F, Phoenix, AZ 85007-3217, (602) 712-7221. Plans and bidding documents should be available for sale to bidders within one week following the advertisement for bids. The cost is \$92.00, payable at time of order by cash, check or money order. Please indicate whether a bid proposal package or a subcontractor/supplier set is desired. An additional fee of \$5.00 will be charged for each set of Special Provisions requested which is not accompanied by the purchase of a related set of project plans. Checks should be made payable to the Arizona Department of Transportation. No refund will be made for plans and specifications returned. We cannot guarantee mail delivery.

This project is eligible for electronic bidding.

Cross sections and/or earthwork quantity sheets, if available, may be ordered from the Control Desk of Roadway Design Section at (602) 712-8667. Orders must be placed at least five days prior to bid opening to insure availability. Documents may be picked up and paid for at Contracts & Specifications Section.

No contracting firm will be issued a proposal pamphlet until it has become prequalified. The Application for Contractor Prequalification shall be filed at least 15 calendar days prior to the bid opening date. The Application may be obtained from Contracts and Specifications Section.

No award will be made to any contractor who is not a duly licensed contractor in accordance with Arizona Revised Statutes 32-1101 through 32-1170.03.

All labor employed on this project shall be paid in accordance with the minimum wage rates shown in the General Wage Decision. These rates have been determined in accordance with the requirements of the law and issued by the Secretary of Labor for this project. The wage scale is on file in Contracts and Specifications Section and copies may be obtained at all reasonable times.

A proposal guaranty in the form of either a certified or a cashier's check made payable to the State Treasurer of Arizona for not less than ten percent of the amount of the bid or in the form of a surety (bid) bond for ten percent of the amount of the bid shall accompany the proposal.

Surety (bid) bonds will be accepted only on the form provided by the Department and only from corporate sureties authorized to do business in Arizona.

Proposal pamphlets shall be submitted only in the envelope provided by the Department to:

Arizona Department of Transportation Intermodal Transportation Division Contracts and Specifications Section 1651 West Jackson Street, Room 121F Phoenix, Arizona 85007-3217

Sealed bids will be received until the hour indicated and then publicly opened and read. No bids will be received after the time specified.

Engineering Specialist: Mohammed Patwary (602) 712-8187 Construction Supervisor: Andrew Roth (928) 759-2426

> STEVE HULL, Engineer-Manager Contracts & Specifications Section

ARIZONA DEPARTMENT OF TRANSPORTATION INTERMODAL TRANSPORTATION DIVISION CONTRACTS AND SPECIFICATIONS SECTION

BID RESULTS

Completion Date:

50 Working Days

The proposed work is located in Greenlee County on US 191, approximately 15 miles north of Morenci. The project begins at milepost 184.50 and ends at milepost 198.00. The work consists of applying a full width double application seal coat (chip seal and fog coat) and replacing pavement markings.

Engineer Specialist: Shah Manish Prequalification Required, Bid Opening Date: 05/17/2013,

191 GE	Project No. 191 GE 184 H841201C 191-C-(215)T	Highway Termini SAFFORD-SPRINGERVILLE HIGHWAY (US 191)	ord District	ltem 29013
Rank	Bid Amount	Contractor Name	Address of Contractor	
_	\$779,886.90	CACTUS TRANSPORT, INC.	8211 WEST SHERMAN STREET TOLLESON, AZ 85353	

Rank	Bid Amount	Contractor Name	Address of Contractor
~	\$779,886.90	CACTUS TRANSPORT, INC.	8211 WEST SHERMAN STREET TOLLESON, AZ 85353
7	\$799,997.00	SUNLAND, INC. ASPHALT & SEAL COATING	775 W. ELWOOD STREET PHOENIX, AZ 85041
ო	\$866,780.50	SOUTHERN ARIZONA PAVING & CONSTRUCTION, 4102 E ILLINOIS ST TUCSON, AZ 85714 CO.	4102 E ILLINOIS ST TUCSON, AZ 85714

Apparent Low Bidder is 12.5% Under Department Estimate (Difference = (\$111,228.60))

DEPARTMENT

\$891,115.50

ARIZONA DEPARTMENT OF TRANSPORTATION

ADVERTISEMENT FOR BIDS

BID OPENING: FRIDAY, MAY 17, 2013, AT 11:00 A.M. (M.S.T.)

TRACS NO 191 GE 184 H841201C

PROJ NO STP 191-C(215)T

TERMINI SAFFORD-SPRINGERVILLE HIGHWAY (US 191)

LOCATION GREY PEAK TO JUAN MILLER ROAD

ROUTE NO. MILEPOST DISTRICT ITEM NO. US 191 184.50 to 198.00 SAFFORD 29013

The amount programmed for this contract is \$1,500,000. The location and description of the proposed work and the representative items and approximate quantities are as follows:

The proposed work is located in Greenlee County on US 191, approximately 15 miles north of Morenci. The project begins at milepost 184.50 and ends at milepost 198.00. The work consists of applying a full width double application seal coat (chip seal and fog coat) and replacing pavement markings.

REPRESENTATIVE ITEMS	UNIT	QUANTITY
Cover Material	Cu.Yd.	2,300
Emulsified Asphalt (CRS-2P)	Ton	400
Emulsified Asphalt (For Fog Coat) (SS-1)	Ton	120
Permanent Pavement Marking (Painted)	L.Ft.	262,000
Dual Component Pavement Marking (Epoxy)	L.Ft.	393,000
Construction Surveying And Layout	L.Sum	1

The time allowed for the completion of the work included in this project will be 50 working days.

The Arizona Department of Transportation hereby notifies all bidders that pursuant to this advertisement for bids, Disadvantaged Business Enterprises will be afforded full opportunity to submit bids in response to this solicitation and will not be discriminated against on the grounds of race, color, sex, or national origin in consideration for an award.

The minimum contract-specified goal for participation by Disadvantaged Business Enterprises in the work, as a percentage of the total amount bid, shall be 2.55%.

Project plans, special provisions, and proposal pamphlets may be purchased from Contracts and Specifications Section, 1651 W. Jackson, Room 121F, Phoenix, AZ 85007-3217, (602) 712-7221. Plans and bidding documents should be available for sale to bidders within one week following the advertisement for bids. The cost is \$7.00, payable at time of order by cash, check or money order. Please indicate whether a bid proposal package or a subcontractor/supplier set is desired. An additional fee of \$5.00 will be charged for each set of Special Provisions requested which is not accompanied by the purchase of a related set of project plans. Checks should be made payable to the

Arizona Department of Transportation. No refund will be made for plans and specifications returned. We cannot guarantee mail delivery.

This project is eligible for electronic bidding.

No contracting firm will be issued a proposal pamphlet until it has become prequalified. The Application for Contractor Prequalification shall be filed at least 15 calendar days prior to the bid opening date. The Application may be obtained from Contracts and Specifications Section.

No award will be made to any contractor who is not a duly licensed contractor in accordance with Arizona Revised Statutes 32-1101 through 32-1170.03.

All labor employed on this project shall be paid in accordance with the minimum wage rates shown in the General Wage Decision. These rates have been determined in accordance with the requirements of the law and issued by the Secretary of Labor for this project. The wage scale is on file in Contracts and Specifications Section and copies may be obtained at all reasonable times.

A proposal guaranty in the form of either a certified or a cashier's check made payable to the State Treasurer of Arizona for not less than ten percent of the amount of the bid or in the form of a surety (bid) bond for ten percent of the amount of the bid shall accompany the proposal.

Surety (bid) bonds will be accepted only on the form provided by the Department and only from corporate sureties authorized to do business in Arizona.

Proposal pamphlets shall be submitted only in the envelope provided by the Department to:

Arizona Department of Transportation Intermodal Transportation Division Contracts and Specifications Section 1651 West Jackson Street, Room 121F Phoenix, Arizona 85007-3217

Sealed bids will be received until the hour indicated and then publicly opened and read. No bids will be received after the time specified.

C&S Technical Leader Manish Shah (602) 712-7216 Construction Supervisor: Brian Jevas (928) 432-4936

> STEVE HULL, Engineer-Manager Contracts & Specifications Section

Project Advertised on April 22, 2013

Printed: 05/31/2013

ARIZONA DEPARTMENT OF TRANSPORTATION INTERMODAL TRANSPORTATION DIVISION CONTRACTS AND SPECIFICATIONS SECTION

BID RESULTS

Fixed Completion Date:

08/02/2013

The proposed work is located in Maricopa County in the City of Avondale on 3rd Avenue and on Rancho Santa Fe Boulevard. The work consists of installation of a speed table and associated ramps and roadway milling for a new pedestrian crossing at Michael Anderson Elementary School (on 3rd Avenue), and the removal of pavement and installation of a raised median island and ramps for a new crossing at Rancho Santa Fe Elementary School (on Rancho Santa Fe Boulevard). Signing and pavement markings will also be updated for the school crossings.

Bid Opening Date: 05/03/2013, Prequalification Required, Engineer Specialist: Rice Donna

	Project No.	Highway Termini	Location Item	Item
MA PSRTS	MA PSRTS01C 999-A-(229)T	CITY OF AVONDALE	3RD AVE, RANCHO SANTA FE BLVD Phoenix District LOCAL	LOCAL FA
Rank	Bid Amount	Contractor Name	Address of Contractor	
~	\$79,122.40	STANDARD CONSTRUCTION COMPANY, INC.	810 E WESTERN AVE AVONDALE, AZ 85323	

P.O. BOX 10789 GLENDALE, AZ 85318

COMBS CONSTRUCTION COMPANY, INC.

\$93,781.10

0

Г

\$112,521.00 DEPARTMENT

Apparent Low Bidder is 29.7% Under Department Estimate (Difference = (\$33,398.60))

ARIZONA DEPARTMENT OF TRANSPORTATION

ADVERTISEMENT FOR BIDS

BID OPENING: FRIDAY, MAY 3, 2013, AT 11:00 A.M. (M.S.T.)

TRACS NO 0000 MA AVN PSRTS01C

PROJ NO SRS-999-A(229)T TERMINI CITY OF AVONDALE

LOCATION 3RD AVENUE. RANCHO SANTA FE BOULEVARD

ROUTE NO. MILEPOST DISTRICT ITEM NO. N/A N/A PHOENIX FA LOCAL

The amount programmed for this contract is \$136,000. The location and description of the proposed work and the representative items and approximate quantities are as follows:

The proposed work is located in Maricopa County in the City of Avondale on 3rd Avenue and on Rancho Santa Fe Boulevard. The work consists of installation of a speed table and associated ramps and roadway milling for a new pedestrian crossing at Michael Anderson Elementary School (on 3rd Avenue), and the removal of pavement and installation of a raised median island and ramps for a new crossing at Rancho Santa Fe Elementary School (on Rancho Santa Fe Boulevard). Signing and pavement markings will also be updated for the school crossings.

REPRESENTATIVE ITEMS	UNIT	QUANTITY
REMOVE CONC SIDEWALKS, DRIVEWAY & SLABS	SQ.FT.	359
REMOVE BITUMINOUS PAVEMENT (MILLING)(1 1/2")	SQ.YD.	122
GRADING ROADWAY FOR PAVEMENT	SQ.YD.	99
AGGREGATE BASE, CLASS 2	CU.YD.	27
ASPHALTIC CONCRETE(MISC STRUCTURAL)	TON	42
SIGN POST (PERFORATED)(SINGLE)	L.FT.	110
WARNING, MARKER OR REG SIGN PANEL	SQ.FT.	72
PAVEMENT MARKING(THERMOPLASTIC)(0.090")	L.FT.	1,834
CONCRETE CURB & GUTTER, TYPE A & SINGLE	L.FT.	178
CURB (MAG DET 220)		
CONCRETE SIDEWALK	SQ. FT.	222
ASBESTOS TESTING	L.SUM	1
CONSTRUCTION SURVEY & LAYOUT	L.SUM	1

The work included in this project shall be completed by August 2, 2013.

The Arizona Department of Transportation hereby notifies all bidders that pursuant to this advertisement for bids, Disadvantaged Business Enterprises will be afforded full opportunity to submit bids in response to this solicitation and will not be discriminated against on the grounds of race, color, sex, or national origin in consideration for an award.

The minimum contract-specified goal for participation by Disadvantaged Business Enterprises in the work, as a percentage of the total amount bid, shall be 6.51.

Project plans, special provisions, and proposal pamphlets may be purchased from Contracts and Specifications Section, 1651 W. Jackson, Room 121F, Phoenix, AZ 85007-3217, (602) 712-7221. Plans and bidding documents should be available for sale to bidders within one week following the advertisement for bids. The cost is \$12.00, payable at time of order by cash, check

0000 MA AVN PSRTS01C SRS-999-A(229)T 04/03/2013 Page 1 of 2

or money order. Please indicate whether a bid proposal package or a subcontractor/supplier set is desired. An additional fee of \$5.00 will be charged for each set of Special Provisions requested which is not accompanied by the purchase of a related set of project plans. Checks should be made payable to the Arizona Department of Transportation. No refund will be made for plans and specifications returned. We cannot guarantee mail delivery.

This project is eligible for electronic bidding.

No contracting firm will be issued a proposal pamphlet until it has become prequalified. The Application for Contractor Prequalification shall be filed at least 15 calendar days prior to the bid opening date. The Application may be obtained from Contracts and Specifications Section.

No award will be made to any contractor who is not a duly licensed contractor in accordance with Arizona Revised Statutes 32-1101 through 32-1170.03.

All labor employed on this project shall be paid in accordance with the minimum wage rates shown in the General Wage Decision. These rates have been determined in accordance with the requirements of the law and issued by the Secretary of Labor for this project. The wage scale is on file in Contracts and Specifications Section and copies may be obtained at all reasonable times.

A proposal guaranty in the form of either a certified or a cashier's check made payable to the State Treasurer of Arizona for not less than ten percent of the amount of the bid or in the form of a surety (bid) bond for ten percent of the amount of the bid shall accompany the proposal.

Surety (bid) bonds will be accepted only on the form provided by the Department and only from corporate sureties authorized to do business in Arizona.

Proposal pamphlets shall be submitted only in the envelope provided by the Department to:

Arizona Department of Transportation Intermodal Transportation Division Contracts and Specifications Section 1651 West Jackson Street, Room 121F Phoenix, Arizona 85007-3217

Sealed bids will be received until the hour indicated and then publicly opened and read. No bids will be received after the time specified.

Engineering Specialist: Donna Rice (602) 712-8618 Construction Supervisor: Mike Zimnick (602) 712-8366

> STEVE HULL, Engineer-Manager Contracts & Specifications Section

ARIZONA DEPARTMENT OF TRANSPORTATION INTERMODAL TRANSPORTATION DIVISION CONTRACTS AND SPECIFICATIONS SECTION

BID RESULTS

Completion Date:

35 Working Days

The proposed pavement marking projects are located in Gila County. Project SH48601C is on the following roads: Ice House Canyon Road, Kellner Canyon Road, Six Shooter Canyon Road, Young Road (Forest Service Road 512), and Houston Mesa Road. Project SS98101C is on the following roads: Wheatfield Road, Main Street/Golden Hill Road/Rossell Road/Locomotive Drive/Railroad Avenue, San Carlos Drive, Gisela Road, Fossil Creek Road, Control Road and Colcord Road. These projects consist of pavement marking layout, installing hot applied thermoplastic centerline and edge line, installing thermoplastic legend and symbol pavement markings, installing retroreflective raised pavement markers at selected locations, and other related work.

Engineer Specialist: Howard Sara Prequalification Required, Bid Opening Date: 05/17/2013,

	Project No.	Highway Termini	Location	ltem
0000 G	0000 GI GGI SH48601C GGI-0-(209)T	GILA COUNTY	GILA COUNTY VARIOUS RUAL ROADS Globe District	LOCAL-FA
0000 G	0000 GI GGI SS98101C GGI-0-(210)T	GILA COUNTY	GILA COUNTY VARIOUS ROADS: THE Globe District	LOCAL-FA
Rank	Bid Amount	Contractor Name	Address of Contractor	
	\$313,875.00	DEPARTMENT		

Apparent Low Bidder is 78.0% Over Department Estimate (Difference = \$244,728.10)

8949 S BECK AVE TEMPE, AZ 85284

PAVEMENT MARKING, INC.

\$558,603.10

SECOND BID CALL

ADVERTISEMENT FOR BIDS

BID OPENING: Friday May 17, 2013, AT 11:00 A.M. (M.S.T.)

TRACS NO 0000 GI GGI SH486 01C

PROJ NO STP-GGI-0(209)T TERMINI Gila County

LOCATION Various Rural Roads

TRACS NO 0000 GI GGI SS981 01C

PROJ NO STP-GGI-0(210)T

TERMINI Gila County

LOCATION Various Rural and Urban Roads

ROUTE NO. MILEPOST DISTRICT ITEM NO. N/A N/A Globe Local-FA

This project is being readvertised. Firms that already purchased contract documents are instructed to destroy them as the contract documents have been revised. All bidders and subcontractors, previous or new, must pay for the revised Second Bid Call contract documents.

The amount programmed for this contract is \$350,000. The location and description of the proposed work and the representative items and approximate quantities are as follows:

The proposed pavement marking projects are located in Gila County. Project SH48601C is on the following roads: Ice House Canyon Road, Kellner Canyon Road, Six Shooter Canyon Road, Young Road (Forest Service Road 512), and Houston Mesa Road. Project SS98101C is on the following roads: Wheatfield Road, Main Street/Golden Hill Road/Russell Road, Ragus Road/Locomotive Drive/Railroad Avenue, San Carlos Drive, Gisela Road, Fossil Creek Road, Control Road and Colcord Road. These projects consist of pavement marking layout, installing hot applied thermoplastic centerline and edge line, installing thermoplastic legend and symbol pavement markings, installing retroreflective raised pavement markers at selected locations, and other related work.

REPRESENTATIVE ITEMS	UNIT	QUANTITY
Pavement Marking Extruded Thermoplastic	LF	345,000
Pavement Marking Sprayed Thermoplastic	LF	810,000

The time allowed for the completion of the work included in this project will be 35 working days.

The Arizona Department of Transportation hereby notifies all bidders that pursuant to this advertisement for bids, Disadvantaged Business Enterprises will be afforded full opportunity to submit bids in response to this solicitation and will not be discriminated against on the grounds of race, color, sex, or national origin in consideration for an award.

Project plans, special provisions, and proposal pamphlets may be purchased from Contracts and Specifications Section, 1651 W. Jackson, Room 121F, Phoenix, AZ 85007-3217, (602) 712-7221. Plans and bidding documents should be available for sale to bidders within one week following the advertisement for bids. The cost is \$33, payable at time of order by cash, check or money order. Please indicate whether a bid proposal package or a subcontractor/supplier set is desired. An additional fee of \$5 will be charged for each set of Special Provisions requested which is not accompanied by the purchase of a related set of project plans. Checks should be

made payable to the Arizona Department of Transportation. No refund will be made for plans and specifications returned. We cannot guarantee mail delivery.

This project is eligible for electronic bidding.

No contracting firm will be issued a proposal pamphlet until it has become prequalified. The Application for Contractor Prequalification shall be filed at least 15 calendar days prior to the bid opening date. The Application may be obtained from Contracts and Specifications Section.

No award will be made to any contractor who is not a duly licensed contractor in accordance with Arizona Revised Statutes 32-1101 through 32-1170.03.

All labor employed on this project shall be paid in accordance with the minimum wage rates shown in the General Wage Decision. These rates have been determined in accordance with the requirements of the law and issued by the Secretary of Labor for this project. The wage scale is on file in Contracts and Specifications Section and copies may be obtained at all reasonable times.

A proposal guaranty in the form of either a certified or a cashier's check made payable to the State Treasurer of Arizona for not less than ten percent of the amount of the bid or in the form of a surety (bid) bond for ten percent of the amount of the bid shall accompany the proposal.

Surety (bid) bonds will be accepted only on the form provided by the Department and only from corporate sureties authorized to do business in Arizona.

Proposal pamphlets shall be submitted only in the envelope provided by the Department to:

Arizona Department of Transportation Intermodal Transportation Division Contracts and Specifications Section 1651 West Jackson Street, Room 121F Phoenix, Arizona 85007-3217

Sealed bids will be received until the hour indicated and then publicly opened and read. No bids will be received after the time specified.

Engineering Specialist: Sara Howard (602) 712-6834 Construction Supervisor: Elaine Leavens (928) 532-2345

> STEVE HULL, Engineer-Manager Contracts & Specifications Section

0000 GI GGI SH486 01C & 0000 GI GGI SS981 01C 4/19/2013

Page 1 of 1

ARIZONA DEPARTMENT OF TRANSPORTATION INTERMODAL TRANSPORTATION DIVISION CONTRACTS AND SPECIFICATIONS SECTION

BID RESULTS

Completion Date:

25 Working Days

The proposed work is located in Yavapai County on SR 169, approximately 5 miles east of Dewey. The project begins at milepost 5.05 and extends easterly to milepost 9.10. The work consists of applying microsurfacing on the existing roadway surface and replacing the pavement markings.

Engineer Specialist: Shah Manish Prequalification Required, Bid Opening Date: 05/03/2013,

Apparent Low Bidder is 20.6% Under Department Estimate (Difference = (\$67,819.00))

3785 CHANNEL DR. WEST SACRAMENTO, CA 95691

INTERNATIONAL SURFACING SYSTEMS

\$337,082.00

က

ADVERTISEMENT FOR BIDS

BID OPENING: FRIDAY, MAY 03, 2013, AT 11:00 A.M. (M.S.T.)

TRACS NO 169 YV 005 H853601C

PROJ NO STP 169-A(204)T

TERMINI DEWEY – COPPER CANYON HIGHWAY (SR 169)

LOCATION E. Old Cherry Rd. – W. Cherry Creek Rd.

ROUTE NO. MILEPOST DISTRICT ITEM NO. SR 169 5.05 to 9.10 PRESCOTT 29213

The amount programmed for this contract is \$450,000. The location and description of the proposed work and the representative items and approximate quantities are as follows:

The proposed work is located in Yavapai County on SR 169, approximately 5 miles east of Dewey. The project begins at milepost 5.05 and extends easterly to milepost 9.10. The work consists of applying microsurfacing on the existing roadway surface and replacing the pavement markings.

REPRESENTATIVE ITEMS	UNIT	QUANTITY
Emulsified Asphalt (Polymer Modified) (CQS-1hp)	TON	140
Aggregate (Dry Mineral, Type III)	TON	1,100
Permanent Pavement Marking (Painted)	L.FT.	58,000
Dual Component Pavement Marking (Epoxy)	L.FT.	87,000
Construction Surveying And Layout	L.SUM	1

The time allowed for the completion of the work included in this project will be 25 working days.

The Arizona Department of Transportation hereby notifies all bidders that pursuant to this advertisement for bids, Disadvantaged Business Enterprises will be afforded full opportunity to submit bids in response to this solicitation and will not be discriminated against on the grounds of race, color, sex, or national origin in consideration for an award.

The minimum contract-specified goal for participation by Disadvantaged Business Enterprises in the work, as a percentage of the total amount bid, shall be 2.07%.

Project plans, special provisions, and proposal pamphlets may be purchased from Contracts and Specifications Section, 1651 W. Jackson, Room 121F, Phoenix, AZ 85007-3217, (602) 712-7221. Plans and bidding documents should be available for sale to bidders within one week following the advertisement for bids. The cost is \$7.00, payable at time of order by cash, check or money order. Please indicate whether a bid proposal package or a subcontractor/supplier set is desired. An additional fee of \$5.00 will be charged for each set of Special Provisions requested which is not accompanied by the purchase of a related set of project plans. Checks should be made payable to the Arizona Department of Transportation. No refund will be made for plans and specifications returned. We cannot guarantee mail delivery.

This project is eligible for electronic bidding.

No contracting firm will be issued a proposal pamphlet until it has become prequalified. The Application for Contractor Prequalification shall be filed at least 15 calendar days prior to the bid opening date. The Application may be obtained from Contracts and Specifications Section.

No award will be made to any contractor who is not a duly licensed contractor in accordance with Arizona Revised Statutes 32-1101 through 32-1170.03.

All labor employed on this project shall be paid in accordance with the minimum wage rates shown in the General Wage Decision. These rates have been determined in accordance with the requirements of the law and issued by the Secretary of Labor for this project. The wage scale is on file in Contracts and Specifications Section and copies may be obtained at all reasonable times.

A proposal guaranty in the form of either a certified or a cashier's check made payable to the State Treasurer of Arizona for not less than ten percent of the amount of the bid or in the form of a surety (bid) bond for ten percent of the amount of the bid shall accompany the proposal.

Surety (bid) bonds will be accepted only on the form provided by the Department and only from corporate sureties authorized to do business in Arizona.

Proposal pamphlets shall be submitted only in the envelope provided by the Department to:

Arizona Department of Transportation Intermodal Transportation Division Contracts and Specifications Section 1651 West Jackson Street, Room 121F Phoenix, Arizona 85007-3217

Sealed bids will be received until the hour indicated and then publicly opened and read. No bids will be received after the time specified.

C&S Technical Leader Manish Shah (602) 712-7216 Construction Supervisor: Tom Goodman (928) 468-5063

> STEVE HULL, Engineer-Manager Contracts & Specifications Section

Advertised: March 27, 2013

Printed: 05/31/2013

ARIZONA DEPARTMENT OF TRANSPORTATION INTERMODAL TRANSPORTATION DIVISION CONTRACTS AND SPECIFICATIONS SECTION

BID RESULTS

Completion Date:

145 Working Days

The proposed project is located in Apache County within the Navajo Indian Reservation, on US 191 near the town of Chinle, beginning at Milepost 447.49. The proposed work includes constructing new pavement on both sides of the roadway, milling and replacing the mainline pavement and turnouts, constructing sidewalks and curb and gutter, relocating light poles and related items.

Bid Opening Date: 05/17/2013, Prequalification Required, Engineer Specialist: Do David

Project No.		Highway Termini	Location Location Item
191 AP 446 H543801C 191-E-(205)T CHAMBI	CHAMBI	CHAMBERS-MEXICAN WATER HIGHWAY	US 191, MP 446.36 TO MP 447.49 Holbrook District 12010
Bid Amount		Contractor Name	Address of Contractor
\$2,684,369.55 DEPARTMENT	DEPARTME	LN:	
\$3,620,176.00 MEADOW VALLEY	MEADOW VA	ALLEY CONTRACTORS, INC.	4602 E. THOMAS RD. PHOENIX, AZ 85018
\$3,787,574.00 FANN CONTF	FANN CONTR	FANN CONTRACTING, INC	1403 INDUSTRIAL WAY PRESCOTT, AZ 86301
\$3,926,525.72 SHOW LOW CONST	SHOW LOW	CONSTRUCTION, INC.	1801 WEST DEUCE OF CLUBS, SUITE 300 SHOW LOW, AZ 85901
\$3,960,468.48 FNF CONSTF	FNF CONSTE	FNF CONSTRUCTION, INC.	115 S. 48TH ST TEMPE, AZ 85281

Apparent Low Bidder is 34.9% Over Department Estimate (Difference = \$935,806.45)

ADVERTISEMENT FOR BIDS

BID OPENING: FRIDAY, MAY 17, 2013, AT 11:00 A.M. (M.S.T.)

TRACS NO 191 AP 446 H543801C

PROJ NO STP-191-E(205)T

TERMINI CHAMBERS-MEXICAN WATER HIGHWAY LOCATION US 191, MP 446.36 TO 447.49, IN CHINLE

ROUTE NO. MILEPOST DISTRICT ITEM NO. US 191 446.36 to 447.49 HOLBROOK 12010

The amount programmed for this contract is \$3,450,000. The location and description of the proposed work and the representative items and approximate quantities are as follows:

The proposed project is located in Apache County within the Navajo Indian Reservation, on US 191 near the town of Chinle, beginning at Milepost 446.36 and extending north along US 191 to Milepost 447.49. The proposed work includes constructing new pavement on both sides of the roadway, milling and replacing the mainline pavement and turnouts, constructing sidewalks and curb and gutter, relocating light poles and related items.

REPRESENTATIVE ITEMS	UNIT	QUANTITY
Removal of Concrete Sidewalks, Driveways and Slabs	Sq. Ft.	28,300
Remove Bituminous Pavement (Milling)(2 1/2")	Sq. Yd.	28,000
Roadway Excavation	Cu. Yd.	6,300
Borrow	Cu. Yd.	4,800
Aggregate Base, Class 3	Cu. Yd.	6,100
Asphalt Binder (PG 64-22)	Ton	550
Asphaltic Concrete Friction Course	Ton	1,300
Asphaltic Concrete (Miscellaneous Structural)	Ton	300
Asphaltic Concrete (3/4" Mix)(End Product)	Ton	8,300
Temporary Painted Marking (Stripe)	L.F.	143,000
Permanent Pavement Marking (Painted)(White)	L.F.	16,000
Permanent Pavement Marking (Painted)(Yellow)	L.F.	27,000
Dual Component Pavement Marking (White Epoxy)	L.F.	16,000
Dual Component Pavement Marking (Yellow Epoxy)	L.F.	27,000
Concrete Curb and Gutter (Type D Std 05.10)	L.F.	7,700
Concrete Sidewalk (C-05.20)	Sq. Ft.	37,700
Concrete Driveway (Detail A)	Sq. Ft.	7,200

This project is located on a Native American Reservation, in the Navajo Nation area, which may subject the contractor to the laws and regulations of the Navajo Nation and its TERO office. Contractors are advised to make themselves aware of any taxes, fees or any conditions that may be imposed by the Navajo Nation on work performed on the Reservation.

The time allowed for the completion of the work included in this project will be 145 working days.

The Arizona Department of Transportation hereby notifies all bidders that pursuant to this advertisement for bids, Disadvantaged Business Enterprises will be afforded full opportunity to submit bids in response to this solicitation and will not be discriminated against on the grounds of race, color, sex, or national origin in consideration for an award.

The minimum contract-specified goal for participation by Disadvantaged Business Enterprises in the work, as a percentage of the total amount bid, shall be 4.82.

Project plans, special provisions, and proposal pamphlets may be purchased from Contracts and Specifications Section, 1651 W. Jackson, Room 121F, Phoenix, AZ 85007-3217, (602) 712-7221. Plans and bidding documents should be available for sale to bidders within one week following the advertisement for bids. The cost is \$56.00, payable at time of order by cash, check or money order. Please indicate whether a bid proposal package or a subcontractor/supplier set is desired. An additional fee of \$5.00 will be charged for each set of Special Provisions requested which is not accompanied by the purchase of a related set of project plans. Checks should be made payable to the Arizona Department of Transportation. No refund will be made for plans and specifications returned. We cannot guarantee mail delivery.

This project is eligible for electronic bidding.

Cross sections and/or earthwork quantity sheets, if available, may be ordered from the Control Desk of Roadway Design Section at (602) 712-8667. Orders must be placed at least five days prior to bid opening to insure availability. Documents may be picked up and paid for at Contracts & Specifications Section.

No contracting firm will be issued a proposal pamphlet until it has become prequalified. The Application for Contractor Prequalification shall be filed at least 15 calendar days prior to the bid opening date. The Application may be obtained from Contracts and Specifications Section.

No award will be made to any contractor who is not a duly licensed contractor in accordance with Arizona Revised Statutes 32-1101 through 32-1170.03.

All labor employed on this project shall be paid in accordance with the minimum wage rates shown in the General Wage Decision. These rates have been determined in accordance with the requirements of the law and issued by the Secretary of Labor for this project. The wage scale is on file in Contracts and Specifications Section and copies may be obtained at all reasonable times.

A proposal guaranty in the form of either a certified or a cashier's check made payable to the State Treasurer of Arizona for not less than ten percent of the amount of the bid or in the form of a surety (bid) bond for ten percent of the amount of the bid shall accompany the proposal.

Surety (bid) bonds will be accepted only on the form provided by the Department and only from corporate sureties authorized to do business in Arizona.

Proposal pamphlets shall be submitted only in the envelope provided by the Department to:

Arizona Department of Transportation Intermodal Transportation Division Contracts and Specifications Section 1651 West Jackson Street, Room 121F Phoenix, Arizona 85007-3217

Sealed bids will be received until the hour indicated and then publicly opened and read. No bids will be received after the time specified.

Engineering Specialist: DAVID DO (602) 712-7445 Construction Supervisor: CARL ERICKSEN (928) 524-5421

> STEVE HULL, Engineer-Manager Contracts & Specifications Section

191 AP 446 H543801C STP-191-E(205)T Advertised on 4/23/2013

ARIZONA DEPARTMENT OF TRANSPORTATION INTERMODAL TRANSPORTATION DIVISION CONTRACTS AND SPECIFICATIONS SECTION

BID RESULTS

Completion Date:

95 Working Days

The proposed project is located in Pinal County on State Route 587, beginning at the intersection with Hunt Highway at Milepost 224.61. The proposed work includes milling and replacing the existing pavement with AC and AR-ACFC, removing and replacing sections of guardrail, and applying methacrylate sealant to three bridge decks.

Engineer Specialist: Susan Webber Prequalification Required, Bid Opening Date: 05/03/2013,

	Project No.	Highway Termini	Location
587 PN	587 PN 218 H811301C 587-A-(200)T	JCT I-10 - MESA HWY	JCT I-10 - MESA HIGHWAY Phoenix District 14013
Rank	Bid Amount	Contractor Name	Address of Contractor
-	\$2,596,957.85	NESBITT CONTRACTING CO., INC.	100 SOUTH PRICE ROAD TEMPE, AZ 85281
8	\$2,641,869.50	COMBS CONSTRUCTION COMPANY, INC.	2801 S. 49TH AVENUE PHOENIX, AZ 85043
ო	\$2,749,999.00	SUNLAND, INC. ASPHALT & SEAL COATING	775 W. ELWOOD ST. PHOENIX, AZ 85041
4	\$2,797,590.35	J. BANICKI CONSTRUCTION, INC.	6423 S. ASH AVENUE TEMPE, AZ 85283
5	\$2,833,671.15	MEADOW VALLEY CONTRACTORS, INC.	4602 E. THOMAS RD. PHOENIX, AZ 85018
9 Pa	\$3,137,984.75	FNF CONSTRUCTION, INC.	115 S. 48TH ST TEMPE, AZ 85281

Printed: 05/31/2013

Address of Contractor	
Contractor Name	DEPARTMENT
Bid Amount	\$3,680,839.00
Rank	

Apparent Low Bidder is 29.4% Under Department Estimate (Difference = (\$1,083,881.15))

ADVERTISEMENT FOR BIDS

BID OPENING: FRIDAY, MAY 3, 2013, AT 11:00 A.M. (M.S.T.)

 TRACS NO
 587 PN 218 H8113 01C

 PROJ NO
 STP-587-A(200)T

 TERMINI
 JCT I-10 – MESA HWY

 LOCATION
 SR 587; SR 87 TO I-10

ROUTE NO. MILEPOST DISTRICT ITEM NO. SR 587 218.52 to 224.61 PHOENIX 14013

The amount programmed for this contract is \$3,600,000. The location and description of the proposed work and the representative items and approximate quantities are as follows:

The proposed project is located in Pinal County on State Route 587, beginning at the intersection with Hunt Highway at Milepost 218.52, and extending south to the I-10 interchange at Milepost 224.61. The proposed work includes milling and replacing the existing pavement with AC and AR-ACFC, removing and replacing sections of guardrail, and applying methacrylate sealant to three bridge decks.

REPRESENTATIVE ITEMS	UNIT	QUANTITY
Remove Bituminous Pavement (2" and 3")	Sq. Yd.	149,750
Asphaltic Concrete (Miscellaneous Structural)	Ťon	412
Asphaltic Concrete Friction Course (Asphalt-Rubber)	Ton	3,755
Asphaltic Concrete (3/4" Mix) (End Product)	Ton	24,140
Bridge Repair (Seal Bridge Decks)	Sq. Yd.	3,650
Warning, Marker, or Regulatory Sign Panel	Sq. Ft.	115
Extruded Aluminum Sign Panel	Sq. Ft.	87
Flat Sheet Aluminum Sign Panel	Sq. Ft.	300
Remove and Reinstall Sign	Each	17
Truck Mounted Attenuator	Each-Day	52
Changeable Message Board (Contractor Furnished)	Each-Day	170
Pilot Vehicle with Driver	Hour	450
Flagging Services (Civilian)	Hour	1,800
Flagging Services (Local Enforcement Officer)	Hour	20
Flagging Services (DPS)	Hour	180
Pavement Marking (Thermoplastic) (W & Y)	L. Ft.	194,475
Pavement Legend (Extruded Thermoplastic)	Each	14
Pavement Symbol (Extruded Thermoplastic)	Each	29
Permanent Pavement Marking (Painted) (W & Y)	L. Ft.	129,700
Loop Detector for Traffic Signals (6' x 6')	Each	4
Seeding (Class II)	Acre	1
Guard Rail, W-Beam, Single Face	L. Ft.	765
Guard Rail Terminal (Tangent Type)	Each	4
Reconstruct Guard Rail Terminal	Each	17
Ground-In Rumble Strip (8-inch)	L. Ft.	42,250
Contractor Quality Control	L. Sum	1
Construction Surveying and Layout	L. Sum	1

This project is located on a Native American Reservation, in the Gila River Indian Community area, which may subject the contractor to the laws and regulations of the Gila River Indian Community and its TERO office. Contractors are advised to make themselves aware of any taxes, fees or any conditions that may be imposed by the Gila River Indian Community on work performed on the Reservation.

The time allowed for the completion of the work included in this project will be 95 working days.

The Arizona Department of Transportation hereby notifies all bidders that pursuant to this advertisement for bids, Disadvantaged Business Enterprises will be afforded full opportunity to submit bids in response to this

solicitation and will not be discriminated against on the grounds of race, color, sex, or national origin in consideration for an award.

The minimum contract-specified goal for participation by Disadvantaged Business Enterprises in the work, as a percentage of the total amount bid, shall be 0.89 percent.

Project plans, special provisions, and proposal pamphlets may be purchased from Contracts and Specifications Section, 1651 W. Jackson, Room 121F, Phoenix, AZ 85007-3217, (602) 712-7221. Plans and bidding documents should be available for sale to bidders within one week following the advertisement for bids. The cost is \$24, payable at time of order by cash, check or money order. Please indicate whether a bid proposal package or a subcontractor/supplier set is desired. An additional fee of \$5 will be charged for each set of Special Provisions requested which is not accompanied by the purchase of a related set of project plans. Checks should be made payable to the Arizona Department of Transportation. No refund will be made for plans and specifications returned. We cannot guarantee mail delivery.

This project is eligible for electronic bidding.

No contracting firm will be issued a proposal pamphlet until it has become prequalified. The Application for Contractor Prequalification shall be filed at least 15 calendar days prior to the bid opening date. The Application may be obtained from Contracts and Specifications Section.

No award will be made to any contractor who is not a duly licensed contractor in accordance with Arizona Revised Statutes 32-1101 through 32-1170.03.

All labor employed on this project shall be paid in accordance with the minimum wage rates shown in the General Wage Decision. These rates have been determined in accordance with the requirements of the law and issued by the Secretary of Labor for this project. The wage scale is on file in Contracts and Specifications Section and copies may be obtained at all reasonable times.

A proposal guaranty in the form of either a certified or a cashier's check made payable to the State Treasurer of Arizona for not less than ten percent of the amount of the bid or in the form of a surety (bid) bond for ten percent of the amount of the bid shall accompany the proposal.

Surety (bid) bonds will be accepted only on the form provided by the Department and only from corporate sureties authorized to do business in Arizona.

Proposal pamphlets shall be submitted only in the envelope provided by the Department to:

Arizona Department of Transportation Intermodal Transportation Division Contracts and Specifications Section 1651 West Jackson Street, Room 121F Phoenix, Arizona 85007-3217

Sealed bids will be received until the hour indicated and then publicly opened and read. No bids will be received after the time specified.

Engineering Specialist: Susan Webber (602) 712-6879 Construction Supervisor: Adam Brahm (602) 712-2300

> STEVE HULL, Engineer-Manager Contracts & Specifications Section

587 PN 218 H113 01C STP-587-A(200)T 4/1/13 SW: H8113 01C