

Janice K. Brewer, Governor John S. Halikowski, Director

Victor Flores, Chair Stephen W. Christy, Vice Chair Kelly Anderson, Member Hank Rogers, Member Joseph E. La Rue, Member Deanna Beaver, Member William Cuthbertson, Member

Welcome to a meeting of the Arizona State Transportation Board. The Transportation Board consists of seven private citizen members appointed by the Governor, representing specific transportation districts. Board members are appointed for terms of six years each, with terms expiring on the third Monday in January of the appropriate year.

## **BOARD AUTHORITY**

Although the administration of the Department of Transportation is the responsibility of the director, the Transportation Board has been granted certain policy powers in addition to serving in an advisory capacity to the director. In the area of highways the Transportation Board is responsible for establishing a system of state routes. It determines which routes are accepted into the state system and which state routes are to be improved. The Board has final authority on establishing the opening, relocating, altering, vacating or abandoning any portion of a state route of a state highway. The Transportation Board awards construction contracts and monitors the status of construction projects. With respect to aeronautics the Transportation Board distributes monies appropriated to the Aeronautics Division from the State Aviation Fund for planning, design, development, land acquisition, construction and improvement of publicly-owned airport facilities. The Board also approves airport construction.

The Transportation Board has the exclusive authority to issue revenue bonds for financing needed transportation improvements throughout the state. As part of the planning process the Board determines priority planning with respect to transportation facilities and annually adopts the five year construction program.

## **CITIZEN INPUT**

Citizens may appear before the Transportation Board to be heard on any transportation-related issue. Persons wishing to protest any action taken or contemplated by the Board may appear before this open forum. The Board welcomes citizen involvement, although because of Arizona's open meeting laws, no actions may be taken on items which do not appear on the formal agenda. This does not, however, preclude discussion of other issues.

## **MEETINGS**

The Transportation Board typically meets on the second Friday of each month. Meetings are held in locations throughout the state. In addition to the regular business meetings held each month, the Board also conducts three public hearings each year to receive input regarding the proposed five-year construction program. Meeting dates are established for the following year at the December organization meeting of the Board.

## **BOARD MEETING PROCEDURE**

Board members receive the agenda and all backup information one week before the meeting is held. They have studied each item on the agenda and have consulted with Department of Transportation staff when necessary. If no additional facts are presented at the meeting, they often act on matters, particularly routine ones, without further discussion.

In order to streamline the meetings the Board has adopted the "consent agenda" format, allowing agenda items to be voted on en masse unless discussion is requested by one of the board members or Department of Transportation staff members.

## **BOARD CONTACT**

Transportation Board members encourage citizens to contact them regarding transportation-related issues. Board members may be contacted through the Arizona Department of Transportation, 206 South 17th Avenue, Phoenix, Arizona 85007; Telephone (602) 712-7550.



## NOTICE OF PUBLIC HEARING AND BOARD MEETING OF THE STATE TRANSPORTATION BOARD

Pursuant to A.R.S. Sec. 38-431.02, notice is hereby given to the members of the State Transportation Board and to the general public that the State Transportation Board will hold a meeting open to the public on Friday, September 13, 2013, at the Cochise County Board of Supervisors County Administration Building G, 1415 Melody Lane, Bisbee, Arizona 85603. The Board may vote to go into Executive Session to discuss certain matters, which will not be open to the public. Members of the Transportation Board will attend either in person or by telephone conference call.

## **EXECUTIVE SESSION OF THE STATE TRANSPORTATION BOARD**

Pursuant to A.R.S. 38-431.02, notice is hereby given to the members of the Arizona State Transportation Board and to the general public that the Board may meet in Executive Session for discussion or consultation of legal advice with legal counsel at its meeting on Friday, September 13, 2013, relating to any items on the agenda. Pursuant to A.R.S. 38-431.03(A), the Board may, at its discretion, recess and reconvene the Executive Session as needed, relating to any items on the agenda.

### **CIVIL RIGHTS**

Pursuant to Title VI of the Civil Rights Act of 1964, and the Americans with Disabilities Act (ADA), the Arizona State Transportation Board does not discriminate on the basis of race, color, national origin, age, gender or disability. Citizens that require a reasonable accommodation based on language or disability should contact ADOT Civil Rights at (602) 712-7761 or <a href="mailto:civilrightsof-fice@azdot.gov">civilrightsof-fice@azdot.gov</a>. Requests should be made as early as possible to ensure the state has an opportunity to address the accommodation.

Personas que requieren asistencia o una adaptación razonable por habilidad limitada en inglés o discapacidad deben ponerse en contacto con la Oficina de Derechos Civiles de ADOT al (602) 712-7761 or <a href="mailto:civilrightsoffice@azdot.gov">civilrightsoffice@azdot.gov</a>. Las solicitudes deben hacerse tan pronto como sea posible para asegurar que el estado tiene la oportunidad de abordar el alojamiento.

### **AGENDA**

A copy of the agenda for this meeting will be available at the office of the Transportation Board at 206 South 17th Avenue, Room 135, Phoenix, Arizona at least 24 hours in advance of the meeting.

## ORDER DEFERRAL AND ACCELERATIONS OF AGENDA ITEMS, VOTE WITHOUT DISCUSSION.

In the interest of efficiency and economy of time, the Arizona Transportation Board, having already had the opportunity to become conversant with items on its agenda, will likely defer action in relation to certain items until after agenda items requiring discussion have been considered and voted upon by its members. After all such discussional items have been acted upon, the items remaining on the Board's agenda will be expedited and action may be taken on deferred agenda items without discussion. It will be a decision of the Board itself as to which items will require discussion and which may be deferred for expedited action without discussion.

The Chairman will poll the members of the Board at the commencement of the meeting with regard to which items require discussion. Any agenda item identified by any Board member as one requiring discussion will be accelerated ahead of those items not identified as requiring discussion. All such accelerated agenda items will be individually considered and acted upon ahead of all other agenda items. With respect to all agenda items not accelerated. i.e., those items upon which action has been deferred until later in the meeting, the Chairman will entertain a single motion and a single second to that motion and will call for a single vote of the members without any discussion of any agenda items so grouped together and so singly acted upon. Accordingly, in the event any person desires to have the Board discuss any particular agenda item, such person should contact one of the Board members before the meeting or Lila Trimmer, located at 206 South 17th Avenue, Room 135, Phoenix, Arizona 85007, or by phone (602) 712-7550. Please be prepared to identify the specific agenda item or items of interest.

Dated this 6th day of September, 2013 STATE TRANSPORTATION BOARD By: Lila Trimmer

## Arizona Highways, Airports, and Railroads





# AGENDA STATE TRANSPORTATION BOARD MEETING 9:00 a.m., Friday, September 13, 2013 Cochise County Board of Supervisors County Administration Building G 1415 Melody Lane Bisbee, Arizona 85603

Pursuant to A.R.S. Sec. 38-431.02, notice is hereby given to the members of the State Transportation Board and to the general public that the State Transportation Board will hold a meeting open to the public on Friday, September 13, 2013, at the Cochise County Board of Supervisors, County Administration Building G, 1415 Melody Lane, Bisbee, Arizona 85603. The Board may vote to go into Executive Session to discuss certain matters, which will not be open to the public. Members of the Transportation Board will attend either in person or by telephone conference call.

### **EXECUTIVE SESSION OF THE STATE TRANSPORTATION BOARD**

Pursuant to A.R.S. 38-431.03 (A)(3), notice is hereby given to the members of the Arizona State Transportation Board and to the general public that the Board may meet in Executive Session for discussion or consultation for legal advice with legal counsel at its meeting on Friday, September 13, 2013. The Board may, at its discretion, recess and reconvene the Executive Session as needed, relating to any items on the agenda.

## **Pledge**

The Pledge of Allegiance

## **Roll Call**

Roll call by Lila Trimmer

## **Opening Remarks**

Opening remarks by Victor Flores

## Call to the Audience (Information and discussion)

An opportunity for citizens to discuss items of interest with the Board.

Please fill out a Request for Public Input Form and turn in to the Secretary if you wish to address the Board. Time limits may be imposed.

## ITEM 1: District Engineer's Report

Staff will provide an update and overview of issues of regional significance including updates on current and upcoming construction projects, district operations, maintenance activities, and any regional transportation studies.

(For information and discussion only — Bill Harmon, Safford District Engineer)

## **BOARD AGENDA**

## ITEM 2: Director's Report

The Director will provide a report on current issues and events affecting ADOT. (For information and discussion only — John Halikowski, Director)

## A) Individual Topics

- Transportation and Trade Corridor Alliance Update—The Director will provide an overview of recent TTCA meetings and events.
- **2.)** Mexico City Transportation Meetings Update—The Director will provide an overview of his meetings with various U.S. and Mexican officials in Mexico City concerning transportation issues and solutions impacting the border.

## B) Last Minute Items to Report

(For information only. The Transportation Board is not allowed to propose, discuss, deliberate or take action on any matter under "Last Minute Items to Report," unless the specific matter is properly noticed for action.)

## \*ITEM 3: Consent Agenda

Consideration by the Board of items included in the Consent Agenda.

Any member of the Board may ask that any item on the Consent Agenda be pulled for individual discussion and disposition.

(For information and possible action)

## Items on the Consent Agenda generally consist of the following:

- Minutes of previous Board Meetings
- Minutes of previous Special Board Meetings
- Minutes of previous Study Sessions
- Right-of-Way Resolutions
- Construction Contracts that have no bidder protest or State Engineer inquiry and meet the following criteria:
- Low bidder is no more than 15% under state estimate
- Low bidder is no more than 10% over state estimate

## ITEM 4: Financial Report

Staff will provide an update on financing issues and summaries on the items listed below: (For information and discussion only — Kristine Ward, Chief Financial Officer)

- Revenue Collections for Highway User Revenues
- Maricopa Transportation Excise Tax Revenues
- Aviation Revenues
- Interest Earnings
- HELP Fund status
- Federal-Aid Highway Program
- HURF and RARF Bonding
- GAN issuances
- Board Funding Obligations

## ITEM 5: Multimodal Planning Division Report

Staff will present an update on the Proposed I-11 Corridor Profile Study. (For information and discussion only — Scott Omer, Assistant Director, Multimodal Planning Division)

Page 7

## **BOARD AGENDA**

## \*ITEM 6: Priority Planning Advisory Committee (PPAC)

Page 131

Staff will present recommended PPAC actions to the Board including consideration of changes to the FY2014 - 2018 Statewide Transportation facilities Construction Program. (For discussion and possible action — Scott Omer, Assistant Director, Multimodal Planning Division)

## ITEM 7: State Engineer's Report

Page 203

Staff will present a report showing the status of highway projects under construction, including total number and dollar value. Staff will also provide an update on the permanent restoration of US 89 and an update on US 89T.

(For information and discussion only — Jennifer Toth, Deputy Director of Transportation/ State Engineer)

## \*ITEM 8: Construction Contracts

**Page 214** 

Staff will present recommended construction project awards that are not on the Consent Agenda.

(For discussion and possible action — Jennifer Toth, Deputy Director of Transportation/ State Engineer)

## ITEM 9: Suggestions

Board Members will have the opportunity to suggest items they would like to have placed on future Board Meeting agendas.

## \*Adjournment

<sup>\*</sup>ITEMS that may require Board Action

## Items on the Consent Agenda generally consist of the following:

- Minutes of previous Board Meetings
- Minutes of previous Special Meetings
- Minutes of previous Study Sessions
- Right-of-Way Resolutions
- Construction Contracts that have no bidder protest or State Engineer inquiry and meet the following criteria:
  - Low bidder is no more than 15% under state estimate
  - Low bidder is no more than 10% over state estimate

## **MINUTES APPROVAL**

- Board Meeting Minutes, July 12, 2013
- Special Board Meeting Minutes, August 15, 2013
- Special Board Meeting Minutes, June 25, 2013
- Study Session Minutes, October 2, 2012

## RIGHT OF WAY RESOLUTIONS (action as noted)

**ITEM 3a:** RES. NO.: 2013–09–A–033

PROJECTS: 089-B(203)A / 089 YV 320 H8039

HIGHWAYS: PRESCOTT – ASH FORK

SECTIONS: South Chino Valley Limits – Deep Wells Ranch Rd.

ROUTE NO.: State Route 89

ENG. DIST.: Prescott COUNTY: Yavapai

RECOMMENDATION: Establish new right of way as a state highway for widening improve-

ments to enhance convenience and safety for the traveling public.

**ITEM 3b:** RES. NO.: 2013–09–A–034

PROJECT: NON F.A. 80

HIGHWAY: KINGMAN – ASH FORK SECTION: Ash Fork Streets

ROUTE NO.: State Route 40B

ENG. DIST.: Kingman Yavapai DISPOSAL: D-K-056

RECOMMENDATION: Vacate and extinguish portions of right of way easement along State

Route 40B no longer needed for state highway purposes.

**ITEM 3c:** RES. NO. (2013–09–A–035 – Resolution Number intentionally not used)

PROJECT:
HIGHWAY:
SECTION:
ROUTE NO.:
ENG. DIST.:
COUNTY:
DISPOSAL:

**RECOMMENDATION:** 

**ITEM 3d:** RES. NO.: 2013–09–A–036

PROJECT: 180-A(002)A / 180 CN 219 H5999 01R

HIGHWAY: FLAGSTAFF – VALLE

SECTION: Seachrist School – Fremont Drive

ROUTE NO.: U. S. Route 180

ENG. DIST.: Flagstaff COUNTY: Coconino

RECOMMENDATION: Establish new right of way as a state route and state highway to en-

compass previously constructed improvements made by the City of Flagstaff along U. S. Route 180, in accordance with IGA No. 02–126, dated June 04, 2003; and amendments thereto, dated September 21,

2005; and November 05, 2007.

**ITEM 3e:** RES. NO.: 2013–09–A–037

PROJECTS: RAM 600–7–805 / 202L MA 000 H5383 01R

HIGHWAYS: SANTAN FREEWAY

SECTIONS: Higley Road – Warner Road (Power Road T. I.)

ROUTE NO.: State Route 202 Loop

ENG. DIST.: Phoenix
COUNTY: Maricopa
DISPOSAL: D-M-439

RECOMMENDATION: Abandon to Maricopa County, to the Town of Gilbert, and to the City

of Mesa, as their interests appear of record, right of way along Power

Road no longer needed for state highway purposes.

**ITEM 3f:** RES. NO.: 2013–09–A–038

PROJECT: 089-B(209)A / 089 YV 330 H8278 01R

HIGHWAY: PRESCOTT – ASH FORK SECTION: Road 4 North Roundabout

ROUTE NO.: State Route 89

ENG. DIST.: Prescott COUNTY: Yavapai

RECOMMENDATION: Establish new right of way as a state route for construction of a round-

about to enhance convenience and safety for the traveling public.

**ITEM 3g:** RES. NO. 2013–09–A–039

PROJECT: 089–E(203)A / 089 CN 546 H8456 01R HIGHWAY: BITTER SPRINGS – UTAH STATE LINE

SECTION: Page Roundabout – US Highway 89 – Haul Road

ROUTE NO.: U. S. Route 89 ENG. DIST.: Flagstaff COUNTY: Coconino

RECOMMENDATION: Establish temporary construction easements, necessary due to de-

sign change, to enhance convenience and safety for the traveling

public.

**ITEM 3h:** RES. NO. 2013–09–A–040

PROJECTS: STP-600-8(4) / 202L MA 013 H0875 02R; and

STP-600-8(7) / 202L MA 016 H3878 01R

HIGHWAY: RED MOUNTAIN FREEWAY

SECTIONS: Red Mtn – 101L – McKellips; and McKellips Road – Country Club

Drive (McKellips Road T. I.)

ROUTE NO.: State Route 202 Loop

ENG. DIST.: Phoenix COUNTY: Maricopa

RECOMMENDATION: Establish additional right of way as a state route and state highway,

amending Resolution 2013–06–A–028 due to design changes encompassing improvements necessary to increase traffic capacity to en-

hance convenience and safety for the traveling public.

## **CONSTRUCTION CONTRACTS**—(Action As Noted)

Federal-Aid ("A" "B" "T" "D") projects and "NFA" projects do not need FHWA concurrence, but must comply with DBE regulations; other projects are subject to FHWA and/or local government concurrence and compliance with DBE regulations.

ITEM 3i: BIDS OPENED: August 02, 2013 Page 222

HIGHWAY: YUMA-CASA GRANDE HWY SECTION: I-8 TO GILLESPIE CANAL

COUNTY: MARICOPA
ROUTE NO.: I-8 BUSINESS

PROJ#: TRACS#: STP-B08-B(200)T: MA 008B 117 H800001C

FUNDING: 94% FEDS 6% STATE

LOW BIDDER: FNF CONSTRUCTION, INC.
LOW BID AMOUNT: \$ 3,015,187.83

STATE ESTIMATE: \$ 2,915,475.00

\$ OVER ESTIMATE: \$ 99,712.83

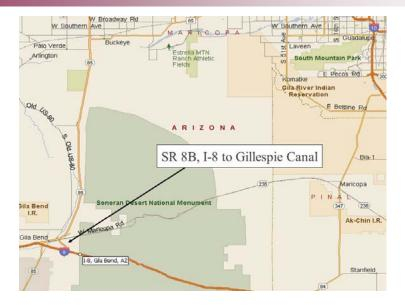
% OVER ESTIMATE: 3.4%

NO. OF BIDDERS: 3

PROJECT DBE GOAL: 3.38%

BIDDER COMMITMENT: 3.43%

## ITEM 3i: continued



ITEM 3j: BIDS OPENED: August 23, 2013 Page 225

HIGHWAY: BENSON-STEINS PASS HWY (I-10)

SECTION: SAN SIMON RIVER BRIDGES (STR #1167, 1168 & 230)

COUNTY: COCHISE ROUTE NO.: I-10

PROJ#: TRACS#: BR-010-F(217)T: 010 CH 381 H837101C

FUNDING: 94% FEDS 6% STATE

LOW BIDDER: K.A.Z. CONSTRUCTION, INC.

LOW BID AMOUNT: \$ 470,000.00

STATE ESTIMATE: \$ 469,137.50

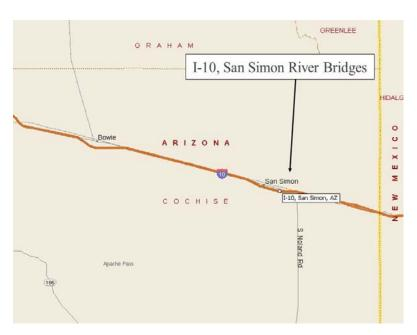
\$ OVER ESTIMATE: \$ 862.50

% OVER ESTIMATE: 0.2%

NO. OF BIDDERS: 7

PROJECT DBE GOAL: 8.85%

BIDDER COMMITMENT: 93.89%



ITEM 3k: BIDS OPENED: August 23, 2013 Page 229

HIGHWAY: BENSON-STEINS PASS HWY

SECTION: DRAGOON RD - WEST WILLCOX TI WB

COUNTY: COCHISE ROUTE NO.: I-10

PROJ#: TRACS#: IM-010-F(216)T: 010 CH 318 H815101C

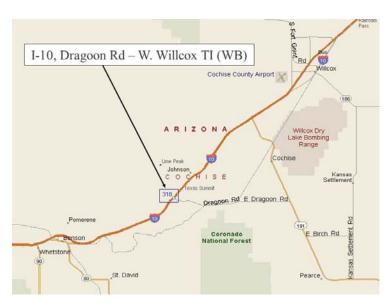
FUNDING: 94% FEDS 6% STATE

LOW BIDDER: MEADOW VALLEY CONTRACTORS, INC.

LOW BID AMOUNT: \$ 5,638,858.06 STATE ESTIMATE: \$ 6,369,870.10 \$ UNDER ESTIMATE: (\$ 731,012.04) % UNDER ESTIMATE: (11.5%)

NO. OF BIDDERS: 4
PROJECT DBE GOAL: 1.36%
BIDDER COMMITMENT: 2.23%

RECOMMENDATION: AWARD



ITEM 3I: BIDS OPENED: August 23, 2013 Page 232

HIGHWAY: MESQUITE-LITTLEFIELD-NORTH HWY (I-15)

SECTION: VIRGIN RIVER BRIDGE #7 and #3

COUNTY: MOHAVE ROUTE NO.: I-15

NHPP-BR-IM-015-A(202)T: 015 MO 021 H830901C

PROJ#: TRACS#: NHPP-BR-IM-015-A(203)T: 015 MO 012 H832501C

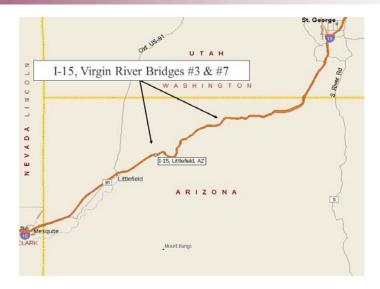
FUNDING: 95% FEDS 5% STATE

LOW BIDDER: VASTCO, INC.
LOW BID AMOUNT: \$ 2,811,115.10
STATE ESTIMATE: \$ 2,851,465.44
\$ UNDER ESTIMATE: (\$ 40,350.34)

% UNDER ESTIMATE: (1.4%)

NO. OF BIDDERS: 4
PROJECT DBE GOAL: 3.96%
BIDDER COMMITMENT: 7.19%

## ITEM 31:continued



ITEM 3m: BIDS OPENED: August 23, 2013 Page 236

LOCATION: CENTRAL YAVPAI METROPOLITAN PLANNING ORGANIZATION AREA

SECTION: VARIOUS LOCATIONS

COUNTY: YAVAPAI
ROUTE NO.: LOCAL ROADS

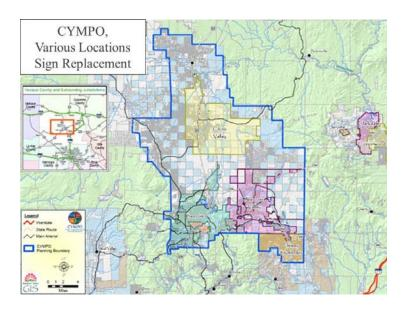
PROJ#: TRACS#: HSIP-CYM-0(200)T: 0000 YV CYM SH47601C

FUNDING: 100% FEDS

LOW BIDDER: SUNLINE CONTRACTING, LLC

LOW BID AMOUNT: \$ 1,059,035.10 STATE ESTIMATE: \$ 1,153,859.00 \$ UNDER ESTIMATE: (\$ 94,823.90) % UNDER ESTIMATE: (8.2%)

NO. OF BIDDERS: 7
PROJECT DBE GOAL: 4.22%
BIDDER COMMITMENT: 4.22%



ITEM 3n: BIDS OPENED: August 09, 2013 Page 240

AGENCY: PINAL COUNTY

SECTION: HUNT HWY: EMPIRE BLVD TO THOMPSON RD

COUNTY: PINAL

**ROUTE NO.: HUNT HIGHWAY** 

PROJ#: TRACS#: HPP-STP-PPN-0(205)T: 0000 PN PPN SS91901C

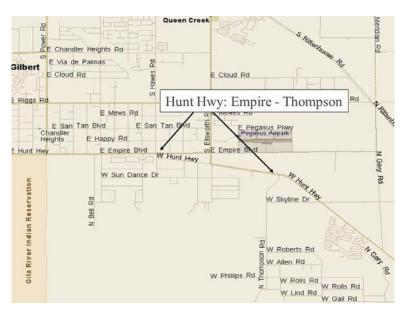
FUNDING: 66% FEDS 34% CITY OF PINAL

LOW BIDDER: SKANSKA USA CIVIL WEST ROCKY MOUNTAIN DISTRICT INC.

LOW BID AMOUNT: \$ 5,879,189.53 STATE ESTIMATE: \$ 6,270,695.00 \$ UNDER ESTIMATE: (\$ 391,505.47)

% UNDER ESTIMATE: (6.2%)
NO. OF BIDDERS: 12
PROJECT DBE GOAL: 4.91%
BIDDER COMMITMENT: 5.89%

RECOMMENDATION: AWARD



ITEM 3o: BIDS OPENED: August 02, 2013 Page 245

LOCATION: YUMA COUNTY CITY OF CITY of SOMERTON

SECTION: OLD US 80 FR LIGURTA TO AVE 31E and

AVE 29E FR OLD US 80 TO CO 14TH ST.

COUNTY: YUMA
ROUTE NO.: LOCAL ROADS

HSIP-YCT-0(207)T: 0000 YU YCT SH51201C

PROJ#: TRACS#: HSIP-SOM-0(206)T: 0000 YU SOM SH51301C

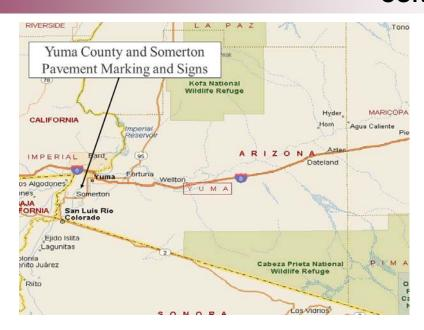
FUNDING: 100% FEDS

LOW BIDDER: PAVEMENT MARKING, INC.

LOW BID AMOUNT: \$ 198,402.25 STATE ESTIMATE: \$ 202,074.00 \$ UNDER ESTIMATE: (\$ 3,671.75) % UNDER ESTIMATE: (1.8%) NO. OF BIDDERS: 3

PROJECT DBE GOAL: NONE
BIDDER COMMITMENT: NA

### ITEM 30: continued



ITEM 3p: BIDS OPENED: August 09, 2013 Page 248

HIGHWAY: GLOBE-SHOW LOW HWY (US 60) SECTION: MP 290,295,296,AND 321

COUNTY: GILA ROUTE NO.: US 60

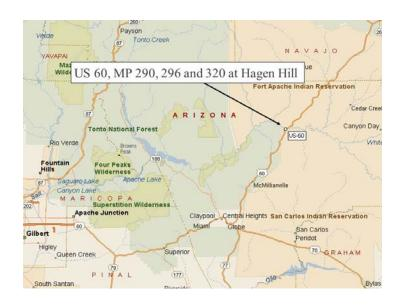
PROJ#: TRACS#: ER-060-E(206)T: 060 GI 290 H808302C

FUNDING: 94% FEDS 6% STATE

LOW BIDDER: SHOW LOW CONSTRUCTION, INC.

LOW BID AMOUNT: \$ 851,607.18 STATE ESTIMATE: \$ 788,111.30 \$ OVER ESTIMATE: \$ 63,495.88

% OVER ESTIMATE: 8.1%
NO. OF BIDDERS: 3
PROJECT DBE GOAL: 4.44%
BIDDER COMMITMENT: 5.14%



ITEM 3q: BIDS OPENED: August 02, 2013 Page 252

HIGHWAY: ORACLE JCT - GLOBE HWY (SR 77)
SECTION: DRIPPING SRPINGS BRIDGE #20068

COUNTY: GILA ROUTE NO.: SR 77

PROJ#: TRACS#: BR-077-A)207)T: 077 GI 147 H832201C

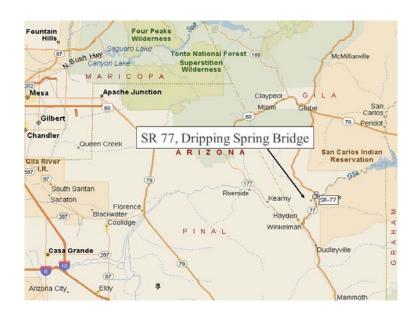
FUNDING: 94% FEDS 6% STATE

LOW BIDDER: AMES CONSTRUCTION, INC.

LOW BID AMOUNT: \$ 2,029,608.99 STATE ESTIMATE: \$ 2,320,834.80 \$ UNDER ESTIMATE: (\$ 291,225.81)

% UNDER ESTIMATE: (12.5%)
NO. OF BIDDERS: 10
PROJECT DBE GOAL: 13.44%
BIDDER COMMITMENT: 19.42%

RECOMMENDATION: AWARD



ITEM 3r: BIDS OPENED: August 23, 2013 Page 256

HIGHWAY: AGUA FRIA FREEWAY (SR 101L) SECTION: SR 101L AT MARYLAND AVENUE

COUNTY: MARICOPA ROUTE NO.: SR 101L

PROJ#: TRACS#: 101-A-NFA: 101 MA 005 H853301C

FUNDING: 100% MAG

LOW BIDDER: COFFMAN SPECIALTIES, INC.

LOW BID AMOUNT: \$ 11,725,000.00 STATE ESTIMATE: \$ 11,056,887.00 \$ OVER ESTIMATE: \$ 668,113.00

% OVER ESTIMATE: 6.0%
NO. OF BIDDERS: 5
PROJECT DBE GOAL: NONE
BIDDER COMMITMENT: NA

## ITEM 3r: continued



ITEM 3s: BIDS OPENED: August 23, 2013 Page 261

HIGHWAY: TUBA CITY-FOUR CORNERS HWY (US 160)

SECTION: JCT. SR 564-TSEGI

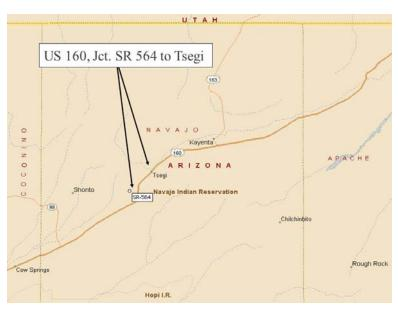
COUNTY: NAVAJO ROUTE NO.: US 160

PROJ#: TRACS#: NH-160-A(201)T: 160 NA 375 H512001C

FUNDING: 94% FEDS 6% STATE LOW BIDDER: FANN CONTRACTING, INC

LOW BID AMOUNT: \$ 3,998,531.15 STATE ESTIMATE: \$ 3,871,330.85 \$ OVER ESTIMATE: \$ 127,200.30

% OVER ESTIMATE: 3.3% NO. OF BIDDERS: 3 PROJECT DBE GOAL: 2.79% BIDDER COMMITMENT: 2.80%



ITEM 3t: BIDS OPENED: August 23, 2013 Page 264

HIGHWAY: CLAYPOOL-JAKES CORNER HWY (SR 188)

SECTION: ROOSEVELT-PUNKIN CENTER

COUNTY: GILA ROUTE NO.: SR 188

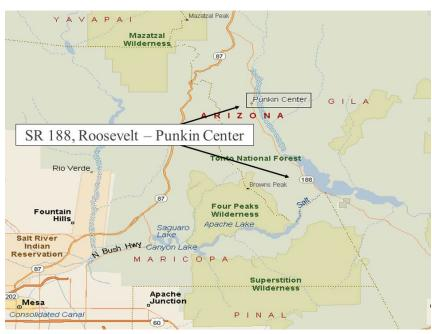
PROJ#: TRACS#: STP-188-A(204)T: 188 GI 254 H620101C

FUNDING: 94% FEDS 6% STATE

LOW BIDDER: VASTCO, INC.
LOW BID AMOUNT: \$ 984,249.10
STATE ESTIMATE: \$ 948,577.50
\$ OVER ESTIMATE: \$ 35,671.60

% OVER ESTIMATE: 3.8%
NO. OF BIDDERS: 13
PROJECT DBE GOAL: 6.95%
BIDDER COMMITMENT: 7.22%

RECOMMENDATION: AWARD



ITEM 3u: BIDS OPENED: August 16, 2013 Page 268

HIGHWAY: DOUGLAS-WILCOX HWY (US 191)

SECTION: SR 181 - PEARCE RD

COUNTY: COCHISE ROUTE NO.: US 191

PROJ#: TRACS#: STP-191-A(202)T: 191 CH 038 H812401C

FUNDING: 96% FEDS 6% STATE

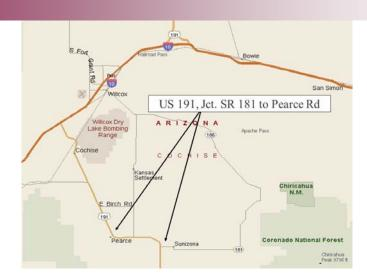
LOW BIDDER: FISHER SAND & GRAVEL CO. DBA SOUTHWEST ASPHALT PAVING

LOW BID AMOUNT: \$ 5,416,000.00 STATE ESTIMATE: \$ 5,830,274.00 \$ UNDER ESTIMATE: (\$ 414,274.00)

% UNDER ESTIMATE: (7.1%) NO. OF BIDDERS: 6

PROJECT DBE GOAL: 4.87% BIDDER COMMITMENT: 4.92%

## ITEM 3u: continued



ITEM 3v: BIDS OPENED: August 16, 2013 Page 272

HIGHWAY: PAYSON-SHOWLOW HWY (SR 260)

SECTION: TONTO CREEK BRIDGE TO WILDLIFE UNDERPASS #2

COUNTY: GILA ROUTE NO.: SR 260

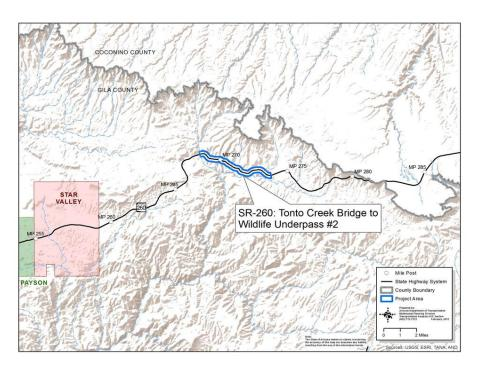
PROJ#: TRACS#: NH-260-B(219)T: 260 GI 267 H863701C

FUNDING: 94% FEDS 6% STATE

LOW BIDDER: AMES CONSTRUCTION, INC.

LOW BID AMOUNT: \$ 2,952,401.60 STATE ESTIMATE: \$ 3,160,348.10 \$ UNDER ESTIMATE: (\$ 207,946.50)

% UNDER ESTIMATE: (6.6%)
NO. OF BIDDERS: 6
PROJECT DBE GOAL: 5.26%
BIDDER COMMITMENT: 5.29%



ITEM 3w: BIDS OPENED: August 16, 2013 Page 276

HIGHWAY: SR 303L

SECTION: PEORIA AVE - WADDELL ROAD

COUNTY: MARICOPA ROUTE NO.: SR 303L

PROJ#: TRACS#: 303-A-NFA: 303L MA 112 H833101C

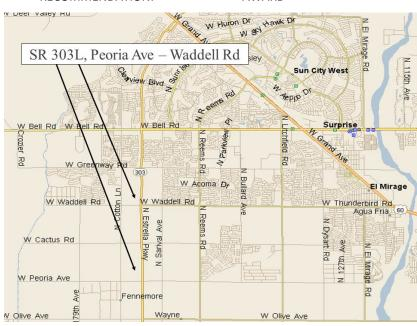
FUNDING: 100% MAG

LOW BIDDER: M. ANDERSON CONSTRUCTION, CORP.

LOW BID AMOUNT: \$ 2,178,701.75 STATE ESTIMATE: \$ 2,140,709.00 \$ OVER ESTIMATE: \$ 37,992.75 % OVER ESTIMATE: 1.8%

NO. OF BIDDERS: 5
PROJECT DBE GOAL: NONE
BIDDER COMMITMENT: NA

RECOMMENDATION: AWARD



ITEM 3x: BIDS OPENED: August 02, 2013 Page 279

HIGHWAY: CASA GRANDE - I-10 - COOLIDGE HWY (SR 387) SECTION: JCT SR 84/SR 287 - SANTA CRUZ WASH BRIDGE

SR 387 - SAN CARLOS TRAIL SCHOOL CROSSWALK

COUNTY: PINAL ROUTE NO.: SR 387

PROJ#: TRACS#: STP-387-A(200)T: 387 PN 000 H810901C

STP-387-A(202)T: 387 PN 001 H855501C

FUNDING: 94% FEDS 6% STATE

LOW BIDDER: J. BANICKI CONSTRUCTION, INC.

LOW BID AMOUNT: \$ 1,844,392.05 STATE ESTIMATE: \$ 1,755,755.00 \$ OVER ESTIMATE: \$ 88,637.05 % OVER ESTIMATE: 5.0%

NO. OF BIDDERS: 6
PROJECT DBE GOAL: 2.53%
BIDDER COMMITMENT: 2.56%

## ITEM 3x: continued:



ITEM 3y: BIDS OPENED: August 16, 2013 Page 283

HIGHWAY: I-10, I-17, SR 64, SR 69, SR 77, SR 87, SR 95

SECTION: VARIOUS LOCATIONS - STATEWIDE

COUNTY: VARIOUS

ROUTE NO.: I-10, I-17, SR 64, SR 69, SR 77, SR 87, SR 95 PROJ#: TRACS#: STP-999-A(387)T: 999 SW 000 H858901C

FUNDING: 94% FEDS 6% STATE LOW BIDDER: C S CONSTRUCTION, INC.

LOW BID AMOUNT: \$ 1,209,742.42 STATE ESTIMATE: \$ 1,313,543.48 \$ UNDER ESTIMATE: (\$ 103,801.06)

% UNDER ESTIMATE: (7.9%)
NO. OF BIDDERS: 5
PROJECT DBE GOAL: 7.04%
BIDDER COMMITMENT: 7.31%



## MINUTES STATE TRANSPORTATION BOARD MEETING

9:00 a.m., Friday, July 12, 2013
Yavapai Board of Supervisors
County Administration Building
1015 Fair Street
Prescott, Arizona 86305

## The Pledge of Allegiance was led by Chairman Flores.

**Chairman Flores** asked the audience to please stand to pay tribute with a moment of silence as we honor and continue to mourn the loss of the 19 firefighters in this area.

## **Roll call by Board Secretary Lila Trimmer**

In attendance: William Cuthbertson, Steve Christy, Deanna Beaver, Victor Flores, and

Kelly Anderson (telephone) **Absent:** Hank Rogers, Joe La Rue

## **Opening Remarks**

Chairman Flores thanked Chris Bridges and Central Yavapai Metropolitan Planning Organization (CYMPO) who hosted the Board dinner last evening. The Chairman stated it is very great to be here in Prescott. Thanks again to Chris for the great meal and working with the Board.

## **Call to the Audience**

## Citizens addressed various issues:

- 1. Chris Kuknyo, Vice Chair/CYMPO and Prescott Councilman, re: Welcome remarks
- 2. Charlie German, Mayor/Camp Verde, re: on behalf of Camp Verde and the City of Cottonwood/Mayor Diane Joens, they send their appreciation of the inclusion of Highway 260 and their safety issues in the 5-Year Transportation Plan
- 3. Christian Price, Mayor/Maricopa, re: Express appreciation for the Board's time and consideration of SR 347 in Maricopa
- 4. Tom Thurman, Supervisor/Yavapai County, re: express appreciation for the 89 project on Chino Valley to the airport; and with Highway 260

## ITEM 1: District Engineer's Report—Alvin Stump, Prescott District Engineer

Alvin updated the Board on details of upcoming construction projects and activities in the Prescott District.

## **Upcoming Projects:**

## <u>SR 89</u>

White Spar center turn lane and enhancements, starts in the fall, - \$4.6 Million
Deep Well Ranch Rd – South Chino Limits, starts in the fall, - \$24 Million
Two bridge replacements: Del Rio Wash Bridge and Big Chino Wash Bridge, bridge widening and deck replacement, - \$4.1 Million total

## **SR 69**

Big Bug #4 to Poland Junction, 5.4 miles of pavement preservation, - \$1.64 Million Sunrise Blvd to Prescott Canyon, 2.7 miles of pavement preservation, - \$0.49 Million

## SR 169

Old Cherry Rd to Cherry Creek Rd, 5 miles of pavement preservation (micro seal), - \$0.3 Million Cherry Creek Rd to I-17, 6 miles of pavement preservation (double chip seal), - \$0.5 Million

## **Off System Project**

Town of Prescott Valley, connect their existing multi-use path network from Lakeshore Drive up to 89A, - \$3.5 Million

## **CYMPO Sign Replacement**

Recently advertised; construction will start in the fall to replace old signs on various roads in jurisdictions of the City of Prescott, Prescott Valley, Chino Valley, Dewey-Humboldt, and unincorporated Yavapai County, - \$1.2 Million

## ITEM 2: Director's Report — John S. Halikowski

The Director gave a brief snapshot on matters ADOT has been working on and what is coming up in August.

- Studies are continuing on the South Mountain public hearing comment process; I-11 Study, which Scott Omer will give in detail; and the Rail Study between Phoenix and Tucson, which the Department is narrowing down the alternatives.
- Arizona-Mexico Commission meeting was held in Phoenix. The Director hosted a panel with the Phoenix Chamber of Commerce. Topics were Border, Port and Freight, and Trade issues. Governors Brewer and Guillermo Padrés were present. It was an excellent Commission meeting.
- Travel to Mexico City to meet with transportation officials there to discuss transportation issues between the states of Sonora and Arizona; how we can improve border crossing time and transportation freight flows.
- Travel to freight conference in Washington DC with other states and the Federal Highway Administration to discuss freight issues affecting the states and specifically what we can do here from Arizona's perspective.
- Travel to Utah to meet with the Heavy Vehicle Electronic License Plate program (HELP). HELP runs the Pre-Pass system for electronic method of going through the ports. We are exploring how to improve technology and improve truck safety; better quantity through the ports and better revenue collections. The Department is also looking into the possibility of implementing an electronic pass system with the trucks between Arizona and Mexico.
- Travel to San Francisco to moderate a rail panel for the Western Association of State Highway and Transportation Officials on rail issues in the Southwest.
- Met with Transportation Board Member Deanna Beaver and Supervisor Clapperton last month to look at a number of issues the Department will be working on in that area.
- Travel to Yuma to attend a ribbon-cutting of the completion Avenue 3E with Mayor Krieger and local officials.
- Thank you to the ADOT staff. We had a member of our Grand Canyon Airport firefighting crew and a number of other staff who helped out at the recent Prescott-area fires.

## \*ITEM 3: Consent Agenda

A motion to approve and accept the Consent Agenda items as presented was made by Steve Christy and seconded by Deanna Beaver. In a voice vote, the motion carries.

## ITEM 4: Legislative Report—Kevin Biesty, Assistant Director of Government Relations

Kevin Biesty gave a very short report to the Board on current Federal and State legislative activities. Government Relations and the divisions are looking at what possible legislative changes are needed next session and what type of issues to address. On the Federal side, there is a new US Department of Transportation Secretary, Anthony Foxx, who is the former Mayor of Charlotte, North Carolina. Kevin reported that today former Arizona Governor Janet Napolitano is resigning her post as the United States Secretary of Homeland Security. Napolitano was named to head the University of California system.

## ITEM 5: Financial Report—Kristine Ward, Chief Financial Officer

Kristine stated the numbers are not in for June and the department is putting reports together before completing the fiscal year close. She stated HURF revenues came in just flat and will have a full report at the next Board meeting.

## <u>Transportation Infrastructure Finance and Innovation Act (TIFIA)</u>

Kristine gave a presentation on the TIFIA program. TIFIA was authorized by Congress in 1998. The purpose of the program was to assist state and local governments, as well as the private sector to some extent, on financing large-scale-complex projects by looking to pay for the financing of the projects with toll revenues or user-based revenues. The problems there with those projects and estimating those revenues were very difficult, particularly if they were brand new facilities. Estimating the traffic counts and the amount of revenues that they would receive from those tolls and the user-based revenues was very difficult. The problem that caused was the capital markets were reluctant come in and finance those projects. There was a concern the revenues might not manifest and, in some cases they did not, and there were defaults. The federal government came through and Congress provided more flexible financing mechanisms through TIFIA. TIFIA offers three different types of financing mechanisms: direct loan guarantees, loan guarantees, and a line of credit. Kristine emphasized these are all loans and they are not grants. Eligible projects that can utilize this financing mechanism are highway projects, transit projects, rail projects, basically all the types of projects that we can currently use on surface transportation funding from federal aid. Eligible recipients for these funds are not only the public, but the private sector, if they are working on eligible projects.

What MAP-21 did with TIFIA funding, is it increased it significantly. It gave budget authority in FY2013 of \$750 million and \$1 billion in FY 2014. Obligation authority is cash and it gave \$690 million in FY2013 and \$920 million available for TIFIA in FY2014. Those are the dollars available to loan. The lending capacity in FY2013 is \$6.9 billion and \$9.2 billion in FY2014, a ratio of ten to one. TIFIA's eligibility requirements and terms are the maximum term is 35 Years and repayment deferrals up to the maximum of 5 years and, again this is direct loans. For lines of credit, the maximum is 10 years. In terms of project total cost requirements, for large scale projects, the minimum project is \$50 million. For rural projects, the minimum project cost of \$25 million and for projects where the primary component is an intelligent transportation system, the minimum is lowered to \$15 million. In addition, TIFIA has a maximum participation in a project's total cost. For a direct loan, TIFIA participation will only loan up to 49% of the eligible project costs. In terms of a line of credit, TIFIA will only loan up to 33% of the eligible project costs. There is also a maximum federal involvement consideration with TIFIA loans. The federal involvement will only participate to a maximum amount of 80% on the total project. That maximum means that our federal aid, which the department is largely funded by, the predominant amount of our funding, comes from the feds. That aid combined with the TIFIA loan, can only be a maximum of 80% of the overall total project costs. Currently all TIFIA projects are direct loans. There are no lines of credit outstanding and no loan guarantees and no entities are using those facets of TIFIA. There are \$8.9 billion in approved direct loans and that represents projects totaling \$36.3 billion. The largest current project is in

a central Texas turnpike system. It is a \$3.3 billion project with a TIFIA loan associated of \$900 million. The smallest current project is in Colorado. It is a \$307 million project and the TIFIA loan amount of \$54 million. Kristine stated that the makeup of the projects is 73% are highway projects, 15% are transit, and 12% are intermodal. The feds will provide interest rates for TIFIA loans and as of July 10, 2013 are 3.65%.

The primary reason ADOT is not currently using TIFIA is the department does not have any projects that meet these criteria. Also, the department has maximized leveraging our present revenues and we do not have the money to pay loans back. Kristine stated that what has been built into the program, the department is currently going out and doing bonding for the present projects that are in the program. There is not a need to go through TIFIA because the department can secure comparable rates or below rates and are eligible through the financial markets. Kristine stated that the department is looking at every little financing mechanism at their disposal to finance more cheaply or more flexibly along the way. The department is constantly working at how it can to do things more cheaply financially.

## ITEM 6: Multimodal Planning Division Report—Scott Omer, Assistant Director, Multimodal Planning Division

Scott gave a presentation of the Intermountain West Corridor, the I-11 project. The background of this project is Congress through the MAP-21; it designates the I-11 from US 93 in the vicinity of Phoenix to Las Vegas as the future I-11. Scott showed a map that the department put out; it is the actual designated portion of future I-11. The department has not issued any other maps that show any other alternatives or alignments. There are other maps out there; however, they are not ADOT's. Also displayed in the presentation slide was an inset of the Congressional High Priority Corridors, where the designation came out of, inside MAP-21. The department has been working for about one year and has completed the first two phases. The department is working on the preliminary business case and the justification on the project. The department is moving towards feasibility, which is where all the alternatives are developed. The department has finished the vision summary, the initial PEL document, and completed the draft public involvement plan, and the draft corridor justification report is out and available for public comment, and the preliminary business case foundation is in draft and the department is looking at it internally and it will be out for public review later on this summer. This is a multi-level corridor. The priority corridor segment is in the center from Las Vegas to the metro-Phoenix area and then goes into much more detail as to what it should look like as it moves forward. The future connectivity segments are corridors that are north of Vegas and south of the Phoenix area. The department did not feel it to be appropriate in Arizona to choose an alternative without looking at a full course of alternatives and Las Vegas felt the same thing in Nevada. The department evaluates and looks at alternatives and alignments of where the corridor should be. It is done internally within ADOT and NDOT's perspective as well as the outreach to the stakeholders, MPOs, and COGs, and the general public of where the alignment should be. Scott stated the department recently received a letter from the county and they had sent in an alignment. This is one of the many alternatives as the department moves forward with the development of the specific alignments. The department considers that with all the other alternatives and evaluates those alternatives to start narrowing down, and eliminating the ones that do not work. The process is a much more detailed and refined evaluation of the alignments and eventually, the department will have identified the specific alignment or a couple of alignments that it could take into the final Environmental Quality Regulations (ECR) or National Environmental Policy Act (NEPA) process. There are multiple stakeholders meetings that have been set up for the next year. The department meets with stakeholders individually and in large groups from Nevada and south to the Phoenix and Tucson regions. Public involvement is invited. The information is on the website, I-11 Study. The schedule of the upcoming stakeholder partner meetings is below. The department has received a lot of publicity about the project. This week a group of economists met about the business case. Director Halikowski and Mike Kies were at the meeting. This is not just the

transportation department talking about the economic side of the house. These were a group of independent economists that were looking at what the project should be in the future.

July 16 – 22	Geographic Stakeholder Partner meetings	Purpose and Need elements, evaluation criteria
August 2013	Geographic Stakeholder Partner meetings	Consider all reasonable alternative corridor alignments
October 2013	Geographic Stakeholder Partner meetings	Initial alignment screening to narrow the field
December 2013	Geographic Stakeholder Partner meetings	Detailed alignment screening and recommendations
February 2014	Joint Stakeholder Partner meeting	Review recommendations for all segments
April 2014	Joint Stakeholder Partner meeting	Considerations for Implementation Plan
June 2014	2 Public Meetings	Draft Corridor Concept Report and Business Case Foundation

## \*ITEM 7: Priority Planning Advisory Committee (PPAC)—Scott Omer, Assistant Director, Multimodal Planning Division

## Airports – \*Item 7a

A motion to accept and approve Airports Item 7a as presented was made by Steve Christy and seconded by Kelly Anderson. In a voice vote, the motion carries.

## Project Modifications: \*Items 7b, 7c, and 7d

A motion to accept and approve Project Modifications Items 7b, 7c, and 7d as presented was made by Steve Christy and seconded by Bill Cuthbertson. In a voice vote, the motion carries.

## New Projects: \*Item 7e

A motion to accept and approve New Projects Item 7e as presented was made by Steve Christy and seconded by Deanna Beaver. In a voice vote, the motion carries.

## ITEM 8: State Engineer's Report—Rob Samour, Senior State Engineer Operations

Rob reported the Status of Projects under Construction Report for June 2013 shows 105 projects under construction valued at \$1.038 billion. 16 projects were finalized in June valued at \$135.8 million. Fiscal year to date we have closed 257 projects. Rob pointed out that this time last year, 130 projects were closed out for fiscal 2012. For fiscal 2013, the department made a concerted effort to catch up and get those projects closed. 257 projects is just 3 projects short of doubling the number for fiscal 2012. Jennifer reported to the Board in January, the half-way point, the great effort the staff took, i.e., office managers, engineers, and field reports. This was a real good accomplishment. The department hopes to continue that progress and make sure that our projects are being closed out in a timely manner.

## Update on the US 89 and US 89T

Rob gave an update on US 89; the geotechnical report is in and does make recommendations on how to restore mobility in that area. A number of alternatives were looked at including, abandoning the alignment, a new alignment in the location that it is currently at, and a new alignment away from the Echo Cliffs. The geotechnical report recommends a gravity buttress at the base of the slope. The rock to build that buttress will come from the upslope region of the mountain. The road would be reconstructed approximately 60 feet further east to get out of the initial slip plane. The gravity buttress would help reduce the problem of any future movement because the slip plane appears to be fairly deep in the

location of the road, but it does daylight out about 800 feet west of the slope. By building a gravity buttress in that area, the probability of additional movement will be lessened. Since they started measuring, there has not been any additional movement. \$40 million is our current estimate for the US 89 repairs. There are right-of-way considerations because the buttress is approximately 100 feet off the center line of the road. So there will be an easement most likely negotiated with the Navajo Nation. There will be construction time on top of that. There are environmental challenges because we are proposing to acquire the fill material for the buttress from the rock slope above. The benefit of taking that rock from up above is that it will lessen the probability of future rockfall. This will be a safety improvement and a maintenance enhancement. There are cultural considerations when removing rock from that mountain, there could be biological, and other environmental considerations. The US 89 and the 89T project complement each other. One was done immediately and the other one will be the long-term solution. The US 89 slope failure location really serviced the communities of Bitter Springs and Marble Canyon. The alternate route that is being paved does restore mobility for that northern movement from Flagstaff up to Page. It is still somewhat of a burden to Bitter Springs and Marble Canyon.

The Navajo Route 20 (N20) project that was approved by the Board was to restore central traffic and mobility to the area. The ultimate project could take up to one and a half years or more. The US 89T that was approved by the Board is moving very quickly as of today, we are approaching 12 miles of the 27. By mid next week, we will be halfway done of the paved portion of that project. The project does consist of paving 27 miles of roadway, installing cattle guards, fencing, and signing and striping but the asphalt portion and the base of material is moving quite rapidly and the department hopes to have the pavement formed by mid-August. The cattle guards, fencing, and signing and striping will fall in behind. The team is doing a really good job of keeping on schedule.

## ITEM 9: Construction Contracts—Rob Samour, Senior State Engineer Operations

\*ITEM 9a: BIDS OPENED: June 7, 2013 Page 114

HIGHWAY: CITY OF PEORIA
SECTION: Various
COUNTY: Maricopa
ROUTE NO.: N/A

FUNDING: 100% Federal

PROJECT: HSIP-PEO-0(213)T 0000 MA PEO SH50101C

LOW BIDDER: TLL Electric, Inc. LOW BID AMOUNT: \$ 65,165.05 STATE ESTIMATE: \$ 84,985.00 \$ UNDER ESTIMATE: \$ 19,819.95 % UNDER ESTMATE: 23.3% PROJECT DBE GOAL: 2.13% BIDDER COMMITMENT: 2.76% NO. BIDDERS:

RECOMMENDATION: AWARD

The project is located in Maricopa County, City of Peoria at nine different locations. The work includes upgrading the vehicular and pedestrian signal heads, poles, and push-buttons.

A motion to accept and approve Staff's recommendation and award Item 9a contract to TLL Electric, LLC was made by Steve Christy and seconded by Kelly Anderson. In a voice vote, the motion carries.

\*ITEM 9b: BIDS OPENED: June 21, 2013 Page 117

HIGHWAY: GLOBE - LORDSBURG HIGHWAY (SR 70)

SECTION: Haekel Road to US 191

COUNTY: Graham ROUTE NO.: US 70

PROJECT: STP-070-B(202)T 070 GH 347 H853801C FUNDING: 94% Federal 6% State

LOW BIDDER: Southwest Slurry Seal, Inc.
LOW BID AMOUNT: \$ 301,441.35

STATE ESTIMATE: \$ 259,136.10

\$ OVER ESTIMATE: \$ 42,305.25

% OVER ESTMATE: 16.3%

PROJECT DBE GOAL: 2.49%

BIDDER COMMITMENT: 4.46%

NO. BIDDERS: 2

RECOMMENDATION: AWARD

The proposed work is located in Graham County on US 70, approximately 5 miles east of Safford. The project beings at milepost 347 and extends easterly to milepost 350. The works consists of applying microsurfacing o the existing roadway surface and replacing the pavement markings.

A motion to accept and approve Staff's recommendation and award Item 9b contract to Southwest Slurry Seal, LLC was made by Steve Christy and seconded by Bill Cuthbertson. In a voice vote, the motion carries.

## **ITEM 10: Suggestions**

None at this time.

## **Adjournment**

A motion to adjourn was made by Steve Christy and seconded by Deanna Beaver. In a voice vote, the motion carries.

Meeting adjourned 10:10 A.M. MST

Victor Flores, Chairman	
State Transportation Board	

John S. Halikowski, Director

Arizona Department of Transportation

### **MINUTES**

## SPECIAL TELEPHONIC MEETING OF THE STATE TRANSPORTATION BOARD

## 8:30 a.m., Thursday, August 15, 2013 Arizona Department of Transportation Administration Building Executive Conference Room 141 206 S. 17th Avenue Phoenix, Arizona 85007

## **Roll call by Board Secretary Lila Trimmer**

**In attendance:** Victor Flores, Kelly Anderson (telephone), William Cuthbertson (telephone), Steve Christy (telephone-called in at 8:45 a.m.), Deanna Beaver (telephone), and Joe La Rue (telephone)

**Absent:** Hank Rogers

Call to the Audience No one at this time.

## \*ITEM 1: Consent Agenda

\*ITEM 1a: BIDS OPENED: July 19, 2013 Page 18

HIGHWAY: HOLBROOK-LUPTON HWY I-40 SECTION: HOLBROOK-SUN VALLEY

COUNTY: NAVAJO ROUTE NO.: I-40

PROJ#: IM-040-D(219)T TRACS#: 040 NA 290 H813101C FUNDING: 94% FEDS 6% STATE

LOW BIDDER: HATCH CONSTRUCTION & PAVING, INC.

LOW BID AMOUNT: \$ 6,699,748.00
STATE ESTIMATE: \$ 7,266,719.00
\$ UNDER ESTIMATE: \$ 566,971.00
% UNDER ESTIMATE: 7.8%
NO. OF BIDDERS: 6
PROJECT DBE GOAL: 2.42%
BIDDER COMMITMENT: 2.86%

RECOMMENDATION: AWARD

The proposed work is located in Navajo County on I-40. The project begins at MP 290.30 and ends at MP 297.00 on eastbound and westbound directions. The project consists of Milling and replacing AC from travel and passing lanes, EB and WB plus AC overlay at specified locations and full width AR-ACFC. The work includes shoulder build-up, removal of Guardrails, and other related work.

\*ITEM 1b: BIDS OPENED: July 19, 2013 Page 22

HIGHWAY: FLAGSTAFF-HOLBROOK HWY I-40

SECTION: MANILA WASH BRIDGE STR #851, 852,2080

COUNTY: NAVAJO

ROUTE NO.: I-40

PROJ# : BR-040-D(222)T
TRACS#: 040 NA 271 H837201C
FUNDING: 94% FEDS 6% STATE
LOW BIDDER: K.A.Z. CONSTRUCTION, INC.
LOW BID AMOUNT: \$ 345,000.00

 STATE ESTIMATE:
 \$ 370,137.20

 \$ UNDER ESTIMATE:
 \$ 25,137.20

 % UNDER ESTIMATE:
 6.8%

 NO. OF BIDDERS:
 9

 PROJECT DBE GOAL:
 5.06%

 BIDDER COMMITMENT:
 75.65%

RECOMMENDATION: AWARD

The proposed scour retrofit project is located on I-40 in Navajo County, west of Joseph City, at Milepost 271.48. The scour work will be performed on the Manila Wash Bridge. The work consists of constructing concrete floors

underneath the west-bound (Str. #851), east-bound (Str. #852) and frontage road (Str. #2080) bridges, placing shotcrete and other related work.

*ITEM 1c:						Page 27
BIDS OPENED:	July 26, 2013					
LOCATION:	GLOBE	FLAGSTAFF	SEDONA	APACHE COUNTY	PAYSON	COTTON-WOOD
COUNTY:	GILA	COCONINO	COCONINO	APACHE	GILA	YAVAPAI
PROJ#: HSIP	GLB-0(203)T	FLA-0(204)T	SED-0(200)T	AAP-0(201)T	PAY-0(204)T	CWD-0(202)T
TRACS#:	SH49401C	SH50301C	SH55501C	SH56401C	SH58001C	SH58701C
FUNDING:			10	00% FEDS		
LOW BIDDER:			SUNLINE C	ONTRACTING, LLC		
LOW BID AMOUNT:	\$ 627,685.93					
STATE ESTIMATE:	\$ 571,634.91					
\$ OVER ESTIMATE:	\$ 56,051.02					
% OVER ESTIMATE:	9.8%					
NO. OF BIDDERS:	2					
PROJECT DBE GOAL:	0.97%					
BIDDER COMMITMENT:	4.86%					
RECOMMENDATION: A	AWARD					

The proposed striping and signing projects are located in Gila County, Coconino County, Apache County, and Yavapai County in various locations. The work consists of upgrading striping in the City of Globe, City of Flagstaff, Apache County, Town of Payson and City of Cottonwood and upgrading signing in the City of Sedona and other related work.

*ITEM 1d:	BIDS OPENED:	July 26, 2013		Page 31
	HIGHWAY:	FORT GRANT - BONITA - U	S 191 HWY	
	SECTION:	US 191 TO BONITA		
	COUNTY:	GRAHAM		
	ROUTE NO.:	SR 266		
	PROJ#:	STP-266-A(200)T		
	TRACS#:	266 GH 104 H862101C		
	FUNDING:	94% FEDS 6% STATE		
	LOW BIDDER:	SOUTHERN ARIZONA PAVI	NG & CONSTRUCTION, CO.	
	LOW BID AMOUNT:	\$94,410.00		
	STATE ESTIMATE:	\$761,934.00		
	\$ UNDER ESTIMATE:	\$ 67,524.00		
	% UNDER ESTIMATE:	8.9%		
	NO. OF BIDDERS:	5		
	PROJECT DBE GOAL:	None		
	BIDDER COMMITMENT:	NA		
	RECOMMENDATION:	AWARD		

The proposed Double Application Chip Seal project is located in Graham County on State Route 266 from MP 104.60 to MP 123.78. The work consists of a double application chip seal, pavement markings and other related work.

*ITEM 1e:	SECTION:	MAG REGIONWIDE SYST VARIOUS LOCATIONS	Page 34
	COUNTY:	MARICOPA	
	ROUTE NO.:	888	
	PROJ# :	NH-888-A(215)T	
	TRACS#:	888 MA 000 H813801C	
	FUNDING:	94% FEDS 6% STATE	
	LOW BIDDER:	SDB, INC.	
	LOW BID AMOUNT:	\$ 1,210,900.00	
	STATE ESTIMATE:	\$ 1,197,550.00	
	\$ OVER ESTIMATE:	\$ 13,350.00	
	% OVER ESTIMATE:	1.1%	
	NO. OF BIDDERS:	7	
	PROJECT DBE GOAL:	0.85%	
	BIDDER COMMITMENT:	1.53%	
	RECOMMENDATION:	AWARD	

The proposed work is located in Maricopa County within the Phoenix Urbanized area on routes SR 101, and I-17. The work consists of up-grading storm water pump stations by constructing various improvements at five different locations.

A motion to approve and accept the Consent Agenda Items 1a through 1e as presented was made by Joe La Rue and seconded by Deanna Beaver. In a voice vote, the motion carries.

## \*ITEM 2: Construction Contracts—Jennifer Toth, Deputy Director of Transportation/State Engineer

## \*ITEM 2a: ENRENBERG-PHX HWY I-10 PROJECT

The proposed Landscape and Irrigation project is located in Maricopa County, within the City of Avondale on Interstate 10. The proposed work begins at Dysart Road, MP 129.70 and continues east to SR 101 Loop, MP 133.68. The proposed work consists of landscaping, irrigation, landform graphics, seeding, granite mulch, tree removals and other related items of work.

\*ITEM 2a: BIDS OPENED: July 19, 2013 Page 38

HIGHWAY: ENRENBERG-PHX HWY I-10 SECTION: DYSART RD TO SR 101L

COUNTY: MARICOPA
ROUTE NO.: I-10
PROJ#: 010-B-NFA

TRACS#: 010 MA 129 H847801C

FUNDING: 100% STATE

 LOW BIDDER
 SECOND BIDDER

 M. ANDERSON CONSTRUCTION CORP.
 VALLEY CREST LANDSCAPE DEVELOPMENT, INC.

AWARD

LOW BID AMOUNT: \$ 3,249,038.85 \$ 3,386,764.00

STATE ESTIMATE: \$ 2,866,520.00 \$ 2,866,520.00

\$ OVER ESTIMATE: \$ 382,518.85 \$ 520,244.00

% OVER ESTIMATE: 13.3% 18.1%

NO. OF BIDDERS: 5 5 5

PROJECT DBE GOAL: None None

BIDDER COMMITMENT: NA NA

Jennifer stated that in its bid proposal, M. Anderson Construction Corporation acknowledged receipt of Addendum No. 3 for the project but failed to comply with the instructions of that Addendum to replace page 4 of the bid schedule. Because Anderson failed to use the proper bid schedule, its bid must be rejected by the Department. The Department recommends rejection of the bid of M. Anderson Construction Corp. and award to Valley Crest Landscape Development, Inc.

## Discussion

**Chairman Flores** commented that in the past by this point, there were protests and lawyers and asked Jennifer if there had been any action based on the notice to Anderson Construction that their bid is going to be rejected.

**Jennifer Toth** replied that is correct; no protests.

RECOMMENDATION: REJECT

Board Member Joe La Rue asked if Anderson Construction has been used in the past.

**Floyd Roehrich** answered that Anderson Construction has been with ADOT for a number of years. They have been awarded projects in the past. Anderson Construction has complied before and this could have been an oversight on their behalf. Anderson Construction understands the process and specifications.

**Board Member Deanna Beaver** requested to incorporate the Comments Section for Item 2a. into the Meeting Minutes for a more transparent explanation.

## **Item 2a: Comments:**

In its bid proposal, M. Anderson Construction Corp. (Anderson) acknowledged receipt of Addendum No.3 for the project but failed to comply with the instructions of that Addendum to replace page 4

of the bid schedule with a revised page. Section 102.10 (B)(1) of the Specifications states in part:

(B) Proposals will be considered irregular and will be rejected ... (1) If the ... bidding schedule is on a form other than that furnished by the Department.

Because Anderson failed to use the proper bid schedule, its bid was not on the form furnished by the Department and must be rejected. A letter to this effect was faxed to all bidders on July 19, 2013.

On July 26, 2013, Anderson submitted a letter protesting rejection of its bid. Section 103.10 of the Specifications states in part:

... The protest must include facts supporting the protest, any pertinent contractual provisions, law, rules or regulations, and other legal authorities supporting the protest...

Anderson's letter contains no facts or other information to support its protest. It therefore does not comply with the requirements of 103.10 and must be rejected. A letter to this effect was faxed to all bidders on August 2, 2013. The Department recommends rejection of the bid of M. Anderson Construction Corp. and award to Valley Crest Landscape Development, Inc. as the lowest responsible and responsive bid.

A motion to accept and approve Staff's recommendation to reject M. Anderson Construction Corporation and award Item 2a contract to Valley Crest Landscape Development, Inc. as presented was made by Deanna Beaver and seconded by Kelly Anderson. In a voice vote, the motion carries.

## \*ITEM 2b: CASA GRANDE-TUCSON HWY (I-10) PROJECT

The proposed work is located in Pinal County on Interstate 10 between milepost 210.9 and 213.0, east of SR 87. The work consists of furnishing and applying seed and other related miscellaneous work.

\*ITEM 2b: BIDS OPENED: July 26, 2013 Page 42

HIGHWAY: CASA GRANDE-TUCSON HWY (I-10)

SECTION: I-10 TO SR 87 COUNTY: PINAL ROUTE NO.: I-10

PROJ#: AC-IM-STP-NH-TCSP-010-D(205)T

TRACS#: 010 PN 210 H769602C FUNDING: 94% FEDS 6% STATE

LOW BIDDER: RECON INC.

LOW BID AMOUNT: \$ 265,699.00

STATE ESTIMATE: \$ 332,500.00

\$ UNDER ESTIMATE: \$ 66,801.00

% UNDER ESTIMATE: 20.1%

NO. OF BIDDERS: 3

PROJECT DBE GOAL: None

BIDDER COMMITMENT: NA

RECOMMENDATION: AWARD

Jennifer stated that the State's estimate for the seeding item was based on advice received from local desert vegetation experts during project development. The low bidder is a specialized contractor in hydro-seeding work and likely used a more cost-competitive seeding supplier. The low bid is considered to be within the acceptable range and we recommend award to Recon.

A motion to accept and approve Staff's recommendation and award Item 2b contract to Recon Inc. as presented was made by Deanna Beaver and seconded by Joe La Rue. In a voice vote, the motion carries.

## \*ITEM 2c: ALAMO DAM PROPECT

The proposed project is located in La Paz County, on Alamo Dam Road, about 9 miles north of the town of Wenden on US 60, beginning at Milepost 9.0 and extending north along Alamo Dam Road to Milepost 10.3. The proposed work includes constructing new guardrail and other related items.

\*ITEM 2c: BIDS OPENED: July 19, 2013 Page 45

HIGHWAY: ALAMO DAM RD

SECTION: ALAMO DAM RD MP 9.0 TO 10.3

COUNTY: LA PAZ

PROJ#: HRRRP-LLA-0(205)T TRACS#: 0000 LA SS96201C

FUNDING: 100% FEDS

LOW BIDDER: COMBS CONSTRUCTION COMPANY, INC.

LOW BID AMOUNT: \$501,501.50
STATE ESTIMATE: \$352,807.50
\$ OVER ESTIMATE: \$148,694.00
% OVER ESTIMATE: 42.1%
NO. OF BIDDERS: 3
PROJECT DBE GOAL: 6.93%
BIDDER COMMITMENT: 37.68%
RECOMMENDATION: AWARD

Jennifer stated that the State underestimated by more than twice the amount of time it would take to complete clearing and grubbing and roadway excavation, and then also factoring in the remoteness of the project, underestimated the cost to mobilize. It appears that a reasonable bid has been submitted; we therefore, recommend award of the contract to Combs Construction.

## Discussion

**Board Member Deanna Beaver** stated that on Item 2c, there were justification notes that were included in the Transportation Board Agenda. Because there were three bidders, she asked for identification of the justification notes. So, it would be available for the public.

Chairman Flores answered that no, not on this one. This project was underestimated by the State.

**Floyd Roehrich** stated the Department keeps the bid records statutorily 5-10 years. There is a record of the bid process as well as the Board's action for a number of years.

A motion to accept and approve Staff's recommendation and award Item 2c contract to Combs Construction Company, Inc. as presented was made by Steve Christy and seconded by Bill Cuthbertson. In a voice vote, the motion carries.

## \*ITEM 2d: SR 89 - WHITE SPAR RD PROJECT

The proposed work is located in Yavapai County within the City of Prescott on SR 89. The work consists of widening White Spar Road to accommodate a center left turn lane and bike lanes in each direction.

\*ITEM 2d: BIDS OPENED: July 19, 2013 Page 48

HIGHWAY: WICKENBURG-PRESCOTT HWY SR 89

SECTION: WHITE SPAR RD COUNTY: YAVAPAI

ROUTE NO.: SR 89

PROJ#: EB-TEA-STP-089-A(201)T

TRACS#: 089 YV 309 H755301C FUNDING: 94% FEDS 6% STATE

LOW BIDDER: FANN CONTRACTING, INC

LOW BID AMOUNT: \$ 3,422,586.05 STATE ESTIMATE: \$ 2,739,355.65 \$ OVER ESTIMATE: \$ 683,230.40 % OVER ESTIMATE: 24.9% NO. OF BIDDERS: 4 PROJECT DBE GOAL: 3.56% BIDDER COMMITMENT: 11.41%

RECOMMENDATION: AWARD

Jennifer stated that a major portion of the roadway excavation item is rock excavation and it also included a potential for using expansive grouting, if needed. That is included in the roadway excavation item. The Department's estimate for roadway excavation however, inadvertently left out the cost of the expansive grout. The Department overestimated the production rate for the retaining walls thus underestimating the costs of the retaining walls. Based on that analysis of the bids, it appears that the low bidder submitted a reasonable bid for the work and it is recommended that the contract be awarded to Fann Contracting.

## **Discussion**

**Board Member Joe La Rue** commented that he understands what Deanna is saying and he agrees with her about adding more information with these projects that are so large over the estimate. While the data is buried in these documents, the public that scans the minutes and does quick updates most likely do not get back into these documents, therefore, by incorporating a few bullet points in the meeting minutes, especially of these projects that are so much over the estimate. It is a good move and helps with some transparency throughout the system.

**Jennifer Toth** stated that she also provides her comments so they can be incorporated into the Board Meeting Minutes.

A motion to accept and approve Staff's recommendation and award Item 2d contract to Fann Contracting, Inc. as presented was made by Steve Christy and seconded by Deanna Beaver. In a voice vote, the motion carries.

## \*ITEM 3: Priority Planning Advisory Committee (PPAC)—Jennifer Toth, Deputy Director of Transportation/State Engineer

## Project Modifications: \*Items 3a, 3b, 3c, 3d, and 3e

\*ITEM 3a: JUSTIFICATION: Funds are for the continued funding of the Kingman District BLM Resource Support position under the terms and conditions of JPA 11-119. The current JPA is set up for three years, expiring September 8th, 2014. Funding needs are evaluated on an annual basis.

\*ITEM 3a: COUNTY: Mohave Page 51

DISTRICT: Kingman SCHEDULE: FY 2014

SECTION: BLM Resource Support

TYPE OF WORK: BLM Technical Support for ADOT

PROGRAM AMOUNT: \$ 60,000
PROJECT MANAGER: Larry Doescher
PROJECT: M509601X

JPA: 11-119 with the Bureau of Land Management (BLM)

Increase the project by \$60,000 to \$120,000 in the Highway Construction

Program. Funds are available from the FY 2014 Federal Agency Support

REQUESTED ACTION: Fund #76514.

NEW PROGRAM AMOUNT: \$ 120,000

\*ITEM 3b: JUSTIFICATION: Additional money is for ADOT Review Fees. This state Transportation Enhancement project was awarded in 2009 (Round 17) and subsequently approved by the State Transportation Board in 2009. This project consists of landscape/irrigation installation along with decorative gabion walls along both sides of SR95 from Mulberry Avenue to 1801 Highway 95. Only \$5k of ADOT review fees were previously included as part of the funding obligation.

\*ITEM 3b: ROUTE NO: SR 95 @ MP 181.9 Page 53

COUNTY: Mohave DISTRICT: Kingman SCHEDULE: FY 2014

SECTION: Lake Havasu City Landscape, Phase II TYPE OF WORK: Design of Landscape Enhancements

ADVERTISEMENT DATE: 11/01/2013
PROGRAM AMOUNT: \$ 132,000
PROJECT MANAGER: Gregory Johnson

PROJECT: H801801D

JPA: 10-156 with City of Lake Havasu City

REQUESTED ACTION: Increase the design by \$38,000 to \$170,000 in the Highway Construction

Program. Funds are available from the FY 2014 Transportation Alternatives

Fund #71614.

NEW PROGRAM AMOUNT: \$170,000

\*ITEM 3c: JUSTIFICATION: Funds are needed for Preconstruction services of the CMAR project. When the project was originally established it was not an Alternative Delivery project therefore preconstruction services funding was not included in the 01D subphase.

\*ITEM 3c: ROUTE NO: US 95 @ MP 0.0 Page 55

COUNTY: Yuma
DISTRICT: Yuma
SCHEDULE: FY 2014

SECTION: International Border - Juan Sanchez Blvd

TYPE OF WORK: Preconstruction Services

PROGRAM AMOUNT: \$ 1,823,000
PROJECT MANAGER: Isabell Garcia

PROJECT: H800301D

JPA: 12-008 with Yuma County and 11-111 City of San Luis

Increase the design project by \$325,000 to \$2,148,000 in the Highway Construction Program. **Funds are available from the FY 2014 Statewide** 

REQUESTED ACTION: Contingency Fund #72314.

NEW PROGRAM AMOUNT: \$ 2,148,000

\*ITEM 3d: JUSTIFICATION: Additional funds needed for utility relocations reimbursement (utilities with prior rights).

\*ITEM 3d: ROUTE NO: SR 89A @ MP 399.0 Page 58

COUNTY: Coconino DISTRICT: Flagstaff SCHEDULE: FY 2014

SECTION: J.W. Powell Blvd

TYPE OF WORK: Design Intersection Improvements

ADVERTISEMENT DATE: 10/01/2013 PROGRAM AMOUNT: \$ 3,113,000

PROJECT MANAGER: Aszita Mansor

PROJECT: H413403D. Item # 26613

Increase the design project by \$1,095,000 to \$4,208,000 in the Highway

Construction Program. Funds are available from the FY 2014 Statewide

REQUESTED ACTION: Contingency Fund #72314.

**NEW PROGRAM AMOUNT:** \$ 4,208,000

\*ITEM 3e: JUSTIFICATION: The need for additional funds for construction is due to quantity increases and unit price updates for several items of work at the Final PS&E stage as well as the inclusion of the ICAP. The project was included in FY10 of the FY 2006-2010 Program for \$5M but was not fully developed. It was updated in the FY 2007-2011 Program for \$6.25M and moved to FY11. No subsequent adjustments have been made to the program amount. The project was included in the Five-Year Program prior to the implementation of ICAP. The program amount was never updated to include ICAP.

\*ITEM 3e: ROUTE NO: SR 89A @ MP 399.0 Page 60

> COUNTY: Coconino DISTRICT: Flagstaff SCHEDULE: FY 2014

SECTION: J.W. Powell Blvd

TYPE OF WORK: Intersection Improvements

ADVERTISEMENT DATE: 10/01/2013 PROGRAM AMOUNT: \$ 6,250,000 PROJECT MANAGER: Aszita Mansor

PROJECT: H413401C, Item # 10810

Increase the construction project by \$1,035,000 to \$7,285,000 in the Highway Construction Program. Funds are available from the FY 2014

REQUESTED ACTION: Statewide Contingency Fund #72314.

**NEW PROGRAM AMOUNT:** \$ 7,285,000

## Discussion

**Board Member Deanna Beaver** asked to include the PRB's with the Meeting Minutes (see attached).

A motion to accept and approve Project Modifications Items 3a, 3b, 3c, 3d, and 3e as presented was made by Deanna Beaver and seconded by Joe La Rue. In a voice vote, the motion carries.

## New Projects: \*Items 3f, and 3g

\*ITEM 3f: JUSTIFICATION: This project is needed to improve traffic operations and pavement conditions at this traffic interchange. Existing roadway and ramp intersections are not conducive to heavy truck traffic. Existing pavement is in very poor condition and is in need of rehabilitation. Funding is being contributed in the amount of \$58,468 to the project from private entity through JPA 2011-070, which is expected to be executed 07/31/2013.

\*ITEM 3f: ROUTE NO: I-10 @ MP 1.0 Page 62

> COUNTY: La Paz DISTRICT: Yuma

SCHEDULE: New Project Request

SECTION: At Poston Road in Ehrenberg

TYPE OF WORK: Construct Roundabout and Pavement Preservation

ADVERTISEMENT DATE: 09/16/2013 PROGRAM AMOUNT: New Project PROJECT MANAGER: Isabell Garcia PROJECT: H800801C

JPA: 11-070 with the Pilot Corporation

Establish a new construction project for \$3,910,000 in the Highway

REQUESTED ACTION: Construction Program. Funds are available from the following sources.

FY 2014 District Minor Fund #73314 \$ 3,452,000

FY 2014 Pavement Preservation Fund #72514	\$ 400,000
JPA 11-070 with the Pilot Corporation	\$ 58,000
NEW PROGRAM AMOUNT:	\$ 3,910,000

\*ITEM 3g: JUSTIFICATION: The existing pavement surface is experiencing cracking. Sealing the cracks will extend life of the pavement by preventing water from intruding into the pavement base material and causing the base material to become weakened under heavy truck traffic. ICAP included in funding request amount. This project is planned to use \$30,000 SHRP2 Incentive Grant Funds. Funds need to be obligated/authorized by FHWA by September 26, 2013. MAG TIP #DOT14-412.

\*ITEM 3g: ROUTE NO: I-8 @ MP 141.1 Page 64

COUNTY: Maricopa DISTRICT: Yuma

SCHEDULE: New Project Request

SECTION: Freeman to Maricopa - Pinal County Line

TYPE OF WORK: Pavement Preservation

ADVERTISEMENT DATE: 09/02/2014
PROGRAM AMOUNT: New Project
PROJECT MANAGER: Kevin Robertson

PROJECT: H856701C

Establish a new pavement preservation project for \$305,000 in the Highway Construction Program. **Funds are available from following** 

REQUESTED ACTION: sources. MAG TIP identified this project as DOT 14-412.

FY 2014 Minor and Preventative Pavement Preservation Fund #72814 \$ 275,000
FY 2014 SHRP2 (Strategic Highway Research Program 2) Grant \$ 30,000
NEW PROGRAM AMOUNT: \$ 305,000

## **Discussion**

**Board Member Deanna Beaver** asked about Item 3f, the roundabout in La Paz County, and is ADOT communicating with the government agencies in La Paz County. Deanna stated that she had received a telephone call from La Paz County Board of Supervisors Holly Irwin and wanted to verify that everyone was on board with this project. Deanna Beaver stated that Supervisor Irwin had some concerns with regards specifically the trucks and that highway goes through Parker Valley, which is all agriculture and that roundabout would affect big trucks.

Jennifer Toth confirmed that the Department coordinates with all the stakeholders, and agency and public coordination. There has been much discussion in relation to the trucks. Jennifer provided some background information. With the existing roadway and ramp intersections, at this time are not conducive to the heavy truck traffic and by incorporating the roundabout and the design specifically of the roundabout will facilitate that truck movement much easier than the existing configuration. The Department will follow up and contact Ms. Irwin.

**Dallas Hammit** stated that this project is at Poston TI (traffic interchange) and is on the south side as you drive into the truck stop. The Department has worked with the truck stop and in fact, the truck stop is contributing funds into the project. Again it is on the south side of the interchange.

A motion to accept and approve New Projects Item 3f and Item 3g as presented was made by Deanna Beaver and seconded by Kelly Anderson. In a voice vote, the motion carries.

#### <u>Adjournment</u>

A motion to adjourn was made by Steve Christy and seconded by Deanna Beaver. In a voice vote, the motion carries.

Meeting adjourned 08:50 A.M. MST

\(\frac{1}{2}\)

Victor Flores, Chairman State Transportation Board

Floyd P. Roehrich, Jr., Deputy Director for Policy Arizona Department of Transportation

Attachment



#### ARIZONA DEPARTMENT OF TRANSPORTATION INTERMODAL TRANSPORTATION DIVISION WEB PRB REQUEST FORM (version 3.0)

1. PRB MEETING DATE:07/02/2013

2. Phone Teleconference?No Video Teleconference?No At Phone #:

#### **GENERAL INFORMATION**

4. Project Manager / Presenter Information: 3. Form Date:

07/09/2013 Larry Doescher (602) 712-7551 5. Form Created By:

Larry Doescher

205 S 17th Ave, 295 E, 614E 9235 Proj Mgmt Grp-Const Chrgs

#### PROJECT INFORMATION

6. Project Location / Name:

7. Type of Work:

**BLM Technical Support for ADOT** 

**BLM Resource Support** 

8. CPS Id:

9. District:

10. Route: **11. County:**  13. TRACS #:

14. Len (mi.):

15. Fed ID #: M999-M(076)Z

Kingman

12. Beg MP:

M509601X

#### PROJECT REQUEST SUMMARY

17. Original Program Item # (Current 5 Yr Program):

18. Current Approved Program Budget (in \$000): 18a. (+/-) Program Budget Request (in \$000):

18b. Total Program Budget After Request (in \$000):

60

120

19. Currently Approved Budget Funding List:

19a. New / Budget Change Request Funding List:

Amount (in \$000):

Fund Item #:

OTHR13

Amount (in \$000):

Fund Item #: 76514

Comments:

Details: FY:0-.-.

Comments:

Details:

FY:2014-FEDERAL AGENCY SUPPORT-Resource Agency

Supplemental Support

I certify that I have verified AND received approval for ALL of the new Funding Sources listed above.

20. JPA #s:

ALL of the JPA(s) been signed?

Yes

ADOT will advertise this project?

Nο

21. Current Fiscal Year:

**CURRENTLY APPROVED SCHEDULE** 

**CHANGE REQUEST / NEW PROJECT SCHEDULE** 21a. Request Fiscal Year to:

22a. Request Bid Pkg Ready Date to:

22. Current Bid Pkg Ready Date:

23. Current Bid Adv Date:

23a. Request Bid Adv Date to:

#### **ADDITIONAL DETAILS**

24a. Scope Changed?No	24c. Work Type Changed?No
24b. Project Name/Location Changed?No	24d. What is the current Stage? N/A
Have ENVIRONMENTAL Clearance?NA	Have MATERIALS Memo?NA
Have U&RR Clearance?NA	Have C&S Approval?NA
Have R/W Clearance?NA	Have CUSTOMIZED Schedule?NA
Scoping Document Completed?NA	

#### 25. DESCRIPTION OF REQUEST:

Increase budget.

#### 26. JUSTIFICATION:

Funds are for the continued funding of the Kingman District BLM Resource Support position under the terms and conditions of JPA 11-119. The current JPA is set up for a three years, expiring September 8th, 2014. Funding needs are evaluated on an annual basis.

#### 27. CONCERNS OF THE PROJECT TEAM REGARDING THE REQUEST:

#### **28. OTHER ALTERNATIVES:**

#### REQUESTED ACTIONS:

Request to be in PPAC Agenda for 7/24/2013.

#### APPROVED/RECOMMENDED ACTIONS:

Item(s) Approved. Subject to PPAC Approval.





### ARIZONA DEPARTMENT OF TRANSPORTATION INTERMODAL TRANSPORTATION DIVISION

WEB PRB REQUEST FORM (version 3.0)

1. PRB MEETING DATE:07/02/2013

2. Phone Teleconference?No

At Phone #: Video Teleconference?No

Click here to view all previous PRB Actions for this project

**GENERAL INFORMATION** 

4. Project Manager / Presenter Information: 3. Form Date:

07/05/2013 Gregory Johnson (602) 712-7774 9222 Trans. Enhancement Byways 205 S 17th Ave, 295, 614E 5. Form Created By:

Gregory Johnson

PROJECT INFORMATION

6. Project Location / Name: 7. Type of Work:

LAKE HAVASU CITY LANDSCAPE PH III DESIGN OF LANDSCAPE ENHANCEMENTS

9. District: 11. County: 14. Len (mi.): 15. Fed ID #: 8. CPS Id: 10. Route: 12. Beg MP: 13. TRACS #:

MN1K Kingman 95 Mohave 181.9 H801801D 0.9 TEA-095-C(207 )A

PROJECT REQUEST SUMMARY

17. Original Program Item # (Current 5 Yr Program):

18. Current Approved 18a. (+/-) Program Budget 18b. Total Program Budget Program Budget (in \$000): Request (in \$000): After Request (in \$000):

38

19a. New / Budget Change Request Funding List: 19. Currently Approved Budget Funding List:

Amount (in \$000): 36 Fund Item #: 74610 Amount (in \$000): 38 Fund Item #: 71614

Comments: Details: Comments: Details:

FY:0-.-. FY:2014-TRANSPORTATION **ALTERNATIVES-Projects of** 

Opportunity Local TA Projects Amount (in \$000): 24 Fund Item #: 75311

Comments: Details: FY:0-.-.

Amount (in \$000): 61 Fund Item #: 75312

Comments: Details: FY:0-.-.

Amount (in \$000): Fund Item #: OTHR09 11

Details: Comments:

FY:0-.-.

20. JPA #s: 10-156

ALL of the JPA(s) been signed? Yes ADOT will advertise this project? Yes

**CURRENTLY APPROVED SCHEDULE** CHANGE REQUEST / NEW PROJECT SCHEDULE

2014 21. Current Fiscal Year: 21a. Request Fiscal Year to: 22. Current Bid Pkg Ready Date: 10/01/2013 22a. Request Bid Pkg Ready Date to: 23. Current Bid Adv Date: 23a. Request Bid Adv Date to: 11/01/2013

**ADDITIONAL DETAILS** 

24a. Scope Changed?No	24c. Work Type Changed?No
24b. Project Name/Location Changed?No	24d. What is the current Stage? Stage II
Have ENVIRONMENTAL Clearance? YES	Have MATERIALS Memo?NO
Have U&RR Clearance?NO	Have C&S Approval?NO
Have R/W Clearance?NO	Have CUSTOMIZED Schedule? YES
Scoping Document Completed? YES	

25. DESCRIPTION OF REQUEST:

Increase budget. Page 40 of 309

#### **26. JUSTIFICATION:**

Additional money is for ADOT Review Fees. This state Transportation Enhancement project was awarded in 2009 (Round 17) and subsequently approved by the State Transportation Board in 2009. This project consists of landscape/irrigation installation along with decorative gabion walls along both sides of SR95 from Mulberry Avenue to 1801 Highway 95. Only \$5k of ADOT review fees were previously included as part of the funding obligation.

#### 27. CONCERNS OF THE PROJECT TEAM REGARDING THE REQUEST:

#### **28. OTHER ALTERNATIVES:**

#### **REQUESTED ACTIONS:**

Change in FY.
Update/Establish Schedule.
Request to be in PPAC Agenda for 7/24/2013.
Change in Budget.

#### APPROVED/RECOMMENDED ACTIONS:

Item(s) Approved. Subject to PPAC Approval.





#### ARIZONA DEPARTMENT OF TRANSPORTATION INTERMODAL TRANSPORTATION DIVISION WEB PRB REQUEST FORM (version 3.0)

1. PRB MEETING DATE:07/02/2013

2. Phone Teleconference?Yes At Phone #: (928) 317-2115

Video Teleconference?No Click here to view all previous PRB Actions for this project

**GENERAL INFORMATION** 

4. Project Manager / Presenter Information: 3. Form Date:

07/25/2013 Isabell Garcia (928) 317-2159

8275 Yuma Dist Const Chrgs 2243 E Gila Ridge Rd, 1ST F, Y200 5. Form Created By:

Isabell Garcia

PROJECT INFORMATION

6. Project Location / Name: 7. Type of Work:

INTERNATIONAL BORDER - JUAN SANCHEZ BLVD Preconstruction Services

12. Beg MP: 13. TRACS #: 8. CPS Id: 9. District: 10. Route: **11. County:** 14. Len (mi.): 15. Fed ID #:

KM1K Yuma 95 Yuma 0.0 H800301D 1.7 STP-095-A(204

)A

PROJECT REQUEST SUMMARY

17. Original Program Item # (Current 5 Yr Program):

18. Current Approved 18a. (+/-) Program Budget 18b. Total Program Budget Program Budget (in \$000): Request (in \$000): After Request (in \$000):

> 1,823 325 2.148

19. Currently Approved Budget Funding List: 19a. New / Budget Change Request Funding List:

Amount (in \$000): Comments:	5	Fund Item #: Details: FY:0	77612	Amount (in \$000): Comments:
Amount (in \$000): Comments:	11	Fund Item #: Details: FY:0	73112	
Amount (in \$000): Comments:	209	Fund Item #: Details: FY:0	72313	
Amount (in \$000): Comments:	7	Fund Item #: Details: FY:0	72012	
Amount (in \$000): Comments:	210	Fund Item #: Details: FY:0	71112	
Amount (in \$000): Comments:	3	Fund Item #: Details: FY:0	71012	
Amount (in \$000): Comments:	8	Fund Item #: Details: FY:0	70512	
Amount (in \$000): Comments:	151	Fund Item #: Details: FY:0	70312	
Amount (in \$000): Comments:	1,048	Fund Item #: Details: FY:0	72512	
Amount (in \$000): Comments:	111	Fund Item #: Details: FY:0	70110	
Amount (in \$000): Comments:	60	Fund Item #:  Details:	VARSP12	

FY:0-.-.
I certify that I have verified AND received approval for ALL of the new Funding Sources listed above.

325

72314

FY:2014-CONTINGENCY-Pro gram Cost Adjustments

Fund Item #:

**Details:** 

**20. JPA #s:** 12-008, 11-111

ALL of the JPA(s) been signed? No ADOT will advertise this project? Yes

CURRENTLY APPROVED SCHEDULE CHANGE REQUEST / NEW PROJECT SCHEDULE

21. Current Fiscal Year: 2012 21a. Request Fiscal Year to:

22. Current Bid Pkg Ready Date:22a. Request Bid Pkg Ready Date to:23. Current Bid Adv Date:23a. Request Bid Adv Date to:

#### **ADDITIONAL DETAILS**

24a. Scope Changed?No	24c. Work Type Changed?No
24b. Project Name/Location Changed?No	24d. What is the current Stage? Post Stage IV
Have ENVIRONMENTAL Clearance?NO	Have MATERIALS Memo?NO
Have U&RR Clearance?NO	Have C&S Approval?NO
Have R/W Clearance?NO	Have CUSTOMIZED Schedule? YES
Scoping Document Completed? YES	

#### **25. DESCRIPTION OF REQUEST:**

Increase budget.

#### **26. JUSTIFICATION:**

Funds are needed for Preconstruction services of the CMAR project. When the project was originally established it was not an Alternative Delivery project therefore preconstruction services funding was not included in the 01D subphase.

#### 27. CONCERNS OF THE PROJECT TEAM REGARDING THE REQUEST:

#### **28. OTHER ALTERNATIVES:**

#### **REQUESTED ACTIONS:**

Request to be in PPAC Agenda for 7/24/2013 . Change in Budget.

#### APPROVED/RECOMMENDED ACTIONS:

Item(s) Approved. Subject to PPAC Approval.



# PRB Item #: 05

### ARIZONA DEPARTMENT OF TRANSPORTATION INTERMODAL TRANSPORTATION DIVISION

WEB PRB REQUEST FORM (version 3.0)

1. PRB MEETING DATE:07/16/2013

2. Phone Teleconference?No

Video Teleconference?No Click here to view all previous PRB Actions for this project

At Phone #:

**GENERAL INFORMATION** 

4. Project Manager / Presenter Information: 3. Form Date:

07/17/2013 Aszita Mansor (602) 712-6961 9235 Proj Mgmt Grp-Const Chrgs 205 S 17th Ave, 295, 614E 5. Form Created By:

Aszita Mansor

PROJECT INFORMATION

6. Project Location / Name: 7. Type of Work:

SR 89A JW POWELL BLVD INTERSECTION IMPROVEMENTS

8. CPS Id: 11. County: 13. TRACS #: 9. District: 10. Route: 12. Beg MP: 14. Len (mi.): 15. Fed ID #:

IV1A Flagstaff 89A Coconino 399.0 H413403D 1.0 STP

A89-B(002)

PROJECT REQUEST SUMMARY

17. Original Program Item # (Current 5 Yr Program):

18. Current Approved 18a. (+/-) Program Budget 18b. Total Program Budget Program Budget (in \$000): Request (in \$000): After Request (in \$000):

1.095 4.208 3.113

19. Currently Approved Budget Funding List: 19a. New / Budget Change Request Funding List:

Amount (in \$000): 1,050 Fund Item #: 70813 Amount (in \$000): 1,095 Fund Item #: 72314

Comments: Details: Details: Comments:

FY:0-.-. FY:2014-CONTINGENCY-Pro gram Cost Adjustments

Amount (in \$000): 50 Fund Item #: 72313 Details: Comments:

FY:0-.-.

Amount (in \$000): 103 Fund Item #: VARSP13 Comments: Details:

FY:0-.-.

Amount (in \$000): 162 Fund Item #: VARSP12

Details: Comments:

FY:0-.-.

Amount (in \$000): 421 Fund Item #: 70511

Comments: Details: FY:0-.-.

265 Amount (in \$000): Fund Item #: VARSP09

Details: Comments: FY:0-.-.

Amount (in \$000): 1,062 Fund Item #: VARSP07

Comments: Details: FY:0-.-.

I certify that I have verified AND received approval for ALL of the new Funding Sources listed above.

#### 20. JPA #s:

21. Current Fiscal Year: 2014 21a. Request Fiscal Year to:

22. Current Bid Pkg Ready Date:08/01/201322a. Request Bid Pkg Ready Date to:23. Current Bid Adv Date:10/01/201323a. Request Bid Adv Date to:

#### **ADDITIONAL DETAILS**

24a. Scope Changed?No	24c. Work Type Changed?No
24b. Project Name/Location Changed?No	24d. What is the current Stage? N/A
Have ENVIRONMENTAL Clearance? YES	Have MATERIALS Memo? YES
Have U&RR Clearance?NO	Have C&S Approval?NO
Have R/W Clearance?NO	Have CUSTOMIZED Schedule? YES
Scoping Document Completed? YES	

#### **25. DESCRIPTION OF REQUEST:**

Increase budget.

#### **26. JUSTIFICATION:**

Additional funds needed for utility relocations reimbursement (Utilities with prior-rights).

#### 27. CONCERNS OF THE PROJECT TEAM REGARDING THE REQUEST:

#### **28. OTHER ALTERNATIVES:**

#### **REQUESTED ACTIONS:**

Request to be in PPAC Agenda for 7/24/2013 . Change in Budget.

#### APPROVED/RECOMMENDED ACTIONS:

Item(s) Approved. Subject to PPAC Approval.





### ARIZONA DEPARTMENT OF TRANSPORTATION INTERMODAL TRANSPORTATION DIVISION

WEB PRB REQUEST FORM (version 3.0)

At Phone #:

1. PRB MEETING DATE:07/16/2013

2. Phone Teleconference?No

Video Teleconference?No

Click here to view all previous PRB Actions for this project

**GENERAL INFORMATION** 

4. Project Manager / Presenter Information: 3. Form Date:

07/18/2013 Aszita Mansor (602) 712-6961 9235 Proj Mgmt Grp-Const Chrgs 205 S 17th Ave, 295, 614E

5. Form Created By:

Aszita Mansor

PROJECT INFORMATION

6. Project Location / Name: 7. Type of Work:

SR 89A JW POWELL BLVD INTERSECTION IMPROVEMENTS

8. CPS Id: 9. District: 10. Route: **11. County:** 12. Beg MP: 13. TRACS #: 14. Len (mi.): 15. Fed ID #:

IV1A Flagstaff 89A Coconino 399.0 H413401C STP

A89-B(002)

PROJECT REQUEST SUMMARY

10810 17. Original Program Item # (Current 5 Yr Program):

18. Current Approved 18a. (+/-) Program Budget 18b. Total Program Budget Program Budget (in \$000): Request (in \$000): After Request (in \$000):

1.035 7.285 6.250

19. Currently Approved Budget Funding List: 19a. New / Budget Change Request Funding List:

Amount (in \$000): 6,250 Fund Item #: 10810 Amount (in \$000): 1,035 Fund Item #: 72314

Comments: Details: Comments: Details:

FY:2014-AIRPORT ROAD TI FY:2014-CONTINGENCY-Pro

(JW POWELL BLVD) gram Cost Adjustments

-Construct intersection improvements

I certify that I have verified AND received approval for ALL of the new Funding Sources listed above.

20. JPA #s:

**CURRENTLY APPROVED SCHEDULE** CHANGE REQUEST / NEW PROJECT SCHEDULE

21. Current Fiscal Year: 21a. Request Fiscal Year to: 2014

22. Current Bid Pkg Ready Date: 08/01/2013 22a. Request Bid Pkg Ready Date to:

10/01/2013 23. Current Bid Adv Date: 23a. Request Bid Adv Date to:

ADDITIONAL DETAILS

24a. Scope Changed? No 24c. Work Type Changed? No 24b. Project Name/Location Changed? No 24d. What is the current Stage? N/A **Have ENVIRONMENTAL Clearance?**YES **Have MATERIALS Memo?**YES Have U&RR Clearance?NO Have C&S Approval?NO **Have CUSTOMIZED Schedule?**YES Have R/W Clearance?NO **Scoping Document Completed?**YES

#### 25. DESCRIPTION OF REQUEST:

Increase budget.

#### 26. JUSTIFICATION:

The need for additional funds for construction is due to quantity increases and unit price updates for several items of work at the Final PS&E stage as well as the inclusion of the ICAP. The project was included in FY10 of the FY 2006-2010 Program for \$5M but was not fully developed. It was updated in the FY 2007-2011 Program for \$6.25M and moved to FY11. No subsequent adjustments have been made to the program amount. The project was included in the Five-Year Program prior to the implementation of ICAP. The program amount was never updated to include ICAP.

#### 27. CONCERNS OF THE PROJECT TEAM REGARDING THE REQUEST:

#### 28. OTHER ALTERNATIVES:

#### **REQUESTED ACTIONS:**

Request to be in PPAC Agenda for 7/24/2013 . Change in Budget.

#### APPROVED/RECOMMENDED ACTIONS:

Item(s) Approved. Subject to PPAC Approval.





# ARIZONA DEPARTMENT OF TRANSPORTATION INTERMODAL TRANSPORTATION DIVISION WER DRA DECLEST FORM (version 2.0)

WEB PRB REQUEST FORM (version 3.0)

1. PRB MEETING DATE:07/09/2013

2. Phone Teleconference?Yes

At Phone #: (928) 317-2159

Video Teleconference?No

Click here to view all previous PRB Actions for this project

**GENERAL INFORMATION** 

3. Form Date: 4. Project Manager / Presenter Information:

07/09/2013 Isabell Garcia (928) 317-2159

5. Form Created By:

8275 Yuma Dist Const Chrgs 2243 E Gila Ridge Rd, 1ST F, Y200

Isabell Garcia

PROJECT INFORMATION

6. Project Location / Name: 7. Type of Work:

I-10 @ POSTON RD IN EHRENBERG Roundabout and Pavement Preservation

<u>8. CPS Id:</u> <u>9. District:</u> <u>10. Route:</u> <u>11. County:</u> <u>12. Beg MP:</u> <u>13. TRACS #:</u> <u>14. Len (mi.):</u> <u>15. Fed ID #:</u>

HC1J Yuma 10 La Paz 1.0 H800801C 0.2 STP-010-A(214 (Tracs# not in Adv) )T

PROJECT REQUEST SUMMARY

17. Original Program Item # (Current 5 Yr Program):

18. Current Approved18a. (+/-) Program Budget18b. Total Program BudgetProgram Budget (in \$000):Request (in \$000):After Request (in \$000):

0 3,910 3,910

19. Currently Approved Budget Funding List: 19a. New / Budget Change Request Funding List:

<u>Amount (in \$000):</u> <u>Fund Item #:</u> <u>Amount (in \$000):</u> 400 <u>Fund Item #:</u> 72514

<u>Comments:</u> <u>Details:</u> <u>Comments:</u> <u>Details:</u>

FY:2014-PAVEMENT

PRESERVATION-Pavement

Preservation

Amount (in \$000): 58 Fund Item #: OTHR14

Comments: Details: Private Source (JPA 2011-070) FY:0-.-.

Amount (in \$000): 3,452 Fund Item #: 73314

Comments: Details:

FY:2014-STATEWIDE MINOR

PROJECTS-Design & Construct Minor Projects

I certify that I have verified AND received approval for ALL of the new Funding Sources listed above.

**20. JPA #s:** 2011-070

ALL of the JPA(s) been signed? No ADOT will advertise this project? Yes

CURRENTLY APPROVED SCHEDULE CHANGE REQUEST / NEW PROJECT SCHEDULE

21. Current Fiscal Year:21a. Request Fiscal Year to:201422. Current Bid Pkg Ready Date:22a. Request Bid Pkg Ready Date to:08/28/2013

23. Current Bid Adv Date: 23a. Request Bid Adv Date to: 09/16/2013

ADDITIONAL DETAILS

24a. Scope Changed?No	24c. Work Type Changed?No
24b. Project Name/Location Changed?No	24d. What is the current Stage? Stage IV
Have ENVIRONMENTAL Clearance? YES	Have MATERIALS Memo? YES
Have U&RR Clearance?NO	Have C&S Approval?NO
Have R/W Clearance?NO	Have CUSTOMIZED Schedule? YES
Scoping Document Completed? YES	

**25. DESCRIPTION OF REQUEST:** 

#### **26. JUSTIFICATION:**

This project is needed to improve traffic operations and pavement conditions at this traffic interchange. Existing roadway and ramp intersections are not conducive to heavy truck traffic. Existing pavement is in very poor condition and is in need of rehabilitation. Funding is being contributed in the amount of \$58,468 to the project from private entity through JPA 2011-070, which is expected to be exeuted 07/31/2013.

#### 27. CONCERNS OF THE PROJECT TEAM REGARDING THE REQUEST:

#### **28. OTHER ALTERNATIVES:**

#### **REQUESTED ACTIONS:**

Establish a New Project.

Request to be in PPAC Agenda for 7/24/2013.

#### APPROVED/RECOMMENDED ACTIONS:

Item(s) Approved. Subject to PPAC Approval.





### ARIZONA DEPARTMENT OF TRANSPORTATION INTERMODAL TRANSPORTATION DIVISION

#### WEB PRB REQUEST FORM (version 3.0)

1. PRB MEETING DATE:07/02/2013

2. Phone Teleconference?No

At Phone #:

Video Teleconference?No

Click here to view all previous PRB Actions for this project

**GENERAL INFORMATION** 

4. Project Manager / Presenter Information: 3. Form Date:

07/25/2013 Kevin Robertson (602) 712-3131 9975 Materials Group-Cons Chrgs

5. Form Created By:

Kevin Robertson

1221 N 21st Ave, , 068R

PROJECT INFORMATION

6. Project Location / Name: 7. Type of Work:

FREEMAN RD TO MA-PN COUNTY LINE PAVEMENT PRESERVATION (CRACK SEAL)

9. District: 11. County: 14. Len (mi.): 8. CPS Id: 10. Route: 12. Beg MP: 13. TRACS #: 15. Fed ID #: ZO1L Yuma Maricopa 141.1 H856701C 6.50 IM-008-B(207)T

PROJECT REQUEST SUMMARY

17. Original Program Item # (Current 5 Yr Program):

18. Current Approved 18a. (+/-) Program Budget 18b. Total Program Budget Program Budget (in \$000): Request (in \$000): After Request (in \$000):

305 305

19a. New / Budget Change Request Funding List: 19. Currently Approved Budget Funding List:

Amount (in \$000): Fund Item #: Amount (in \$000): 30 Fund Item #: OTHR14

Comments: Details: Comments: Details: SHRP2 FY:0-.-.

> Amount (in \$000): 275 Fund Item #: 74814

Comments: Details:

FY:2014-MINOR &

PREVENTATIVE PAVEMENT PRESERVATION-Minor & Preventative Pavement

Preservation

I certify that I have verified AND received approval for ALL of the new Funding Sources listed above.

20. JPA #s:

**CURRENTLY APPROVED SCHEDULE** CHANGE REQUEST / NEW PROJECT SCHEDULE 21. Current Fiscal Year: 21a. Request Fiscal Year to: 2014 22a. Request Bid Pkg Ready Date to: 08/01/2013 22. Current Bid Pkg Ready Date: 23. Current Bid Adv Date: 23a. Request Bid Adv Date to: 09/02/2013

ADDITIONAL DETAILS

24a. Scope Changed?No 24c. Work Type Changed?No 24b. Project Name/Location Changed? No 24d. What is the current Stage? Stage II **Have MATERIALS Memo?**YES **Have ENVIRONMENTAL Clearance?**YES Have U&RR Clearance?NO Have C&S Approval?YES Have R/W Clearance? YES Have CUSTOMIZED Schedule?NA Scoping Document Completed?NA

25. DESCRIPTION OF REQUEST:

Establish new project.

#### **26. JUSTIFICATION:**

The existing pavement surface is experiencing cracking. Sealing the cracks will extend life of the pavement by preventing water from intruding into the pavement base material and causing the base material to become weakened under heavy truck traffic.

ICAP included in funding request amount.

This project is planned to use \$30,000 SHRP2 Incentive Grant Funds. Funds need to be obligated/authorized by FHWA by September 26, 2013.

MAG TIP #DOT14-412.

#### 27. CONCERNS OF THE PROJECT TEAM REGARDING THE REQUEST:

#### **28. OTHER ALTERNATIVES:**

#### **REQUESTED ACTIONS:**

Establish a New Project.

Request to be in PPAC Agenda for 7/24/2013.

#### APPROVED/RECOMMENDED ACTIONS:

Item(s) Approved. Subject to PPAC Approval.



#### **MINUTES**

### SPECIAL BOARD MEETING OF THE STATE TRANSPORTATION BOARD

10:00 A.M., TUESDAY, JUNE 25, 2013

Arizona Department of Transportation
Administration Building Auditorium Room 107
206 S. 17th Avenue

Phoenix, Arizona 85007

#### **Roll Call**

Roll call by Lila Trimmer

In Attendance: Victor Flores, Kelly Anderson, Joe La Rue, Hank Rogers (telephone), Bill Cuthbertson (telephone), and

Steve Christy (telephone) Absent: Deanna Beaver

#### Call to the Audience

#### Citizens addressed various issues:

- 1. Chris Kuknyo, Prescott City Council/CYMPO, re: SR 89
- 2. Andy Smith, Sr. Transportation Planner/Pinal County, re: SR 347, support project to construct grade separation
- 3. Paul Johnson, Yuma City Council/YMPO, re: US 95 Fortuna Wash Bridge, compliment to ADOT on the AZ 280—Ave 3E Bridge
- 4. Christian Price, Mayor/Maricopa, re: 347 Overpass
- 5. William J. Antone, vice chairman/Ak-Chin Indian Community, re: 347 Road Separation Diane Joens, [did not speak] Mayor/Cottonwood, re: Highway 260

## \*ITEM 1: Overview of Department's Study of Board's Proposed Modifications to the Five Year Program and Department's Recommendation—Scott Omer, Assistant Director, Multimodal Planning Division

- Defer the U.S. 93 Carrow to Stephens project out of the program and move the \$22 million to pavement preservation in FY14. The project is located about 8 miles north of Wickieup and would convert 4 miles of US 93 from 2 lanes to a 4-lane divided highway; current status project could be ready to advertise in FY14; current cost estimate \$22 million; Delivery Risk Low. This project could be deferred out of the program; but it is essential to improve safety along US 93; the development of the project is nearly complete and can be advertised for construction in FY14. (potential payback—this section is in the I-11 corridor)
- Accelerate the \$45 million U.S. 60 Silver King project from FY16 to FY15. The project is located in Pinal Co. and would convert 4 miles of US 60 from 2 lanes to a 4-lane divided highway, and improve the urban section of highway in Superior. Current status Project is in final design, environmental clearance is expected in Summer 2014 with utility relocations to follow; current cost estimate \$45 million; Delivery Risk Low/Medium. This project could be advanced to FY15; but this requires no unforeseen environmental issues, and a short amount of time to coordinate with local residents on design issues.
- Add S.R. 260 Thousand Trails improvements from Camp Verde to Cottonwood for \$35 million in FY16. The project would complete the conversion from 2 lanes to a 4-lane divided highway between Camp Verde and Cottonwood. Current Status Project design was completed in 2001; local communities were not in favor of access control plan and requested a re-design; project has been on hold; current cost estimate \$50+ million construction costs plus \$16 million for right of way; Delivery Risk High.

The project could not be delivered in FY16. State Transportation Board Policy states a project must be scoped prior to programming, STB Policy – 20. It is recommended that the project be re-scoped in partnership with the local community to ensure a project supported by all stakeholders, and then the new concept would be designed. The duration to re-scope would redefine the project elements and revise the construction costs, it is not practical to program the construction phase until the new project scope is known. Recommendation is to program a scoping/design phase.

- Reduce and delay S.R. 260 Lion Springs from \$40 million to \$5 million in FY18 limiting the scope of the project to design and move the saved \$35 million to pavement preservation. The project would complete the conversion from 2 lanes to a 4-lane divided highway between Star Valley and Preacher Canyon (4 miles) in Gila County. Current Status Design phase has not been started; current cost estimate \$3.5 million design and \$40 million for construction phase; Delivery Risk Low. This project could be deferred out of the program, but this is the final section of improving the SR 260 corridor from Payson to the Mogollon Rim and represents an important safety improvement.
- Add S.R. 347 railroad grade separation within the City of Maricopa for \$35 million in FY16. The project would construct a new SR 347 grade separated crossing over the UPRR Mainline, including relocation of the existing AMTRAK station. Current Status Project Scoping Study expected to be completed in Summer 2014 (FY15); current cost estimate \$60 million; Delivery Risk High. State Transportation Board Policy states a project must be scoped prior to programming, STB Policy 20. No phase of the SR 347 Grade Separation at UPRR project can be added to the ADOT 5 Year Program until Air Quality Conformity is met, (40-CFR Parts 51&93); MAG includes the project in the MAG Regional Transportation Plan, (23-CFR 450.322); and MAG programs the project in the MAG Transportation Improvement Program (TIP), (23-CFR 450.324).

Board Member Kelly Anderson moved to go into Executive Session to receive legal advice on the approval of the Five-Year Program. Joe La Rue seconded the motion. In a voice vote, the motion to go into Executive Session passed unanimously.

The public meeting was recessed at this time.

[The State Transportation Board convened its Executive Session from 11:22 a.m. to 11:42 a.m. MST]

[The State Transportation Board reconvened its Regular public meeting at 11:49 a.m. MST]

Once reconvened, the Board's public meeting proceeded as follows:

# \*ITEM 2: Final Approval of the FY 2014 - 2018 Statewide Transportation Facilities Program —Scott Omer, Assistant Director, Multimodal Planning Division and Kristine Ward, Chief Financial Officer

Kristine Ward referred the Board to last month's Board meeting and the issue of fiscal constraint and it being built into Board Policy and as being a requirement of FHWA. She also added that the fiscal constraint is essential to the bond holders and to the grading agencies. There has not been any changes since last month's presentation. No new funds have been found. The program that has been originally presented has met fiscal constraint. Any modifications that are made to the program will be offset with a transfer of increases.

### Board Member Kelly Anderson made a motion to approve the Department's Modified Scenario C with the following modifications;

Defer the US 93 Carrow to Stephens project out of the program and move the \$22 million to pavement preservation in FY14.

Accelerate the \$45 million for US 60 Silver King project from FY16 to FY15.

Add SR 260 Thousand Trails improvements from Camp Verde to Cottonwood for \$35 million in FY16.

Reduce and delay SR 260 Lion Springs from \$40 million to \$5 million in FY18; and moving the scope of the project to design; and move the saved \$35 million to pavement preservation.

Drop the SR 347 Grade Separation project from Maricopa out of the program with the intent and the knowledge that staff will work with the City of Maricopa to finalize the outstanding issues with the intent to add this project to the MAG TIP and 5-Year Program in a future year.

#### Second by Hank Rogers.

#### **Discussion:**

Floyd Roehrich asked that before the Board acts on the motion, he stated that in the motion, the Board is asking for the SR 260 Thousand Trails to be programmed at \$35 million. As identified today, Staff pointed out that the estimate is higher than \$35 million. Staff is following Board policy and practice as well as other actions, Floyd suggested that the requested amount either be programmed at the estimate that Staff gave today of \$66 million, or leave the dollar amount off, and ask the Department to fit it in and to balance the estimate out of the sub-programmed amount. If the Board programs that set amount specifically in the motion at \$35 million, Staff does not think that it is a valid dollar amount to be programmed.

Scott Omer added to move \$ 4 million, which is needed for scoping and design of that project in FY14. Staff cannot deliver on construction of the project with only one year to scope it and go into final design. Staff needs that additional time. Staff suggests that any scoping of the project occur in FY14 if construction is to begin in FY16. The total amount is \$66 million; take \$4 million in scoping in FY14 and the remainder of \$62 million in FY16.

Chairman Flores amended Kelly Anderson's motion, line item 3 (SR 260 Thousand Trails) with two changes, to program \$4 million to FY14 for scoping, and program \$62 million to cover the construction of that project in FY16.

#### Discussion:

Director Halikowski asked if that balance will be pulled from sub-programs such as pavement preservations? Will the Department keep the pavement in an acceptable condition as this current five-year program?

Scott Omer answered yes, that is correct. Scott stated that it is a large amount of funding; but pavement preservation can be achieved at an acceptable level.

Motion to amend the original motion by Board Member Kelly Anderson to add SR 260 Thousand Trails improvements from Camp Verde to Cottonwood for \$62 million in FY16, and put \$4 million in FY14 for scoping. Mr. Anderson added that if the Board complies with the project, and that if there is a consensus on access management, that one year from now, he does not have a problem taking another look at this project.

Second for the amendment by Hank Rogers.

Chairman Flores restated amended motion to approve the Department's Modified Scenario C with the following modifications;

Defer the US 93 Carrow to Stephens project out of the program and move the \$22 million to pavement preservation in FY14.

Accelerate the \$45 million for US 60 Silver King project from FY16 to FY15.

Add SR 260 Thousand Trails improvements from Camp Verde to Cottonwood for \$62 million in FY16, and \$4 million in FY14 for scoping.

Reduce and delay SR 260 Lion Springs from \$40 million to \$5 million in FY18; limiting the scope of the project to design; and move the saved \$35 million to pavement preservation.

Drop the SR 347 Railroad Grade Separation project within the City of Maricopa.

Hank Rogers, Steve Christy, Victor Flores voted in the affirmative. Joe La Rue, Kelly Anderson, Bill Cuthbertson voted in the negative. Results 3: 3; Amendment failed.

At this time, Chairman Flores restated Kelly Anderson's original motion to approve the Department's Modified Scenario C with the following modifications;

Defer the US 93 Carrow to Stephens project out of the program and move the \$22 million to pavement preservation in FY14.

Accelerate the \$45 million for US 60 Silver King project from FY16 to FY15.

Add SR 260 Thousand Trails improvements from Camp Verde to Cottonwood for \$35 million in FY16.

Reduce and delay SR 260 Lion Springs from \$40 million to \$5 million in FY18; limiting the scope of the project to design; and move the saved \$35 million to pavement preservation.

Drop the SR 347 Railroad Grade Separation project within the City of Maricopa.

Second by Hank Rogers.

Hank Rogers, Steve Christy voted in the affirmative.

Joe La Rue, Kelly Anderson, Bill Cuthbertson, Victor Flores voted in the negative.

Results 2: 4; Motion failed.

#### **Discussion:**

Scott Omer suggested to the Board to approve Staff's Recommended Scenario C as presented at Pinetop Lakeside. If the Board chooses to make modifications to that, Staff could adjust it. Our recommendation stands that it would be better for the Board to take Staff's Recommended Scenario C.

Board Member Kelly Anderson asked to see the Department's Recommendation Scenario C slide that was presented at Pinetop Lakeside.

FY 13	FY 14	FY 15	FY 16	FY 17	FY18
\$25,000					
	\$8,000				
	\$1,500	\$13,500			
	\$22,000				
			\$3,500		\$40,000
			\$45,000		
		\$7,000			
	\$160,036	\$240,281	\$180,640	\$150,211	\$159,466
	\$25,000	\$25,000 \$8,000 \$1,500 \$22,000	\$25,000 \$8,000 \$1,500 \$22,000 \$7,000	\$25,000 \$8,000 \$1,500 \$13,500 \$22,000 \$3,500 \$45,000	\$25,000 \$8,000 \$1,500 \$13,500 \$22,000 \$3,500 \$45,000

Board Member Kelly Anderson restated his original motion to move to approve the Department's Modified Scenario C with the following modifications.

Defer the US 93 Carrow to Stephens project out of the program and move the \$22 million to pavement preservation in FY14.

Accelerate the \$45 million for US 60 Silver King project from FY16 to FY15.

Add SR 260 Thousand Trails improvements from Camp Verde to Cottonwood for \$35 million in FY16.

Reduce and delay SR 260 Lion Springs from \$40 million to \$5 million in FY18; moving the scope of the project to design; and move the saved \$35 million to pavement preservation.

Drop the SR 347 Grade Separation in Maricopa in FY16.

#### Second by Steve Christy.

#### **Discussion:**

Floyd Roehrich pointed out that the scenario with the \$35 million for SR 260 is under our program based upon the previous discussion.

Board Member Steve Christy asked Mr. Anderson to give the thought process behind his motion.

Board Member Kelly Anderson answered that the thought process has not changed from Pinetop. His letter and explanations were included in the Board packet. In terms of his coming to this point is the process of the hearings, and of talking to the local elected officials, and of his own prospective on economic development. He referred to the explanations in his letter.

Board legal counsel Lisa Maxie-Mullins asked Staff if that project (Thousand Trails) has been scoped.

Scott Omer answered yes, it has been scoped. The Department's recommendation was to re-scope the project. One concern is the environmental document was completed in 2001. The Department would have to completely re-evaluate that thirteen-year-old environmental document. The design and scoping of the project that was done in 2001, those need to be brought up to current standards and meet the needs of the individual project and the local community. The Department is very concerned about funding a project partially in the program.

Director Halikowski said there is another concern Mr. Roehrich has raised that Board Policy is that a project should be represented in at the full cost and \$35 million does not do that. One alternative would be for staff to put an amount in that is necessary. There are really two issues here that need to be resolved.

Scott Omer restated Staff's recommendation to fully fund the project as we continue to scope the project. In 2013, the Department has noticed savings on projects. They have brought those savings back to the Board. When the Department identifies a project is overfunded in the program, we can reduce the cost of the program as they continue to scope the project. Staff would rather come back and reduce it than come back to remove projects that are underfunded. As Staff re-evaluates the scope of the project and identifies it is more than they need, Staff would come back to the Board and ask to remove the remaining funds that are not needed for that specific project and move it to another area. It is easier to remove the funding than it would be to push a project out than to add additional funding to a project.

Floyd Roehrich commented that another risk is if you put it in as a placeholder underfunded. When that year comes up and as the CFO did this year, re-evaluate which funds are available. If our revenues keep declining, we have to cut more money out. That means more projects have to be deferred out to protect this project or less is put in preservation, or some other commitment that we have made for that year. The Department is constantly chasing a neverending shrinking balance. The Department would be sacrificing what might be either a higher-priority project or a preservation program. The emphasis that the Department has placed on the preservation program is try to get ahead of the curve and keep what we have and move forward. Especially a project that is at \$35 million. It might be \$66 and if we need to add \$30 million that year; it could change if revenues decline.

Board Member Steve Christy asked where Staff and the Board are specifically disagreeing.

Chairman Flores stated that the sticking point is this particular project of \$35 million versus \$66 million.

# Chairman Flores restated Kelly Anderson's motion to approve the Department's Modified Scenario C with the following modifications.

Second by Steve Christy.

Defer the US 93 Carrow to Stephens project out of the program and move the \$22 million to pavement preservation in FY14.

Accelerate the \$45 million for US 60 Silver King project from FY16 to FY15.

Add SR 260 Thousand Trails improvements from Camp Verde to Cottonwood for \$35 million in FY16.

Reduce and delay SR 260 Lion Springs from \$40 million to \$5 million in FY18; moving the scope of the project to design; and move the saved \$35 million to pavement preservation.

Drop the SR 347 Grade Separation in Maricopa in FY16.

#### Hank Rogers voted in the affirmative.

Joe La Rue, Kelly Anderson, Bill Cuthbertson, Steve Christy, Victor Flores voted in the negative. Results 1:5; Motion failed.

Board Member Kelly Anderson stated before he puts forth this last motion, he commented that there is a unity that Thousand Trails community has. He communicated with the community and traveled to Out of Africa and saw the area. There is a figure in there for \$16 million for right of way. He stated that the community is committed on the construction project. There is unity in that there may be a way to reduce that figure or at least bring some type of easement to this project. Mr. Anderson then put forth this motion.

#### Motion by Kelly Anderson to approve the Department's Modified Scenario C with the following modifications;

Defer the US 93 Carrow to Stephens project out of the program and move the \$22 million to pavement preservation in FY14.

Accelerate the \$45 million for US 60 Silver King project from FY16 to FY15.

Add SR 260 Thousand Trails improvements from Camp Verde to Cottonwood for \$62 million in FY16 with \$4 million in FY14 for scoping.

Reduce and delay SR 260 Lion Springs from \$40 million to \$5 million in FY18; and moving the scope of the project to design; and move to save \$35 million to pavement preservation.

Drop the SR 347 Grade Separation project from Maricopa.

#### Second by Steve Christy.

Chairman Flores restated motion to approve the Department's Modified Scenario C with the following modifications;

Defer the US 93 Carrow to Stephens project out of the program and move the \$22 million to pavement preservation in FY14.

Accelerate the \$45 million for US 60 Silver King project from FY16 to FY15.

Add SR 260 Thousand Trails improvements from Camp Verde to Cottonwood for \$62 million in FY16, and put \$4 million in FY14 for scoping.

Reduce and delay SR 260 Lion Springs from \$40 million to \$5 million in FY18; limiting the scope of the project to design; and move to save \$35 million to pavement preservation.

Drop the Grade SR 347 Railroad Separation project within the City of Maricopa.

Kelly Anderson, Hank Rogers, Steve Christy, Victor Flores voted in the affirmative; Joe La Rue, Bill Cuthbertson voted in the negative; Results 4: 2; motion is adopted and passes.

#### **Adjournment**

A motion to adjourn the meeting was made by Kelly Anderson and seconded by Steve Christy. In a voice vote, the motion passed unanimously.

The meeting adjourned at 12:30 P.M. MST

Victor Flores, Chairman State Transportation Board

John H. Halikowski, Director Arizona Department of Transportation

#### **MINUTES**

#### STATE TRANSPORTATION BOARD STUDY SESSION

9:00 a.m., Tuesday, October 2, 2012 Human Resource Development Center (HRDC) Grand Canyon Room

> 1130 N. 22nd Ave. Phoenix, Arizona 85009

Study Session Start Time 9:15 A.M. MST

#### **Pledge**

The Pledge of Allegiance was led by Chairwoman Lundstrom.

#### **Board Attendance**

Present: Bill Feldmeier, Joe La Rue, Bobbie Lundstrom, Victor Flores, Steve Christy (telephonic), and

Kelly Anderson (arrived 10 minutes after initial roll call)

Absent: Hank Rogers

#### **CALL TO AUDIENCE**

- 1. Raymond Kory, Nogales businessman
- 2. Amy Adams, Public Affairs Director, Fresh Produce Association
- 3. Bruce Bracker, Nogales Downtown Merchants
- 4. Joe Barr, Property Owner
- 5. Eric Anderson, Transportation Director, Maricopa Association of Governments (MAG)
- 6. Shane Dille, City Manager, Nogales

#### ITEM 1: I-11 Corridor Study—Scott Omer, Assistant Director/Multimodal Planning Division

Scott Omer presented an overview of the I-11 Corridor Study. In 1991, Congress designated high priority corridors, one was the CANAMEX Trade Corridor. A large portion of I-11 is covered under that legislation. MAG and ADOT completed several studies in the past to connect Phoenix to Tucson and Las Vegas. In 2010 the Transportation Board adopted Building a Quality Arizona (bqAZ), the Statewide Transportation Planning Framework, that included the segment of the area that is Phoenix to Las Vegas. Arizona's Congressional delegation called upon the House and the Senate Congressional leaders to create the proposed corridor and designate it as a high priority project of national significance in early 2010. The Transportation Board requested an expanded approach and also requested a corridor study in relation to the entire state transportation system. ADOT adopted a holistic approach for the entire corridor instead of the original proposal to study only the Phoenix to Las Vegas segment. During this process, our Federal guidelines changed and ADOT received FHWA support for a proposed process of using a "Planning and Environmental Linkages" study. Our leadership throughout the State and within ADOT understands the importance of this corridor for the state of Arizona and for our economy, and the importance to the state of Nevada and countries of Mexico and Canada.

Most recently, the portion of the CANAMEX Corridor along US Route 93 in the vicinity of Phoenix to Las Vegas was designated as the future Interstate 11 in Moving Ahead Progress in the 21st Century (MAP-21). Scott distributed two legislative documents and pointed out the language written in MAP-21. Section 1105, HIGH PRIORITY CORRIDORS ON NATIONAL HIGHWAY SYSTEM, Subsection 26. (A) In the State of Arizona, the CANAMEX Corridor shall generally follow (i) I-19 from Nogales to Tucson; (ii) I-10 from Tucson to Phoenix; and (iii) United States Route 93 in the vicinity of Phoenix to the Nevada Border; and (B) In the State of Nevada, the CANAMEX Corridor shall follow (i) United States Route 93

from the Arizona Border to Las Vegas, is amended Sec. 103 of title 23, United States Code (b)(5)(2) Route Designation, "The routes referred to subparagraphs (A)(iii) and (B)(i) of the subsection (c)(26) are designated as Interstate Route I-11." The Nevada and Arizona DOTs are working together on a 2-year, high priority corridor study of an Intermountain West Corridor including the designated section of the future I-11.

This designation says that ADOT has to have a planned connection between an existing interstate system and this corridor in the next 25 years. There are two parts of this study: 1) the detailed corridor planning between Las Vegas and Phoenix, and 2) the high-level visioning document from Las Vegas north toward Canada and from the Phoenix vicinity south toward Mexico. There is also a Planning and Environmental Linkages (PEL) document that serves as the PEL pilot study, which is the first time one has been used. The PEL identifies important issues of concern early on in the process to make sure that ADOT uses the document for identifying whether there are any potential areas of concern, any cultural, biological sensitive areas and anything that would impede an eventually environmental document or hinder ADOT in the overall need for process. The purpose of this study is to build agency and stakeholder support. The key component of this study is to identify the purpose and need of the Corridor. ADOT is investing 18-24 months in this study and in the end, the plan is to come before the Board and say there is a need and purpose for this Corridor and identify how we are going to move forward in the future.

I-11 and the Intermountain West Corridor is not just about connecting the two states, it is really about a huge impact on both the states' economies. The Corridor is the continuing of the north/south transcontinental corridor throughout the Southwest to serve the region's businesses. The Corridor is not just about highways. It is a multimodal considerations of improved highways, freight rail, passenger rail, and water, power, and telecommunications. One of the future benefits of this study is the documentation of the business case. It will summarize the benefits of the Corridor and envisions what the outcome will be. The benefits of the Corridor include mobility and travel time, economic vitality, and connecting communities. The business case will identify project partners, federal partners, funding opportunities, and private and public agencies. The implementation recommendations include corridor costs versus benefits, and justification for funding. The economic analyses and economic benefits that the Corridor can provide.

Public meetings are ongoing. The first one was held on October 18th in Henderson, Nevada. There will be a public meeting on October 23rd in Phoenix at the Burton Barr Library. There are Focus Group meetings scheduled for early 2013. The Stakeholder Partners meeting will be in the Spring of 2013. The department is busy with ongoing study team efforts, data collection, prepare the draft report, project understanding, inventory and analysis, and initiate preliminary business cases.

#### ITEM 2: US 93 Implementation Plan—Dallas Hammit, Sr. Deputy State Engineer for Development

Dallas Hammit gave a US93 update of the Wickenburg to I-40 segment. He went over the key points of what work that has been completed to date on the corridor, the work in progress, and then what has been programmed, and provide some traffic information in the corridor, and then possible implementation. At the Kingman Board meeting, staff distributed a strip map of what is going on in the corridor. Dallas displayed the map and explained it is easier to follow showing Wickenburg up to Wikieup, then Wikieup to I-40, and Wickenburg to US 60 tying into I-10. In this corridor there are approximately 109 miles. The traffic to date, in the north end of the corridor, there are about 5,000 vehicles daily of which approximately 9 percent are trucks. In the Wikieup area there are about 6,600 vehicles daily. In Wickenburg, there are about 11,000 vehicles daily including the US89 and Congress section. Of that 109 miles, 60 miles of 4 -lanes is completed. Dallas added what has been built today is a 4-lane divided highway. It is not an interstate. The difference is, it does not have interchanges and does not have full access. What has been built so far will work towards an interstate, but it is not a complete interstate section. To consider it an interstate, we would have to control the access. Right now we have intersections coming in and that total cannot be called an interstate today. We have spent approximately \$245 million on the 60 miles that have been improved today.

Some of the work in progress, we advertised a project called Antelope Wash and look to begin construction by the first of the year at approximately \$26 million. The Cane Springs section is in the program and there are design funds to do

that work in 2016. There are no construction dollars to date. The next segment is Carrow Stephens; design is under way on this project and construction is funded in FY2016. Two months ago the Board approved the design for the segment called the Aguila section that is from SR74 north towards the 89 junction of 93 and that is under design. We are estimating \$17 million for construction.

Dallas distributed a handout to the Board with an update of crash data along the corridors. In the last five years for the period of 2007-2011, Dallas stated the information is in two categories, one is incapacitating injuries and that is when someone left the site in an ambulance, and the other category is fatalities. This northern corridor starting at I-40 down to the segment that is 4-lane divided, there have been five incapacitating injuries and no fatalities. In the area between the Antelope Wash down to Carrow Stephens, there have been 15 incapacitating crashes with six fatalities. Looking to Wikieup through the divided section, which is 4-lanes, there have been 25 incapacitating crashes and five fatalities. Over the five-year period, in this improved area, some of the crashes were where someone ran off the road, or someone fell asleep, not all of these were cross-over crashes.

Floyd Roehrich stated that Dallas is giving a lot of raw data, but remember the contributing factors. It cannot be assumed that it is the geometry of the road. There are a lot of issues that could have caused the crashes. The safety department continues to analyze these and consider what were the causes and effects of those accidents.

Dallas stated studies have shown that we are only going to affect those type of crashes by 12 percent. Engineering cannot fix all of the problems. We need to use enforcement and education and emergency respond as we fix this process. Engineering is only one leg of the option solutions.

Dallas stated that in the area between the 4-lane and SR71, there have been 17 incapacitating crashes that resulted in 7 fatalities and between SR71 and Wickenburg, there have been 10 incapacitating crashes that resulted 14 fatalities. Taking into account all this traffic information and the work that has been done to date, staff is proposing an implementation plan. To complete this corridor into a 4-lane divided and this is divided and not to make it interstate standards, we are looking at \$225 million. A possible implementation, there is Antelope Wash given it is under bid and it is moving forward. The Aguila section is currently under design and it is not in the program but looking at the safety subprogram, there are Highway Safety Improvement Program (HSIP) funds and staff feels they can fund it from the subprogram. FWHA has approved it for 100 percent HSIP funding and staff has the capacity to do that in FY15. Realistically the design will take up to 2015 to get it ready. Staff proposed to do the Carrow Stephens and it is in the program for 2016 and keep that moving forward. The Cane Springs will be starting design. With these three segments just south of the Bagdad turnoff, there will be a 4-lane divided segment the whole way. Staff often sees the issues when we go from the hourglass from 4-lane to 2-lane back to 4-lane. That would be three projects for that segment. The fifth priority is called Big Jim section. There were five incapacitating crashes with three fatalities. It takes off right where the 4-lane divided ends and immediately goes into a 2-lane. The Gap area is from just north of SR89 into Wickenburg. Here there were seven incapacitating crashes with four fatalities. Dallas said this is an area that has to be watched. It is not in the program. There is a very large development coming into the area and part of that development, they are putting in two intersections improvements. One at the intersection of 89 and 93 and the other intersection improvement is a little bit south on SR89. As that area develops, we will have to watch that corridor and see if that fixes some of the issues. We may still need to fix beyond. On all of this, it is very important that staff reports back to the Board of the conditions as they change. When we set the priority and build this corridor, those were the most dangerous areas and made the most sense to do that. Traffic changes over time and instead of getting into prioritize each segment of this corridor, it is premature that we need to focus on what is happening today and get five or six projects identified as we go to the next ones and look at what is the realistic and most important as we program the next ones as we go through this.

#### ITEM 3: SR 189 Study—Todd Emery, Deputy State Engineer for Statewide Transportation

Todd Emery presented the SR189 Design Concept Report and Environmental Assessment (DCR/EA) and its relationship to the previously conducted SR189/I-19 connector route study. Todd stated the possible funding of the future improvements and how Public Private Partnership (P3) options are being considered as part of the DCR/EA.

SR189/I-19 Connector Route Study was completed December 2008. The plan for increased traffic on SR189 between I-19 and the Mariposa POE as a result of the planned future expansion of the Mariposa POE and expected future regional growth. The connector route study looked at the following; improving the capacity and safety of SR189; the feasibility of a connector route between SR189 and I-19; and a combination of doing both. The study found that improvements to SR189 and a connector route between SR189 and I-19 were feasible and viable. The study did not look at SR189 between I-19 and Grande Avenue (B-19). The study did not consider Public Private Partnership (P3) in its alternatives analysis. The environmental impacts were not studied in detail for the alternatives looked at. Only an overview was conducted to find fatal flaws.

**MPOE Expansion** In March of 2009 it was announced that the Mariposa POE would be expanded using ARRA funds. The projects construction kicked off in late 2009 and early 2010. It is scheduled to be complete in the spring of 2014 with 8 commercial vehicle booths and 12 passenger privately owned vehicle (POV) booths). ADOT kicked off the SR189 DCR/EA in March of 2011.

**SR189 DCR/EA** Purpose and need to advance approved transportation planning objectives and facilitate CANAMEX goals through expanded traffic capacity to support the Mariposa POE expansion; to improve traffic capacity and flow on SR189 and related intersections through the year 2040; to reduce vehicle collisions through access management and intersection improvements; and to accommodate the potential for alternative funding sources such as tolling or user fees through Public Private Partnerships (P3).

**Development of alternatives.** There are three main categories of alternatives.

- SR189 corridor management
  - —Corridor Management Alternative 1, this alternative is in the connector route study with the exception of the section from I-19 to Grande Ave.
- Expressway to I-19 along SR189
  - —Expressway to I-19. We are looking at 3 variations of this alternative. This alternative was not in the connector route study but is a P3 viable alternative. Preliminary Alternative 2 Option 1 from Nogales POE to I-19 with Grade Separated Intersections.
- Connector route to I-19
  - —Connector Route. This alternative was included in the connector route study and is a P3 viable alternative. Preliminary Alternative 3 Option 1 Western TI Modifications.

SR 189 No-Build Alternative evaluates the impacts of making none of the proposed improvements and provides base-line against which all other alternatives are compared. It would not meet the project's purpose and need.

We are looking at these alternatives because under the Federal NEPA requirements, we must look at feasible, and viable options that meet the purpose and need. The connector route study showed that the connector alternative was feasible and viable. In order to meet the purpose and need we need to consider alternatives that could be P3 candidates. The expressway and the connector route alternatives could be P3 candidates. No funding sources have been identified or committed for final design and construction. Estimated costs are as follows:

Alternative 1: \$50 to \$60 million Alternative 2: \$150 to \$215 million Alternative 3: \$115 to \$145 million **Potential design and construction funding sources: State, Federal, and P3s.** Public Private Partnerships (P3) P3 viability studies are scheduled to commence in fall of 2012

- Level 1 P3 Traffic and Revenue Sketch Analysis and P3 Traffic Revenue Forecast will be prepared.
- Results will determine if P3 is reasonable and feasible.
- If P3 is viable, study will continue to move forward in the NEPA process.
- If P3 is not viable, alternative funding sources will need to be identified for the NEPA process to continue.
- Without P3, the recommended alternative could experience a lengthy wait for state and federal funding.
- A 2014 year of opening traffic study is being conducted to identify interim improvements that would help to alleviate 2014 traffic issues.

Motion to adjourn was made by Kelly Anderson and seconded by Victor Flores , in a voice vote, the motion carries.

**State Transportation Board** 

Meeting adjourned at 11:15 A.M. MST	
	Bobbie Lundstrom, Chairwoman

Floyd P. Roehrich, Jr., Deputy Director of Policy Arizona Department of Transportation

RES. NO.

2013-09-A-033

PROJECT:

089-B(203)A / 089 YV 320 H8039

HIGHWAY:

PRESCOTT - ASH FORK

SECTION:

South Chino Valley Limits - Deep Well Ranch Rd.

ROUTE NO.:

State Route 89

ENG. DIST.: COUNTY:

Prescott Yavapai

#### REPORT AND RECOMMENDATION

#### TO THE HONORABLE ARIZONA TRANSPORTATION BOARD:

Intermodal Transportation Division has made a thorough investigation concerning the establishment of new right of way as a state highway for the improvement of State Route 89 within the above referenced project.

The existing alignment was previously established as a state route, designated U. S. Route 89, by Resolution of the Arizona State Highway Commission, dated September 09, 1927, entered on Page 26 of its Official Minutes; and the Resolution dated October 28, 1933, on Page 414 of its Official Minutes, respecting the location, relocation and alteration of said roadway, established new and existing right of way as a state highway; subsequently, additional right of way for improvements established as a state highway by Resolution 60-25, dated July 21, 1959; and by Resolution 60-83, dated February 29, Thereafter, additional right of way for improvements designated as a state route by Arizona Transportation Board Resolution 2007-01-A-001, dated January 19, 2007; and by Resolution 2008-02-A-004, dated February 15, 2008; and was established as a state highway by Resolution and Amendment 2008-04-A-018, dated April 18, 2008; Resolution 2012-12-A-054 dated December 14, 2012, established additional right of way as a state route for improvements thereof.

New right of way is now needed for widening improvements for the convenience and safety of the traveling public. Accordingly, it is necessary to establish and acquire the new right of way as a state highway for this improvement project.

RES. NO. 2013-09-A-033

PROJECT: 089-B(203)A / 089 YV 320 H8039

HIGHWAY: PRESCOTT - ASH FORK

SECTION: South Chino Valley Limits - Deep Well Ranch Rd.

ROUTE NO.: State Route 89

ENG. DIST.: Prescott COUNTY: Yavapai

The new right of way to be established and acquired as a state highway for necessary improvements is depicted in Appendix "A" and delineated on maps and plans on file in the office of the State Engineer, Intermodal Transportation Division, Phoenix, Arizona, entitled "Right of Way Plans of the PRESCOTT - ASH FORK HIGHWAY, South Chino Valley Limits - Deep Wells Ranch Rd., Project 089 YV 320 H8039 / 089-B(203)A".

In the interest of public safety, necessity and convenience, I recommend that the new right of way depicted in Appendix "A" be established as a state highway.

I recommend the acquisition of the new right of way, pursuant to Arizona Revised Statutes Sections 28-7092 and 28-7094, an estate in fee, or such other interest as required, to include advance, future and early acquisition, exchanges, donations or such other interest as is required, including material for construction, haul roads and various easements necessary for or incidental to the improvements as delineated on said maps and plans.

I further recommend the immediate establishment of existing county, town and city roadways into the state highway system as a state highway which are necessary for or incidental to the improvement as delineated on said maps and plans, to be effective upon signing of this recommendation. This Resolution is considered the conveying document for such existing county, town and city roadways and no further conveyance is legally required.

RES. NO. 2013-09-A-033

PROJECT: 089-B(203)A / 089 YV 320 H8039

HIGHWAY: PRESCOTT - ASH FORK

SECTION: South Chino Valley Limits - Deep Well Ranch Rd.

ROUTE NO.: State Route 89

ENG. DIST.: Prescott COUNTY: Yavapai

Pursuant to Arizona Revised Statutes Section 28-7046, I recommend the adoption of a resolution making this recommendation effective.

Respectfully submitted,

JOHN S. HALIKOWSKI, Director Arizona Department of Transportation ARIZONA DEPARTMENT OF TRANSPORTATION 205 South 17th Avenue R/W Titles Section, MD 612E Phoenix, AZ 85007-3213

#### September 13, 2013

RES. NO. 2013-09-A-033

PROJECT: 089-B(203)A / 089 YV 320 H8039

HIGHWAY: PRESCOTT - ASH FORK

SECTION: South Chino Valley Limits - Deep Well Ranch Rd.

ROUTE NO.: State Route 89

ENG. DIST.: Prescott COUNTY: Yavapai

#### RESOLUTION OF ESTABLISHMENT

JOHN S. HALIKOWSKI, Director of the Arizona Department of Transportation, on September 13, 2013, presented and filed with this Transportation Board his written report under Arizona Revised Statutes Section 28-7046, recommending the establishment and acquisition of new right of way as a state highway for the improvement of State Route 89, as set forth in the above referenced project.

The new right of way to be established as a state highway and acquired for this improvement is depicted in Appendix "A" and delineated on maps and plans on file in the office of the State Engineer, Intermodal Transportation Division, Phoenix, Arizona, entitled "Right of Way Plans of the PRESCOTT - ASH FORK HIGHWAY, South Chino Valley Limits - Deep Wells Ranch Rd., Project 089 YV 320 H8039 / 089-B(203)A".

WHEREAS establishment as a state highway, and acquisition of the new right of way as an estate in fee, or such other interest as required, is necessary for this improvement, with authorization pursuant to Arizona Revised Statutes Sections 28-7092 and 28-7094, to include advance, future and early acquisition, exchanges and donations, including material for construction, haul roads and various easements in any property necessary for or incidental to the improvements as delineated on said maps and plans; and

WHEREAS because of these premises, this Board finds public safety, necessity and convenience require the recommended establishment and acquisition of the new right of way as a state highway needed for this improvement; and

RES. NO. 2013-09-A-033

PROJECT: 089-B(203)A / 089 YV 320 H8039

HIGHWAY: PRESCOTT - ASH FORK

SECTION: South Chino Valley Limits - Deep Well Ranch Rd.

ROUTE NO.: State Route 89

ENG. DIST.: Prescott COUNTY: Yavapai

WHEREAS the existing county, town or city roadways as delineated on said maps and plans are hereby established as a state highway by this resolution action and that no further conveying document is required; therefore, be it

RESOLVED that the recommendation of the Director is adopted and made part of this resolution; be it further

RESOLVED that the right of way depicted in Appendix "A" is hereby designated a state highway, to include any existing county, town or city roadways necessary for or incidental to the improvements as delineated on said maps and plans; be it further

RESOLVED that the Director is hereby authorized to acquire by lawful means, pursuant to Arizona Revised Statutes Sections 28-7092 and 28-7094, an estate in fee, or such other interest as required, to include advance, future and early acquisition, exchanges and donations, including material for construction, haul roads and various easements in any property necessary for or incidental to the improvements as delineated on said maps and plans; be it further

RESOLVED that written notice be provided to the County Board of Supervisors in accordance with Arizona Revised Statute 28-7043, and to the affected governmental jurisdictions for whose local existing roadways are being immediately established as a state highway herein; be it further

RES. NO. 2013-09-A-033

PROJECT: 089-B(203)A / 089 YV 320 H8039

HIGHWAY: PRESCOTT - ASH FORK

SECTION: South Chino Valley Limits - Deep Well Ranch Rd.

ROUTE NO.: State Route 89

ENG. DIST.: Prescott COUNTY: Yavapai

RESOLVED that the Director secure an appraisal of the property to be acquired and that necessary parties be compensated - with the exception of any existing county, town or city roadways being immediately established herein as a state highway. Upon failure to acquire said lands by other lawful means, the Director is authorized to initiate condemnation proceedings.

RES. NO. 2013-09-A-033

PROJECT: 089-B(203)A / 089 YV 320 H8039

HIGHWAY: PRESCOTT - ASH FORK

SECTION: SECTION: South Chino Val ROUTE NO.: State Route 89 South Chino Valley Limits - Deep Well Ranch Rd.

ENG. DIST.: Prescott COUNTY: Yavapai

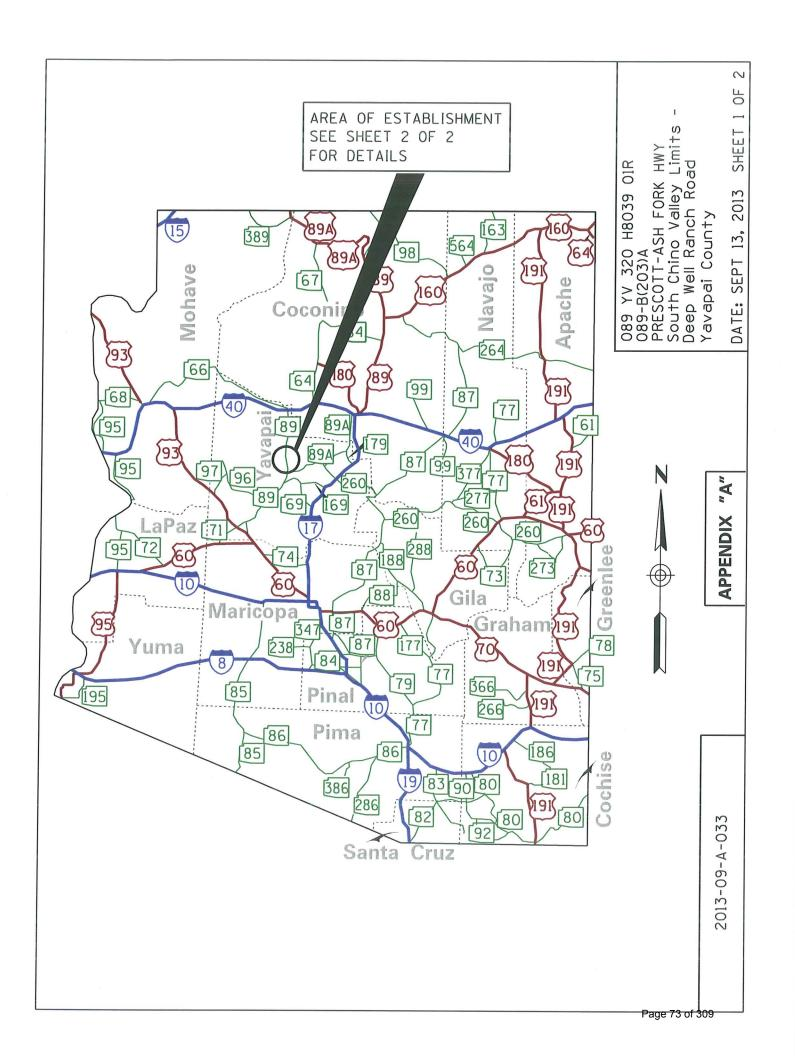
#### CERTIFICATION

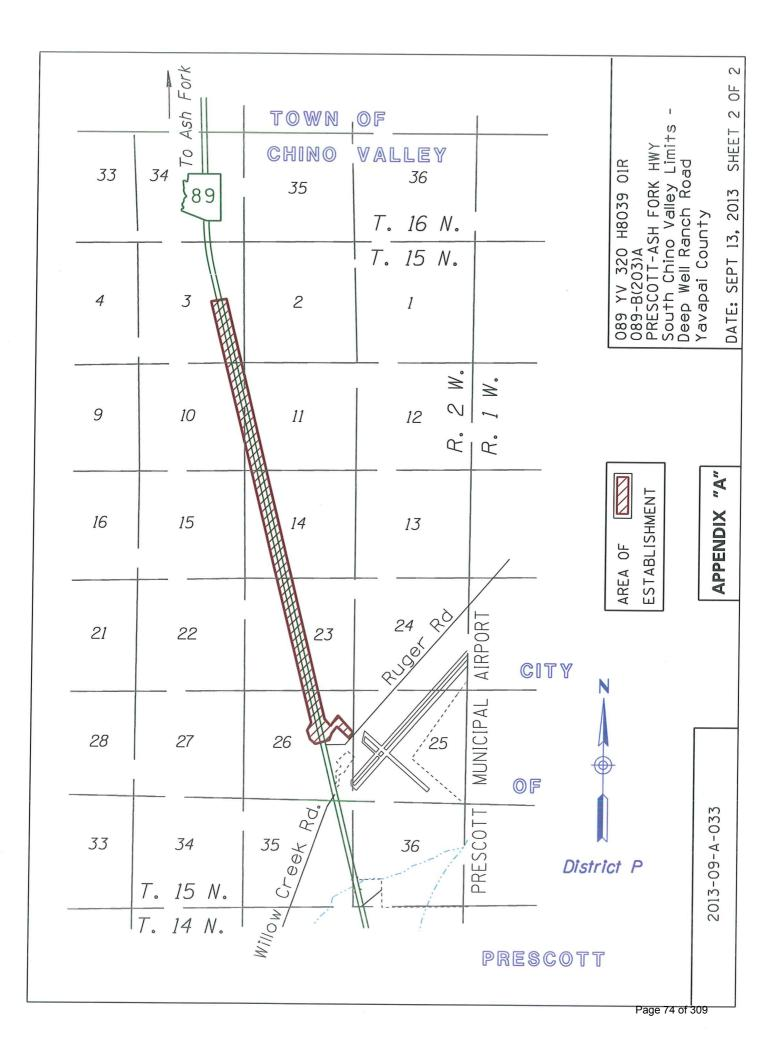
I, JOHN S. HALIKOWSKI, Director of the Arizona Department of Transportation, do hereby certify that the foregoing is a true and correct copy from the minutes of the Transportation Board made in official session on September 13, 2013.

IN WITNESS WHEREOF, I have hereunto set my hand and the official seal of the Transportation Board on September 13, 2013.

> JOHN S. HALIKOWSKI, Director Arizona Department of Transportation

Assistant Attorney General
Attorney for Department
of Transportation
Date 8/29/3





RES. NO. 2013-09-A-034 PROJECT: NON F.A. 80

HIGHWAY: KINGMAN - ASH FORK SECTION: Ash Fork Streets ROUTE NO.: State Route 40B

ENG. DIST.: Kingman COUNTY: Yavapai DISPOSAL: D-K-056

#### REPORT AND RECOMMENDATION

TO THE HONORABLE ARIZONA TRANSPORTATION BOARD:

The Intermodal Transportation Division has made a thorough investigation concerning the disposal of a portion of a highway right of way easement originally acquired for use within the above referenced project.

The existing alignment was previously established as a state route and state highway, designated U. S. Route 66, by Resolution of the Arizona State Highway Commission, dated September 09, 1927, entered on Page 26 of its Official Minutes. Additional right of way was established as a state highway for the location, relocation, alteration and widening of the Ash Fork Streets Section of said highway by the Commission's Resolution dated March 05, 1953, set forth on Page 53 of its Official Minutes; and subsequently by the Resolution dated July 22, 1954, shown on Page 36 of the Official Minutes; and by the Resolution dated August 20, 1954, shown on Page 39 of the Official Minutes. Thereafter, Arizona State Transportation Board Resolution 84-10-A-64, dated October 26, 1984, renumbered said U. S. Route 66 as State Route 66, with the overlapping designation of State Route Business 40 within the City of Ash Fork, and eliminated the U. S. Route designation throughout Yavapai County. This portion of highway was further designated as an Arizona Historic Route by Resolution 94-12-A-66, dated December 16, 1994.

RES. NO. 2013-09-A-034 PROJECT: NON F.A. 80

HIGHWAY: KINGMAN - ASH FORK SECTION: Ash Fork Streets ROUTE NO.: State Route 40B

ENG. DIST.: Kingman COUNTY: Yavapai DISPOSAL: D-K-056

Said portion of highway right of way easement is no longer required in the State Transportation System, nor will it be used for public highway purposes. Accordingly, I recommend that said portion of highway right of way easement be removed from the State Transportation System by the vacation and extinguishment thereof.

The portion of highway right of way easement to be vacated and extinguished was acquired by the instruments recorded March 05, 1953, in Book 12 of Official Records, Page 410; and recorded March 28, 1953, in Book 13 of Official Records, Page 312, records of Yavapai County, Arizona, and is depicted in Appendix "A" and delineated on maps and plans on file in the office of the State Engineer, Intermodal Transportation Division, Phoenix, Arizona, entitled: "Arizona Highway Department, KINGMAN - ASH FORK HWY., Ash Fork Streets, Project NON F.A. 80", and is depicted and delineated as shown in Appendix "A" attached hereto.

All other rights of way, easements and appurtenances thereto, subject to the provisions of Arizona Revised Statutes Section 28-7210, shall continue, as they existed prior to the disposal of the portion of easement right of way depicted in Appendix "A".

RES. NO.

2013-09-A-034

PROJECT:

NON F.A. 80

HIGHWAY:

KINGMAN - ASH FORK

SECTION:

Ash Fork Streets

ROUTE NO.: State Route 40B

ENG. DIST.: Kingman

COUNTY:

Yavapai

DISPOSAL:

D-K-056

Pursuant to Arizona Revised Statutes Sections 28-7046 and 28-7214, I recommend the adoption of a resolution making this recommendation effective.

Respectfully submitted,

ARIZONA DEPARTMENT OF TRANSPORTATION 205 South 17th Avenue R/W Titles Section, MD 612E Phoenix, AZ 85007-3213

## September 13, 2013

RES. NO. 2013-09-A-034 PROJECT: NON F.A. 80

HIGHWAY: KINGMAN - ASH FORK SECTION: Ash Fork Streets ROUTE NO.: State Route 40B

ENG. DIST.: Kingman COUNTY: Yavapai DISPOSAL: D-K-056

#### RESOLUTION OF DISPOSAL

JOHN S. HALIKOWSKI, Director of the Arizona Department of Transportation, on September 13, 2013, presented and filed with this Transportation Board his written report under Arizona Revised Statutes Sections 28-7046 and 28-7214, recommending disposal of a portion of a highway right of way easement from the State Transportation System by the vacation and extinguishment thereof.

The portion of highway right of way easement to be disposed is delineated on maps and plans on file in the office of the State Engineer, Intermodal Transportation Division, Phoenix, Arizona, entitled "Arizona Highway Department, KINGMAN - ASH FORK HWY., Ash Fork Streets, Project NON F.A. 80", and is depicted and delineated as shown in Appendix "A" attached hereto.

WHEREAS said portion of highway right of way easement is no longer needed for State transportation purposes, nor will it be used for public highway purposes; and

WHEREAS a remaining portion of highway right of way easement is still needed for State transportation purposes and is to be used for public highway purposes; and

WHEREAS because of these premises, this Board finds public convenience requires that said portion of highway right of way easement be removed from the State Transportation System by vacation and extinguishment; therefore be it

RES. NO. 2013-09-A-034

PROJECT: NON F.A. 80

HIGHWAY: KINGMAN - ASH FORK SECTION: Ash Fork Streets ROUTE NO.: State Route 40B

ENG. DIST.: Kingman COUNTY: Yavapai DISPOSAL: D-K-056

RESOLVED that the recommendation of the Director is adopted and made a part of this resolution; be it further

RESOLVED that the portion of highway right of way easement no longer needed for State transportation purposes, is removed by vacation and extinguishment from the State Transportation System; be it further

RESOLVED that the remaining portion of the highway right of way easement not being disposed herein shall remain in the State Transportation System for use as such.

RES. NO.

2013-09-A-034

PROJECT:

NON F.A. 80

HIGHWAY:

KINGMAN - ASH FORK

SECTION:

Ash Fork Streets

ROUTE NO.: State Route 40B

ENG. DIST.: Kingman

COUNTY:

Yavapai

DISPOSAL:

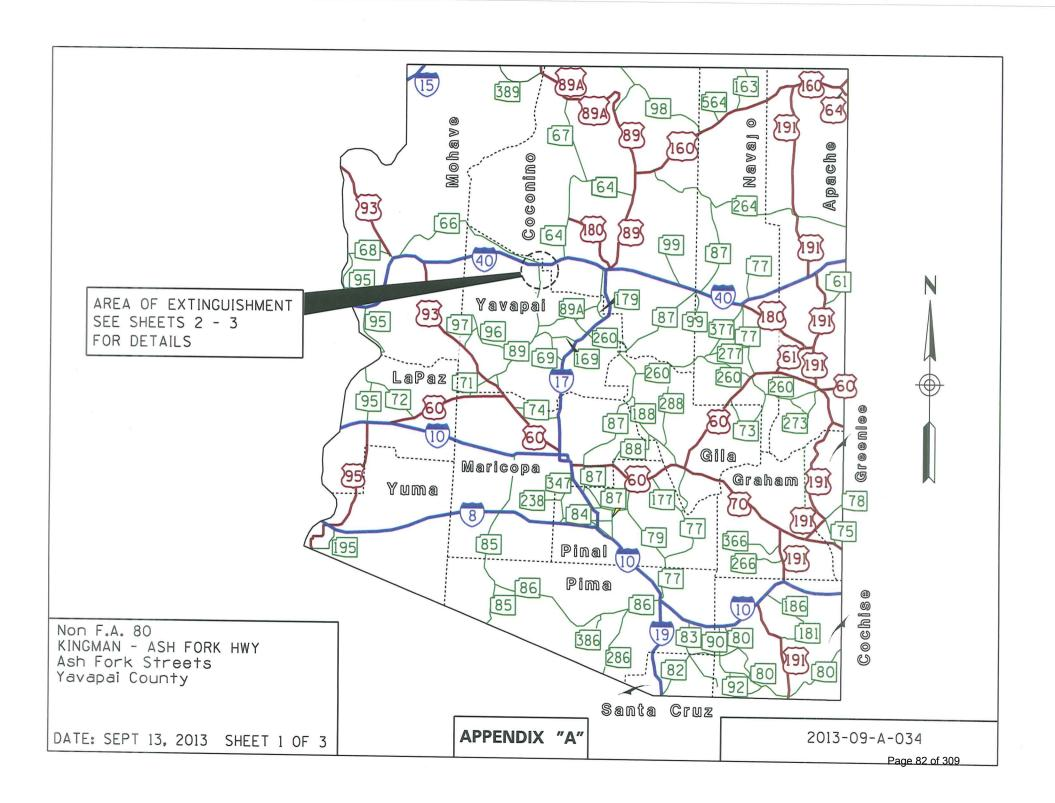
D-K-056

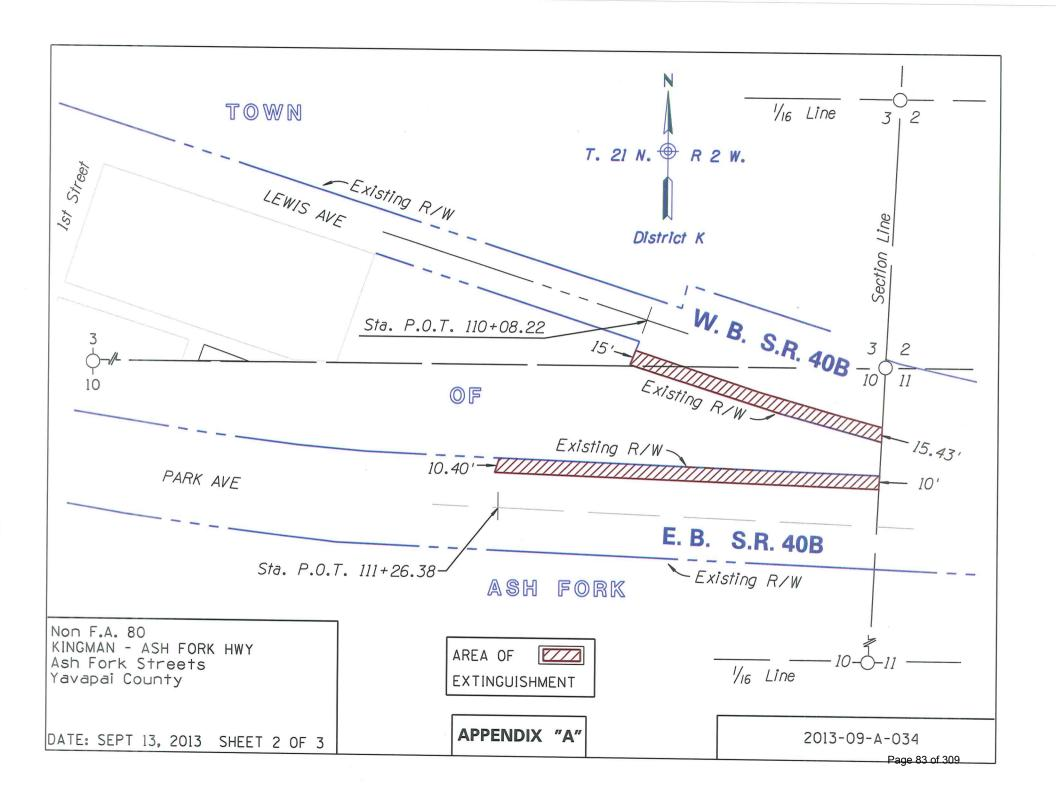
#### CERTIFICATION

I, JOHN S. HALIKOWSKI, Director of the Arizona Department of Transportation, do hereby certify that the foregoing is a true and correct copy from the minutes of the Transportation Board made in official session on September 13, 2013.

IN WITNESS WHEREOF, I have hereunto set my hand and the official seal of the Transportation Board on September 13, 2013.

Assistant Attorney General
Attorney for Department
of Transportation
Date 8/29/3





## APPENDIX "A"

#### PARCEL NO. 1:

That portion of the Southeast quarter of the Southeast quarter (SE¼SE¼) of Section 3 and of the Northeast quarter of the Northeast quarter (NE¼NE¼) of Section 10, Township 21 North, Range 2 West, Gila and Salt River Meridian, Yavapai County, Arizona, described as follows:

The southerly 15.00 feet of the existing right of way for Westbound State Route 40B (ASH FORK BUSINESS ROUTE) (Lewis Avenue), as measured at right angle to the existing southerly right of way line thereof, BEGINNING at a point left of Highway Engineer Station P.O.T. 110+08.22 of said Westbound State Route 40B and extending southeasterly for a distance of approximately 280 feet to the POINT OF ENDING at the East line of Section 10.

4,200 square feet, more or less.

#### PARCEL NO. 2:

That portion of the Northeast quarter of the Northeast quarter (NE¼NE¼) of Section 10, Township 21 North, Range 2 West, Gila and Salt River Meridian, Yavapai County, Arizona, described as follows:

The northerly 10.00 feet of the existing right of way for Eastbound State Route 40B (ASH FORK BUSINESS ROUTE) (Park Avenue), as measured at right angle to the existing northerly right of way line thereof, which lies between the East line of said Section 10 and the southerly prolongation of the westerly line of the property described in the Special Warranty Deed recorded December 31, 2007, in Book 4564, Page 255 of Official Records of Yavapai County, Arizona, described as BEGINNING on said existing northerly right of way line of Eastbound State Route 40B right of Highway Engineer Station P.O.T. 111+26.38 and going South 16°54'55" West 10.40 feet to the southerly line of said 10.00 foot strip; thence extending easterly for a distance of approximately 410 feet to the POINT OF ENDING at the East line of said Section 10.

4,097 square feet, more or less.

cg 8/06/13: H621301R D-K-056, Resolution No. 2013-09-A-034

RES. NO. 2013-09-A-036

PROJECT: 180-A(002)A / 180 CN 219 H5999 01R

HIGHWAY: FLAGSTAFF - VALLE

SECTION: Seachrist School - Fremont Drive

ROUTE NO.: U. S. Route 180

ENG. DIST.: Flagstaff COUNTY: Coconino

### REPORT AND RECOMMENDATION

## TO THE HONORABLE ARIZONA TRANSPORTATION BOARD:

The Intermodal Transportation Division has made a thorough investigation concerning the establishment of new right of way for the improvement of U. S. Route 180 within the above referenced project.

The existing alignment was previously established as a state route and state highway, designated State Route 164 by Arizona State Highway Commission Resolutions 61-6 and 61-7 both dated July 26, 1960; Executive decisions dated October 19, 1961 and October 23, 1961, renumbered and redesignated State Route 164 as U. S. Route 180; thereafter Arizona Transportation Board Resolution 89-06-A-51, dated June 16, 1989; and Resolution 89-11-A-88, dated November 17, 1989, established additional right of way as a state route and state highway for improvements; Resolution 2000-11-A-087, dated November 17, 2000, established additional right of way as a state route and state highway to construct a continuous two way left turn lane and bike lane to improve safety conditions for the traveling public.

New right of way is now needed to encompass previously constructed improvements made by the City of Flagstaff along U. S. Route 180, in accordance with Intergovernmental Agreement No. 02-126, dated June 04, 2003; and amendments thereto, dated September 21, 2005; and November 05, 2007. Accordingly, it is necessary to establish and acquire the new right of way as a state route and state highway for this improvement project.

RES. NO. 2013-09-A-036

PROJECT: 180-A(002)A / 180 CN 219 H5999 01R

HIGHWAY: FLAGSTAFF - VALLE

SECTION: Seachrist School - Fremont Drive

ROUTE NO.: U. S. Route 180

ENG. DIST.: Flagstaff COUNTY: Coconino

The new right of way to be established and acquired as a state route and state highway for necessary improvements is depicted in Appendix "A" and delineated on maps and plans on file in the office of the State Engineer, Intermodal Transportation Division, Phoenix, Arizona, entitled "Right of Way Plans of the FLAGSTAFF - VALLE HIGHWAY, Seachrist School - Fremont Drive, Project 180-A(002)A / 180 CN 219 H5999 01R".

In the interest of public safety, necessity and convenience, I recommend that the new right of way depicted in Appendix "A" be established as a state route and state highway.

I recommend the acquisition of the new right of way, pursuant to Arizona Revised Statutes Sections 28-7092 and 28-7094, an estate in fee, or such other interest as required, to include advance, future and early acquisition, exchanges, donations or such other interest as is required, including material for construction, haul roads and various easements necessary for or incidental to the improvements as delineated on said maps and plans.

I further recommend the immediate establishment of existing county, town and city roadways into the state highway system as a state route and state highway which are necessary for or incidental to the improvement as delineated on said maps and plans, to be effective upon signing of this recommendation. This Resolution is considered the conveying document for such existing county, town and city roadways and no further conveyance is legally required.

RES. NO. 2013-09-A-036

PROJECT: 180-A(002)A / 180 CN 219 H5999 01R

HIGHWAY: FLAGSTAFF - VALLE

SECTION: Seachrist School - Fremont Drive

ROUTE NO.: U. S. Route 180

ENG. DIST.: Flagstaff COUNTY: Coconino

Pursuant to Arizona Revised Statutes Section 28-7046, I recommend the adoption of a resolution making this recommendation effective.

Respectfully submitted,

ARIZONA DEPARTMENT OF TRANSPORTATION 205 South 17th Avenue R/W Titles Section, MD 612E Phoenix, AZ 85007-3213

#### September 13, 2013

RES. NO. 2013-09-A-036

PROJECT: 180-A(002)A / 180 CN 219 H5999 01R

HIGHWAY: FLAGSTAFF - VALLE

SECTION: Seachrist School - Fremont Drive

ROUTE NO.: U. S. Route 180

ENG. DIST.: Flagstaff COUNTY: Coconino

#### RESOLUTION OF ESTABLISHMENT

JOHN S. HALIKOWSKI, Director of the Arizona Department of Transportation, on September 13, 2013, presented and filed with this Transportation Board his written report under Arizona Revised Statutes Section 28-7046, recommending the establishment and acquisition of new right of way for the improvement of U. S. Route 180, as set forth in the above referenced project.

The new right of way, to be established as a state route and state highway, and acquired for this improvement is depicted in Appendix "A" and delineated on maps and plans on file in the office of the State Engineer, Intermodal Transportation Division, Phoenix, Arizona, entitled "Right of Way Plans of the FLAGSTAFF - VALLE HIGHWAY, Seachrist School - Fremont Drive, Project 180-A(002)A / 180 CN 219 H5999 01R".

WHEREAS establishment as a state route and state highway, and acquisition of the new right of way as an estate in fee, or such other interest as required, is necessary for this improvement, with authorization pursuant to Arizona Revised Statutes Sections 28-7092 and 28-7094, to include advance, future and early acquisition, exchanges and donations, including material for construction, haul roads and various easements in any property necessary for or incidental to the improvements as delineated on said maps and plans; and

RES. NO. 2013-09-A-036

PROJECT: 180-A(002)A / 180 CN 219 H5999 01R

HIGHWAY: FLAGSTAFF - VALLE

SECTION: Seachrist School - Fremont Drive

ROUTE NO.: U. S. Route 180

ENG. DIST.: Flagstaff COUNTY: Coconino

WHEREAS because of these premises, this Board finds public safety, necessity and convenience require the recommended establishment and acquisition of the new right of way as a state route and state highway to encompass previously constructed improvements made by the City of Flagstaff along U. S. Route 180, in accordance with Intergovernmental Agreement No. 02-126, dated June 04, 2003; and amendments thereto, dated September 21, 2005; and November 05, 2007; and

WHEREAS the existing county, town or city roadways as delineated on said maps and plans are hereby established as a state route and state highway by this Resolution action and that no further conveying document is required; therefore, be it

RESOLVED that the recommendation of the Director is adopted and made part of this resolution; be it further

RESOLVED that the right of way depicted in Appendix "A" is hereby designated a state route and state highway, to encompass previously constructed improvements made by the City of Flagstaff along U. S. Route 180, in accordance with Intergovernmental Agreement No. 02-126, dated June 04, 2003; and amendments thereto, dated September 21, 2005; and November 05, 2007, to include any existing county, town or city roadways necessary for or incidental to the improvements as delineated on said maps and plans; be it further

RES. NO. 2013-09-A-036

PROJECT: 180-A(002)A / 180 CN 219 H5999 01R

HIGHWAY: FLAGSTAFF - VALLE

SECTION: Seachrist School - Fremont Drive

ROUTE NO.: U. S. Route 180

ENG. DIST.: Flagstaff COUNTY: Coconino

RESOLVED that the Director is hereby authorized to acquire by lawful means, pursuant to Arizona Revised Statutes Sections 28-7092 and 28-7094, an estate in fee, or such other interest as required, to include advance, future and early acquisition, exchanges and donations, including material for construction, haul roads and various easements in any property necessary for or incidental to the improvements as delineated on said maps and plans; be it further

RESOLVED that written notice be provided to the County Board of Supervisors in accordance with Arizona Revised Statute 28-7043, and to the affected governmental jurisdictions for whose local existing roadways are being immediately established as a state route and state highway herein; be it further

RESOLVED that the Director secure an appraisal of the property to be acquired and that necessary parties be compensated — with the exception of any existing county, town or city roadways being immediately established herein as a state route and state highway. Upon failure to acquire said lands by other lawful means, the Director is authorized to initiate condemnation proceedings.

RES. NO.

2013-09-A-036

PROJECT:

180-A(002)A / 180 CN 219 H5999 01R

HIGHWAY:

FLAGSTAFF - VALLE

SECTION:

Seachrist School - Fremont Drive

ROUTE NO.:

U. S. Route 180

ENG. DIST.: Flagstaff

COUNTY:

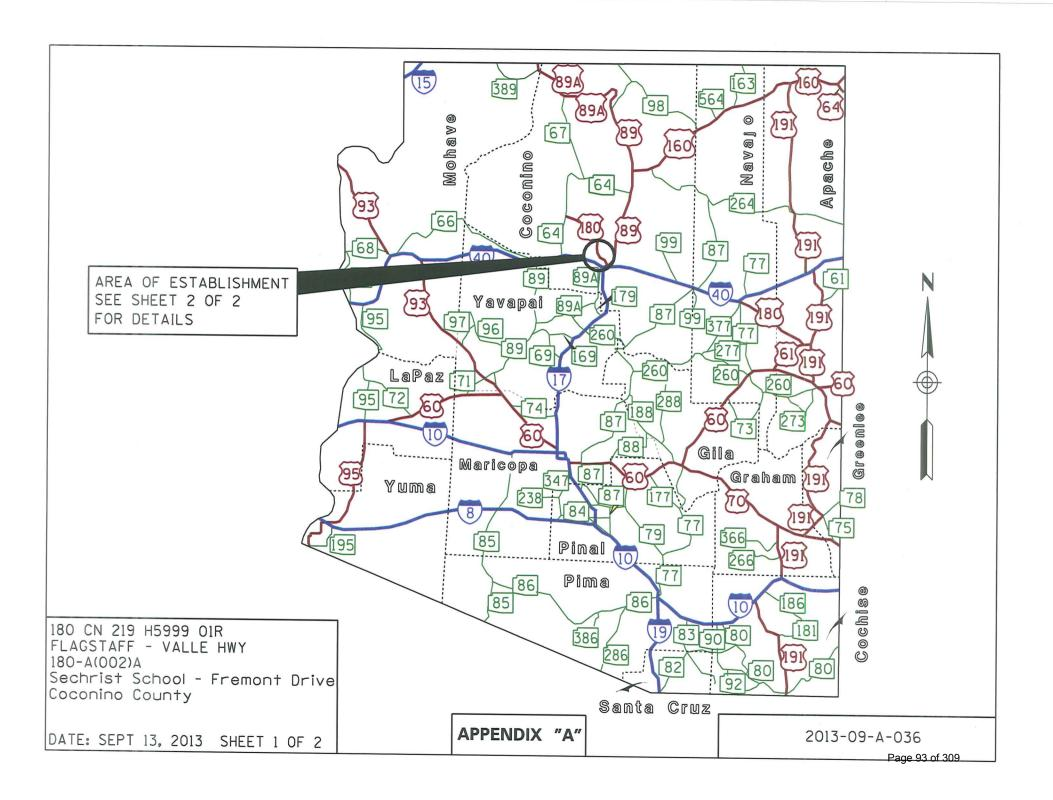
Coconino

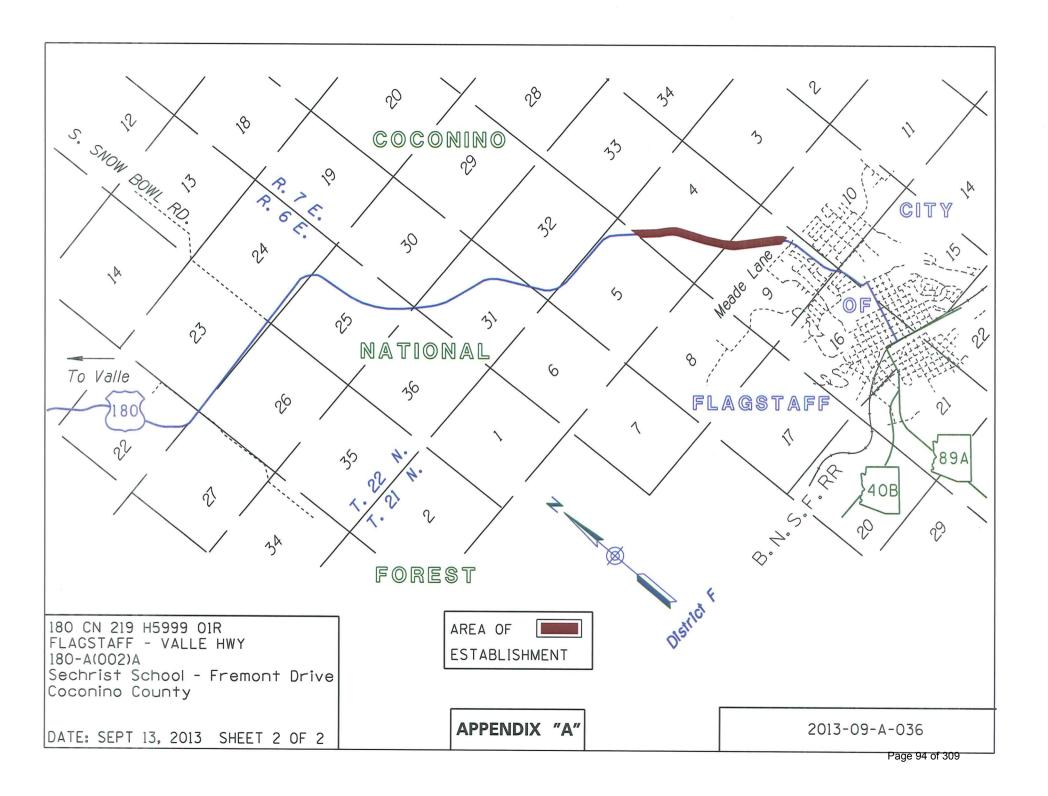
#### CERTIFICATION

I, JOHN S. HALIKOWSKI, Director of the Arizona Department of Transportation, do hereby certify that the foregoing is a true and correct copy from the minutes of the Transportation Board made in official session on September 13, 2013.

IN WITNESS WHEREOF, I have hereunto set my hand and the official seal of the Transportation Board on September 13, 2013.

Assistant Attorney General
Attorney for Department
of Transportation
Date 8/29/13





RES. NO. 2013-09-A-037

PROJECT: RAM 600-7-805 / 202L MA 000 H5383 01R

HIGHWAY: SANTAN FREEWAY

SECTION: Higley Road - Warner Road (Power Road T.I.)

ROUTE NO.: State Route 202 Loop

ENG. DIST.: Phoenix COUNTY: Maricopa DISPOSAL: D-M-439

#### REPORT AND RECOMMENDATION

## TO THE HONORABLE ARIZONA TRANSPORTATION BOARD:

The Intermodal Transportation Division has made a thorough investigation concerning the abandonment of certain right of way acquired for State Route 202 Loop to the County of Maricopa, to the Town of Gilbert, and to the City of Mesa, as their interests appear of record within the above referenced project.

The right of way to be abandoned was previously established by Resolution 85-04-A-34, dated April 26, 1985, which adopted and approved the State Route Plan for the Southeast Loop Freeway, and established the corridor as State Route 220; subsequently, Resolution 87-11-A-105, dated December 18, 1987, redesignated State Routes 217, 216, and part of 220, as State Route 202 Loop; and thereafter, a corridor of refined State Route Plan for the location of the future access controlled state highway was established by Resolution 89-01-A-06, dated January 16, 1989. This portion of the State Route Preliminary Transportation Corridor of the Santan Freeway, State Route 202 Loop, was established as an access controlled state highway by Resolution 2002-10-A-050, dated October 18, 2002, which was subsequently amended to establish additional right of way, due to design change, by Resolution 2003-12-A-077, dated December 19, 2003.

RES. NO. 2013-09-A-037

PROJECT: RAM 600-7-805 / 202L MA 000 H5383 01R

HIGHWAY: SANTAN FREEWAY

SECTION: Higley Road - Warner Road (Power Road T.I.)

ROUTE NO.: State Route 202 Loop

ENG. DIST.: Phoenix COUNTY: Maricopa DISPOSAL: D-M-439

The right of way is no longer needed for state transportation purposes. The County of Maricopa, the Town of Gilbert, and the City of Mesa have agreed to accept jurisdiction and ownership, as their interests appear of record, and maintenance of the right of way, in accordance with those certain Waivers of Advance Four-Year Notice of Abandonment dated July 17, July 22, and July 31, 2013, respectively. Accordingly, I recommend that the State's interest in the right of way be abandoned, subject to appurtenant, existing access control, which shall remain intact.

The right of way to be abandoned is delineated on maps and plans on file in the office of the State Engineer, Intermodal Transportation Division, Phoenix, Arizona, entitled: "Right of Way Plans of the SANTAN FREEWAY, Higley Road - Warner Road, Project 202L MA 000 H5383 01R / 600-7-805" between the engineering stations shown in Appendix "A" attached hereto. The abandoned right of way is subject to appurtenant, existing access control, which shall remain intact, as depicted in Appendix "A" and on said maps and plans.

I further recommend that the right of way depicted in Appendix "A" be removed from the State Highway System and abandoned to the County of Maricopa, to the Town of Gilbert, and to the City of Mesa, as their interests appear of record, in accordance with Arizona Revised Statutes Sections 28-7207 and 28-7209, and subject to appurtenant, existing access control, which shall remain intact;

RES. NO. 2013-09-A-037

PROJECT: RAM 600-7-805 / 202L MA 000 H5383 01R

HIGHWAY: SANTAN FREEWAY

SECTION: Higley Road - Warner Road (Power Road T.I.)

ROUTE NO.: State Route 202 Loop

ENG. DIST.: Phoenix COUNTY: Maricopa DISPOSAL: D-M-439

Pursuant to Arizona Revised Statutes Section 28-7046, I recommend that the Transportation Board adopt a resolution making this recommendation effective.

Respectfully submitted,

ARIZONA DEPARTMENT OF TRANSPORTATION 205 South 17th Avenue R/W Titles Section, MD 612E Phoenix, AZ 85007-3213

#### September 13, 2013

RES. NO. 2013-09-A-037

PROJECT: RAM 600-7-805 / 202L MA 000 H5383 01R

HIGHWAY: SANTAN FREEWAY

SECTION: Higley Road - Warner Road (Power Road T.I.)

ROUTE NO.: State Route 202 Loop

ENG. DIST.: Phoenix COUNTY: Maricopa DISPOSAL: D-M-439

#### RESOLUTION OF ABANDONMENT

JOHN S. HALIKOWSKI, Director of the Arizona Department of Transportation, on September 13, 2013, presented and filed with this Transportation Board his written report under Arizona Revised Statutes Section 28-7046, recommending the abandonment of certain right of way acquired for State Route 202 Loop to the County of Maricopa, to the Town of Gilbert, and to the City of Mesa, as their interests appear of record within the above referenced project.

The right of way to be abandoned is delineated on maps and plans on file in the office of the State Engineer, Intermodal Transportation Division, Phoenix, Arizona, entitled: "Right of Way Plans of the SANTAN FREEWAY, Higley Road - Warner Road, Project 202L MA 000 H5383 01R / 600-7-805" between the engineering stations shown in Appendix "A" attached hereto. The abandoned right of way is subject to appurtenant, existing access control, which shall remain intact, as depicted in Appendix "A" and on said maps and plans.

WHEREAS said right of way is no longer needed for state transportation purposes; and

WHEREAS the County of Maricopa, the Town of Gilbert, and the City of Mesa have agreed to accept jurisdiction and ownership, as their interests appear of record, and maintenance of the right of way, in accordance with those certain Waivers of Advance Four-Year Notice of Abandonment, dated July 17, July 22, and July 31, 2013, respectively; and

RES. NO. 2013-09-A-037

PROJECT: RAM 600-7-805 / 202L MA 000 H5383 01R

HIGHWAY: SANTAN FREEWAY

SECTION: Higley Road - Warner Road (Power Road T.I.)

ROUTE NO.: State Route 202 Loop

ENG. DIST.: Phoenix COUNTY: Maricopa DISPOSAL: D-M-439

WHEREAS this Board finds that public safety, necessity and convenience will be served by accepting the Director's report; therefore, be it

RESOLVED that the recommendation of the Director is adopted and made part of this resolution; be it further

RESOLVED that the right of way depicted in Appendix "A" is hereby removed from the State Highway System and abandoned to the County of Maricopa, to the Town of Gilbert, and to the City of Mesa, as their interests appear of record, in accordance with Arizona Revised Statutes Sections 28-7207 and 28-7209, and subject to appurtenant, existing access control, which shall remain intact; be it further

RESOLVED that the Director provide written notice to the County of Maricopa, to the Town of Gilbert, and to the City of Mesa, evidencing the abandonment of the State's interest.

RES. NO.

2013-09-A-037

PROJECT:

RAM 600-7-805 / 202L MA 000 H5383 01R

HIGHWAY:

SANTAN FREEWAY

SECTION:

Higley Road - Warner Road (Power Road T.I.)

ROUTE NO.:

State Route 202 Loop

ENG. DIST.: Phoenix COUNTY:

Maricopa

DISPOSAL:

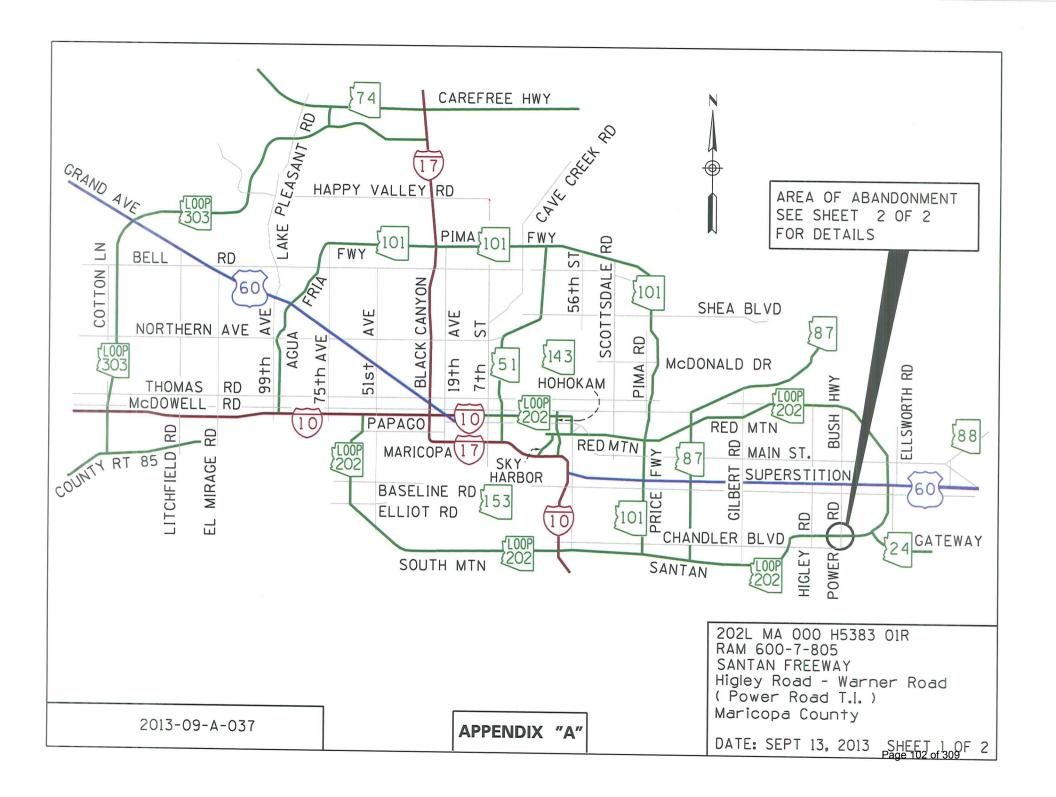
D-M-439

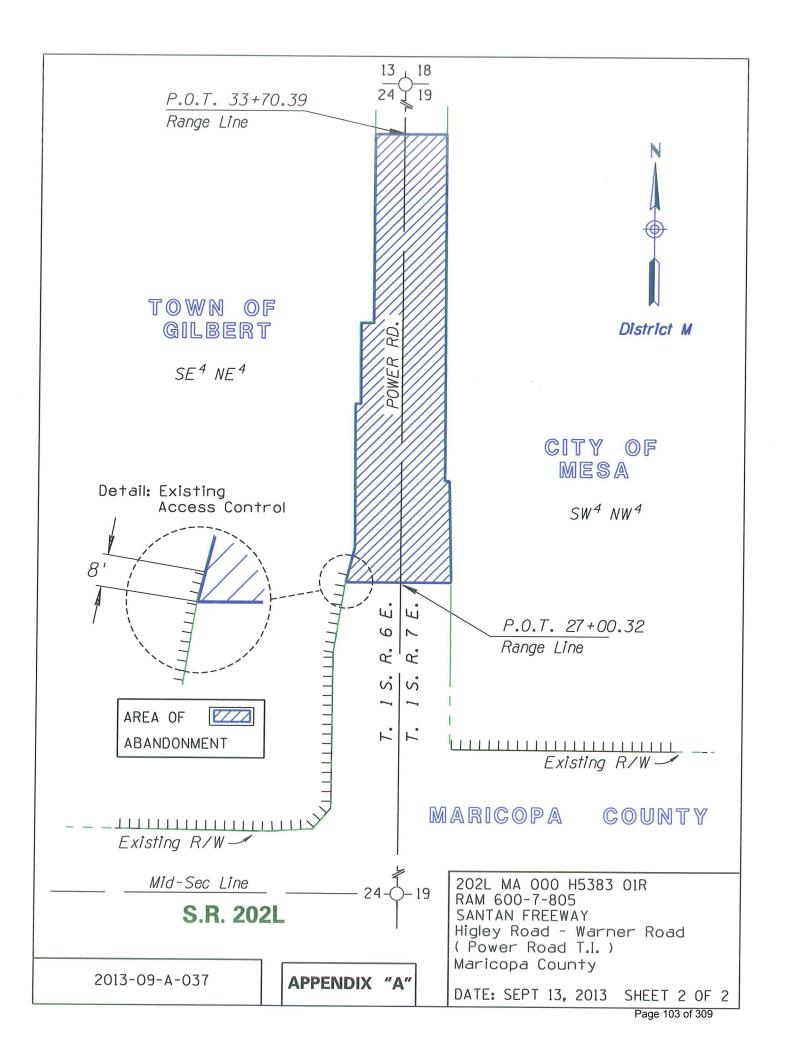
### CERTIFICATION

I, JOHN S. HALIKOWSKI, Director of the Arizona Department of Transportation, do hereby certify that the foregoing is a true and correct copy from the minutes of the Transportation Board made in official session on September 13, 2013.

IN WITNESS WHEREOF I have hereunto set my hand and the official seal of the Transportation Board on September 13, 2013.

Assistant Attorney General
Attorney for Department
of Transportation
Date 8/29/3





RES. NO.

2013-09-A-038

PROJECT:

089-B(209)A / 089 YV 330 H8278

HIGHWAY:

PRESCOTT - ASH FORK

SECTION:

Road 4 North Roundabout

ROUTE NO.:

State Route 89

ENG. DIST.:

Prescott

COUNTY:

Yavapai

#### REPORT AND RECOMMENDATION

## TO THE HONORABLE ARIZONA TRANSPORTATION BOARD:

The Intermodal Transportation Division has made a thorough investigation concerning the establishment and improvement of State Route 89 within the above referenced project.

The existing alignment was previously established as a state route and state highway by Resolution of the Arizona State Highway Commission dated September 09, 1927, entered on Page 26 of its Official Minutes; and the Resolution dated October 28, 1933, shown on Page 414 of its Official Minutes, established the location and relocation of the Prescott - Ash Fork Highway. Resolution 62-20, dated August 22, 1961, established a relocated alignment as a state highway; and Resolution 63-14, dated January 31, 1963, established additional right of way for widening and improvements as a state highway, thereafter amended by Resolution dated May 1966, for additional relocation and 06, improvements. Thereafter, Resolution 92-08-A-56, by the Arizona State Transportation Board, dated August 21, 1992, renumbered and redesignated this portion of U. S. 89 as State Route 89.

New right of way is needed for a roundabout to enhance convenience and safety for the traveling public. Accordingly, it is necessary to establish and acquire the new right of way for this improvement project.

RES. NO. 2013-09-A-038

PROJECT: 089-B(209)A / 089 YV 330 H8278

HIGHWAY: PRESCOTT - ASH FORK SECTION: Road 4 North Roundabout

ROUTE NO.: State Route 89

ENG. DIST.: Prescott COUNTY: Yavapai

The new right of way to be established and acquired for the improvements is depicted in Appendix "A" and delineated on maps and plans on file in the office of the State Engineer, Intermodal Transportation Division, Phoenix, Arizona, entitled "60% Design Plans, dated July 15, 2013, PRESCOTT - ASH FORK HIGHWAY".

In the interest of public safety, necessity and convenience, I recommend that the new right of way depicted in Appendix "A" be established and improved as a state route and that prior to construction the new right of way shall be established as a state highway.

I further recommend the acquisition of the new right of way, pursuant to Arizona Revised Statutes Sections 28-7092 and 28-7094, an estate in fee, or such other interest as required, to include advance, future and early acquisition, exchanges, donations or such other interest as is required, including material for construction, haul roads and various easements necessary for or incidental to the improvements as delineated on said maps and plans.

RES. NO.

2013-09-A-038

PROJECT:

089-B(209)A / 089 YV 330 H8278

HIGHWAY:

PRESCOTT - ASH FORK

SECTION:

Road 4 North Roundabout

ROUTE NO.:

State Route 89

ENG. DIST.:

Prescott

COUNTY:

Yavapai

Pursuant to Arizona Revised Statutes Section 28-7046, I recommend the adoption of a resolution making this recommendation effective.

Respectfully submitted,

ARIZONA DEPARTMENT OF TRANSPORTATION 205 South 17th Avenue R/W Titles Section, MD 612E Phoenix, AZ 85007-3213

September 13, 2013

RES. NO.

2013-09-A-038

PROJECT:

089-B(209)A / 089 YV 330 H8278

HIGHWAY:

PRESCOTT - ASH FORK

SECTION:

Road 4 North Roundabout

ROUTE NO.:

State Route 89

ENG. DIST.: COUNTY:

Prescott Yavapai

## RESOLUTION OF ESTABLISHMENT

JOHN S. HALIKOWSKI, Director of the Arizona Department of Transportation, on September 13, 2013, presented and filed with this Transportation Board his written report under Arizona Revised Statutes Section 28-7046, recommending the establishment and acquisition of new right of way for the improvement of State Route 89, as set forth in the above referenced project.

The new right of way to be established and acquired for this improvement is depicted in Appendix "A" and delineated on maps and plans on file in the office of the State Engineer, Intermodal Transportation Division, Phoenix, Arizona, entitled "60% Design Plans, dated July 15, 2013, PRESCOTT - ASH FORK HIGHWAY".

WHEREAS establishment as a state route, and acquisition of the new right of way as an estate in fee, or such other interest as required, is necessary for this improvement, with authorization pursuant to Arizona Revised Statutes Sections 28-7092 and 28-7094, to include advance, future and early acquisition, exchanges and donations, including material for construction, haul roads and various easements in any property necessary for or incidental to the improvements as delineated on said maps and plans; and

WHEREAS because of these premises, this Board finds public safety, necessity and convenience require the recommended establishment and acquisition of the new right of way needed for this improvement; therefore, be it

RES. NO. 2013-09-A-038

PROJECT: 089-B(209)A / 089 YV 330 H8278

HIGHWAY: PRESCOTT - ASH FORK SECTION: Road 4 North Roundabout

ROUTE NO.: State Route 89

ENG. DIST.: Prescott COUNTY: Yavapai

RESOLVED that the recommendation of the Director is adopted and made part of this resolution; be it further

RESOLVED that the right of way as depicted in Appendix "A" is hereby designated a state route and that prior to construction the new right of way shall be established as a state highway; be it further

RESOLVED that the Director is hereby authorized to acquire by lawful means, pursuant to Arizona Revised Statutes Sections 28-7092 and 28-7094, an estate in fee, or such other interest as required, to include advance, future and early acquisition, exchanges and donations, including material for construction, haul roads and various easements in any property necessary for or incidental to the improvements as delineated on said maps and plans; be it further

RESOLVED that the Director secure an appraisal of the property to be acquired and that necessary parties be compensated. Upon failure to acquire said lands by other lawful means, the Director is authorized to initiate condemnation proceedings.

RES. NO.

2013-09-A-038

PROJECT:

089-B(209)A / 089 YV 330 H8278

HIGHWAY:

PRESCOTT - ASH FORK

SECTION:

Road 4 North Roundabout

ROUTE NO.:

State Route 89

ENG. DIST.: Prescott

COUNTY:

Yavapai

#### CERTIFICATION

I, JOHN S. HALIKOWSKI, Director of the Arizona Department of Transportation, do hereby certify that the foregoing is a true and correct copy from the minutes of the Transportation Board made in official session on September 13, 2013.

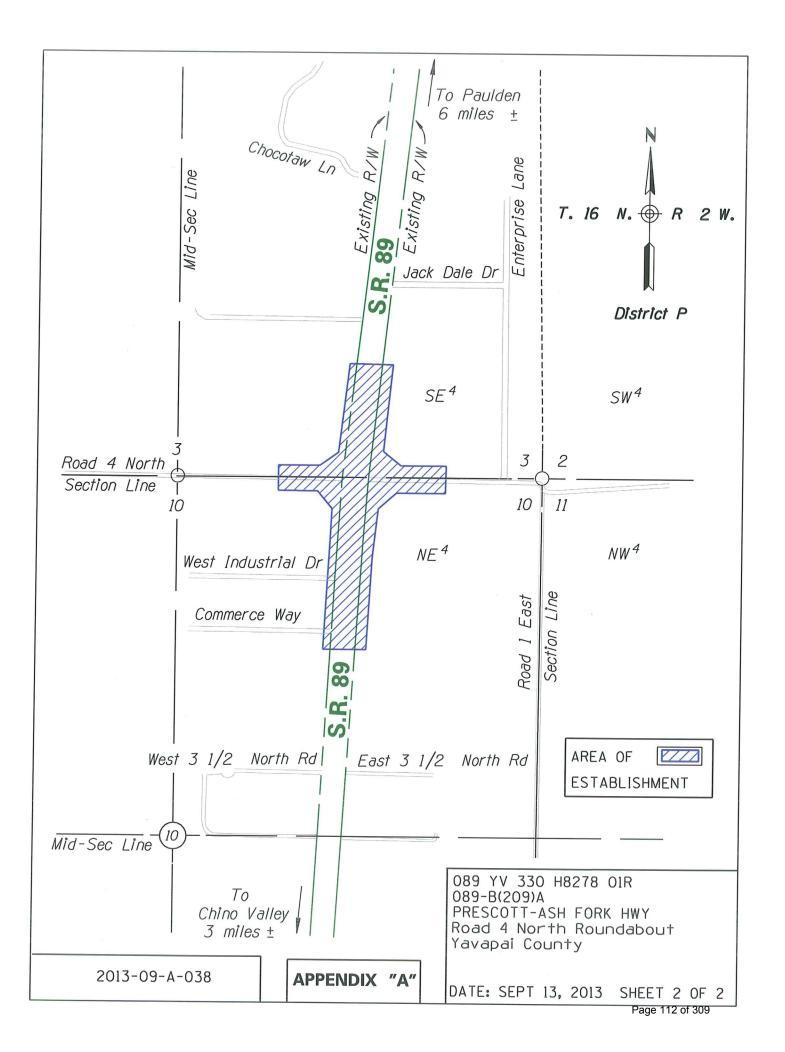
IN WITNESS WHEREOF, I have hereunto set my hand and the official seal of the Transportation Board on September 13, 2013.

> JOHN S. HALIKOWSKI, Director Arizona Department of Transportation

Assistant Attorney General
Attorney for Department
of Transportation
Date 8/29/3

AREA OF ESTABLISHMENT SEE SHEETS 2 - 3FOR DETAILS 15 [63 389 564 98 89A 0 Mohave 67 |avaj 89 **ache** 160 Coconino  $\mathbb{Z}$ 64 @ 264 66 180 \89\ 64 99 191 68 [87 77 97 96 % 89A 61 95 [79 93 89A 87 [99 95 89 69 [69 191 260 LaPaz [71 260 260 160 95 288 87 [188 Greenle 60 10 88 Gila Maricopa [87 Graham 2191 Yuma 78 [177 238 700 84 19 V75 79 366 [85 195 Pinal 191 10 266 77 Pima 86 86 [186] 85 Cochis (10) 19 83 90 80 181 386 286 1910 82 80 80 92 Santa Cruz 089 YV 330 H8278 OIR 089-B(209)A PRESCOTT-ASH FORK HWY Road 4 North Roundabout Yavapai County 2013-09-A-038 APPENDIX "A" DATE: SEPT 13, 2013 SHEET 1 OF 2

Page 111 of 309



RES. NO.

2013-09-A-039

PROJECT:

089-E(203)A / 089 CN 546 H8456 01R

HIGHWAY:

BITTER SPRINGS - UTAH STATE LINE

SECTION:

Page Roundabout - US Highway 89 - Haul Road

ROUTE NO.: ENG. DIST.: Flagstaff

U. S. Route 89

COUNTY:

Coconino

## REPORT AND RECOMMENDATION

## TO THE HONORABLE ARIZONA TRANSPORTATION BOARD:

Transportation Division has made a thorough Intermodal investigation concerning the establishment and improvement of a portion of U. S. Route 89 within the above referenced project.

This portion was previously established as a state route and state highway by Arizona Highway Commission Resolution 58-8, dated January 13, 1958; thereafter Arizona Transportation Transportation Resolution Board Resolution 2010-06-A-048, dated June 18, 2010 established additional right of way as a state route and state highway for improvements thereof.

This project involves improvements in and around the existing right of way. Temporary construction easements outside the existing right of way are needed for design change to enhance convenience and safety for the traveling public. Accordingly, it now necessary to establish and acquire the temporary construction easements needed.

The areas of temporary construction easement required for this improvement is depicted in Appendix "A" and delineated on maps and plans on file in the office of the State Engineer, Intermodal Transportation Division, Phoenix, Arizona, entitled "95% Design Plans, dated, April 24, 2013, BITTER SPRINGS - UTAH STATE LINE HIGHWAY".

RES. NO. 2013-09-A-039

PROJECT: 089-E(203)A / 089 CN 546 H8456 01R HIGHWAY: BITTER SPRINGS - UTAH STATE LINE

SECTION: Page Roundabout - US Highway 89 - Haul Road

ROUTE NO.: U. S. Route 89

ENG. DIST.: Flagstaff COUNTY: Coconino

In the interest of public safety, necessity and convenience, I recommend that the temporary construction easements depicted in Appendix "A" be acquired in order to improve this portion of U. S. Route 89.

I further recommend the acquisition of material for construction, haul roads and various easements necessary for or incidental to the improvement.

Pursuant to Arizona Revised Statutes Section 28-7046, I recommend the adoption of a resolution making this recommendation effective.

Respectfully submitted,

JOHN S. HALIKOWSKI, Director Arizona Department of Transportation ARIZONA DEPARTMENT OF TRANSPORTATION 205 South 17th Avenue R/W Titles Section, MD 612E Phoenix, AZ 85007-3213

#### September 13, 2013

RES. NO. 2013-09-A-039

PROJECT: 089-E(203)A / 089 CN 546 H8456 01R HIGHWAY: BITTER SPRINGS - UTAH STATE LINE

SECTION: Page Roundabout - US Highway 89 - Haul Road

ROUTE NO.: U. S. Route 89

ENG. DIST.: Flagstaff COUNTY: Coconino

#### RESOLUTION OF ESTABLISHMENT

JOHN S. HALIKOWSKI, Director of the Arizona Department of Transportation, on September 13, 2013, presented and filed with this Transportation Board his written report under Arizona Revised Statutes Section 28-7046, recommending the establishment of temporary construction easements necessary for the improvement of U. S. Route 89.

The areas of temporary construction easement required for this improvement is depicted in Appendix "A" and delineated on maps and plans on file in the office of the State Engineer, Intermodal Transportation Division, Phoenix, Arizona, entitled "95% Design Plans, dated, April 24, 2013, BITTER SPRINGS - UTAH STATE LINE HIGHWAY".

WHEREAS temporary construction easements are needed beyond the existing right of way due to design change to enhance convenience and safety for the traveling public; and

WHEREAS because of these premises, this Board finds that public safety, necessity and convenience require the recommended improvement of said highway; therefore, be it

RESOLVED that the recommendation of the Director is adopted and made a part of this resolution; be it further

RES. NO. 2013-09-A-039

PROJECT: 089-E(203)A / 089 CN 546 H8456 01R HIGHWAY: BITTER SPRINGS - UTAH STATE LINE

SECTION: Page Roundabout - US Highway 89 - Haul Road

ROUTE NO.: U. S. Route 89

ENG. DIST.: Flagstaff COUNTY: Coconino

RESOLVED that the Director is hereby authorized to acquire by lawful means including condemnation authority, in accordance with Arizona Revised Statutes Section 28-7092, temporary construction easements or such other interest as is required, including material for construction, haul roads, and various easements in any property necessary for or incidental to the improvements as delineated on said maps and plans; be it further

RESOLVED that the Director compensate the necessary parties for the Temporary Construction Easements to be acquired. Upon failure to acquire said lands by other lawful means, the Director is authorized to initiate condemnation proceedings.

RES. NO.

2013-09-A-039

PROJECT:

089-E(203)A / 089 CN 546 H8456 01R

HIGHWAY:

BITTER SPRINGS - UTAH STATE LINE

SECTION:

Page Roundabout - US Highway 89 - Haul Road

ROUTE NO.: U. S. Route 89

COUNTY:

ENG. DIST.: Flagstaff Coconino

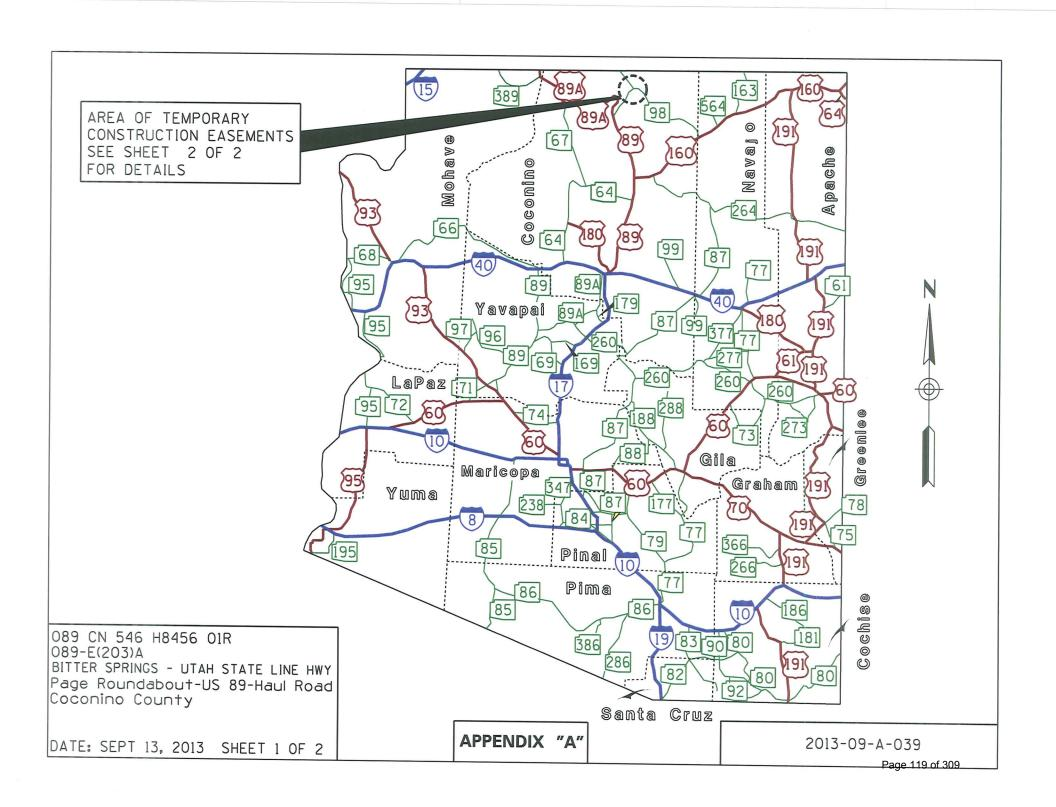
## CERTIFICATION

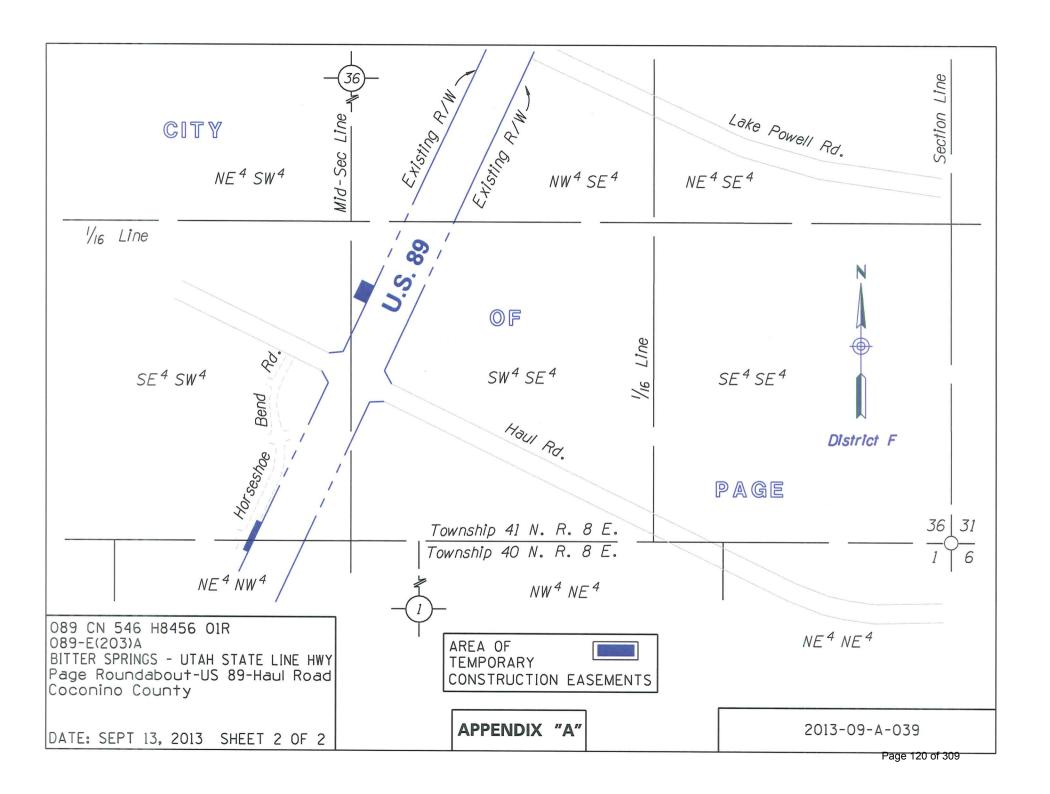
I, JOHN S. HALIKOWSKI, Director of the Arizona Department of Transportation, do hereby certify that the foregoing is a true and correct copy from the minutes of the Transportation Board made in official session on September 13, 2013.

IN WITNESS WHEREOF, I have hereunto set my hand and the official seal of the Transportation Board on September 13, 2013.

> JOHN S. HALIKOWSKI, Director Arizona Department of Transportation

Assistant Attorney General
Attorney for Department
of Transportation
Date 8/29/3





RES. NO. 2013-09-A-040

PROJECTS: STP-600-8(4) / 202L MA 013 H0875 02R; and

STP-600-8(7) / 202L MA 016 H3878 01R

HIGHWAY: RED MOUNTAIN FREEWAY

SECTIONS: Red Mtn - 101L - McKellips; and McKellips Road -

Country Club Drive (McKellips Road T. I.)

ROUTE NO.: State Route 202 Loop

ENG. DIST.: Phoenix COUNTY: Maricopa

#### REPORT AND RECOMMENDATION

#### TO THE HONORABLE ARIZONA TRANSPORTATION BOARD:

The Intermodal Transportation Division has made a thorough investigation concerning the amended establishment and improvement of State Route 202 Loop within the above referenced projects.

The existing alignment was previously adopted and approved as the State Route Plan for the Red Mountain Freeway, and established as State Route 216 by Arizona State Transportation Board Resolution 85-04-A-32, dated April 26, 1985; subsequently, Resolution 87-11-A-105, dated December 18, 1987, redesignated State Routes 217, 216, and part of 220, as State Route 202 Loop; and thereafter, a corridor of refined State Route Plan of the Red Mountain Freeway for the location of the future access controlled state highway, with advance acquisition authority, was established by Resolution 88-12-A-115, dated December 16, 1988. This portion of State Route 202 Loop was established as an access controlled state highway by Resolution 98-11-A-055, dated November 20, 1998. portion of the new right of way for these improvements was previously established as a state route and state highway by Arizona State Transportation Board Resolution 2013-06-A-028, dated June 14, 2013, which is being amended herein.

Due to design change, the area to be acquired has been modified. It is now necessary to amend the previous resolution to show the design change.

RES. NO. 2013-09-A-040

PROJECTS: STP-600-8(4) / 202L MA 013 H0875 02R; and

STP-600-8(7) / 202L MA 016 H3878 01R

HIGHWAY: RED MOUNTAIN FREEWAY

SECTIONS: Red Mtn - 101L - McKellips; and McKellips Road -

Country Club Drive (McKellips Road T. I.)

ROUTE NO.: State Route 202 Loop

ENG. DIST.: Phoenix COUNTY: Maricopa

The amended right of way is depicted in Appendix "A" and delineated on maps and plans on file in the office of the State Engineer, Intermodal Transportation Division, Phoenix, Arizona, entitled: "Right of Way Plan of the RED MOUNTAIN FREEWAY (SR 202L), Project 202L MA 013 H0875 02R / STP-600-8(4)"; and on maps and plans entitled: "Right of Way Plan of the RED MOUNTAIN FREEWAY (SR 202L), McKellips Road - Country Club Drive, Project 202L MA 016 H3878 01R / STP-600-8(7)"; and on "15% Design Plans for the RED MOUNTAIN FREEWAY, McKellips Road T.I., dated March 10, 2013, Project 202L MA 009 H8169", a design/build project.

In the interest of public safety, necessity, and convenience, I recommend the amendment of Resolution 2013-06-A-028, dated June 14, 2013, recorded June 19, 2013, in Document No. 20130563049, records of Maricopa County, Arizona, and that the modified area of right of way depicted in Appendix "A" be established and improved as a state route and state highway.

I further recommend the acquisition of the modified right of way, material for construction, haul roads and various easements necessary for or incidental to the improvement.

RES. NO.

2013-09-A-040

PROJECTS:

STP-600-8(4) / 202L MA 013 H0875 02R; and STP-600-8(7) / 202L MA 016 H3878 01R

HIGHWAY:

RED MOUNTAIN FREEWAY

SECTIONS:

Red Mtn - 101L - McKellips; and McKellips Road -

Country Club Drive (McKellips Road T. I.)

ROUTE NO.:

State Route 202 Loop

ENG. DIST.:

Phoenix

COUNTY:

Maricopa

Pursuant to Arizona Revised Statutes Section 28-7046, I recommend adoption of a resolution making this recommendation the effective.

Respectfully submitted,

JOHN S. HALIKOWSKI, Director Arizona Department of Transportation ARIZONA DEPARTMENT OF TRANSPORTATION 205 South 17th Avenue R/W Titles Section, MD 612E Phoenix, AZ 85007-3213

#### September 13, 2013

RES. NO.

2013-09-A-040

PROJECTS:

STP-600-8(4) / 202L MA 013 H0875 02R; and

STP-600-8(7) / 202L MA 016 H3878 01R

HIGHWAY:

RED MOUNTAIN FREEWAY

SECTIONS:

Red Mtn - 101L - McKellips; and McKellips Road -

Country Club Drive (McKellips Road T. I.)

ROUTE NO.:

State Route 202 Loop

ENG. DIST.: COUNTY:

Phoenix Maricopa

#### AMENDED RESOLUTION OF ESTABLISHMENT

JOHN S. HALIKOWSKI, Director of the Arizona Department of Transportation, on September 13, 2013, presented and filed with this Transportation Board his written report under Arizona Revised Statutes Section 28-7046, recommending the amendment of Resolution 2013-06-A-028, dated June 14, 2013, recorded June 19, 2013, in Document No. 20130563049, records of Maricopa County, Arizona, to show a design change.

The amended right of way is depicted in Appendix "A", and delineated on maps and plans on file in the office of the State Engineer, Intermodal Transportation Division, Phoenix, Arizona, entitled: "Right of Way Plan of the RED MOUNTAIN FREEWAY (SR 202L), Project 202L MA 013 H0875 02R / STP-600-8(4)"; and on maps and plans entitled: "Right of Way Plan of the RED MOUNTAIN FREEWAY (SR 202L), McKellips Road - Country Club Drive, Project 202L MA 016 H3878 01R / STP-600-8(7)"; and on "15% Design Plans for the RED MOUNTAIN FREEWAY, McKellips Road T.I., dated March 10, 2013, Project 202L MA 009 H8169", a design/build project.

WHEREAS the design change requires a modification of the area to be acquired; and

WHEREAS public safety, necessity and convenience require the recommended amendment of Resolution 2013-06-A-028, dated June 14, 2013, recorded June 19, 2013, in Document No. 20130563049, records of Maricopa County, Arizona, to show said design change; therefore, be it

RES. NO.

2013-09-A-040

PROJECTS:

STP-600-8(4) / 202L MA 013 H0875 02R; and

STP-600-8(7) / 202L MA 016 H3878 01R

HIGHWAY:

RED MOUNTAIN FREEWAY

SECTIONS:

Red Mtn - 101L - McKellips; and McKellips Road -

Country Club Drive (McKellips Road T. I.)

ROUTE NO.:

State Route 202 Loop

ENG. DIST.:

Phoenix

COUNTY:

Maricopa

RESOLVED that the recommendation of the Director is adopted and made a part of this resolution; be it further

RESOLVED that Resolution 2013-06-A-028 is hereby amended, and that the modified area of right of way is designated a state route and state highway; be it further

RESOLVED that the Director is authorized to acquire by lawful means, including exchanges, in accordance with Arizona Revised Statutes Section 28-7092, an estate in fee, or such other interest as is required, including material for construction, haul roads, and various easements in any property necessary for or incidental to the improvements as delineated on said maps and plans; be it further

RESOLVED that the Director secure an appraisal of the property to be acquired and that necessary parties be compensated. Upon failure to acquire the lands by other lawful means, the Director is authorized to initiate condemnation proceedings.

RES. NO.

2013-09-A-040

PROJECTS:

STP-600-8(4) / 202L MA 013 H0875 02R; and

STP-600-8(7) / 202L MA 016 H3878 01R

HIGHWAY:

RED MOUNTAIN FREEWAY

SECTIONS:

Red Mtn - 101L - McKellips; and McKellips Road -

Country Club Drive (McKellips Road T. I.)

ROUTE NO.:

State Route 202 Loop

ENG. DIST.: COUNTY:

Phoenix Maricopa

#### CERTIFICATION

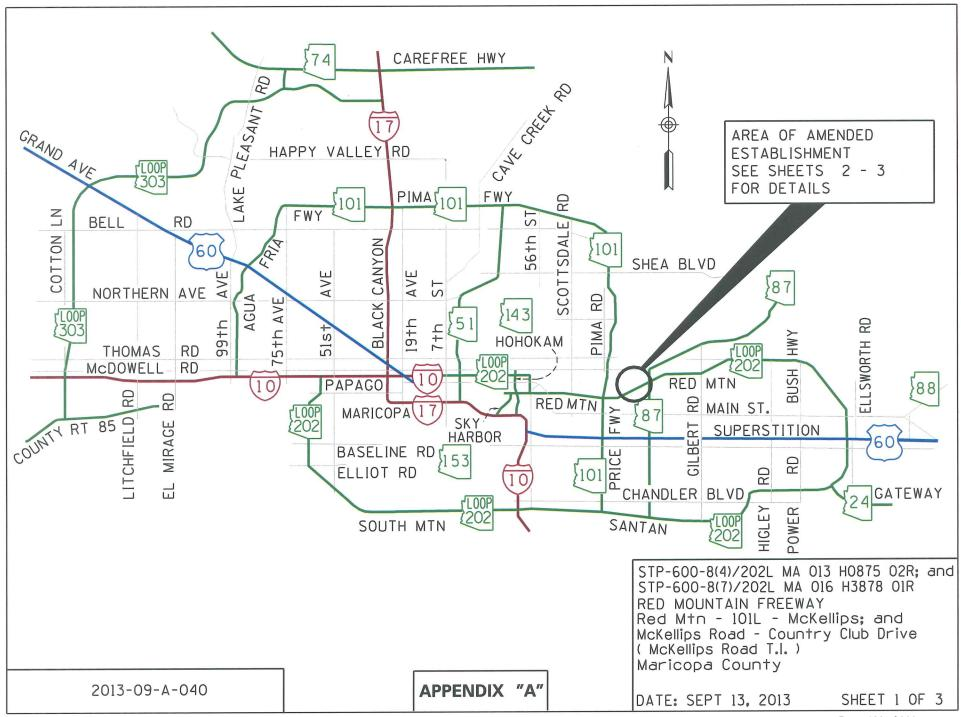
I, JOHN S. HALIKOWSKI, Director of the Arizona Department of Transportation, do hereby certify that the foregoing is a true and correct copy from the minutes of the Transportation Board made in official session on September 13, 2013.

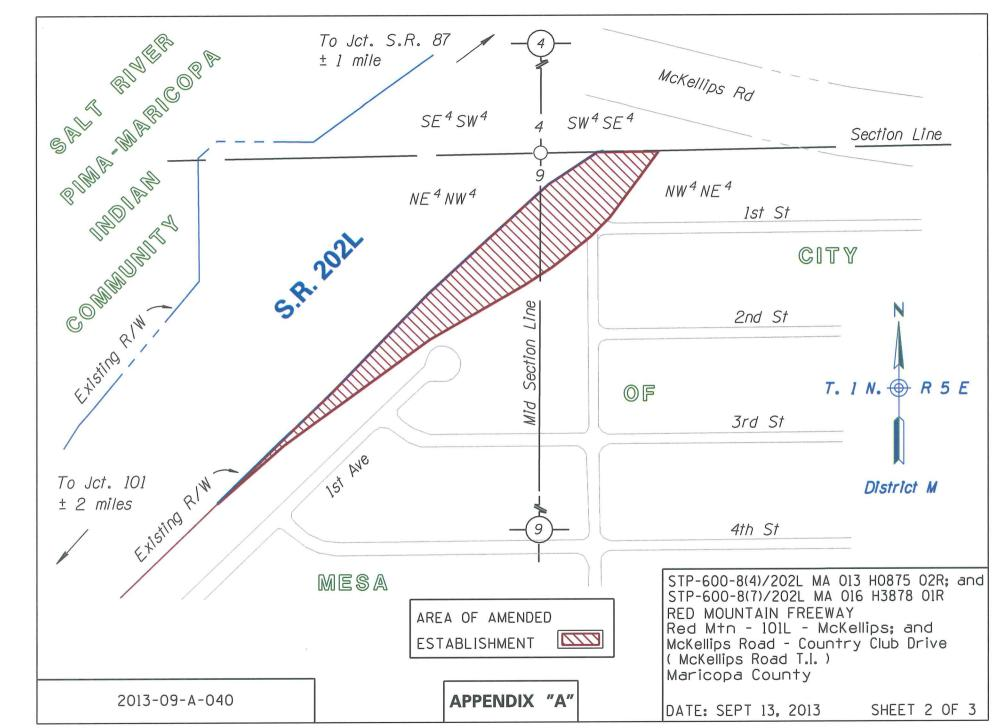
IN WITNESS WHEREOF I have hereunto set my hand and the official seal of the Transportation Board on September 13, 2013.

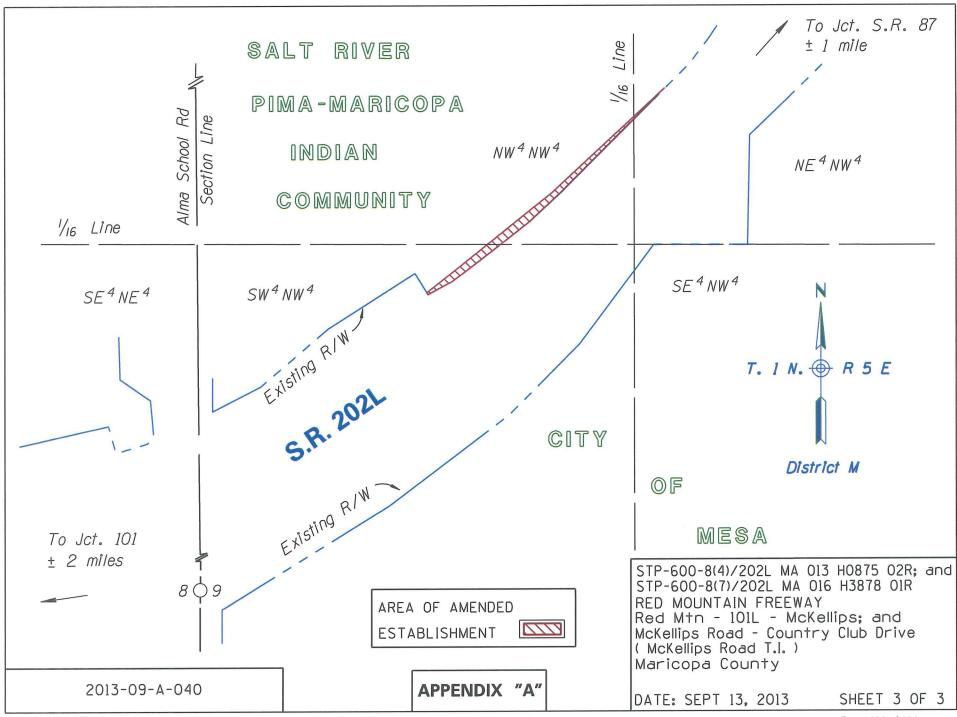
JOHN S. HALIKOWSKI, Director Arizona Department of Transportation

Assistant Attorney General Attorney for Department of Transportation

Date 8/28/7







#### FY 2014 - 2018 Airport Development Program—Requested Modifications

Airports - Projects: \*Items 6a and 6b

**Project Modifications:** \*Items 6c through 6v

New Projects: \*Items 6w through 6ae

#### Airports—New Projects

\*ITEM 6a: AIRPORT NAME: Payson Page 143

SPONSOR: Town of Payson

AIRPORT CATEGORY: Public GA

SCHEDULE: FY 2014 – 2018

PROJECT #: E4F1S

PROGRAM AMOUNT: New Project
PROJECT MANAGER: Nancy Wiley

PROJECT DESCRIPTION: Design Echo Apron Expansion (approx. 5,150 sy)

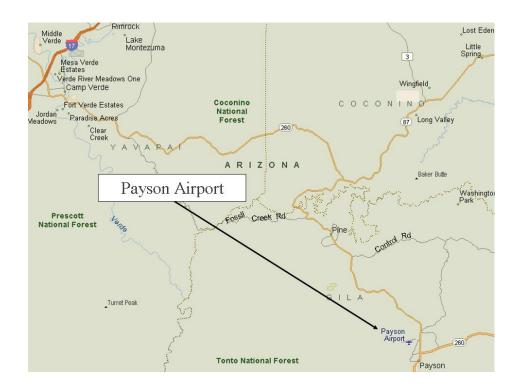
REQUESTED ACTION: Recommend STB approval.

FUNDING SOURCES: \$54,636

 Sponsor
 \$2,682

 State
 \$2,682

Total Program \$60,000



\*ITEM 6b: AIRPORT NAME: Glendale Municipal Page 144

SPONSOR: City of Glendale

AIRPORT CATEGORY: Reliever

SCHEDULE: FY 2014 – 2018

PROJECT #: E4S1T

PROGRAM AMOUNT: New Project

PROJECT MANAGER: Nancy Wiley

PROJECT DESCRIPTION: Design Terminal Parking Apron Rehabilitation Phase 1. Design

relocation of lighting, edge lighting and electrical for entire apron.

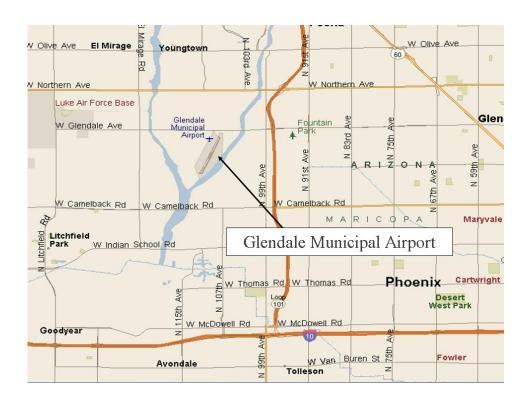
REQUESTED ACTION: Recommend STB approval.

FUNDING SOURCES: FAA \$0

**Sponsor** \$30,000

**State** \$270,000

Total Program \$300,000



# FY 2014 – 2018 Transportation Facilities Construction Program Requested Modifications

**Project Modifications:** 

\*ITEM 6c: COUNTY: Maricopa Page 145

DISTRICT: Phoenix Construction

SCHEDULE: FY 2014

SECTION: MAG Region wide

PROGRAM AMOUNT: \$ 900,000
PROJECT MANAGER: Farzana Yasmin

PROJECT: M503714X, Item # 42014

JPA: 01-002 with the Arizona Department of Public Safety

REQUESTED ACTION: Increase the funding by \$900,000 to \$1,800,000 in the Highway Con-

struction Program. **Funds are available from the FY 2014 RTP Cash flow.** Approved at the MAG Regional Council meeting on August 21, 2013.

NEW PROGRAM AMOUNT: \$ 1,800,000

\*ITEM 6d: ROUTE NO: I-40 @ MP 72.0 Page 146

COUNTY: Mohave
DISTRICT: Kingman
SCHEDULE: FY 2014

SECTION: Junction US 93 to MP 74

TYPE OF WORK: Design Pavement Preservation

PROGRAM AMOUNT: \$ 320,000

PROJECT MANAGER: Larry Doescher

PROJECT: 01D, Item # 24714

1 1103201. 01D, 11011111 24714

REQUESTED ACTION: Delete the design project for \$320,000 from the Highway Construction

Program. Transfer funds to the FY 2014 Construction Preparation:

Technical Engineering Group Fund #70014.

NEW PROGRAM AMOUNT: \$ 00

\*ITEM 6e: ROUTE NO: I-40 @ MP 74.0 Page 148

COUNTY: Mohave
DISTRICT: Kingman
SCHEDULE: FY 2014

SECTION: Highway 141 Junction - Silver Springs Road (WB)

TYPE OF WORK: Design Pavement Preservation

PROGRAM AMOUNT: \$ 640,000
PROJECT MANAGER: Larry Doescher

PROJECT: H860401D, Item # 24914

REQUESTED ACTION: Decrease design project by \$280,000 to \$360,000 in the Highway Con-

struction Program. **Transfer funds to the FY 2014 Construction Preparation: Technical Engineering Fund #70014.** Change the project name to "US 93 to Silver Springs Road." Expand project limits to EB MP 71.5 to

74.0 and WB MP 71.5 to 79.5.

NEW PROGRAM AMOUNT: \$ 360,000

\*ITEM 6f: ROUTE NO: I-40 @ MP 86.0 Page 150

COUNTY: Mohave
DISTRICT: Kingman
SCHEDULE: FY 2014

SECTION: Willow TI to Markham Wash

TYPE OF WORK: Design Pavement Preservation

PROGRAM AMOUNT: \$ 320,000

PROJECT MANAGER: Larry Doescher

PROJECT: 01D, Item # 25014

REQUESTED ACTION: Delete the design project for \$320,000 from the Highway Construction

Program. Transfer funds to the FY 2014 Construction Preparation: Tech-

nical Engineering Group Fund #70014.

NEW PROGRAM AMOUNT: \$ 00

\*ITEM 6g: ROUTE NO: I-40 @ MP 87.0 Page 151

COUNTY: Mohave
DISTRICT: Kingman
SCHEDULE: FY 2014

SECTION: Willow Ranch Rd - MP 92, EB

TYPE OF WORK: Design Pavement Preservation

PROGRAM AMOUNT: \$ 320,000
PROJECT MANAGER: Larry Doescher

PROJECT: H860701D, Item # 22813

REQUESTED ACTION: Increase the design project by \$120,000 to \$440,000 in the Highway

Construction Program. Funds are available from the FY 2014 Construction Preparation: Technical Engineering Group Fund #70014. Change the project name to "Willow TI - Markham Wash." Expand project limits

to include EB MP 86.2 to MP 92.0 and WB MP 86.2 to MP 108.0.

NEW PROGRAM AMOUNT: \$ 440,000

\*ITEM 6h: ROUTE NO: I-40 @ MP 297.0 Page 153

COUNTY: Navajo
DISTRICT: Holbrook
SCHEDULE: FY 2014

SECTION: Sun Valley Road - Washboard Road

TYPE OF WORK: Design Pavement Preservation

PROGRAM AMOUNT: \$ 640,000

PROJECT MANAGER: Jaya Velagapudi

PROJECT: H860801D, Item 22913

REQUESTED ACTION: Decrease the design project by \$320,000 to \$320,000 in the Highway

Construction Program. Transfer funds to the FY 2014 Construction

Preparation: Technical Engineering Group Fund #70014.

NEW PROGRAM AMOUNT: \$ 320,000

\*ITEM 6i: ROUTE NO: SR 66 @ MP 91.0 Page 155

COUNTY: Coconino
DISTRICT: Kingman
SCHEDULE: FY 2014

SECTION: Wash Bridges #141, #134 and Truxton Wash Bridge #142

TYPE OF WORK: Design Bridge Rehabilitation

PROGRAM AMOUNT: \$ 156,000

PROJECT MANAGER: Mozaffor Biswas

PROJECT: H862201D

REQUESTED ACTION: Increase the design project by \$117,000 to \$273,000 in the Highway

Construction Program. Funds are available from the FY 2014 Bridge

Replacement and Rehabilitation Fund #76214.

NEW PROGRAM AMOUNT: \$ 273,000

\*ITEM 6j: COUNTY: Maricopa Page 157

DISTRICT: Phoenix Construction

SCHEDULE: FY 2014

SECTION: Alleyway from 8th St and Mesa Drive NE to Brown Rd - Mesa

TYPE OF WORK: Pathway Enhancement

PROGRAM AMOUNT: \$ 130,000
PROJECT MANAGER: Phil Jeselnik

PROJECT: H828002D

REQUESTED ACTION: Increase the design project by \$77,000 to \$207,000 in the Highway Con-

struction Program. Funds are available from the FY 2014 Transporta-

tion Alternatives Fund (Local Projects of Opportunity) #71614.

NEW PROGRAM AMOUNT: \$ 207,000

\*ITEM 6k: ROUTE NO: I-10 @ MP 42.0 Page 159

COUNTY: Yuma
DISTRICT: Yuma
SCHEDULE: FY 2014

SECTION: MP 42 to Hovatter Road

TYPE OF WORK: Design Pavement Preservation

PROGRAM AMOUNT: \$63,000

PROJECT MANAGER: Gregory Johnson

PROJECT: H851101D

REQUESTED ACTION: Increase the design project by \$260,000 to \$323,000 in the Highway

Construction Program. Funds are available from the FY 2014 Construc-

tion Preparation: Technical Engineering Group Fund #70014.

NEW PROGRAM AMOUNT: \$ 323,000

\*ITEM 6I: ROUTE NO: SR 95S @ MP 143.9 Page 161

COUNTY: La Paz
DISTRICT: Yuma
SCHEDULE: FY 2014

SECTION: Parker - West California Ave.

TYPE OF WORK: Design Roadway and Sidewalk Enhancement

PROGRAM AMOUNT: \$ 146,000

PROJECT MANAGER: Gregory Johnson

PROJECT: H798601D

JPA: 10-158 I with Town of Parker

REQUESTED ACTION: Increase the design project by \$232,000 to \$378,000 in the Highway

Construction Program. Funds are available from the FY 2014 Transportation Alternatives Fund (Local Projects of Opportunity) #71614.

NEW PROGRAM AMOUNT: \$ 378,000

\*ITEM 6m: COUNTY: Maricopa Page 163

**DISTRICT:** Phoenix Construction

SCHEDULE: FY 2014

SECTION: Litchfield Road @ AAR / DOT No. 741-784-A

TYPE OF WORK: Railroad Crossing PROGRAM AMOUNT: \$ 501,000 PROJECT MANAGER: Robert Travis

PROJECT: SR22001C

JPA: 10-079 with the City of Goodyear

REQUESTED ACTION: Increase the construction project by \$221,000 to \$722,000 in the High-

way Construction Program. See funding sources listed below.

FY 2014 Railroad Highway Crossing Fund #72614 \$ 219,000

JPA 10-079 with the City of Goodyear \$ 2,000

NEW PROGRAM AMOUNT: \$722,000

\*ITEM 6n: COUNTY: Maricopa Page 165

DISTRICT: Phoenix Construction

SCHEDULE: FY 2014

SECTION: University Dr. (Tempe) 741-561J

TYPE OF WORK: At Grade Railroad Crossing Design

ADVERTISEMENT DATE: February 18, 2014

PROGRAM AMOUNT: \$ 47,000
PROJECT MANAGER: Robert Travis
PROJECT: \$R19101C

JPA: 12-065 with the City of Tempe

REQUESTED ACTION: Increase the construction project by \$675,000 to \$722,000 in the High-

way Construction Program. Funds are available from the FY 2014 Rail-

road Highway Crossing Fund #72614.

NEW PROGRAM AMOUNT: \$ 722,000

\*ITEM 60: COUNTY: Maricopa Page 167

**DISTRICT:** Phoenix Construction

SCHEDULE: FY 2014

SECTION: Broadway Rd, AAR / DOT No. 741-565-L

TYPE OF WORK: Railroad Crossing Improvements

PROGRAM AMOUNT: \$ 15,000
PROJECT MANAGER: Robert Travis

PROJECT: SR23301C

JPA: 12-067 with the City of Tempe

REQUESTED ACTION: Increase the construction project by \$643,000 to \$658,000 in the Highway

Construction Program. Funds are available from the FY 2014 Railway

Highway Crossing Fund #72614.

NEW PROGRAM AMOUNT: \$ 658,000

\*ITEM 6p: ROUTE NO: US 70 @ MP 255.0 Page 169

COUNTY: Gila
DISTRICT: Globe
SCHEDULE: FY 2014

SECTION: San Carlos Apache Tribe West Path and Entry Monument

TYPE OF WORK: Design Pathway and Entry Monument

ADVERTISEMENT DATE: June 2, 2014
PROGRAM AMOUNT: \$ 204,000
PROJECT MANAGER: Mark Henige
PROJECT: H802501D

REQUESTED ACTION: Increase the design project by \$252,000 to \$456,000 in the Highway Con-

struction Program. Funds are available from the FY 2014 Transportation Alternatives Fund (Local Projects of Opportunity) #71614. Change project name to "West Reservation Boundary to San Carlos River." Pro-

ject was approved by the TERC Round 17, 2009.

NEW PROGRAM AMOUNT: \$ 456,000

\*ITEM 6q: ROUTE NO: US 70 @ MP 291.0 Page 171

COUNTY: Graham
DISTRICT: Safford
SCHEDULE: FY 2014

SECTION: San Carlos Apache Tribe East Path and Entry Monument

TYPE OF WORK: Design Path and Entry Monument

PROGRAM AMOUNT: \$ 213,000
PROJECT MANAGER: Mark Henige

PROJECT: H803101D

REQUESTED ACTION: Increase the design project by \$55,000 to \$268,000 in the Highway Con-

struction Program. Funds are available from the FY 2014 Transportation Alternatives Fund (Local Projects of Opportunity) #71614.

Change project name to "Calva Rd. to East Reservation Boundary." Pro-

ject was approved by the TERC Round 17, 2009.

NEW PROGRAM AMOUNT: \$ 268,000

\*ITEM 6r: ROUTE NO: US 60 @ MP 192.0 Page 173

COUNTY: Maricopa

DISTRICT: Phoenix Construction

SCHEDULE: FY 2014

SECTION: Crimson Road - Ironwood Drive

TYPE OF WORK: Design Concept Report and Environmental Study

PROGRAM AMOUNT: \$ 870,000 PROJECT MANAGER: Amy Ritz

PROJECT: H866501L

REQUESTED ACTION: Increase the design project by \$1,070,000 to \$1,940,000 in the Highway

Construction Program. Funds are available from the FY 2014 MAG Region wide Preliminary Engineering Fund #42214 (MAG TIP DOT 14-162).

NEW PROGRAM AMOUNT: \$ 1,940,000

\*ITEM 6s: ROUTE NO: SR 202L @ MP 54.0 Page 175

COUNTY: Maricopa

**DISTRICT:** Phoenix Construction

SCHEDULE: FY 2014

SECTION: South Mountain Freeway

TYPE OF WORK: Design Concept Report and Environmental Impact Statement

PROGRAM AMOUNT: \$ 27,719,000
PROJECT MANAGER: Carmelo Acevedo

PROJECT: H576401L

REQUESTED ACTION: Increase the study and design project by \$170,000 to \$27,889,000 in the

Highway Construction Program. Funds are available from the FY 2014 MAG Region wide ADOT Staff Funds #42314 (MAG TIP DOT 14-168).

NEW PROGRAM AMOUNT: \$ 27,889,000

\*ITEM 6t: ROUTE NO: US 95 @ MP 0.0 Page 179

COUNTY: Yuma
DISTRICT: Yuma
SCHEDULE: FY 2014

SECTION: International Border to Juan Sanchez Blvd.

TYPE OF WORK: Utility Relocation

PROGRAM AMOUNT: \$ 1,820,000
PROJECT MANAGER: Paul Patane

PROJECT: H800301D, Item # 10012

JPA: 12-008 with Yuma County and 11-111 with the City of San Luis

Increase the right of way and utility project by \$192,000 to \$2,012,000 in the Highway Construction Program. Funds are available from the FY

REQUESTED ACTION: 2014 Statewide Contingency Fund #72314.

NEW PROGRAM AMOUNT: \$2,012,000

\*ITEM 6u: ROUTE NO: US 60 @ MP 302.0 Page 182

COUNTY: Gila
DISTRICT: Globe
SCHEDULE: FY 2014

SECTION: MP 302 to 311

TYPE OF WORK: Design Pavement Preservation

PROGRAM AMOUNT: \$ 640,000
PROJECT MANAGER: Frank Hakari

PROJECT: H859901D, Item # 26114

REQUESTED ACTION: Decrease the design project by \$320,000 to \$320,000 in the Highway

Construction Program. Transfer funds to the FY 2014 Construction

Preparation: Technical Engineering Group Fund #70014.

NEW PROGRAM AMOUNT: \$320,000

\*ITEM 6v: ROUTE NO: SR 77 @ MP 156.8 Page 184

COUNTY: Gila
DISTRICT: Globe
SCHEDULE: FY 2014
SECTION: Near Summit
TYPE OF WORK: Design

PROGRAM AMOUNT: \$ 200,000
PROJECT MANAGER: Evelyn Ma

PROJECT: H855901D, Item # 33012

Increase the design project by \$200,000 to \$400,000 in the Highway Construction Program. Funds are available from the FY 2014 Slope

REQUESTED ACTION: Management Fund #77014.

NEW PROGRAM AMOUNT: \$ 400,000

#### **New Projects:**

\*ITEM 6w: ROUTE NO: I-10 @ MP 30.0 Page 186

COUNTY: La Paz DISTRICT: Yuma

SCHEDULE: New Project Request
SECTION: US 60 to MP 42

TYPE OF WORK: Design Pavement Preservation

PROGRAM AMOUNT: New Project
PROJECT MANAGER: Kevin Robertson

PROJECT: New Project Request

REQUESTED ACTION: Establish a new design project for \$320,000 in the Highway Construction

Program. Funds are available from the FY 2014 Construction Prepara-

tion: Technical Engineering Group Fund #70014.

NEW PROGRAM AMOUNT: \$ 320,000

\*ITEM 6x: ROUTE NO: I-19 @ MP 31.8 Page 188

COUNTY: Pima

DISTRICT: Tucson

SCHEDULE: New Project Request

SECTION: Canoa Ranch Rest Area to Duval Mine Road

TYPE OF WORK: Design Pavement Preservation

PROGRAM AMOUNT: New Project

PROJECT MANAGER: Kevin Robertson

PROJECT: 01D

REQUESTED ACTION: Establish a new design project for \$320,000 in the Highway Construction

Program. Funds are available from the FY 2014 Construction Prepara-

tion: Technical Engineering Group Fund #70014.

NEW PROGRAM AMOUNT: \$320,000

\*ITEM 6y: ROUTE NO: SR 92 @ MP 321.2 Page 190

COUNTY: Cochise DISTRICT: Safford

SCHEDULE: New Project Request
SECTION: Junction SR 90 to Kachina

TYPE OF WORK: Design Pavement Preservation

PROGRAM AMOUNT: New Project
PROJECT MANAGER: Kevin Robertson

PROJECT: Junction SR 90 to Kachina

Establish a new design project for \$320,000 in the Highway Construction Program. **Funds are available from the FY 2014 Construction** 

REQUESTED ACTION: Preparation: Technical Engineering Group Fund #70014.

NEW PROGRAM AMOUNT: \$ 320,000

\*ITEM 6z: ROUTE NO: SR 72 @ MP 30.0 Page 192

COUNTY: La Paz DISTRICT: Yuma

SCHEDULE: New Project Request

SECTION: Joshua Road to Junction US 60 TYPE OF WORK: Design Pavement Preservation

PROGRAM AMOUNT: New Project
PROJECT MANAGER: Kevin Robertson

PROJECT: 01D

REQUESTED ACTION: Establish a new design project for \$320,000 in the Highway Construc-

tion Program. Funds are available from the FY 2014 Construction

Preparation: Technical Engineering Group Fund #70014.

NEW PROGRAM AMOUNT: \$320,000

\*ITEM 6aa: COUNTY: Statewide Page 194

DISTRICT: Statewide

SCHEDULE: New Project Request

SECTION: Statewide Bridge Inspection

TYPE OF WORK: Safety Inspection on In-Service Bridges and Bridge Repair Assess-

ments

PROGRAM AMOUNT: New Project PROJECT MANAGER: Peng Chen

PROJECT: M502814X

REQUESTED ACTION: Establish a new bridge inspection project for \$3,300,00 in the High-

way Construction Program. Funds are available from the FY 2014 Bridge Inspection, Repairs, Deck Replacement and Scour Fund

#71414.

NEW PROGRAM AMOUNT: \$ 3,300,000

\*ITEM 6ab: ROUTE NO: I-40 @ MP 250.0 Page 196

COUNTY: Navajo
DISTRICT: Holbrook

SCHEDULE: New Project Request

SECTION: County Line to Minnetonka

TYPE OF WORK: Design Pavement Preservation

PROGRAM AMOUNT: New Project PROJECT MANAGER: Guily Caceres

PROJECT: H867501C

REQUESTED ACTION: Establish a new design project for \$320,000 in the Highway Construc-

tion Program. Funds are available from the FY 2014 Construction Prep-

aration: Technical Engineering Group Fund #70014.

NEW PROGRAM AMOUNT: \$320,000

\*ITEM 6ac: ROUTE NO: I-8 @ MP 13.2 Page 197

COUNTY: Yuma DISTRICT: Yuma

SCHEDULE: New Project Request

SECTION: South Frontage Road Improvements

TYPE OF WORK: Construct Minor Widening

ADVERTISEMENT DATE: December 1, 2013

PROGRAM AMOUNT: New Project
PROJECT MANAGER: Paul Patane
PROJECT: H791201C

JPA: 10-020 and 13-2263 with Yuma County

REQUESTED ACTION: Establish a new construction project for \$566,000 in the Highway Con-

struction Program. Funds are available from the FY 2014 District Minor

Program #73314.

NEW PROGRAM AMOUNT: \$ 566,000

\*ITEM 6ad: ROUTE NO: SR 288 @ MP 285.0 Page 199

COUNTY: Gila

DISTRICT: Globe

SCHEDULE: New Project Request

SECTION: Reynolds Creek

TYPE OF WORK: Replacement of Outdated Structure

PROGRAM AMOUNT: New Project PROJECT MANAGER: Orlando Jerez

PROJECT: H864401C

JPA: 13-0002386 with the FHWA Federal Lands Highway

REQUESTED ACTION: Establish a new construction project for \$44,000 in the Highway Con-

struction Program. Funds are available from the FY 2014 Statewide Con-

tingency Fund #72314.

NEW PROGRAM AMOUNT: \$44,000

\*ITEM 6ae: ROUTE NO: I-17 @ MP 223.0 Page 201

COUNTY: Maricopa

DISTRICT: Phoenix Construction

SCHEDULE: New Project Request

SECTION: Dove Valley Road TI

TYPE OF WORK: Install Traffic Signals and Striping

PROGRAM AMOUNT: New Project

PROJECT MANAGER: Stephen Beasley

PROJECT: Dove Valley Rd TI

REQUESTED ACTION: Establish a new project for \$140,000 in the Highway Construction Pro-

gram. Funds are available from the FY 2014 MAG Region wide Prelimi-

nary Engineering Fund #42214 (MAG TIP DOT 14-162).

NEW PROGRAM AMOUNT: \$ 140,000

# ARIZONA DEPARTMENT OF TRANSPORTATION MPD - Aeronautics Group

## **Project Committee Recommendations**

AIRPORT:	PAYSON	DAVCON	✓ New Project				
SPONSOR: CATEGORY: PROJECT NUMBER: AIP NUMBER: DATE:	TOWN OF Public GA 4F1S 3-04-0027-0 August 9, 2	019-2013				□ Changed F	Project
Current Program Description		Fiscal Year	State Share	Sponsor Share	FAA Share	Total Amount	Priority Number
Design Echo Apron Expansion (approx. 5,150 sy)		2014	\$2,682.00	\$2,682.00	\$54,636.00	\$60,000.00	124
	5						
Revised Program  Description		Fiscal Year	State Share	Sponsor Share	FAA Share	Total Amount	Priority Number
Justification For Re Sponsor requests a S			federal AIP 3-0	4-0027-019-2013			
Source of Funds:		2014 - F	ederal Program	s (State Match)			
Original Set-Aside Amount committed to da		tted to date	Present Ba	ılance	Balance if Approved		
\$4,500,000	\$4,500,000 \$0			\$4,500,000		\$4,497,318	
Aeronautics Proj			ommittee Rec	commends to P	PAC:	Date: Auç	gust 6, 2013
Priority Planning	_	e Recom	mends to Tra	nsportation Bo	ard:		
	,		oproval [	] Disapproval		Date: Augu	ust 28, 2013
State Transporta	ition Board	Action:					
		[ ] A	pproval [	] Disapproval		Date: Septemb	er 13, 2013

# ARIZONA DEPARTMENT OF TRANSPORTATION MPD - Aeronautics Group

## **Project Committee Recommendations**

AIRPORT:	GLENDALE MUNI CITY OF GLENDALE				<b>✓</b>	New Project	
SPONSOR: CITY OF G CATEGORY: Reliever PROJECT NUMBER: 4S1T AIP NUMBER:		ENDALE				Changed I	roject
DATE:	August 9, 20	013					
Current Program Description		Fiscal Year	State Share	Sponsor Share	FAA Share	Total Amount	Priority Number
Design Terminal Parking Apron Rehabilitation ph. 1 (48,355 sy). Design relocation of lighting, edge lighting and electrical for entire apron (158,000 sy).		2014	\$270,000.00	\$30,000.00	\$0.00	\$300,000.00	156
Revised Program Description		Fiscal Year	State Share	Sponsor Share	FAA Share	Total Amount	Priority Number
Justification For Rec			eeds rehabilita	tion. Funds are av	ailable through i	reinvestment of u	unused
obligations.		·····					
Source of Funds:		2014 - Sta	te/Local Progra	am (State Match)			
Original Set-Aside	Amour	nt committ	ed to date	Present Ba	lance	Balance if Approved	
\$12,000,000		\$1,768,800		\$10,231,200		\$9,961,200	
Aeronautics Proj	ect Develor		mmittee Red proval [	commends to Pi		Date: Aug	just 7, 2013
Aeronautics Repres	entative:	7/	any	Wiles	, Wh		
Priority Planning	Committee		nends to 7ra proval [	nsportation Boa		Date: Augu	ust 28, 2013
State Transporta	tion Board	Action:					
		[ ] An	nroval [	1 Disapproval		Date: Sentemb	er 13 2013



# ARIZONA DEPARTMENT OF TRANSPORTATION INTERMODAL TRANSPORTATION DIVISION WEB PRB REQUEST FORM (version 3.0)

1. PRB MEETING DATE:08/06/2013

2. Phone Teleconference?No Video Teleconference?No At Phone #:

### **GENERAL INFORMATION**

PROJECT INFORMATION 6. Project Location / Name:

4. Project Manager / Presenter Information: 3. Form Date:

888

08/28/2013 Farzana Yasmin (602) 712-8328 9064 Its Constr Coord 2302 W Durango St, , PM02 5. Form Created By:

Farzana Yasmin

MAG Regionwide

7. Type of Work:

Freeway Service Patrol

9. District: 8. CPS Id: 10. Route: **11. County:** 12. Beg MP: 13. TRACS #: 14. Len (mi.): 15. Fed ID #:

M503714X

PROJECT REQUEST SUMMARY

17. Original Program Item # (Current 5 Yr Program):

18. Current Approved 18a. (+/-) Program Budget 18b. Total Program Budget Program Budget (in \$000): Request (in \$000): After Request (in \$000):

900 1.800

19. Currently Approved Budget Funding List: 19a. New / Budget Change Request Funding List:

Amount (in \$000): 900 Fund Item #: 42014 Amount (in \$000): 900 Fund Item #: OTHR14

Comments: Details: Details: Comments:

RTP Cashflow FY:0-.-. FY:2014-MAG **REGIONWIDE-Freeway** 

Service Patrols

20. JPA #s: 01-002

ALL of the JPA(s) been signed? Yes ADOT will advertise this project? Nο

**CURRENTLY APPROVED SCHEDULE CHANGE REQUEST / NEW PROJECT SCHEDULE** 

21. Current Fiscal Year: 21a. Request Fiscal Year to:

22. Current Bid Pkg Ready Date: 22a. Request Bid Pkg Ready Date to:

23. Current Bid Adv Date: 23a. Request Bid Adv Date to:

ADDITIONAL DETAILS

24a. Scope Changed?No	24c. Work Type Changed?No
24b. Project Name/Location Changed?No	24d. What is the current Stage?N/A
Have ENVIRONMENTAL Clearance?NO	Have MATERIALS Memo?NO
Have U&RR Clearance?NO	Have C&S Approval?NO
Have R/W Clearance?NO	Have CUSTOMIZED Schedule?NO
Scoping Document Completed?NO	

### **25. DESCRIPTION OF REQUEST:**

Increase budget.

26. JUSTIFICATION:

Fund project to pay DPS for Freeway Service Patrol.

27. CONCERNS OF THE PROJECT TEAM REGARDING THE REQUEST:

#### 28. OTHER ALTERNATIVES:

### **REQUESTED ACTIONS:**

Request to be in PPAC Agenda for 8/28/2013.

# APPROVED/RECOMMENDED ACTIONS:

Item(s) Approved. Subject to PPAC Approval. Approved by MAG Regional Council August 21st 2013





# ARIZONA DEPARTMENT OF TRANSPORTATION INTERMODAL TRANSPORTATION DIVISION WER DRA DECLEST FORM (warrion 2.0)

WEB PRB REQUEST FORM (version 3.0)

At Phone #:

1. PRB MEETING DATE:08/13/2013

2. Phone Teleconference?No

Video Teleconference?No Click here to view all previous PRB Actions for this project

**GENERAL INFORMATION** 

3. Form Date: 4. Project Manager / Presenter Information:

08/20/2013 Larry Doescher (602) 712-7551

<u>5. Form Created By:</u> Larry Doescher

Jct US 93 - MP 74

ted By: 9235 Proj Mgmt Grp-Const Chrgs

205 S 17th Ave, 295 E, 614E

PROJECT INFORMATION

6. Project Location / Name:

7. Type of Work:

Design Pavement Preservation Project

8. CPS Id: 9. District: 10. Route: 11. County: 12. Beg MP: 13. TRACS #: 14. Len (mi.): 15. Fed ID #:

TR1M Kingman 40 Mohave 72 3 IM

(Tracs# not in Adv)

PROJECT REQUEST SUMMARY

17. Original Program Item # (Current 5 Yr Program):

18. Current Approved18a. (+/-) Program Budget18b. Total Program BudgetProgram Budget (in \$000):Request (in \$000):After Request (in \$000):

320 -320 0

19. Currently Approved Budget Funding List: 19a. New / Budget Change Request Funding List:

Amount (in \$000): 320 Fund Item #: 24714 Amount (in \$000): -320 Fund Item #: 70014

<u>Comments:</u> <u>Details:</u> <u>Comments:</u> <u>Details:</u>

FY:2014-JCT US-93 TO MP FY:2014-ENGINEERING

74-Design

SUPPORT-Construction

Preparation: Technical

Engineering Group

I certify that I have verified AND received approval for ALL of the new Funding Sources listed above.

20. JPA #s:

CURRENTLY APPROVED SCHEDULE CHANGE REQUEST / NEW PROJECT SCHEDULE

21. Current Fiscal Year: 21a. Request Fiscal Year to:

22. Current Bid Pkg Ready Date: 22a. Request Bid Pkg Ready Date to:

23. Current Bid Adv Date: 23a. Request Bid Adv Date to:

**ADDITIONAL DETAILS** 

24a. Scope Changed?No
24b. Project Name/Location Changed?No
24d. What is the current Stage?N/A

Have ENVIRONMENTAL Clearance?NO
Have U&RR Clearance?NO
Have R/W Clearance?NO
Scoping Document Completed?NO

24d. What is the current Stage?N/A

Have MATERIALS Memo?NO
Have C&S Approval?NO
Have CUSTOMIZED Schedule?NO

25. DESCRIPTION OF REQUEST:

Delete Design Project.

26. JUSTIFICATION:

The Scope of this Design Project (Item No. 24714) will be combined with the Scope of an existing Design Project (H8604, HWY 141 Jct - Silver Springs Rd (WB)). With the combining of Scopes, H8604 will be renamed to become US93 - Silver Springs Rd.

#### 27. CONCERNS OF THE PROJECT TEAM REGARDING THE REQUEST:

### **28. OTHER ALTERNATIVES:**

# **REQUESTED ACTIONS:**

Delete Project.

Request to be in PPAC Agenda for 8/28/2013.

# APPROVED/RECOMMENDED ACTIONS:





WEB PRB REQUEST FORM (version 3.0)

1. PRB MEETING DATE:08/13/2013 2. Phone Teleconference?No At Phone #:

Video Teleconference?No

Click here to view all previous PRB Actions for this project

**GENERAL INFORMATION** 

4. Project Manager / Presenter Information: 3. Form Date:

08/15/2013 Larry Doescher (602) 712-7551

5. Form Created By:

9235 Proj Mgmt Grp-Const Chrgs Larry Doescher

205 S 17th Ave, 295 E, 614E

PROJECT INFORMATION

6. Project Location / Name: 7. Type of Work:

HWY 141 JCT - SILVER SPRINGS ROAD (WB) Design Pavement Preservation

8. CPS Id: 9. District: 10. Route: **11. County:** 12. Beg MP: 13. TRACS #: 14. Len (mi.): 15. Fed ID #:

CF1M Kingman 40 Mohave 74.0 H860401D 6.0

PROJECT REQUEST SUMMARY

320

24914 17. Original Program Item # (Current 5 Yr Program):

18. Current Approved 18a. (+/-) Program Budget 18b. Total Program Budget Program Budget (in \$000): Request (in \$000): After Request (in \$000):

> -280 360

19. Currently Approved Budget Funding List: 19a. New / Budget Change Request Funding List:

Amount (in \$000): 320 Fund Item #: 22713 Amount (in \$000): Fund Item #: 70014

Comments: Details: Comments: Details:

FY:0-.-. FY:2014-ENGINEERING

> SUPPORT-Construction Preparation: Technical Fund Item #: 24914 **Engineering Group** Details:

FY:2014-HWY 141 JCT TO SILVER SPRINGS RD (WB)

I certify that I have verified AND received approval for ALL of the new Funding Sources listed above.

20. JPA #s:

Amount (in \$000):

Comments:

**CURRENTLY APPROVED SCHEDULE** CHANGE REQUEST / NEW PROJECT SCHEDULE

21. Current Fiscal Year: 21a. Request Fiscal Year to:

22. Current Bid Pkg Ready Date: **TBD** 22a. Request Bid Pkg Ready Date to:

**TBD** 23. Current Bid Adv Date: 23a. Request Bid Adv Date to:

**ADDITIONAL DETAILS** 

24a. Scope Changed? Yes	24c. Work Type Changed?No
24b. Project Name/Location Changed? Yes	24d. What is the current Stage? Pre Stage II
Have ENVIRONMENTAL Clearance?NO	Have MATERIALS Memo?NO
Have U&RR Clearance?NO	Have C&S Approval?NO
Have R/W Clearance?NO	Have CUSTOMIZED Schedule?NO
Scoping Document Completed?NO	

25. DESCRIPTION OF REQUEST:

Change Project Name to US 93 - Silver Springs Rd.

Change scope and budget.

Delete duplicate budget which was in both the FY13 and FY14 Programs. Expand Project Scope to include Scope of deleted project JCT US-93 to MP 74.

New Project Limits: EB MP 71.5 to MP 74.0 WB MP 71.5 to MP 79.5

# 27. CONCERNS OF THE PROJECT TEAM REGARDING THE REQUEST:

### **28. OTHER ALTERNATIVES:**

### **REQUESTED ACTIONS:**

Change in Project Name/Location.
Change in Scope.
Request to be in PPAC Agenda for 8/28/2013.
Change in Budget.

# APPROVED/RECOMMENDED ACTIONS:





# ARIZONA DEPARTMENT OF TRANSPORTATION INTERMODAL TRANSPORTATION DIVISION WER BER BEQUEST FORM (vorsion 2.0)

At Phone #:

WEB PRB REQUEST FORM (version 3.0)

1. PRB MEETING DATE:08/13/2013

2. Phone Teleconference?No

Video Teleconference?No Click here to

Click here to view all previous PRB Actions for this project

**GENERAL INFORMATION** 

3. Form Date: 4. Project Manager / Presenter Information:

08/13/2013 Larry Doescher (602) 712-7551 **5. Form Created By:** 9235 Proj Mgmt Grp-Const Chrgs 205 S 17th Ave, 295 E, 614E

Larry Doosehor

Larry Doescher

PROJECT INFORMATION

6. Project Location / Name:7. Type of Work:Willow TI - Markham WashDesign Pavement Preservation Project

8. CPS Id: 9. District: 10. Route: 11. County: 12. Beg MP: 13. TRACS #: 14. Len (mi.): 15. Fed ID #:

TS1M Kingman 40 Mohave 86 21.8

(Tracs# not in Adv)

PROJECT REQUEST SUMMARY

17. Original Program Item # (Current 5 Yr Program): 25014

18. Current Approved18a. (+/-) Program Budget18b. Total Program BudgetProgram Budget (in \$000):Request (in \$000):After Request (in \$000):

320 -320 0

19. Currently Approved Budget Funding List: 19a. New / Budget Change Request Funding List:

Amount (in \$000): 320 Fund Item #: 25014 Amount (in \$000): -320 Fund Item #: 70014

<u>Comments:</u> <u>Details:</u> <u>Comments:</u> <u>Details:</u>

Engineering Group

I certify that I have verified AND received approval for ALL of the new Funding Sources listed above.

20. JPA #s:

CURRENTLY APPROVED SCHEDULE CHANGE REQUEST / NEW PROJECT SCHEDULE

21. Current Fiscal Year: 14 21a. Request Fiscal Year to:

22. Current Bid Pkg Ready Date: TBD 22a. Request Bid Pkg Ready Date to:

23. Current Bid Adv Date: TBD 23a. Request Bid Adv Date to:

**ADDITIONAL DETAILS** 

 24a. Scope Changed?No
 24c. Work Type Changed?No

 24b. Project Name/Location Changed?No
 24d. What is the current Stage?Pre Stage II

 Have ENVIRONMENTAL Clearance?NO
 Have MATERIALS Memo?NO

 Have U&RR Clearance?NO
 Have C&S Approval?NO

 Have R/W Clearance?NO
 Have CUSTOMIZED Schedule?NO

Scoping Document Completed?NO

25. DESCRIPTION OF REQUEST:

Delete Design Project.

26. JUSTIFICATION:

The Scope and Budget for this project will be combined with existing Project WILLOW RANCH ROAD TO MP 92, EB.

27. CONCERNS OF THE PROJECT TEAM REGARDING THE REQUEST:

28. OTHER ALTERNATIVES:

REQUESTED ACTIONS: |APPROVED/RECOMMENDED ACTIONS:

Delete Project.
Request to be in PPAC Agenda for 8/28/2013.





WEB PRB REQUEST FORM (version 3.0)

At Phone #:

1. PRB MEETING DATE:08/13/2013

2. Phone Teleconference?No

Video Teleconference?No

Click here to view all previous PRB Actions for this project

**GENERAL INFORMATION** 

4. Project Manager / Presenter Information: 3. Form Date:

08/13/2013 Larry Doescher (602) 712-7551 9235 Proj Mgmt Grp-Const Chrgs 205 S 17th Ave, 295 E, 614E 5. Form Created By:

Larry Doescher

PROJECT INFORMATION

6. Project Location / Name: 7. Type of Work:

Willow Ranch Rd - MP 92, EB **Design Pavement Preservation** 

8. CPS Id: 9. District: 10. Route: **11. County:** 12. Beg MP: 13. TRACS #: 14. Len (mi.): 15. Fed ID #: CI1M Kingman 40 Mohave 87 H860701D IM 040-B(217)T

PROJECT REQUEST SUMMARY

17. Original Program Item # (Current 5 Yr Program):

18. Current Approved 18a. (+/-) Program Budget 18b. Total Program Budget Program Budget (in \$000): Request (in \$000): After Request (in \$000):

120 440 320

19. Currently Approved Budget Funding List: 19a. New / Budget Change Request Funding List:

Amount (in \$000): 320 Fund Item #: 22813 Amount (in \$000): 120 Fund Item #: 70014

Comments: Details: Comments: Details:

> FY:2014-ENGINEERING SUPPORT-Construction Preparation: Technical **Engineering Group**

I certify that I have verified AND received approval for ALL of the new Funding Sources listed above.

20. JPA #s:

**CURRENTLY APPROVED SCHEDULE** CHANGE REQUEST / NEW PROJECT SCHEDULE

21a. Request Fiscal Year to: 21. Current Fiscal Year:

22. Current Bid Pkg Ready Date: **TBD** 22a. Request Bid Pkg Ready Date to:

23. Current Bid Adv Date: **TBD** 23a. Request Bid Adv Date to:

ADDITIONAL DETAILS

24a. Scope Changed? Yes 24c. Work Type Changed? No 24b. Project Name/Location Changed? Yes 24d. What is the current Stage? Pre Stage II **Have ENVIRONMENTAL Clearance?**NO **Have MATERIALS Memo?**NO Have U&RR Clearance?NO Have C&S Approval?NO Have CUSTOMIZED Schedule?NO Have R/W Clearance?NO

**Scoping Document Completed?**NO

FY:0-.-.

25. DESCRIPTION OF REQUEST:

Change Project Name to Willow TI - Markham Wash.

Include Scope from Item 25014.

**26. JUSTIFICATION:** 

Change Project Name Expand Project Scope to include Scope of deleted project Willow Ranch Rd - MP 92, EB, Item No.

25014.

EB MP 86.2 to MP 92.0

WB MP 86.2 to MP 108.0

Construction Project is programmed in FY15.

27. CONCERNS OF THE PROJECT TEAM REGARDING THE REQUEST:

# **28. OTHER ALTERNATIVES:**

# **REQUESTED ACTIONS:**

Change in Project Name/Location. Change in Scope.

Request to be in PPAC Agenda for 8/28/2013.

Change in Budget.

# APPROVED/RECOMMENDED ACTIONS:





# WEB PRB REQUEST FORM (version 3.0)

At Phone #:

1. PRB MEETING DATE:07/23/2013

2. Phone Teleconference?No

Video Teleconference?No Click here to view all previous PRB Actions for this project

#### **GENERAL INFORMATION**

4. Project Manager / Presenter Information: 3. Form Date:

07/25/2013 Jaya Velagapudi (602) 712-7653 9235 Proj Mgmt Grp-Const Chrgs 205 S 17th Ave, 295, 614E 5. Form Created By:

Jaya Velagapudi

PROJECT INFORMATION

6. Project Location / Name: 7. Type of Work:

SUN VALLEY ROAD - WASHBOARD ROAD **Design Pavement Preservation** 

11. County: 8. CPS Id: 9. District: 10. Route: 12. Beg MP: 13. TRACS #: 14. Len (mi.): 15. Fed ID #: CN1M Holbrook 40 Navajo 297.0 H860801D 6.0 040-E(216)T

PROJECT REQUEST SUMMARY

320

17. Original Program Item # (Current 5 Yr Program):

18. Current Approved 18a. (+/-) Program Budget 18b. Total Program Budget Program Budget (in \$000): Request (in \$000): After Request (in \$000):

-320 320

19a. New / Budget Change Request Funding List: 19. Currently Approved Budget Funding List:

Amount (in \$000): 320 Fund Item #: 22913 Amount (in \$000): Fund Item #: 70014

Comments: Details: Comments: Details:

FY:0-.-.

FY:2014-ENGINEERING SUPPORT-Construction Preparation: Technical 25914

**Engineering Group** 

Fund Item #: Comments: Details: FY:2014-SUN VALLEY RD -

WASHBOARD RD-Design

I certify that I have verified AND received approval for ALL of the new Funding Sources listed above.

20. JPA #s:

Amount (in \$000):

**CURRENTLY APPROVED SCHEDULE** CHANGE REQUEST / NEW PROJECT SCHEDULE

21. Current Fiscal Year: 21a. Request Fiscal Year to:

22. Current Bid Pkg Ready Date: 22a. Request Bid Pkg Ready Date to:

23. Current Bid Adv Date: 23a. Request Bid Adv Date to:

**ADDITIONAL DETAILS** 

24a. Scope Changed?No	24c. Work Type Changed?No
24b. Project Name/Location Changed?No	24d. What is the current Stage?N/A
Have ENVIRONMENTAL Clearance?NO	Have MATERIALS Memo?NO
Have U&RR Clearance?NO	Have C&S Approval?NO
Have R/W Clearance?NO	Have CUSTOMIZED Schedule?NO
Scoping Document Completed?NO	

### **25. DESCRIPTION OF REQUEST:**

Decrease budget.

**26. JUSTIFICATION:** 

The latest 5 yr program allocated an additional \$320,000 for design in FY14 which was an inadvertant duplication.

27. CONCERNS OF THE PROJECT TEAM REGARDING THE REQUEST:

#### 28. OTHER ALTERNATIVES:

# **REQUESTED ACTIONS:**

Request to be in PPAC Agenda for 8/28/2013 . Change in Budget.

# APPROVED/RECOMMENDED ACTIONS:





# ARIZONA DEPARTMENT OF TRANSPORTATION INTERMODAL TRANSPORTATION DIVISION WEB PRB REQUEST FORM (version 3.0)

At Phone #:

1. PRB MEETING DATE:07/23/2013

2. Phone Teleconference?No

Video Teleconference?No Click here to view all previous PRB Actions for this project

**GENERAL INFORMATION** 

4. Project Manager / Presenter Information: 3. Form Date:

07/25/2013 Mozaffor Biswas (602) 712-8013 205 S 17th Ave, 277J, 632E 9775 Bridge Management Section 5. Form Created By:

Mozaffor Biswas

PROJECT INFORMATION 6. Project Location / Name:

7. Type of Work: Wash Bridges #141, #134 & Truxton Wash Bridge #142 **DESIGN BRIDGE REHABILITATION** 

9. District: 13. TRACS #: 8. CPS Id: 10. Route: **11. County:** 12. Beg MP: 14. Len (mi.): 15. Fed ID #:

HU1M Kingman Coconino 91 H862201D 066-A(203)T

PROJECT REQUEST SUMMARY

17. Original Program Item # (Current 5 Yr Program):

18. Current Approved 18a. (+/-) Program Budget 18b. Total Program Budget Program Budget (in \$000): Request (in \$000): After Request (in \$000):

117

19a. New / Budget Change Request Funding List: 19. Currently Approved Budget Funding List:

Amount (in \$000): 156 Fund Item #: 70013 Amount (in \$000): Fund Item #: 76214

Comments: Details: Comments: Details:

FY:0-.-. FY:2014-BRIDGE **REPLACEMENT &** REHABILITATION-Bridge

Replacement & Rehabilitation

20. JPA #s:

**CURRENTLY APPROVED SCHEDULE** CHANGE REQUEST / NEW PROJECT SCHEDULE

21a. Request Fiscal Year to: 21. Current Fiscal Year:

22. Current Bid Pkg Ready Date: 22a. Request Bid Pkg Ready Date to:

23. Current Bid Adv Date: 23a. Request Bid Adv Date to:

ADDITIONAL DETAILS

24a. Scope Changed? No 24c. Work Type Changed? No 24b. Project Name/Location Changed? Yes 24d. What is the current Stage? Pre Stage II Have ENVIRONMENTAL Clearance?NO **Have MATERIALS Memo?**NO Have U&RR Clearance?NO Have C&S Approval?NO Have CUSTOMIZED Schedule?NO Have R/W Clearance?NO

Scoping Document Completed?NO

25. DESCRIPTION OF REQUEST:

Increase budget.

The initial design of this project was for repairs to Wash Bridge #141 & Truxton Wash Bridge #142. Repairs to Wash Bridge #134 were subsequently identified and added to the construction project when it was submitted and approved in the current 5 year program. This request is to increase the design budget to be consistent with the construction project that is in the current 5 year program. The project will repair concrete deterioration at southwest corner abutments and several concrete cracks at piers of the three bridges.

The construction is programed in FY14.

Additional funds are estimated as follows: Staff - \$34K Consultant - \$73K ICAP - \$10K

### 27. CONCERNS OF THE PROJECT TEAM REGARDING THE REQUEST:

#### **28. OTHER ALTERNATIVES:**

# **REQUESTED ACTIONS:**

Change in Project Name/Location.
Request to be in PPAC Agenda for 8/28/2013.
Change in Budget.

### APPROVED/RECOMMENDED ACTIONS:





WEB PRB REQUEST FORM (version 3.0)

1. PRB MEETING DATE:08/06/2013

2. Phone Teleconference?No

At Phone #:

Video Teleconference?No Click here to view all previous PRB Actions for this project

**GENERAL INFORMATION** 

4. Project Manager / Presenter Information: 3. Form Date:

08/16/2013 Philip Jeselnik (602) 712-6685

5. Form Created By:

Philip Jeselnik

9235 Proj Mgmt Grp-Const Chrgs 205 S 17th Ave, 295, 614E

PROJECT INFORMATION

6. Project Location / Name: 7. Type of Work:

ALLEYWAY FROM 8TH ST & MESA DR NE TO BROWN

SYSTEM ENHANCEMENT - OTHER ENHANCEMENTS

RD-MESA

8. CPS Id: 13. TRACS #: 9. District: 10. Route: **11. County:** 12. Beg MP: 14. Len (mi.): 15. Fed ID #: GE1L Phoenix 999 Maricopa 0.0 H828002D 0.6

SRS

999-A(325)D

PROJECT REQUEST SUMMARY

17. Original Program Item # (Current 5 Yr Program):

18. Current Approved 18a. (+/-) Program Budget 18b. Total Program Budget Program Budget (in \$000): Request (in \$000): After Request (in \$000):

77

19a. New / Budget Change Request Funding List: 19. Currently Approved Budget Funding List:

Amount (in \$000): 130 Fund Item #: 79411 Amount (in \$000): Fund Item #: 71614

Comments: Details: Comments: Details:

FY:0-.-. Add \$4,000 to 01D budget, FY:2014-TRANSPORTATION \$73,000 to 02D budget. ALTERNATIVES-Projects of

Opportunity Local TA Projects

20. JPA #s: N/A (CA agency)

ALL of the JPA(s) been signed? ADOT will advertise this project? Nο

**CURRENTLY APPROVED SCHEDULE CHANGE REQUEST / NEW PROJECT SCHEDULE** 

21. Current Fiscal Year: 2013 21a. Request Fiscal Year to:

22. Current Bid Pkg Ready Date: **TBD** 22a. Request Bid Pkg Ready Date to:

**TBD** 23. Current Bid Adv Date: 23a. Request Bid Adv Date to:

**ADDITIONAL DETAILS** 

24a. Scope Changed?Yes 24c. Work Type Changed?No 24d. What is the current Stage?Stage II 24b. Project Name/Location Changed?No **Have ENVIRONMENTAL Clearance?**NO Have MATERIALS Memo?NO Have U&RR Clearance?NO Have C&S Approval?NA Have R/W Clearance?NO Have CUSTOMIZED Schedule?NO

**Scoping Document Completed?YES** 

25. DESCRIPTION OF REQUEST:

Increase budget.

The original project concept was to develop a pathway with hardscape, landscape and irrigation from 8th Street and Mesa Drive northeast for about 2,850 ft. and terminating on the south side of Brown Road. The city of Mesa submitted a Safe Routes to School request to develop and construct the pathway between Mesa Drive and Brown Road. It was approved for \$300k in cycle 4 in 2010. To date, \$130k has been authorized.

Project scoping revealed that Brown Road was not the best logical terminus as it would create awkward and unsafe conditions for users. Mesa pursued additional funding through the MAG-TAP program to develop and construct the pathway further north to Tempe Canal. Mesa was approved to use MAG TAP funds for FY14 by the MAG RC to develop and construct the extension of the pathway from Brown Road to Tempe Canal (Page 13 Amendment #21 of the STIP).

Mesa is requesting an additional \$77k of the original \$300k to pay for the pathway extension. The programming of these funds in the TIP is currently in the works and, consequently, it is understood that an approval would be contingent on MAG Regional Council approval and ADOT/FHWA approval for inclusion of them into the STIP. Of the total budget increase request, \$4k will be placed in sub-phase 01D for ADOT staff charges with the balance added to 02D to reimburse costs incurred by the City of Mesa for preliminary engineering.

#### 27. CONCERNS OF THE PROJECT TEAM REGARDING THE REQUEST:

#### 28. OTHER ALTERNATIVES:

#### REQUESTED ACTIONS:

Change in Scope.

Request to be in PPAC Agenda for 8/28/2013.

Change in Budget.

#### APPROVED/RECOMMENDED ACTIONS:





WEB PRB REQUEST FORM (version 3.0)

1. PRB MEETING DATE:07/30/2013

2. Phone Teleconference?No

At Phone #: Video Teleconference?No

Click here to view all previous PRB Actions for this project

**GENERAL INFORMATION** 

4. Project Manager / Presenter Information: 3. Form Date:

08/01/2013 Gregory Johnson (602) 712-7774 9222 Trans. Enhancement Byways 205 S 17th Ave, 295, 614E 5. Form Created By:

Gregory Johnson

PROJECT INFORMATION

6. Project Location / Name: 7. Type of Work:

MP42 to Hovatter Rd **Design Pavement Preservation** 

8. CPS Id: 9. District: 11. County: 10. Route: 12. Beg MP: 13. TRACS #: 14. Len (mi.): 15. Fed ID #:

BA1M Yuma 10 Yuma 42 H851101D 12 010-A(218) T

(Tracs# not in Adv)

PROJECT REQUEST SUMMARY

17. Original Program Item # (Current 5 Yr Program):

18. Current Approved 18a. (+/-) Program Budget 18b. Total Program Budget Program Budget (in \$000): Request (in \$000): After Request (in \$000):

> 260 323

19. Currently Approved Budget Funding List: 19a. New / Budget Change Request Funding List:

Amount (in \$000): Fund Item #: 72512 Amount (in \$000): 260 Fund Item #: 70014

Comments: Details: Comments: Details:

FY:0-.-. FY:2014-ENGINEERING SUPPORT-Construction Preparation: Technical

**Engineering Group** 

20. JPA #s:

**CURRENTLY APPROVED SCHEDULE** CHANGE REQUEST / NEW PROJECT SCHEDULE

21. Current Fiscal Year: 21a. Request Fiscal Year to:

22. Current Bid Pkg Ready Date: 22a. Request Bid Pkg Ready Date to:

23. Current Bid Adv Date: 23a. Request Bid Adv Date to:

ADDITIONAL DETAILS

24a. Scope Changed? No 24c. Work Type Changed? No 24b. Project Name/Location Changed? No 24d. What is the current Stage? N/A Have ENVIRONMENTAL Clearance?NO **Have MATERIALS Memo?**NO Have U&RR Clearance?NO Have C&S Approval?NO Have CUSTOMIZED Schedule?NO Have R/W Clearance?NO **Scoping Document Completed?**NO

25. DESCRIPTION OF REQUEST:

Increase budget.

26. JUSTIFICATION:

Funds are requested for ADOT staff to prepare design documents for this pavement preservation project. ICAP is included. The original funds were for Project Scoping.

Construction is anticipated for FY15.

Staff - \$237k ICAP - \$23k

27. CONCERNS OF THE PROJECT TEAM REGARDING THE REQUEST:

# **28. OTHER ALTERNATIVES:**

# **REQUESTED ACTIONS:**

Request to be in PPAC Agenda for 8/28/2013 . Change in Budget.

# APPROVED/RECOMMENDED ACTIONS:





WEB PRB REQUEST FORM (version 3.0)

1. PRB MEETING DATE:08/20/2013

2. Phone Teleconference?No

At Phone #: Video Teleconference?No

Click here to view all previous PRB Actions for this project

**GENERAL INFORMATION** 

4. Project Manager / Presenter Information: 3. Form Date:

08/21/2013 Gregory Johnson (602) 712-7774 9222 Trans. Enhancement Byways 205 S 17th Ave, 295, 614E 5. Form Created By:

Gregory Johnson

PROJECT INFORMATION

6. Project Location / Name: 7. Type of Work:

PARKER-WEST CALIFORNIA AVENUE DESIGN

FY:0-.-.

**Scoping Document Completed?**YES

12. Beg MP: 15. Fed ID #: 8. CPS Id: 9. District: 10. Route: **11. County:** 13. TRACS #: 14. Len (mi.):

MP1K Yuma 95S I a Paz 143.9 H798601D 0.5 TEA-S95-A(201

)T

PROJECT REQUEST SUMMARY

17. Original Program Item # (Current 5 Yr Program):

18. Current Approved 18a. (+/-) Program Budget 18b. Total Program Budget Program Budget (in \$000): Request (in \$000): After Request (in \$000):

232

19a. New / Budget Change Request Funding List: 19. Currently Approved Budget Funding List:

Amount (in \$000): 146 Fund Item #: 75212 Amount (in \$000): 232 Fund Item #: 71614

Comments: Details: Comments: Details:

> FY:2014-TRANSPORTATION **ALTERNATIVES-Projects of** Opportunity Local TA Projects

20. JPA #s: 10-1581

ALL of the JPA(s) been signed? Yes ADOT will advertise this project? Nο

**CURRENTLY APPROVED SCHEDULE CHANGE REQUEST / NEW PROJECT SCHEDULE** 

21. Current Fiscal Year: 2014 21a. Request Fiscal Year to:

22. Current Bid Pkg Ready Date: 22a. Request Bid Pkg Ready Date to:

23a. Request Bid Adv Date to: 23. Current Bid Adv Date:

**ADDITIONAL DETAILS** 

24a. Scope Changed?No 24c. Work Type Changed?No 24b. Project Name/Location Changed? No 24d. What is the current Stage? Pre Stage II **Have ENVIRONMENTAL Clearance?**YES Have MATERIALS Memo?NO Have U&RR Clearance?NO Have C&S Approval?NO Have R/W Clearance?NO Have CUSTOMIZED Schedule?YES

25. DESCRIPTION OF REQUEST:

Increase budget.

This Round 16 – 2008 Transportation Enhancement (TE) project has completed the scoping and environmental stages and is ready to start final design. As was typical in the past with TE projects funding was requested for each stage of the project rather than the single phase process used today. Also itemized review fees and ICAP were not required at the time of application in 2008. This request asks for funding for final design, itemized review fees and ICAP.

Construction anticipated in FY14.

- -Additional design fees = \$145K
- -Review fees = \$67K

Staff - \$67k Consultant - \$145k ICAP - \$20k

27. CONCERNS OF THE PROJECT TEAM REGARDING THE REQUEST:

#### **28. OTHER ALTERNATIVES:**

#### **REQUESTED ACTIONS:**

Request to be in PPAC Agenda for 8/28/2013. Change in Budget.

# APPROVED/RECOMMENDED ACTIONS:





# ARIZONA DEPARTMENT OF TRANSPORTATION INTERMODAL TRANSPORTATION DIVISION WER DRE REQUEST FORM (vorsion 2.0)

# WEB PRB REQUEST FORM (version 3.0)

At Phone #:

1. PRB MEETING DATE:08/20/2013

2. Phone Teleconference?No

Video Teleconference?No Click here to view all previous PRB Actions for this project

#### **GENERAL INFORMATION**

3. Form Date: 4. Project Manager / Presenter Information:

08/21/2013 Robert Travis (602) 712-6193

5. Form Created By: 9475 Eng Tech Grp-Const Chrgs 205 S 17th Ave, , 618E

Robert Travis

PROJECT INFORMATION

6. Project Location / Name: 7. Type of Work: LITCHFIELD ROAD @ AAR/DOT NO. 741-784-A RR X-ING

12. Beg MP: 8. CPS Id: 9. District: 10. Route: **11. County:** 13. TRACS #: 14. Len (mi.): 15. Fed ID #: RH1K Phoenix 0000 Maricopa GDY SR22001C 0.1 GDY-0(200)A

#### PROJECT REQUEST SUMMARY

17. Original Program Item # (Current 5 Yr Program):

18. Current Approved18a. (+/-) Program Budget18b. Total Program BudgetProgram Budget (in \$000):Request (in \$000):After Request (in \$000):

501 221 722

19. Currently Approved Budget Funding List: 19a. New / Budget Change Request Funding List:

Amount (in \$000): 20 Fund Item #: 72608 Amount (in \$000): 219 Fund Item #: 72614

Comments: Details: Comments: Details:

FY:0-.-. FY:2014-RAILWAY HIGHWAY

CROSSING-Safety

Amount (in \$000): 481 Fund Item #: 72611

Comments: Details: Amount (in \$000): 2 Fund Item #: OTHR14

FY:0-.-. Comments: Details:

City of Goodyear JPA FY:0-.-.

I certify that I have verified AND received approval for ALL of the new Funding Sources listed above.

**20. JPA #s:** 10-079

ALL of the JPA(s) been signed? Yes ADOT will advertise this project? No

CURRENTLY APPROVED SCHEDULE CHANGE REQUEST / NEW PROJECT SCHEDULE

21. Current Fiscal Year: 21a. Request Fiscal Year to:

22. Current Bid Pkg Ready Date: 22a. Request Bid Pkg Ready Date to:

23. Current Bid Adv Date: 23a. Request Bid Adv Date to:

#### **ADDITIONAL DETAILS**

24a. Scope Changed?No	24c. Work Type Changed?No
24b. Project Name/Location Changed?No	24d. What is the current Stage?N/A
Have ENVIRONMENTAL Clearance? YES	Have MATERIALS Memo?NA
Have U&RR Clearance?NA	Have C&S Approval?NA
Have R/W Clearance?NA	Have CUSTOMIZED Schedule?NA
Scoping Document Completed?NA	

### **25. DESCRIPTION OF REQUEST:**

Increase budget.

# 26. JUSTIFICATION:

Project is in construction and includes work by Union Pacific Railroad only. Extra funds are needed for higher than anticipated labor costs and include contingency for final invoice and closeout of project. JPA addendum will go to City of Goodyear Council for approval the last week in August 2013. Signature anticpated shortly after.

Extra funds consist of: Federal funds \$219,020 City of Goodyear Match \$2,203

# 27. CONCERNS OF THE PROJECT TEAM REGARDING THE REQUEST:

# **28. OTHER ALTERNATIVES:**

# **REQUESTED ACTIONS:**

Request to be in PPAC Agenda for 8/28/2013 . Change in Budget.

# APPROVED/RECOMMENDED ACTIONS:





WEB PRB REQUEST FORM (version 3.0)

1. PRB MEETING DATE:08/20/2013

2. Phone Teleconference?No

At Phone #:

Video Teleconference?No

Click here to view all previous PRB Actions for this project

**GENERAL INFORMATION** 

PROJECT INFORMATION 6. Project Location / Name:

UNIVERSITY DR (TEMPE) 741-561J

4. Project Manager / Presenter Information: 3. Form Date:

08/21/2013 Robert Travis (602) 712-6193 9475 Eng Tech Grp-Const Chrgs 205 S 17th Ave, , 618E

5. Form Created By:

Robert Travis

7. Type of Work: AT-GRADE RAILROAD CROSSING DESIGN

11. County: 14. Len (mi.): 8. CPS Id: 9. District: 10. Route: 12. Beg MP: 13. TRACS #: 15. Fed ID #:

WK1L Phoenix 940 Maricopa 0.0 SR19101C STP-000-6(171) Α

PROJECT REQUEST SUMMARY

17. Original Program Item # (Current 5 Yr Program):

18. Current Approved 18a. (+/-) Program Budget 18b. Total Program Budget Program Budget (in \$000): Request (in \$000): After Request (in \$000):

675 722

19a. New / Budget Change Request Funding List: 19. Currently Approved Budget Funding List:

Amount (in \$000): Fund Item #: 42603 Amount (in \$000): 675 Fund Item #: 72614

Comments: Details: Comments: Details:

FY:0-.-. FY:2014-RAILWAY HIGHWAY

**CROSSING-Safety** 72613

Amount (in \$000): Comments: Details:

32

FY:0-.-.

Fund Item #:

Amount (in \$000): 32 Fund Item #: 72613

Comments: Details: FY:0-.-.

Scoping Document Completed?NA

I certify that I have verified AND received approval for ALL of the new Funding Sources listed above.

12-065 20. JPA #s:

ALL of the JPA(s) been signed? No ADOT will advertise this project?

**CURRENTLY APPROVED SCHEDULE CHANGE REQUEST / NEW PROJECT SCHEDULE** 

2014 21. Current Fiscal Year: 21a. Request Fiscal Year to:

22. Current Bid Pkg Ready Date: 12/01/2013 22a. Request Bid Pkg Ready Date to:

23. Current Bid Adv Date: 02/18/2014 23a. Request Bid Adv Date to:

ADDITIONAL DETAILS

24a. Scope Changed? No 24c. Work Type Changed?No 24b. Project Name/Location Changed?No 24d. What is the current Stage? N/A **Have ENVIRONMENTAL Clearance?**YES Have MATERIALS Memo?NA Have U&RR Clearance?NO Have C&S Approval?NA Have R/W Clearance?NO Have CUSTOMIZED Schedule?NA

25. DESCRIPTION OF REQUEST:

Increase budget.

Request Right of way and Construction authorization.

Railroad Grade Crossing Safety program. Project was given a 1 year PE extension by FHWA, this extension expires March 2014

Project will involve work by Union Pacific Railroad and City of Tempe. Tempe will acquire right of way from Railroad, then construct medians&curbs, relocated impacted sidewalks and minor road approach work. Railroad will then replace existing equipment with new lights/gates and train detection equipment. This project will be adjacent to City of Tempe project that is improving the rest of University Drive.

Funds are needed as follows:

Right of way \$ 25k City of Tempe Work \$100k Railroad Work \$550k

ADOT staff charges will be covered by existing 01C funds.

27. CONCERNS OF THE PROJECT TEAM REGARDING THE REQUEST:

#### 28. OTHER ALTERNATIVES:

#### **REQUESTED ACTIONS:**

Request to be in PPAC Agenda for 8/28/2013 . Change in Budget.

# APPROVED/RECOMMENDED ACTIONS:





WEB PRB REQUEST FORM (version 3.0)

1. PRB MEETING DATE:08/20/2013

2. Phone Teleconference?No

At Phone #:

Video Teleconference?No

Click here to view all previous PRB Actions for this project

**GENERAL INFORMATION** 

4. Project Manager / Presenter Information: 3. Form Date:

08/21/2013 Robert Travis (602) 712-6193

5. Form Created By:

9475 Eng Tech Grp-Const Chrgs 205 S 17th Ave, , 618E

Robert Travis

PROJECT INFORMATION

6. Project Location / Name: 7. Type of Work:

BROADWAY ROAD, AAR/DOT NO. 741-565-L RAILROAD CROSSING IMPROVEMENT

9. District: 11. County: 8. CPS Id: 10. Route: 12. Beg MP: 13. TRACS #: 14. Len (mi.): 15. Fed ID #:

GH1M Phoenix 0000 Maricopa TMP SR23301C STP-TMP-0(20 9)T

PROJECT REQUEST SUMMARY

17. Original Program Item # (Current 5 Yr Program):

18. Current Approved 18a. (+/-) Program Budget 18b. Total Program Budget Program Budget (in \$000): Request (in \$000): After Request (in \$000):

> 643 658

19a. New / Budget Change Request Funding List: 19. Currently Approved Budget Funding List:

Amount (in \$000): Fund Item #: 72610 Amount (in \$000): 643 Fund Item #: 72614

Comments: Details: Comments: Details:

FY:0-.-. FY:2014-RAILWAY HIGHWAY

**CROSSING-Safety** 

I certify that I have verified AND received approval for ALL of the new Funding Sources listed above.

12-067 20. JPA #s:

ADOT will advertise this project? ALL of the JPA(s) been signed?

**CURRENTLY APPROVED SCHEDULE CHANGE REQUEST / NEW PROJECT SCHEDULE** 

21. Current Fiscal Year: 21a. Request Fiscal Year to: 2014

22. Current Bid Pkg Ready Date: 22a. Request Bid Pkg Ready Date to: 23. Current Bid Adv Date: 23a. Request Bid Adv Date to:

ADDITIONAL DETAILS

24a. Scope Changed? No 24c. Work Type Changed? No 24b. Project Name/Location Changed? No 24d. What is the current Stage? Stage IV Have ENVIRONMENTAL Clearance?YES **Have MATERIALS Memo?**NA Have U&RR Clearance? YES Have C&S Approval?NA Have CUSTOMIZED Schedule?NA Have R/W Clearance?NO Scoping Document Completed?NA

**25. DESCRIPTION OF REQUEST:** 

Increase budget.

Request for Construction funding including Right of way acquisition.

The Original \$15k was for Design only. The additional \$641k is for Right of Way and Construction. This project was developed with all Design and Construction under the 01C subphase.

Final estimates received for work by Railroad and City of Tempe. Tempe will finalize right of way purchase from Railroad. Tempe will install medians, relocate impacted sidewalks. Railroad will then install additional signal equipment and reconstruct the road crossing. Staff charges will use existing funds in the 01C phase. FHWA R/W has approved acquisition of right of way at the same time construction funds are requested.

Right of Way - \$25k Railroad - \$502K City of Tempe - \$116k

#### 27. CONCERNS OF THE PROJECT TEAM REGARDING THE REQUEST:

#### **28. OTHER ALTERNATIVES:**

# **REQUESTED ACTIONS:**

Change in FY.

Request to be in PPAC Agenda for 8/28/2013.

Change in Budget.

#### APPROVED/RECOMMENDED ACTIONS:





# ARIZONA DEPARTMENT OF TRANSPORTATION INTERMODAL TRANSPORTATION DIVISION WER DRA DECLEST FORM (warrion 2.0)

WEB PRB REQUEST FORM (version 3.0)

At Phone #:

1. PRB MEETING DATE:08/20/2013

2. Phone Teleconference?No

Video Teleconference?No Click here to view all previous PRB Actions for this project

GENERAL INFORMATION

3. Form Date: 4. Project Manager / Presenter Information:

08/22/2013 Mark Henige (602) 712-7132 **5. Form Created By:** 9235 Proj Mgmt Grp-Const Chrgs 205 S 17th Ave, 295, 614E

Mark Henige

PROJECT INFORMATION

<u>6. Project Location / Name:</u> <u>7. Type of Work:</u>

SAN CARLOS APACHE TRIBE WEST PATH & ENTRY DESIGN PATHWAY AND ENTRY MONUMENT

MONUMENT

 8. CPS Id:
 9. District:
 10. Route:
 11. County:
 12. Beg MP:
 13. TRACS #:
 14. Len (mi.):
 15. Fed ID #:

 ME1K
 Globe
 70
 Gila
 255.0
 H802501D
 0
 070-A(208)A

PROJECT REQUEST SUMMARY

17. Original Program Item # (Current 5 Yr Program):

 18. Current Approved
 18a. (+/-) Program Budget
 18b. Total Program Budget

 Program Budget (in \$000):
 Request (in \$000):
 After Request (in \$000):

 204
 252
 456

19. Currently Approved Budget Funding List: 19a. New / E

19a. New / Budget Change Request Funding List:

Amount (in \$000): 197 Fund Item #: 75312 Amount (in \$000): 252 Fund Item #: 71614

<u>Comments:</u> <u>Details:</u> <u>Comments:</u> <u>Details:</u>

FY:0-.-. Design FY:2014-TRANSPORTATION
Design ALTERNATIVES-Projects of

ALTERNATIVES-Projects of Opportunity Local TA Projects

Amount (in \$000): 42 Fund Item #: VARSP10

Comments: Details:

FY:0-.-.

Amount (in \$000): -33 Fund Item #: VARSP11

Comments: Details: FY:0-,-.

20. JPA #s:

CURRENTLY APPROVED SCHEDULE CHANGE REQUEST / NEW PROJECT SCHEDULE

21. Current Fiscal Year: 21a. Request Fiscal Year to:

22. Current Bid Pkg Ready Date: 05/01/2014 22a. Request Bid Pkg Ready Date to:

23. Current Bid Adv Date: 06/02/2014 23a. Request Bid Adv Date to:

**ADDITIONAL DETAILS** 

 24a. Scope Changed? Yes
 24c. Work Type Changed? No

 24b. Project Name/Location Changed? Yes
 24d. What is the current Stage? Pre Stage II

 Have ENVIRONMENTAL Clearance? NO
 Have MATERIALS Memo? NO

 Have U&RR Clearance? NO
 Have C&S Approval? NO

 Have R/W Clearance? NO
 Have CUSTOMIZED Schedule? NO

 Scoping Document Completed? NO

25. DESCRIPTION OF REQUEST:

Increase budget.

Change in scope.

Change project name to West Reservation Boundary to San Carlos River

Request increase in budget to finalize scoping and complete final design. Additional scoping funds are due to a redesign of the entry monument as well as necessary environmental updates due to the relocation of the pathway from the south side of US 70 to north side. This project was approved as a Round 17 2009 TE project.

Additional funds for Scoping = \$50k Additional funds for Final Design = \$127k

Staff = \$53k Consultant = \$177k ICAP = \$22k

#### 27. CONCERNS OF THE PROJECT TEAM REGARDING THE REQUEST:

#### **28. OTHER ALTERNATIVES:**

### **REQUESTED ACTIONS:**

Change in Project Name/Location. Change in Scope.

Request to be in PPAC Agenda for 8/28/2013 .

Change in Budget.

# APPROVED/RECOMMENDED ACTIONS:





# ARIZONA DEPARTMENT OF TRANSPORTATION INTERMODAL TRANSPORTATION DIVISION WER DRA DECLEST FORM (warrion 2.0)

# WEB PRB REQUEST FORM (version 3.0)

At Phone #:

1. PRB MEETING DATE:08/20/2013

2. Phone Teleconference?No

Video Teleconference?No

Click here to view all previous PRB Actions for this project

**GENERAL INFORMATION** 

3. Form Date: 4. Project Manager / Presenter Information:

08/21/2013 Mark Henige (602) 712-7132 **5. Form Created By:** 9235 Proj Mgmt Grp-Const Chrgs 205 S 17th Ave, 295, 614E

Mark Henige

PROJECT INFORMATION

6. Project Location / Name: 7. Type of Work:

SAN CARLOS APACHE TRIBE EAST PATH & ENTRY

DESIGN PATH AND ENTRY MONUMENT

MONUMENT

<u>8. CPS Id:</u> <u>9. District:</u> <u>10. Route:</u> <u>11. County:</u> <u>12. Beg MP:</u> <u>13. TRACS #:</u> <u>14. Len (mi.):</u> <u>15. Fed ID #:</u>

MF1K Safford 70 Graham 291.0 H803101D 9.0 070-A(207)A

PROJECT REQUEST SUMMARY

17. Original Program Item # (Current 5 Yr Program):

18. Current Approved18a. (+/-) Program Budget18b. Total Program BudgetProgram Budget (in \$000):Request (in \$000):After Request (in \$000):

213 55 268

19. Currently Approved Budget Funding List: 19a. New / Budget Change Request Funding List:

Amount (in \$000): 197 Fund Item #: 75312 Amount (in \$000): 55 Fund Item #: 71614

Comments: Details: Comments: Details:

Design FY:0-.-. FY:2014-TRANSPORTATION

ALTERNATIVES-Projects of

Amount (in \$000): 4 Fund Item #: OTHR Opportunity Local TA Projects

Comments: Details:

Comments: Details: FY:0-.-.

S1 & K1

Amount (in \$000): 12 Fund Item #: OTH12

Comments: Details:

FY:2012-OTHER SOURCE-.

CAX

20. JPA #s:

CURRENTLY APPROVED SCHEDULE CHANGE REQUEST / NEW PROJECT SCHEDULE

21. Current Fiscal Year: 21a. Request Fiscal Year to:

22. Current Bid Pkg Ready Date: 22a. Request Bid Pkg Ready Date to:

23. Current Bid Adv Date: 23a. Request Bid Adv Date to:

**ADDITIONAL DETAILS** 

 24a. Scope Changed? Yes
 24c. Work Type Changed? No

 24b. Project Name/Location Changed? Yes
 24d. What is the current Stage? N/A

 Have ENVIRONMENTAL Clearance? NO
 Have MATERIALS Memo? NO

 Have U&RR Clearance? NO
 Have C&S Approval? NO

 Have R/W Clearance? NO
 Have CUSTOMIZED Schedule? NO

**25. DESCRIPTION OF REQUEST:** 

Increase budget.

Change scope.

Change project name to Calva Rd to East Reservation Boundary

**Scoping Document Completed?**NO

Request additional funds to complete Project Assessment (PA) and revise Stage II Plans. This includes additional environmental activities and coordination with the San Carlos Apache Tribal Transportation (SCAT). This project was approved as a Round 17 2009 TE project.

Staff = \$8k Consultant = \$42k ICAP = \$5k

# 27. CONCERNS OF THE PROJECT TEAM REGARDING THE REQUEST:

#### **28. OTHER ALTERNATIVES:**

# **REQUESTED ACTIONS:**

Change in Project Name/Location.

Change in Scope.

Request to be in PPAC Agenda for 8/28/2013.

Change in Budget.

# APPROVED/RECOMMENDED ACTIONS:





# ARIZONA DEPARTMENT OF TRANSPORTATION INTERMODAL TRANSPORTATION DIVISION WER DRE REQUEST FORM (vorsion 2.0)

WEB PRB REQUEST FORM (version 3.0)
1. PRB MEETING DATE:08/20/2013

2. Phone Teleconference?No

Video Teleconference?No

At Phone #:

Click here to view all previous PRB Actions for this project

**GENERAL INFORMATION** 

3. Form Date: 4. Project Manager / Presenter Information:

08/22/2013 Amy Ritz (602) 712-4691

<u>5. Form Created By:</u> 9252 Valley Proj Mgmt Rarf 1611 W Jackson St, , EM01

Amy Ritz

PROJECT INFORMATION

6. Project Location / Name: 7. Type of Work:

US60, Superstition, Crismon Road - Ironwood Drive Design Concept Report and Environmental Study

8. CPS Id: 9. District: 10. Route: 11. County: 12. Beg MP: 13. TRACS #: 14. Len (mi.): 15. Fed ID #:

EN1M Phoenix 60 Maricopa 192 H866501L 3

PROJECT REQUEST SUMMARY

17. Original Program Item # (Current 5 Yr Program):

 18. Current Approved
 18a. (+/-) Program Budget
 18b. Total Program Budget

 Program Budget (in \$000):
 Request (in \$000):
 After Request (in \$000):

 870
 1.070
 1.940

870 1,070 1,940

19. Currently Approved Budget Funding List: 19a. New / Budget Change Request Funding List:

Amount (in \$000): 662 Fund Item #: 42413 Amount (in \$000): 1,070 Fund Item #: 42214

<u>Comments:</u> <u>Details:</u> <u>Comments:</u> <u>Details:</u>

2013 MAG Regionwide -- FY:0-.-. FY:2014-MAG

Design Change Orders REGIONWIDE-Preliminary

Amount (in \$000): 208 Fund Item #: 42313 Engineering (Management Consultants, 30% Plans

Comments: Details: Design)

FY:0-,-.

I certify that I have verified AND received approval for ALL of the new Funding Sources listed above.

20. JPA #s:

CURRENTLY APPROVED SCHEDULE CHANGE REQUEST / NEW PROJECT SCHEDULE

21. Current Fiscal Year: 21a. Request Fiscal Year to:

22. Current Bid Pkg Ready Date: TBD <u>22a. Request Bid Pkg Ready Date to:</u>

23. Current Bid Adv Date: TBD 23a. Request Bid Adv Date to:

**ADDITIONAL DETAILS** 

24a. Scope Changed?No	24c. Work Type Changed?No
24b. Project Name/Location Changed?No	24d. What is the current Stage?N/A
Have ENVIRONMENTAL Clearance?NO	Have MATERIALS Memo?NO
Have U&RR Clearance?NO	Have C&S Approval?NO
Have R/W Clearance?NO	Have CUSTOMIZED Schedule?NO
Scoping Document Completed?NO	

### **25. DESCRIPTION OF REQUEST:**

Increase budget.

# 26. JUSTIFICATION:

The DCR and environmental study were partially funded (\$612,228) from FY13 funds. Based on FHWA and other stakeholder input, the scope of the study has been modified to include evaluation of a full interchange at Meridian Road. These additional funds are needed to complete the study.

ICAP: 92.424

# 27. CONCERNS OF THE PROJECT TEAM REGARDING THE REQUEST:

# **28. OTHER ALTERNATIVES:**

# REQUESTED ACTIONS:

Request to be in PPAC Agenda for 8/28/2013 . Change in Budget.

# APPROVED/RECOMMENDED ACTIONS:





# ARIZONA DEPARTMENT OF TRANSPORTATION INTERMODAL TRANSPORTATION DIVISION WEB PRB REQUEST FORM (version 3.0)

At Phone #:

1. PRB MEETING DATE:08/20/2013

2. Phone Teleconference?No Video Teleconference?No

Click here to view all previous PRB Actions for this project

**GENERAL INFORMATION** 

4. Project Manager / Presenter Information: 3. Form Date:

08/22/2013 Carmelo Acevedo (602) 712-7559

9019 Valley Proj Const Direct 1611 W Jackson St., EM01 5. Form Created By:

Carmelo Acevedo

PROJECT INFORMATION

6. Project Location / Name: 7. Type of Work: SOUTH MTN FREEWAY DCR & EIS

8. CPS Id: 9. District: 11. County: 12. Beg MP: 13. TRACS #: 14. Len (mi.): 10. Route: 15. Fed ID #:

ZS1G Phoenix 202 Maricopa 54.0 H576401L 22

PROJECT REQUEST SUMMARY

17. Original Program Item # (Current 5 Yr Program):

18. Current Approved 18a. (+/-) Program Budget 18b. Total Program Budget Program Budget (in \$000): Request (in \$000): After Request (in \$000):

27,719 170 27,889

19. Currently Approved Budget Funding List: 19a. New / Budget Change Request Funding List:

Amount (in \$000): Comments:	5	Fund Item #: Details: FY:0	VARSP00
Amount (in \$000): Comments:	30	Fund Item #: Details: FY:0	VARSP01
Amount (in \$000): Comments:	2	Fund Item #: Details: FY:0	VARSP02
Amount (in \$000): Comments:	100	Fund Item #: Details: FY:0	VARSP03
Amount (in \$000): Comments:	154	Fund Item #: Details: FY:0	VARSP04
Amount (in \$000): Comments:	17	Fund Item #: Details: FY:0	VARSP05
Amount (in \$000): Comments:	95	Fund Item #: Details: FY:0	VARSP06
Amount (in \$000): Comments:	65	Fund Item #: Details: FY:0	VARSP07
Amount (in \$000): Comments:	55	Fund Item #: Details: FY:0	VARSP08
Amount (in \$000): Comments:	90	Fund Item #: Details: FY:0	VARSP09
Amount (in \$000): Comments:	155	Fund Item #: Details: FY:0	VARSP10
Amount (in \$000): Comments:	23	Fund Item #: Details: FY:0	VARSP11
Amount (in \$000): Comments:	228	Fund Item #: Details: FY:0	42312
Amount (in \$000): Comments:	1,437	Fund Item #: Details: FY:0	42210
Amount (in \$000): Comments:	31	Fund Item #: Details: FY:0	42310

Amount (in \$000): 170

Comments: Pund Item #: 42314

Details: FY:2014-MAG
REGIONWIDE-Preliminary
Engineering (ADOT Staff)

Amount (in \$000): Comments:	659	Fund Item #: Details: FY:0	42311
Amount (in \$000): Comments:	412	Fund Item #: Details: FY:0	42413
Amount (in \$000): Comments:	666	Fund Item #: Details: FY:0	42212
Amount (in \$000): Comments:	20	Fund Item #: Details: FY:0	42313
Amount (in \$000): Comments:	730	Fund Item #: Details: FY:0	42412
Amount (in \$000): Comments:	60	Fund Item #: Details: FY:0	77607
Amount (in \$000): Comments:	10	Fund Item #: Details: FY:0	41307
Amount (in \$000): Comments:	500	Fund Item #: Details: FY:0	42408
Amount (in \$000): Comments:	1,928	Fund Item #: Details: FY:0	42411
Amount (in \$000): Comments:	1,726	Fund Item #: Details: FY:0	42213
Amount (in \$000): Comments:	17,876	Fund Item #: Details: FY:0	42410

I certify that I have verified AND received approval for ALL of the new Funding Sources listed above.

# 20. JPA #s:

CURRENTLY APPROVED SCHEDULE	CHANGE REQUEST / NEW PROJECT SCHEDULE
21. Current Fiscal Year:	21a. Request Fiscal Year to:
22. Current Bid Pkg Ready Date:	22a. Request Bid Pkg Ready Date to:
23. Current Bid Adv Date:	23a. Request Bid Adv Date to:

# **ADDITIONAL DETAILS**

24a. Scope Changed?No	24c. Work Type Changed?No
24b. Project Name/Location Changed?No	24d. What is the current Stage?N/A
Have ENVIRONMENTAL Clearance?NO	Have MATERIALS Memo?NO
Have U&RR Clearance?NO	Have C&S Approval?NO
Have R/W Clearance?NO	Have CUSTOMIZED Schedule?NO
Scoping Document Completed?NO	

# 25. DESCRIPTION OF REQUEST: Increase budget.

Additional efforts required to complete final EIS.

Continue Communications and Community Partnership \$155k and continue review effort of roadway and drainage \$15k

TIP number DOT14-168

Staff - \$26k Consultant - \$127k ICAP - \$17k

### 27. CONCERNS OF THE PROJECT TEAM REGARDING THE REQUEST:

### **28. OTHER ALTERNATIVES:**

# **REQUESTED ACTIONS:**

Request to be in PPAC Agenda for 8/28/2013 . Change in Budget.

# APPROVED/RECOMMENDED ACTIONS:





# ARIZONA DEPARTMENT OF TRANSPORTATION INTERMODAL TRANSPORTATION DIVISION WEB PRB REQUEST FORM (version 3.0)

1. PRB MEETING DATE:08/20/2013

2. Phone Teleconference?Yes At Phone #: (928) 317-2115

Video Teleconference?No Click here to view all previous PRB Actions for this project

**GENERAL INFORMATION** 

4. Project Manager / Presenter Information: 3. Form Date:

08/22/2013 Paul Patane (928) 317-2115 2243 E Gila Ridge Rd, , Y200

Isabell Garcia

8200 Yuma District 5. Form Created By:

PROJECT INFORMATION

6. Project Location / Name: 7. Type of Work: INTERNATIONAL BORDER - JUAN SANCHEZ BLVD **Utility Relocation** 

8. CPS Id: 12. Beg MP: 13. TRACS #: 9. District: 10. Route: **11. County:** 14. Len (mi.): 15. Fed ID #:

KM1K Yuma 95 Yuma 0.0 H800301D 1.7 STP-095-A(204

)T

PROJECT REQUEST SUMMARY

10012 17. Original Program Item # (Current 5 Yr Program):

18. Current Approved 18a. (+/-) Program Budget 18b. Total Program Budget Program Budget (in \$000): Request (in \$000): After Request (in \$000):

1.820 192 2,012

19. Currently Approved Budget Funding List: 19a. New / Budget Change Request Funding List:

Amount (in \$000): Comments:	1,224	Fund Item #: Details: FY:0	72512	Amount (in \$000) Comments: Utility relocation
Amount (in \$000): Comments:	6	Fund Item #: Details: FY:0	77612	
Amount (in \$000): Comments:	210	Fund Item #: Details: FY:0	71112	
Amount (in \$000): Comments:	200	Fund Item #: Details: FY:0	72313	
Amount (in \$000): Comments:	60	Fund Item #: Details: FY:0	70110	
Amount (in \$000): Comments:	56	Fund Item #: Details: FY:0	70111	
Amount (in \$000): Comments:	40	Fund Item #: Details: FY:0	VARSP09	
Amount (in \$000): Comments:	34	Fund Item #: Details: FY:0	VARSP10	
Amount (in \$000): Comments:	-10	Fund Item #: Details: FY:0	VARSP11	

 Amount (in \$000):
 192
 Fund Item #:
 72314

 Comments:
 Details:

FY:2014-CONTINGENCY-Pro gram Cost Adjustments

I certify that I have verified AND received approval for ALL of the new Funding Sources listed above.

**20. JPA #s:** 12-008, 11-111

ALL of the JPA(s) been signed? Yes ADOT will advertise this project? Yes

CURRENTLY APPROVED SCHEDULE CHANGE REQUEST / NEW PROJECT SCHEDULE

21. Current Fiscal Year: 2014 21a. Request Fiscal Year to:

22. Current Bid Pkg Ready Date: TBD 22a. Request Bid Pkg Ready Date to:

23. Current Bid Adv Date: TBD 23a. Request Bid Adv Date to:

#### **ADDITIONAL DETAILS**

7.55111.6107.12.5217.1126	
24a. Scope Changed? No	24c. Work Type Changed?No
24b. Project Name/Location Changed?No	24d. What is the current Stage? Stage III
Have ENVIRONMENTAL Clearance? YES	Have MATERIALS Memo?YES
Have U&RR Clearance?NO	Have C&S Approval?NO
Have R/W Clearance?NO	Have CUSTOMIZED Schedule?YES
Scoping Document Completed?YES	

## 25. DESCRIPTION OF REQUEST:

Increase budget.

### **26. JUSTIFICATION:**

Utility relocation funds will be needed in the amount of \$175,000 plus ICAP total \$191,555 to pay for utility relocations with prior rights.

### 27. CONCERNS OF THE PROJECT TEAM REGARDING THE REQUEST:

#### **28. OTHER ALTERNATIVES:**

#### **REQUESTED ACTIONS:**

Request to be in PPAC Agenda for 8/28/2013 . Change in Budget.

#### APPROVED/RECOMMENDED ACTIONS:





#### ARIZONA DEPARTMENT OF TRANSPORTATION INTERMODAL TRANSPORTATION DIVISION

#### WEB PRB REQUEST FORM (version 3.0)

At Phone #:

1. PRB MEETING DATE:08/20/2013

2. Phone Teleconference?No

Video Teleconference?No

Click here to view all previous PRB Actions for this project

**GENERAL INFORMATION** 

4. Project Manager / Presenter Information: 3. Form Date:

08/20/2013 Frank Hakari (602) 712-7468

Frank Hakari

MP 302 - 311

9235 Proj Mgmt Grp-Const Chrgs 5. Form Created By:

205 S 17th Ave, 295, 614E

PROJECT INFORMATION

6. Project Location / Name:

7. Type of Work:

Design Pavement Preservation

8. CPS Id: 9. District: 12. Beg MP: 15. Fed ID #: 10. Route: **11. County:** 13. TRACS #: 14. Len (mi.):

CW1M Globe 60 Gila 302.0 H859901D 9.0 STP

060-E(214)T

PROJECT REQUEST SUMMARY

17. Original Program Item # (Current 5 Yr Program):

18. Current Approved 18a. (+/-) Program Budget 18b. Total Program Budget Request (in \$000): After Request (in \$000): Program Budget (in \$000):

> -320 320

19. Currently Approved Budget Funding List: 19a. New / Budget Change Request Funding List:

Amount (in \$000): 320 Fund Item #: 26114 Amount (in \$000): Fund Item #: 70014

Comments: **Details:** Comments: Details:

FY:2014-MP 302 - 311-Design

FY:2014-ENGINEERING SUPPORT-Construction Preparation: Technical

Amount (in \$000): 320 Fund Item #: 23113 **Engineering Group** Details: Comments:

FY:0-.-.

20. JPA #s:

**CURRENTLY APPROVED SCHEDULE** CHANGE REQUEST / NEW PROJECT SCHEDULE

21. Current Fiscal Year: 21a. Request Fiscal Year to:

22. Current Bid Pkg Ready Date: **TBD** 22a. Request Bid Pkg Ready Date to:

TBD 23. Current Bid Adv Date: 23a. Request Bid Adv Date to:

ADDITIONAL DETAILS

24a. Scope Changed?No	24c. Work Type Changed?No
24b. Project Name/Location Changed?No	24d. What is the current Stage? Pre Stage II
Have ENVIRONMENTAL Clearance?NO	Have MATERIALS Memo?NO
Have U&RR Clearance?NO	Have C&S Approval?NO
Have R/W Clearance?NO	Have CUSTOMIZED Schedule?NO
Scoping Document Completed?NO	

#### 25. DESCRIPTION OF REQUEST:

Decrease budget.

**26. JUSTIFICATION:** 

Adequate funds have already been programmed to design this project.

27. CONCERNS OF THE PROJECT TEAM REGARDING THE REQUEST:

28. OTHER ALTERNATIVES:

REQUESTED ACTIONS:

APPROVED/RECOMMENDED ACTIONS:

Change in Budget.

Item(s) Approved. PRB Only

PRB APPROVED



#### ARIZONA DEPARTMENT OF TRANSPORTATION INTERMODAL TRANSPORTATION DIVISION WEB PRB REQUEST FORM (version 3.0)

At Phone #:

1. PRB MEETING DATE:08/20/2013

2. Phone Teleconference?No

Video Teleconference?No Click here to view all previous PRB Actions for this project

**GENERAL INFORMATION** 

4. Project Manager / Presenter Information: 3. Form Date:

08/22/2013 (602) 712-6660 Evelyn Ma

5. Form Created By:

Evelyn Ma

9235 Proj Mgmt Grp-Const Chrgs 205 S 17th Ave, 295, 614E

PROJECT INFORMATION

6. Project Location / Name: 7. Type of Work:

**NEAR SUMMIT** Design

8. CPS Id: 9. District: 11. County: 10. Route: 12. Beg MP: 13. TRACS #: 14. Len (mi.): 15. Fed ID #:

YZ1L Globe Gila 156.8 H855901D 0.2 077-A(212)T

PROJECT REQUEST SUMMARY

33012 17. Original Program Item # (Current 5 Yr Program):

18. Current Approved 18a. (+/-) Program Budget 18b. Total Program Budget Program Budget (in \$000): Request (in \$000): After Request (in \$000):

> 200 400

19. Currently Approved Budget Funding List: 19a. New / Budget Change Request Funding List:

Amount (in \$000): 200 Fund Item #: 77012 Amount (in \$000): 200 Fund Item #: 77014

Comments: Details: Comments: Details:

FY:0-.-. FY:2014-SLOPE

MANAGEMENT-Design/Constr

uct

20. JPA #s:

**CURRENTLY APPROVED SCHEDULE CHANGE REQUEST / NEW PROJECT SCHEDULE** 

21. Current Fiscal Year: 21a. Request Fiscal Year to:

22. Current Bid Pkg Ready Date: 22a. Request Bid Pkg Ready Date to:

23a. Request Bid Adv Date to: 23. Current Bid Adv Date:

**ADDITIONAL DETAILS** 

24a. Scope Changed?No 24c. Work Type Changed?No 24d. What is the current Stage?Stage II 24b. Project Name/Location Changed? No **Have ENVIRONMENTAL Clearance?**NO Have MATERIALS Memo?NO Have U&RR Clearance?NO Have C&S Approval?NO Have R/W Clearance?NO Have CUSTOMIZED Schedule?NO

25. DESCRIPTION OF REQUEST:

**Scoping Document Completed?**NO

Increase budget.

#### **26. JUSTIFICATION:**

The scope of this project is to mitigate the rockfall hazard on SR 77 between MP 156.76 and 156.94. Design consultant will perform a geological evaluation of the rock cut slopes and develop conceptual level mitigation alternatives. The original funding did not include any right of way preliminary engineering (PE) work and acquisition. After the Geological Consultant provided a few Slope Stability/Rockfall Haazard mitigation alternatives, the project team decided to use the drapery wire mesh rock containment system which requires additional right-of-way at the top of the slope for anchors. The requested funding will cover the cost for PE work as well as the acquisition effort.

Staff - \$68k Consultant - \$110k Acquisition - \$4k ICAP - \$18k

#### 27. CONCERNS OF THE PROJECT TEAM REGARDING THE REQUEST:

#### **28. OTHER ALTERNATIVES:**

#### **REQUESTED ACTIONS:**

Request to be in PPAC Agenda for 8/28/2013.

#### APPROVED/RECOMMENDED ACTIONS:

Item(s) Approved.





#### ARIZONA DEPARTMENT OF TRANSPORTATION INTERMODAL TRANSPORTATION DIVISION

WEB PRB REQUEST FORM (version 3.0)

1. PRB MEETING DATE:08/13/2013

2. Phone Teleconference?No

At Phone #:

Video Teleconference?No Click here to view all previous PRB Actions for this project

**GENERAL INFORMATION** 

4. Project Manager / Presenter Information: 3. Form Date:

08/20/2013 Kevin Robertson (602) 712-3131

9975 Materials Group-Cons Chrgs 1221 N 21st Ave, , 068R 5. Form Created By:

Kevin Robertson

PROJECT INFORMATION

6. Project Location / Name: 7. Type of Work:

US 60 - MP 42 DESIGN PAVEMENT REHABILITATION

8. CPS Id: 9. District: 11. County: 13. TRACS #: 10. Route: 12. Beg MP: 14. Len (mi.): 15. Fed ID #:

NQ1M Yuma 10 La Paz 30.0

(Tracs# not in Adv)

PROJECT REQUEST SUMMARY

17. Original Program Item # (Current 5 Yr Program):

18. Current Approved 18a. (+/-) Program Budget 18b. Total Program Budget Request (in \$000): After Request (in \$000): Program Budget (in \$000):

> 320 320

19. Currently Approved Budget Funding List: 19a. New / Budget Change Request Funding List:

Amount (in \$000): Fund Item #: Amount (in \$000): 320 Fund Item #: 70014

Comments: Details: Comments: Details:

> FY:2014-ENGINEERING SUPPORT-Construction Preparation: Technical **Engineering Group**

I certify that I have verified AND received approval for ALL of the new Funding Sources listed above.

20. JPA #s:

**CURRENTLY APPROVED SCHEDULE** CHANGE REQUEST / NEW PROJECT SCHEDULE

21a. Request Fiscal Year to: 21. Current Fiscal Year: 2014

22. Current Bid Pkg Ready Date: 22a. Request Bid Pkg Ready Date to:

23. Current Bid Adv Date: 23a. Request Bid Adv Date to:

ADDITIONAL DETAILS

24a. Scope Changed? No 24c. Work Type Changed? No 24b. Project Name/Location Changed? No 24d. What is the current Stage? N/A Have ENVIRONMENTAL Clearance?NO **Have MATERIALS Memo?**NO Have U&RR Clearance?NO Have C&S Approval?NO Have CUSTOMIZED Schedule?NO Have R/W Clearance?NO **Scoping Document Completed?**NO

25. DESCRIPTION OF REQUEST:

Establish a new project.

26. JUSTIFICATION:

The existing pavement is severly rutted and cracked. Milling and replacing will extend the life of the pavement and improve the ride quality. This project is the next priority on the Pavement Preservation list. Construction funding will come from FY17 Pavement Preservation subprogram.

Staff - \$292k

ICAP (9.46pct) - \$28k

27. CONCERNS OF THE PROJECT TEAM REGARDING THE REQUEST:

#### **28. OTHER ALTERNATIVES:**

#### **REQUESTED ACTIONS:**

Establish a New Project.
Request to be in PPAC Agenda for 8/28/2013.

#### APPROVED/RECOMMENDED ACTIONS:





#### ARIZONA DEPARTMENT OF TRANSPORTATION INTERMODAL TRANSPORTATION DIVISION

WEB PRB REQUEST FORM (version 3.0)

1. PRB MEETING DATE:08/20/2013

2. Phone Teleconference?No

Video Teleconference?No Click here to view all previous PRB Actions for this project

At Phone #:

**GENERAL INFORMATION** 

4. Project Manager / Presenter Information: 3. Form Date:

08/20/2013 Kevin Robertson (602) 712-3131 9975 Materials Group-Cons Chrgs 1221 N 21st Ave, 068R

5. Form Created By:

6. Project Location / Name:

Kevin Robertson

PROJECT INFORMATION

7. Type of Work: CANOA RANCH REST AREA TO DUVAL MINE RD **DESIGN PAVEMENT REHABILITATION** 

13. TRACS #: 8. CPS Id: 9. District: 10. Route: **11. County:** 12. Beg MP: 14. Len (mi.): 15. Fed ID #:

VH1M Tucson 19 Pima 31.8 10.7

(Tracs# not in Adv)

PROJECT REQUEST SUMMARY

17. Original Program Item # (Current 5 Yr Program):

18. Current Approved 18a. (+/-) Program Budget 18b. Total Program Budget Program Budget (in \$000): Request (in \$000): After Request (in \$000):

320 320

19. Currently Approved Budget Funding List: 19a. New / Budget Change Request Funding List:

Amount (in \$000): Fund Item #: Amount (in \$000): 320 Fund Item #: 70014

Comments: Details: Comments: Details:

> FY:2014-ENGINEERING SUPPORT-Construction Preparation: Technical **Engineering Group**

20. JPA #s:

**CURRENTLY APPROVED SCHEDULE** CHANGE REQUEST / NEW PROJECT SCHEDULE

21. Current Fiscal Year: 2014 21a. Request Fiscal Year to:

22. Current Bid Pkg Ready Date: 22a. Request Bid Pkg Ready Date to:

23. Current Bid Adv Date: 23a. Request Bid Adv Date to:

ADDITIONAL DETAILS

24a. Scope Changed?No 24c. Work Type Changed? No 24b. Project Name/Location Changed? No 24d. What is the current Stage? N/A **Have ENVIRONMENTAL Clearance?**NO **Have MATERIALS Memo?**NO Have U&RR Clearance?NO Have C&S Approval?NO Have CUSTOMIZED Schedule?NO Have R/W Clearance?NO

**Scoping Document Completed?**NO

25. DESCRIPTION OF REQUEST:

Establish a new project.

26. JUSTIFICATION:

The existing pavement is severely rutted and cracked. Milling and replacing the existing asphalt will extend the life of the pavement and improve the ride.

Construction is anticipated in FY17.

Staff - \$292k ICAP - \$28k

27. CONCERNS OF THE PROJECT TEAM REGARDING THE REQUEST:

#### **28. OTHER ALTERNATIVES:**

#### **REQUESTED ACTIONS:**

Establish a New Project.
Request to be in PPAC Agenda for 8/28/2013.

#### APPROVED/RECOMMENDED ACTIONS:





#### ARIZONA DEPARTMENT OF TRANSPORTATION INTERMODAL TRANSPORTATION DIVISION

WEB PRB REQUEST FORM (version 3.0)

1. PRB MEETING DATE:08/13/2013

2. Phone Teleconference?No

At Phone #:

Video Teleconference?No Click here to view all previous PRB Actions for this project

**GENERAL INFORMATION** 

4. Project Manager / Presenter Information: 3. Form Date:

08/20/2013 Kevin Robertson (602) 712-3131

9975 Materials Group-Cons Chrgs 1221 N 21st Ave, , 068R 5. Form Created By:

Kevin Robertson

PROJECT INFORMATION

6. Project Location / Name: 7. Type of Work:

JCT SR 90 - KACHINA DESIGN PAVEMENT REHABILITATION

9. District: 13. TRACS #: 8. CPS Id: 10. Route: **11. County:** 12. Beg MP: 14. Len (mi.): 15. Fed ID #:

VB1M Safford 92 Cochise 321.2

(Tracs# not in Adv)

PROJECT REQUEST SUMMARY

17. Original Program Item # (Current 5 Yr Program):

18. Current Approved 18a. (+/-) Program Budget 18b. Total Program Budget Program Budget (in \$000): Request (in \$000): After Request (in \$000):

> 320 320

19. Currently Approved Budget Funding List: 19a. New / Budget Change Request Funding List:

Amount (in \$000): Fund Item #: Amount (in \$000): 320 Fund Item #: 70014

Comments: Details: Comments: Details:

> FY:2014-ENGINEERING SUPPORT-Construction Preparation: Technical **Engineering Group**

I certify that I have verified AND received approval for ALL of the new Funding Sources listed above.

20. JPA #s:

**CURRENTLY APPROVED SCHEDULE** CHANGE REQUEST / NEW PROJECT SCHEDULE

21a. Request Fiscal Year to: 21. Current Fiscal Year: 2014

22. Current Bid Pkg Ready Date: 22a. Request Bid Pkg Ready Date to:

23. Current Bid Adv Date: 23a. Request Bid Adv Date to:

ADDITIONAL DETAILS

24a. Scope Changed? No 24c. Work Type Changed? No 24b. Project Name/Location Changed? No 24d. What is the current Stage? N/A Have ENVIRONMENTAL Clearance?NO **Have MATERIALS Memo?**NO Have U&RR Clearance?NO Have C&S Approval?NO Have CUSTOMIZED Schedule?NO Have R/W Clearance?NO **Scoping Document Completed?**NO

25. DESCRIPTION OF REQUEST:

Establish a new project.

26. JUSTIFICATION:

The existing pavement is severly rutted and cracked. Milling and replacing will extend the life of the pavement and improve the ride quality. This project is the next priority on the Pavement Preservation list. Construction funding will come from FY17 Pavement Preservation subprogram.

Staff - \$292k

ICAP (9.46pct) - \$28k

27. CONCERNS OF THE PROJECT TEAM REGARDING THE REQUEST:

#### **28. OTHER ALTERNATIVES:**

#### **REQUESTED ACTIONS:**

Establish a New Project.
Request to be in PPAC Agenda for 8/28/2013.

#### APPROVED/RECOMMENDED ACTIONS:





#### ARIZONA DEPARTMENT OF TRANSPORTATION INTERMODAL TRANSPORTATION DIVISION

WEB PRB REQUEST FORM (version 3.0)

1. PRB MEETING DATE:08/13/2013

2. Phone Teleconference?No

At Phone #:

Video Teleconference?No Click here to view all previous PRB Actions for this project

**GENERAL INFORMATION** 

4. Project Manager / Presenter Information: 3. Form Date:

08/20/2013 Kevin Robertson (602) 712-3131

9975 Materials Group-Cons Chrgs 1221 N 21st Ave,, 068R 5. Form Created By:

Kevin Robertson

PROJECT INFORMATION

6. Project Location / Name: 7. Type of Work:

JOSHUA RD - JCT US 60 PAVEMENT REHABILITATION (OVERLAY + CHIP SEAL)

9. District: 8. CPS Id: 10. Route: **11. County:** 12. Beg MP: 13. TRACS #: 14. Len (mi.): 15. Fed ID #:

RK1M Yuma 72 I a Paz 30.0 20

(Tracs# not in Adv)

PROJECT REQUEST SUMMARY

17. Original Program Item # (Current 5 Yr Program):

18. Current Approved 18a. (+/-) Program Budget 18b. Total Program Budget Program Budget (in \$000): Request (in \$000): After Request (in \$000):

> 320 320

19. Currently Approved Budget Funding List: 19a. New / Budget Change Request Funding List:

Amount (in \$000): Fund Item #: Amount (in \$000): 320 Fund Item #: 70014

Comments: Details: Comments: Details:

> FY:2014-ENGINEERING SUPPORT-Construction Preparation: Technical **Engineering Group**

I certify that I have verified AND received approval for ALL of the new Funding Sources listed above.

20. JPA #s:

**CURRENTLY APPROVED SCHEDULE** CHANGE REQUEST / NEW PROJECT SCHEDULE

21a. Request Fiscal Year to: 21. Current Fiscal Year: 2014

22. Current Bid Pkg Ready Date: 22a. Request Bid Pkg Ready Date to:

23. Current Bid Adv Date: 23a. Request Bid Adv Date to:

ADDITIONAL DETAILS

24a. Scope Changed? No 24c. Work Type Changed? No 24b. Project Name/Location Changed? No 24d. What is the current Stage? N/A Have ENVIRONMENTAL Clearance?NO **Have MATERIALS Memo?**NO Have U&RR Clearance?NO Have C&S Approval?NO Have CUSTOMIZED Schedule?NO Have R/W Clearance?NO **Scoping Document Completed?**NO

25. DESCRIPTION OF REQUEST:

Establish a new project.

26. JUSTIFICATION:

The existing pavement is rough and cracked with very poor ride quality. Overlaying the existing pavement will extend the life of the pavement and improve the ride quality. This project is the next priority on the Pavement Preservation list. Construction funding will come from FY17 Pavement Preservation subprogram.

Staff - \$292k

ICAP (9.46pct) - \$28k

27. CONCERNS OF THE PROJECT TEAM REGARDING THE REQUEST:

#### **28. OTHER ALTERNATIVES:**

#### **REQUESTED ACTIONS:**

Establish a New Project.
Request to be in PPAC Agenda for 8/28/2013.

#### APPROVED/RECOMMENDED ACTIONS:





#### ARIZONA DEPARTMENT OF TRANSPORTATION INTERMODAL TRANSPORTATION DIVISION WEB PRB REQUEST FORM (version 3.0)

At Phone #:

1. PRB MEETING DATE:07/23/2013

2. Phone Teleconference?No

Video Teleconference?No

Click here to view all previous PRB Actions for this project

**GENERAL INFORMATION** 

4. Project Manager / Presenter Information: 3. Form Date:

07/25/2013 Peng Chen (602) 712-8605 9775 Bridge Management Section

5. Form Created By:

Peng Chen

205 S 17th Ave, 261N, 634X

PROJECT INFORMATION

Statewide Bridge Inspection

6. Project Location / Name:

7. Type of Work:

System Preservation - Engineering

9. District: 11. County: 13. TRACS #: 15. Fed ID #: 8. CPS Id: 10. Route: 12. Beg MP: 14. Len (mi.):

NT1K 999 Statewide M502814X 999-M(096)T

PROJECT REQUEST SUMMARY

17. Original Program Item # (Current 5 Yr Program):

18. Current Approved 18a. (+/-) Program Budget 18b. Total Program Budget Program Budget (in \$000): Request (in \$000): After Request (in \$000):

> 3.300 3.300

19. Currently Approved Budget Funding List: 19a. New / Budget Change Request Funding List:

Amount (in \$000): Fund Item #: Amount (in \$000): 3,300 Fund Item #: 71414

Comments: Details: Comments: Details:

> FY:2014-BRIDGE **INSPECTION & REPAIRS,**

DECK REPLACEMENT & SCOUR-Bridge Inspection Program for emergency bridge repairs & upgrading, DecK Rehabilitation & Replacement

and Scour

20. JPA #s:

**CURRENTLY APPROVED SCHEDULE CHANGE REQUEST / NEW PROJECT SCHEDULE** 

21. Current Fiscal Year: 21a. Request Fiscal Year to:

22. Current Bid Pkg Ready Date: 22a. Request Bid Pkg Ready Date to:

23. Current Bid Adv Date: 23a. Request Bid Adv Date to:

**ADDITIONAL DETAILS** 

24a. Scope Changed? No	24c. Work Type Changed?No
24b. Project Name/Location Changed?No	24d. What is the current Stage?N/A
Have ENVIRONMENTAL Clearance? YES	Have MATERIALS Memo?NA
Have U&RR Clearance?NA	Have C&S Approval?NA
Have R/W Clearance?NA	Have CUSTOMIZED Schedule?NA
Scoping Document Completed?NA	

#### 25. DESCRIPTION OF REQUEST:

Establish a new project.

26. JUSTIFICATION:

Perform safety inspections on in-service bridges statewide and bridge repair assessments.

Staff: \$2300K Consultant: \$1000K

ICAP: N/A

Page 194 of 309

#### 27. CONCERNS OF THE PROJECT TEAM REGARDING THE REQUEST:

#### **28. OTHER ALTERNATIVES:**

#### **REQUESTED ACTIONS:**

Establish a New Project. Request to be in PPAC Agenda for 8/28/2013 .

#### APPROVED/RECOMMENDED ACTIONS:





#### ARIZONA DEPARTMENT OF TRANSPORTATION INTERMODAL TRANSPORTATION DIVISION

WEB PRB REQUEST FORM (version 3.0)

1. PRB MEETING DATE:07/23/2013

2. Phone Teleconference?No

At Phone #:

Video Teleconference?No Click here to view all previous PRB Actions for this project

GENERAL INFORMATION

4. Project Manager / Presenter Information: 3. Form Date:

07/25/2013 Giuly Caceres (602) 712-8654

9235 Proj Mgmt Grp-Const Chrgs 205 S 17th Ave, , 614E 5. Form Created By:

Giuly Caceres

PROJECT INFORMATION

6. Project Location / Name: 7. Type of Work:

County Line - Minnetonka Design Pavement Preservation

8. CPS Id: 11. County: 13. TRACS #: 9. District: 10. Route: 12. Beg MP: 14. Len (mi.): 15. Fed ID #:

SS1M Holbrook 40 Navajo 250 H867501D 040-D(230)T

(Tracs# not in Adv)

PROJECT REQUEST SUMMARY

17. Original Program Item # (Current 5 Yr Program):

18. Current Approved 18a. (+/-) Program Budget 18b. Total Program Budget Request (in \$000): After Request (in \$000): Program Budget (in \$000):

> 320 320

19. Currently Approved Budget Funding List: 19a. New / Budget Change Request Funding List:

Amount (in \$000): Fund Item #: Amount (in \$000): 320 70014 Fund Item #:

Comments: Details: Comments: Details:

> FY:2014-ENGINEERING SUPPORT-Construction Preparation: Technical **Engineering Group**

I certify that I have verified AND received approval for ALL of the new Funding Sources listed above.

20. JPA #s:

**CURRENTLY APPROVED SCHEDULE** CHANGE REQUEST / NEW PROJECT SCHEDULE

21. Current Fiscal Year: 21a. Request Fiscal Year to:

22. Current Bid Pkg Ready Date: 22a. Request Bid Pkg Ready Date to:

23. Current Bid Adv Date: 23a. Request Bid Adv Date to:

ADDITIONAL DETAILS

24a. Scope Changed?No 24c. Work Type Changed? No 24b. Project Name/Location Changed? No 24d. What is the current Stage? N/A Have ENVIRONMENTAL Clearance?NO **Have MATERIALS Memo?**NO Have U&RR Clearance?NO Have C&S Approval?NO Have CUSTOMIZED Schedule?NO Have R/W Clearance?NO

**Scoping Document Completed?**NO

25. DESCRIPTION OF REQUEST:

Establish a Design Project.

26. JUSTIFICATION:

The Construction Project is shown in FY15 in the Five Year Program with no corresponding Design Project.

27. CONCERNS OF THE PROJECT TEAM REGARDING THE REQUEST:

28. OTHER ALTERNATIVES:

Request to be in PPAC Agenda for 8/28/2013.

REQUESTED ACTIONS: APPROVED/RECOMMENDED ACTIONS:

Establish a New Project.





## ARIZONA DEPARTMENT OF TRANSPORTATION INTERMODAL TRANSPORTATION DIVISION WER BER BEQUEST FORM (vorsion 2.0)

WEB PRB REQUEST FORM (version 3.0)

1. PRB MEETING DATE:08/06/2013

2. Phone Teleconference?Yes

At Phone #: (928) 317-2115

Video Teleconference?No <u>Click here to view all previous PRB Actions for this project</u>

**GENERAL INFORMATION** 

3. Form Date: 4. Project Manager / Presenter Information:

08/08/2013 Paul Patane (928) 317-2115

5. Form Created By: 8200 Yuma District 2243 E Gila Ridge Rd, , Y200

Isabell Garcia

PROJECT INFORMATION

6. Project Location / Name: 7. Type of Work:

S. Frontage Road Improvements SYSTEM PRESERVATION - MINOR WIDENING

<u>8. CPS Id:</u> <u>9. District:</u> <u>10. Route:</u> <u>11. County:</u> <u>12. Beg MP:</u> <u>13. TRACS #:</u> <u>14. Len (mi.):</u> <u>15. Fed ID #:</u> XP1K Yuma 8 Yuma 13.2 H791201C 2.0 008-A(213)T

PROJECT REQUEST SUMMARY

17. Original Program Item # (Current 5 Yr Program):

18. Current Approved18a. (+/-) Program Budget18b. Total Program BudgetProgram Budget (in \$000):Request (in \$000):After Request (in \$000):

0 566 566

19. Currently Approved Budget Funding List: 19a. New / Budget Change Request Funding List:

Amount (in \$000): Fund Item #: Amount (in \$000): 566 Fund Item #: 73314

<u>Comments:</u> <u>Details:</u> <u>Comments:</u> <u>Details:</u>

FY:2014-STATEWIDE MINOR

PROJECTS-Design & Construct Minor Projects

**20. JPA #s**: 2010-020 & 13-002263

ALL of the JPA(s) been signed? Yes ADOT will advertise this project? Yes

CURRENTLY APPROVED SCHEDULE CHANGE REQUEST / NEW PROJECT SCHEDULE

21. Current Fiscal Year:21a. Request Fiscal Year to:201422. Current Bid Pkg Ready Date:22a. Request Bid Pkg Ready Date to:10/01/201323. Current Bid Adv Date:23a. Request Bid Adv Date to:12/01/2013

**ADDITIONAL DETAILS** 

24a. Scope Changed?No	24c. Work Type Changed?No
24b. Project Name/Location Changed?No	24d. What is the current Stage? Stage IV
Have ENVIRONMENTAL Clearance?NO	Have MATERIALS Memo? YES
Have U&RR Clearance?NO	Have C&S Approval?NO
Have R/W Clearance?NO	Have CUSTOMIZED Schedule? YES
Scoping Document Completed? YES	

#### **25. DESCRIPTION OF REQUEST:**

Establish new project.

**26. JUSTIFICATION:** 

In JPA #2010-020 (executed 4/17/12), it was agreed that \$517,000 of District Minor funds in FY 2013 would be contributed to the project to fund improvements within the ADOT R/W.

Since there are no longer funds, requesting to use Statewide District Mnor funds in the amount of \$566,000. The additional \$49,000 is for ICAP which was not included in the original agreement.

This is a joint project with Yuma County.

There are two tracs numbers associated with this project. The other tracs number is SS86101C.

JPA # 10-020- Complete

JPA # 10-020 Amend # 1- Process of being reviewed and signed by Yuma County

JPA # 13-002263- Process of being reviewed and signed by Yuma County

#### 27. CONCERNS OF THE PROJECT TEAM REGARDING THE REQUEST:

#### **28. OTHER ALTERNATIVES:**

#### **REQUESTED ACTIONS:**

Establish a New Project. Request to be in PPAC Agenda for 8/28/2013 .

#### APPROVED/RECOMMENDED ACTIONS:





## ARIZONA DEPARTMENT OF TRANSPORTATION INTERMODAL TRANSPORTATION DIVISION WER BER BEQUEST FORM (vorsion 2.0)

At Phone #:

WEB PRB REQUEST FORM (version 3.0)

1. PRB MEETING DATE:08/06/2013

2. Phone Teleconference?No

Video Teleconference?No

ference?No Click here to view all previous PRB Actions for this project

#### **GENERAL INFORMATION**

3. Form Date: 4. Project Manager / Presenter Information:

08/16/2013 Orlando Jerez (602) 712-7187

<u>5. Form Created By:</u> Orlando Jerez 9235 Proj Mgmt Grp-Const Chrgs

205 S 17th Ave, 295, 614E

#### PROJECT INFORMATION

6. Project Location / Name:

7. Type of Work:

Reynolds Creek

REPLACEMENT OF OUTDATED STRUCTURE

 8. CPS Id:
 9. District:
 10. Route:
 11. County:
 12. Beg MP:
 13. TRACS #:
 14. Len (mi.):
 15. Fed ID #:

 LY1M
 Globe
 288
 Gila
 285
 H864401C
 1
 288-A(202)Z

#### PROJECT REQUEST SUMMARY

17. Original Program Item # (Current 5 Yr Program):

18. Current Approved18a. (+/-) Program Budget18b. Total Program BudgetProgram Budget (in \$000):Request (in \$000):After Request (in \$000):04444

44

19. Currently Approved Budget Funding List:

19a. New / Budget Change Request Funding List:

<u>Amount (in \$000):</u> <u>Fund Item #:</u> <u>Amount (in \$000):</u> 44 <u>Fund Item #:</u> 72314

<u>Comments:</u> <u>Details:</u> <u>Comments:</u> <u>Details:</u>

FY:2014-CONTINGENCY-Pro

gram Cost Adjustments

**20. JPA #s:** 13-0002386

ALL of the JPA(s) been signed? Yes ADOT will advertise this project? No

CURRENTLY APPROVED SCHEDULE CHANGE REQUEST / NEW PROJECT SCHEDULE

21. Current Fiscal Year: 21a. Request Fiscal Year to:

22. Current Bid Pkg Ready Date: 22a. Request Bid Pkg Ready Date to:

23. Current Bid Adv Date: 23a. Request Bid Adv Date to:

#### **ADDITIONAL DETAILS**

ADDITIONAL DETAILO	
24a. Scope Changed? No	24c. Work Type Changed?No
24b. Project Name/Location Changed?No	24d. What is the current Stage?N/A
Have ENVIRONMENTAL Clearance?NO	Have MATERIALS Memo?NO
Have U&RR Clearance?NO	Have C&S Approval?NO
Have R/W Clearance?NO	Have CUSTOMIZED Schedule?NO
Scoping Document Completed?NO	

#### 25. DESCRIPTION OF REQUEST:

Establish a new project.

#### **26. JUSTIFICATION:**

FHWA/Central Federal Lands Highway Division has a project on SR-288 to replace an outdated structure over Reynolds Creek. They will design and administer the construction. ADOT will provide the 5.75pct match, attend meetings, review plans and provide input during the construction.

Need \$44K to cover the match and ADOT staff time on Federal Project.

Construction estimate: \$517,500

5.75pct Match: \$30k ADOT Staff CE: \$10k ICAP 9.46 pct: \$4k Grand Total: \$44k

Page 199 of 309

#### 27. CONCERNS OF THE PROJECT TEAM REGARDING THE REQUEST:

#### **28. OTHER ALTERNATIVES:**

#### **REQUESTED ACTIONS:**

Establish a New Project. Request to be in PPAC Agenda for 8/28/2013 .

#### APPROVED/RECOMMENDED ACTIONS:





### ARIZONA DEPARTMENT OF TRANSPORTATION INTERMODAL TRANSPORTATION DIVISION WER DRA DECLEST FORM (warrion 2.0)

#### WEB PRB REQUEST FORM (version 3.0)

1. PRB MEETING DATE:08/20/2013

2. Phone Teleconference?No

At Phone #:

Video Teleconference?No

Click here to view all previous PRB Actions for this project

**GENERAL INFORMATION** 

3. Form Date: 4. Project Manager / Presenter Information:

08/21/2013 Steve Beasley (602) 712-7645

5. Form Created By: 9019

9019 Valley Proj Const Direct

1611 W Jackson St, 28, EM01

Steve Beasley

Dove Valley Road TI

PROJECT INFORMATION

6. Project Location / Name:

7. Type of Work:

Traffic Signals and Striping

8. CPS Id: 9. District: 10. Route: 11. County: 12. Beg MP: 13. TRACS #: 14. Len (mi.): 15. Fed ID #:

VG1M Phoenix 17 Maricopa 223 0.2

(Tracs# not in Adv)

PROJECT REQUEST SUMMARY

17. Original Program Item # (Current 5 Yr Program):

18. Current Approved18a. (+/-) Program Budget18b. Total Program BudgetProgram Budget (in \$000):Request (in \$000):After Request (in \$000):

0 140 140

19. Currently Approved Budget Funding List: 19a. New / Budget Change Request Funding List:

<u>Amount (in \$000):</u> <u>Fund Item #:</u> <u>Amount (in \$000):</u> 140 <u>Fund Item #:</u> 42214

 Comments:
 Details:
 Comments:
 Details:

 RTP Cash Flow
 FY:2014-MAG

REGIONWIDE-Preliminary Engineering (Management Consultants, 30% Plans

Design)

I certify that I have verified AND received approval for ALL of the new Funding Sources listed above.

20. JPA #s:

CURRENTLY APPROVED SCHEDULE CHANGE REQUEST / NEW PROJECT SCHEDULE

21. Current Fiscal Year: 2014

22. Current Bid Pkg Ready Date: 22a. Request Bid Pkg Ready Date to:

23. Current Bid Adv Date: 23a. Request Bid Adv Date to:

ADDITIONAL DETAILS

24a. Scope Changed?No
24b. Project Name/Location Changed?No
24b. Project Name/Location Changed?No
24d. What is the current Stage?N/A

Have ENVIRONMENTAL Clearance?NA
Have U&RR Clearance?NA
Have C&S Approval?NA

Have CWSTOMIZED Schedule?NA

Scoping Document Completed?NA

25. DESCRIPTION OF REQUEST:

Establish a project.

**26. JUSTIFICATION:** 

Establish a project to fund traffic signals and striping. The City of Phoenix will install ADOT furnished signals. ADOT will install the striping on I-17 using a current Procurement contract. ADOT will not Advertise any project under this tracs number. City of Phoenix is constructing Dove Valley Road to the East of I-17. Traffic Signals and Striping are necessary for opening of the interchange which was constructed in 2009.

#### 27. CONCERNS OF THE PROJECT TEAM REGARDING THE REQUEST:

#### **28. OTHER ALTERNATIVES:**

#### **REQUESTED ACTIONS:**

Establish a New Project.
Request to be in PPAC Agenda for 8/28/2013.

#### APPROVED/RECOMMENDED ACTIONS:



#### STATE ENGINEER'S REPORT August 2013

The Status of Projects Under Construction report for August 2013 shows 95 projects under construction valued at \$993,563,783.40. The transportation board awarded 14 projects during August valued at approximately \$17.2 million.

During August the Department finalized 23 projects valued at \$203,915,793.51. Projects where the final cost exceeded the contractors bid amount by more than 5% are detailed in your board package.

Year to date we have finalized 40 projects. The total cost of these 40 projects has exceeded the contractors bid amount by 8.4%. Deducting incentive/bonus payments, revisions, omissions and additional work paid for by others, fiscal year to date reduces this percentage to 7.2%.

#### MONTHLY CONSTRUCTION REPORT

#### Aug-13

PROJECTS UNDER CONSTRUCTION	95
MONETARY VALUE OF CONTRACTS	\$993,563,783.40
PAYMENTS MADE TO DATE	\$796,513,665.38
INTERSTATE	23
PRIMARY	58
LOCAL GOVERNMENT	11
NON-FEDERAL AID	3
OTHER	0
CONTRACTS EXECUTED IN AUGUST 2013	7
MONETARY AMOUNT OF CONTRACTS EXECUTED	\$13,501,782.37

FIELD REPORTS SECTION

EXT. 7301

Project Number	Location District	State Estimate	Contractor	Bid Amount	Final Cost	Monetary Percent
STP179-A-(001)B SI H341401C FI Working Days: 675 = 490 Days Used:	SR 179 VLGE OF OAK CK N FOREST Flagstaff District = 490 + 4 + 10 + 4 + 4 + 7 + 39 + 35 + 60	. 4 + 3 + 3 + 3	+7+1+1+1			
707	77	25,875,863.75	FISHER SAND & GRAVEL CO. DBA SOUTHWEST ASPHALT PAVING	Low Bid = \$4,476,, \$30,352,243.25	\$4,476,379.50 or 17.30% over State Estimate \$33,677,922.63	\$3,325,679.38 11.0%
IM 17-1-(345) E. RI H415301C Pr Working Days: 406 = 315 Days Used: 340	I-17, SUNSET POINT REST AREA Prescott District = 315 + 30 + 61					
		4,286,529.00	ENF CONSTRUCTION, INC.	Low Bid = \$927,92 \$5,214,450.00	\$927,921.00 or 21.65% over State Estimate \$7,244,096.68	\$2,029,646.68 38.9%
ARRA-FTH0(006)A	SHEA BOULEVARD					
SS45102C  Working Days: 171 = 85  Days Used: 171	Phoenix District = 85 + 18 + 8 + 58 +	7				
		942,567.00	INTERMOUNTAIN WEST CIVIL CONSTRUCTORS, INC.	Low Bid = (\$54,345 \$888,221.25	(\$54,345.75) or 5.77% under State Estimate \$893,276.12	\$5,054.87 0.6 %
NH-089-D(200)A R H682701C FI Working Days: 153 = 140 ab Days Used: 152 65 66 67 69 69 69 60 60 60 60 60 60 60 60 60 60 60 60 60	THE GAP - CEDAR RIDGE TP Flagstaff District = 140 + 13	5,790,846.50	ENF CONSTRUCTION, INC.	Low Bid = (\$89,533	(\$89,533.50) or 1.55% under State Estimate \$6,439,727.17	\$738,414.17 13.0%
309		and a mark define				and the state of t

August, 2013

Project Number	Location District S	State Estimate	Contractor	Bid Amount	Final Cost	Monetary Percent
008-B(201)A H779201C Working Days: 120 Days Used: 102	MP 158.5 - BIANCO RD Tucson District					
		8,499,923.42	FNF CONSTRUCTION, INC.	Low Bid = (\$555 \$7,944,188.35	(\$555,735.07) or 6.54% under State Estimate \$8,674,723.29	\$730,534.94 9.2 %
ARRA-086A(200)A M H713701C T1 Working Days: 384 = 300 Days Used: 316	MP 141.1 TO RESERVATION Tucson District 500 + 84					
		7,096,620.00	MERIDIAN ENGINEERING COMPANY	Low Bid = (\$598 \$6,498,206.00	(\$598,414.00) or 8.43% under State Estimate \$6,793,090.74	\$294,884.74 4.5 %
TEASTP017A(215) H778201C Working Days: 530 Days Used: 425	SR 101L TO CAREFREE HWY Phoenix District					
		5,884,550.00	RECON INC.	Low Bid = (\$484 \$5,399,900.44	(\$484,649.56) or 8.24% under State Estimate \$5,442,333.37	\$42,432.93 0.8 %
ARRA-143A(200)A  H752801C  PI  Working Days: 593 = 452  Days Used: 589	SR 143/SKY HARBOR BLVD TI Phoenix District i52 0 + 115 0 + 26	0 92				
Page 20		17,421,042.00	AMES CONSTRUCTION, INC.	Low Bid = \$395. \$17,816,566.22	\$395,524.22 or 2.27% over State Estimate \$18,095,245.75	\$278,679.53 1.6%
06 of 309						

August, 2013

Project Number	Location District	State Estimate	Contractor	Bid Amount	Final Cost	Monetary	Percent
YYV-0-(207)A	PIONEER PARKWAY						
SS91001C 1 Working Days: 100 = 75 Days Used: 100	Prescott District = 75 + 5 + 20						
		2,999,220.00	COMBS CONSTRUCTION COMPANY, INC.	Low Bid = (\$419,09) \$2,580,123.34	(\$419,096.66) or 13.97% under State Estimate \$2,726,457.29	\$146,333.95	5.7%
083-A-(204)A	JCT SR 82 TO MP 43.2						
H827901C Working Days: 55 Days Used: 51	Tucson District						
		871,187.00	GRANITE CONSTRUCTION COMPANY	Low Bid = (\$22,339 \$848,848.00	(\$22,339.00) or 2.56% under State Estimate \$1,017,099.73	\$168,251.73	19.8 %
VI H732501C Pr Working Days: 203 = 130 Days Used: 200	VULTURE MINE RD TO LOS ALTOS D Prescott District 130 + 28 + 45						
		2,240,664.00	COMBS CONSTRUCTION COMPANY, INC.	Low Bid = (\$39,132, \$2,201,531.70	(\$39,132.30) or 1.75% under State Estimate \$2,152,363.97	(\$49,167.73)	-2.2 %
078-A-(202)A	MULE CREEK PASS						
H7S9301C Working Days: 70 Days Used: 40	Safford District						
Page 2	- Prince - Andrews	196,460.40	J. BANICKI CONSTRUCTION, INC.	Low Bid = \$10,614. \$207,075.20	\$10,614.80 or 5.40% over State Estimate \$163,504.68	(\$43,570.52)	-21.0 %
07 of :							

309

August, 2013

Project Number	Location District	State Estimate	Contractor	Bid Amount	Final Cost	Monetary	Percent
1 -	SUN VALLY PARKWAY TI & Yuma District 75 + 5 + 25 + 3						
Days Osed. 108		1,515,799.95	COMBS CONSTRUCTION COMPANY, INC.	Low Bid = (\$231,135.4 \$1,284,664.50	(\$231,135.45) or 15.25% under State Estimate \$1,297,340.11	\$12,675.61	1.0%
019-A-(203)A ME H774101C Tuc Working Days: 212 = 180 Days Used: 211	MEXICO INTERNATIONAL Tucson District 180 + 32						
		1,935,195.80	ABBCO SIGN GROUP, INC.	Low Bid = (\$366,177.2 \$1,569,018.60	(\$366,177.20) or 18.92% under State Estimate \$1,481,519.37	(\$87,499.23)	-5.6%
ELM-0-(205)T SS94501C Working Days: 45 Days Used: 40	DOWNTOWN EL MIRAGE Phoenix District						
		494,248.00	COMBS CONSTRUCTION COMPANY, INC.	Low Bid = (\$70,056.40 \$424,191.60	(\$70,056.40) or 14.17% under State Estimate \$417,832.27	(\$6,359.33)	-1.5%
079-A-(206)T H789101C Working Days: 105 Days Used: 74	GILA RIVER BRIDGE (STR # 501) Tucson District						
Page 208 of	:	499,917.00	SOUTHWEST CONCRETE PAVING CO.	Low Bid = (\$47,465.00 \$452,452.00	(\$47,465.00) or 9.49% under State Estimate \$493,669.23	\$41,217.23	9.1%

309

Project Number	Location District	State Estimate	Contractor	Bid Amount	Final Cost	Monetary Percent
SOM-0-(202)T SS90301C Working Days: 65 Days Used: 47	14TH STREET TO COUNTY 15TH STR Yuma District					
	a de l'Albin de la restaura del l'Albin de l	481,882.40	GREY MOUNTAIN CONSTRUCTION, LLC	Low Bid = (\$60,385.3( \$421,497.10	(\$60,385.30) or 12.53% under State Estimate \$431,558.63	\$10,061.53 2.4%
STP-SLS-0(200)T SS96901C Working Days: 50 Days Used: 48	JUAN SANCHEZ BLVD, AVE H-AVE F Yuma District					
		718,292.15	GREY MOUNTAIN CONSTRUCTION, LLC	Low Bid = (\$97,044.15 \$621,248.00	(\$97,044.15) or 13.51% under State Estimate \$634,805.99	\$13,557.99 2.2 %
089-B-(214)T H863601C Working Days: 22 = 15 Days Used: 25	HELL CANYON BRIDGE Kingman District 5 + 7					
		475,600.00	LAWRENCE CONSTRUCTION COMPANY	Low Bid = (\$187,586.5 \$288,013.49	(\$187,586.51) or 39.44% under State Estimate \$409,041.89	\$121,028.40 42.0%
303-A-NFA HAI H715601C Pho Working Days: 577 = 520 Days Used: 547	HAPPY VALLEY PARKWAY TO LAKE Phoenix District 520 + 57					
303-20-NFA H760801C 50 6 Working Days: 730 9 Days Used: 730 60	HAPPY VALLEY PARKWAY TO LAKE Phoenix District		ALISTIN BRIDGE & ROAD LP	1 nw Rid = 789 630	(\$0.780 630 53) or 8.85% under State Estimate	
		110,592,000.00		r-	\$100,774,109.89	(\$28,250.58) -0.0 %

August, 2013

191-C-(205)A	Project Number	Location District	State Estimate	Contractor	Bid Amount	Final Cost	Monetary Percent	Percent
rrking Days: \$64 = 200 + 24 + 10 + 250 + 20  Days Used: 488  WARD CANYON BR #1698  Safford District  rking Days: \$504 = 200 + 24 + 250 + 10 + 20  Days Used: 488  CS CONSTRUCTION, INC.  Low Bid = (\$116,964.00) or 3.53% under State Estimate  \$3,316,964.00  \$4,656,074.72	1-C-(205)A 70801C	SAN FRANCISCO RIVER BR #2904 Safford District						
MARD CANYON BR #1698 Safford District rking Days: 504 = 200 + 24 + 250 + 10 + 20  Days Used: 488  C S CONSTRUCTION, INC. Low Bid = (\$116,964.00) or 3.53% under State Estimate 3,316,964.00  \$4,656,074.72	Working Days: 504 = 2 Days Used: 488	:00 + 24 + 10 + 250+	. 20					
C S CONSTRUCTION, INC. Low Bid = (\$116,964.00) or 3.53% under State Estimate \$3,316,964.00	1-C-(208)A 571301C	WARD CANYON BR #1698 Safford District						
C S CONSTRUCTION, INC. Low Bid = (\$116,964.00) or 3.53% under State Estimate \$3,200,000.00	Working Days: $504 = 2$ Days Used: $488$	100 + 24 + 250 + 10 +	. 20					
				S CONSTRUCTION, INC.	Low Bid = (\$116,964.00 \$3,200,000.00	) or 3.53% under State Estimate \$4,656,074.72	\$1,456,074.7.	45.5 %

Completed Contracts (FiscalYear 2014)

13
20
ust,
Aug

Final Cost	\$203,915,793.51	Monetary	\$9,199,681.00
Bid Amount	\$194,716,112.51		
State Estimate	\$202,135,372.37	Monetary	(\$7.419.259.86)
No. of Contracts	21		

Totals # of Projects: 23

Accumulation to Date (Fiscal Year 2014 ONLY)

	1		
Percent	8.4%		
Monetary	\$20,270,909.87		H. Keer
Final Cost	\$261,630,405.76	Checked By:	Lenyne Hickson, Manager Field Reports Unit, X7301
Bid Amount	\$241,359,495.89		
Accumulative State Estimate	\$259,693,362.71	Prepared By:	Yvonne Navarro Field Reports Unit, X6849
No. of Contracts	36		

				FINAL CC	AL COST VS BID ADJUSTED	JUSTED			
		:		<u>u</u>	FISCAL YEAR 2014	4			
			1 500	ESS AD HISTMENTS FOD	aC:				
į.	CUMULATIVE	תו <u>(</u>	REVISIONS/	INCENTIVE/	O'L WORK PD	CUMULATIVE	CUMULATIVE CUMULATIVE BID	ADJUSTED	(
MONTH	FINAL COST	OMIC	OMISSIONS #4 & #5	BONUS #/	OTHERS #3	ADJ	AMOON	FINAL COST	ADJ CUM
Jul-13	\$ 57,714,612	ક્ક	497,357	\$ 351,009	\$	\$ 2,993,836	\$ 46,643,383	\$ 54,720,776	17.3%
Aug-13	\$ 261,630,406	<del>\$</del>	1,774,984	\$ 988,440	↔		↔	↔	7.2%
Sep-13									
Oct-13									
Nov-13									
Dec-13									
Jan-14									
Feb-14									
Mar-14									
Apr-14									
May-14									
Jun-14									
		6	0 070 344	¢ 1 230 440	\$ 0.054.470	\$ 5 862 060			
		→	4,414,04	-					
2									
G:\F_rpts	G:\F_rpts\Board Report FY14	4							
e-mail to	e-mail to Jason Hafner								

#### **CONSTRUCTION CONTRACTS** —(Action As Noted)

Federal-Aid ("A" "B" "T" "D") projects and "NFA" projects do not need FHWA concurrence, but must comply with DBE regulations; other projects are subject to FHWA and/or local government concurrence and compliance with DBE regulations.

ITEM 8a: BIDS OPENED: August 16, 2013 Page 286

HIGHWAY: PHOENIX-CORDES JCT HWY (I-17)

SECTION: PHOENIX DURANGO CURVE

COUNTY: MARICOPA

ROUTE NO.: I-17

PROJ#: TRACS#: IM-017-A(233)T: 017 MA 198 H865401C

FUNDING: 96% FEDS 6% STATE

LOW BIDDER: INTERMOUNTAIN WEST CIVIL CONSTRUCTORS, INC.

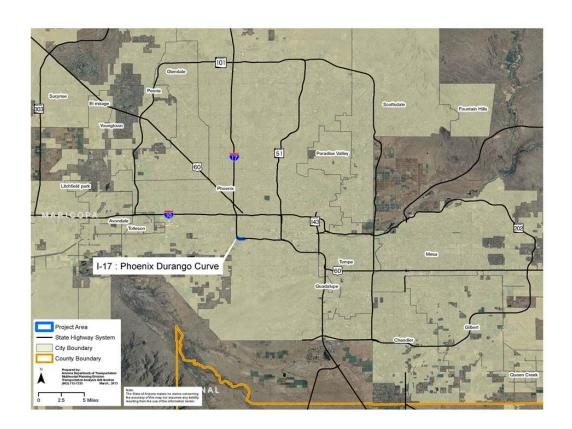
LOW BID AMOUNT: \$ 642,669.00 STATE ESTIMATE: \$ 571,930.00 \$ OVER ESTIMATE: \$ 70,739.00

% OVER ESTIMATE: 12.4%

NO. OF BIDDERS: 5

PROJECT DBE GOAL: 4.93% BIDDER COMMITMENT: 6.52%

RECOMMENDATION: AWARD



#### CONTRACTS

ITEM 8b: BIDS OPENED: August 23, 2013 Page 291

HIGHWAY: PHX-CORDES JCT HWY I-17 & SR 303L

SECTION: I-17: SR 101L TO ANTHEM WAY and SR 303L: I-17 TO 51ST AVE

COUNTY: MARICOPA ROUTE NO.: I-17, SR 303L

PROJ#: TRACS#: CM-017-A(230)T: 017 MA 215 H844501C

FUNDING: 94% FEDS 6% STATE

BIDDER: Gannett Fleming Project Development Roadway Electric, LLC

Corporation

BID AMOUNT: \$ 5,139,065.40 \$ 6,123,128.60 STATE ESTIMATE: \$ 4,264,152.96 \$ 4,264,152.96 \$ OVER ESTIMATE: \$ 874,912.44 \$ 1,858,975.64

% OVER ESTIMATE: 20.5% 43.6%
NO. OF BIDDERS: 5

RECOMMENDATION: REJECT ALL BIDS

#### **COMMENTS:**

Five bids were opened for this project on August 23, 2013. The Department Estimate was \$4,264,152.98. Gannett Fleming Project Development Corporation was apparent low bid at \$5,139,065.40 (20.5% above the Department), followed by Roadway Electric, LLC at \$6,123,128.60 (43.6% above the Department) and then by C S Construction, Inc., Contractors West, Inc. and G.U.Y. Construction, LLC.

Section 102.10(B)(1) of the Specifications states in part:

Proposals will be considered irregular and will be rejected ... if the ... bid bond ... is on a form other than that furnished by the Department.

The bid of Gannett Fleming must be rejected as an irregular proposal because its bid bond does not use the form provided by the Department. The form does not contain the section that identifies the project and in fact has no means of connecting the surety bid bond with this project and raises concern about the ability of the Department to collect on this bond should it become necessary.

The four remaining bids are substantially higher than the Department estimate. Most of the difference is within items for installation of electrical conduit by trenching and directional drilling. The bid prices for those items alone range from \$2.6 to \$3.3 million, or about 3.3 to 4.1 times the Department estimate of \$800,000 for the same work. The Department estimate is consistent with prices for a similar adjacent project last year on I-17 just south of SR 101L

The plans and specifications for this project indicate that some rock material may be encountered in areas of the project north of SR 74, but do not provide any information to pinpoint the areas in question, do not quantify the extent or nature of the difficult material, and do not provide any geotechnical boring logs. Given the disparity between the Department estimate and the bid prices for trenching and directional drilling, it appears that bidders have assumed a much greater extent of rock and difficult drilling and trenching on this project than the Department assumed in its estimate.

Section 103.01 of the Specifications states in part:

The right is reserved to reject any or all proposals ... or to advertise for new proposals if, in the judgment of the Department, the best interest of the Department will be promoted thereby.

#### CONTRACTS

It does not serve the best interests of the Department to accept bids for trenching and drilling that range from \$1.8 to \$2.5 million more than the Department estimate when there is insufficient geotechnical information for the Department and bidders to accurately assess the difficulty, and therefore the cost, of doing that work. The only way to resolve this question and ensure that the best interests of the public are served is to reject all bids, obtain the needed geotechnical information and re-advertise the project.

The Department notified all bidders about these concerns and its recommendation in a letter sent by FAX on September 4, 2013. The Department therefore recommends that all bids be rejected and the project be re-advertised at a future date.



ITEM 8c: BIDS OPENED: August 23, 2013 Page 294

LOCATION: TOWN OF QUEEN CREEK, TOWN OF BUCKEYE

CITY OF COOLIDGE, CITY OF EL MIRAGE

COUNTY: MARICOPA and PINAL

**ROUTE NO.: LOCAL ROADS** 

PROJ#: TRACS#: HSIP-QCR-0(210)T: 0000 MA QCR SH48701C

HSIP-BKY-0(206)T: 0000 MA BKY SH48901C HSIP-CLG-0(202)T: 0000 PN CLG SH49701C HSIP-ELM-0(207)T: 0000 MA ELM SH54801C

FUNDING: 100% FEDS

BIDDER: AJP Electric, Inc. Sunline Contracting, LLC

BID AMOUNT: \$ 394,131.35 \$ 428,977.22 STATE ESTIMATE: \$ 536,236.10 \$ 536,236.10 \$ UNDER ESTIMATE: (\$ 142,104.75) (\$ 107,215.26)

% UNDER ESTIMATE: (26.5%) (20.0%)

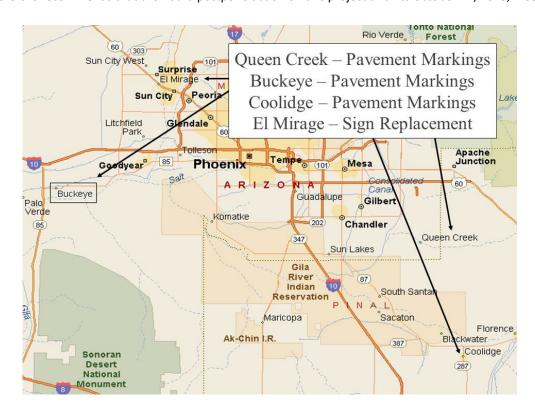
NO. OF BIDDERS: 3

RECOMMENDATION: POSTPONE

### **COMMENTS:**

Bids were opened for this project on August 23, 2013. On August 30, 2013, the Department received a letter from the second low bidder, Sunline Contracting, LLC, protesting award to AJP Electric, Inc., the apparent low bidder. The protest claims that AJP Electric is not prequalified for the striping work in this project and cannot self-perform 40% of the work as required by the Specifications.

Under the Specifications, AJP Electric has until close of business on September 6, 2013, to respond to the protest. The Department will need time to assess both the protest of Sunline Contracting and the response of AJP Electric, if any, before making a recommendation and therefore recommends that the Board postpone action on this project until its October 11, 2013, meeting.



ITEM 8d: BIDS OPENED: August 16, 2013 Page 297

HIGHWAY: CORDES JCT - PRESCOTT HWY (SR 69)

SECTION: DEWEY HUMBOLDT (MP 281.05 TO PRESCOTT VALLEY MP 292.12)

COUNTY: YAVAPAI ROUTE NO.: SR 69

PROJ#: TRACS#: HSIP-069-A(210)T: 069 YV 281 HX24201C

FUNDING: 100% FEDS

LOW BIDDER: ROADWAY ELECTRIC, LLC

LOW BID AMOUNT: \$ 168,612.50 STATE ESTIMATE: \$ 203,025.00 \$ UNDER ESTIMATE: (\$ 34,412.50)

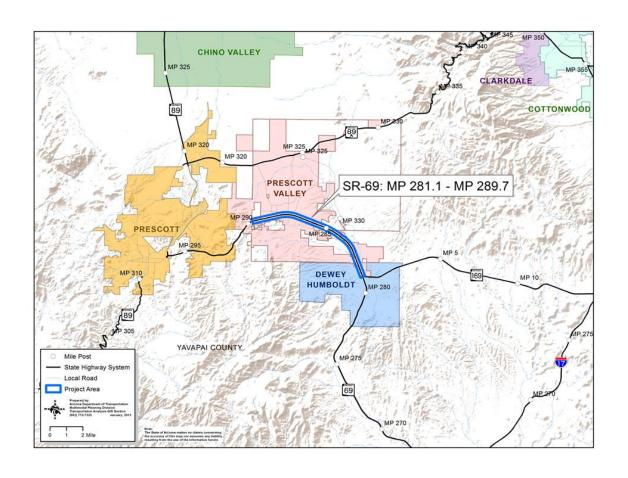
% UNDER ESTIMATE: (16.9%)

NO. OF BIDDERS: 5

PROJECT DBE GOAL: 3.14%

BIDDER COMMITMENT: 3.77%

RECOMMENDATION: AWARD



ITEM 8e: BIDS OPENED: August 02, 2013 Page 300

HIGHWAY: PARKER CYN LAKE - MTN VIEW HWY (SR 83)
SECTION: N PARKER CANYON LAKE TO CANELO

COUNTY: SANTA CRUZ ROUTE NO.: SR 83

PROJ#: TRACS#: STP-083-A(205)T: 083 SC 011 H850101C

FUNDING: 94% FEDS 6% STATE

BIDDER: Granite Construction Co. The Ashton Company, Inc. Contractors & Engineers

BID AMOUNT: \$ 1,251,485.00 \$ 1,465,088.56 STATE ESTIMATE: \$ 1,337,603.85 \$ 1,337,603.85 \$ Under/Over Estimate: (\$ 86,118.85) \$ 127,484.71 % Under/Over Estimate: (6.4%) 9.5%

% Under/Over Estimate: (6.4%) 9.5
NO. OF BIDDERS: 4

RECOMMENDATION: REJECT ALL BIDS

### **COMMENTS:**

During review of bids received on this project, the Department found that the plans and specifications do not adequately portray the intent of the work to be done or the traffic control concept to be used. For example, the existing pavement structural section is not adequate for a 4" milling depth as required by the plans. Further, the new pavement section creates a 3" drop-off between new and old sections of roadway, creating a safety issue during construction. In addition, the plans call for two lane two-way traffic to be provided on nights and weekends, but the special provisions call for temporary traffic signals to maintain alternating one-way traffic in a single lane during those times.

The result is that bidders had no clear direction as to what was intended or how to bid certain items on this project. This raises concerns as to whether the bidding was on a common basis as required by statute and whether there was adequate competition for the project.

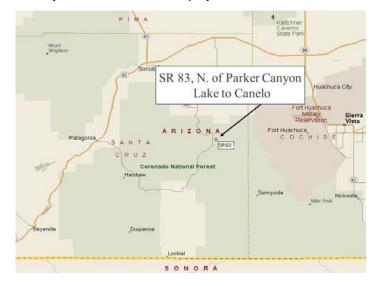
Subsection 103.01 of the Specifications states in part:

The right is reserved to reject any or all proposals ... or to advertise for new proposals if, in the judgment of the Department, the best interests of the Department will be promoted thereby.

It does not serve the best interests of the Department or bidders to proceed with award because the bid documents do not adequately portray the intended work or the traffic control concept to be used.

The Department notified all bidders about these concerns in a letter sent by FAX on August 27, 2013, and noted that the Department would recommend rejection of all bids and re-advertise the project at a future date. No protests were received concerning the Department's recommendation and the deadline for filing any protest has passed.

The Department therefore recommends rejection of all bids on this project.



ITEM 8f: BIDS OPENED: August 02, 2013 Page 304

HIGHWAY: PRESCOTT-FLAGSTAFF HWY (SR 89A) SECTION: INTERSECTION AT SR 89A & SR 260

COUNTY: YAVAPAI ROUTE NO.: SR 89A

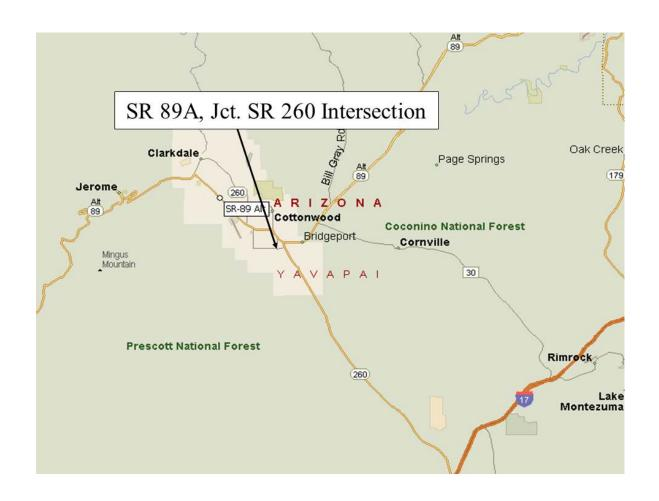
PROJ#: TRACS#: NH-EB-A89-A(208)T: YV 353 H830101C

FUNDING: 94% FEDS 6% STATE

LOW BIDDER: STANDARD CONSTRUCTION COMPANY, INC.

LOW BID AMOUNT: \$ 148,289.05
STATE ESTIMATE: \$ 127,077.60
\$ OVER ESTIMATE: \$ 21,211.45
% OVER ESTIMATE: 16.7%
NO. OF BIDDERS: 5
PROJECT DBE GOAL: 3.38%
BIDDER COMMITMENT: 3.85%

RECOMMENDATION: AWARD



ITEM 8g: BIDS OPENED: August 23, 2013 Page 307

HIGHWAY: NOGALES PRIMARY CONNECTION SECTION: SR 189, MARIPOSA ROAD AND I-19

COUNTY: SANTA CRUZ

ROUTE NO.: SR 189

PROJ#: TRACS#: 189-A-NFA: 189 SC 000 H866001C

FUNDING: 100% STATE

LOW BIDDER: AJP ELECTRIC, INC.

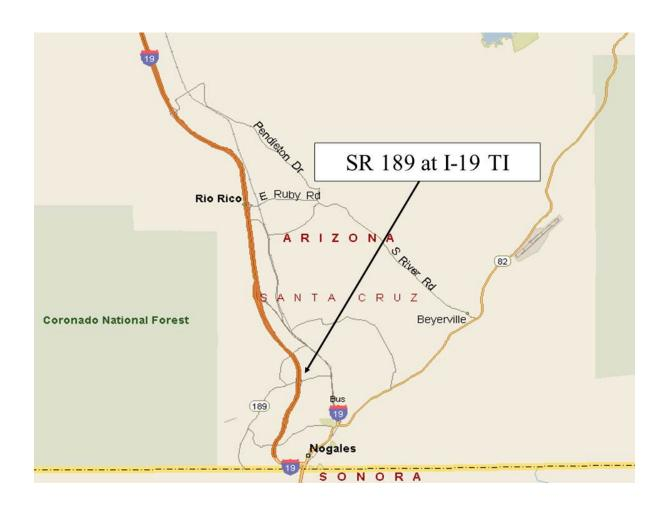
LOW BID AMOUNT: \$ 548,754.50 STATE ESTIMATE: \$ 413,760.75 \$ OVER ESTIMATE: \$ 134,993.75

% OVER ESTIMATE: 32.6%

NO. OF BIDDERS: 2

PROJECT DBE GOAL: NONE BIDDER COMMITMENT: NA

RECOMMENDATION: AWARD



# ARIZONA DEPARTMENT OF TRANSPORTATION INTERMODAL TRANSPORTATION DIVISION CONTRACTS AND SPECIFICATIONS SECTION

## **BID RESULTS**

## Completion Date:

120 Working Days

The proposed work is located on SR Bus 8 in Maricopa County, beginning at Milepost 117.1 and extending easterly to Milepost 120.2 for a distance of approximately 3.1 miles. The project is located in Gila Bend between I - 8 and Gillespie Canal. The project consists of milling the existing deteriorated pavement and replacing it with Asphaltic Concrete % inch (End Product). The project also includes curb & sidewalk replacement, micro silica modified concrete on three (3) bridges, guard rail replacement, temporary striping and new permanent striping along with other project related traffic control items.

Engineer Specialist: James Wimmenauer Prequalification Required, Bid Opening Date: 08/02/2013,

Item	72313				85282
Location	I-8 TO GILLESPIE CANAL Yuma District	Address of Contractor		115 S. 48TH ST TEMPE, AZ 85281	2020 S. MCCLINTOCK DRIVE SUITE #100 TEMPE, AZ 85282
Highway Termini	YUMA - CASA GRANDE HIGHWAY	Contractor Name	DEPARTMENT	FNF CONSTRUCTION, INC.	INTERMOUNTAIN WEST CIVIL CONSTRUCTORS, INC.
Project No.	008B MA 117 H800001C B08-B-(200)T	Bid Amount	\$2,915,475.00	\$3,015,187.83	\$3,034,690.00
	008B MA 117	Rank		<b>-</b>	7

Г

Apparent Low Bidder is 3.4% Over Department Estimate (Difference = \$99,712.83)

1403 INDUSTRIAL WAY PRESCOTT, AZ 86301

FANN CONTRACTING, INC

\$3,294,940.28

က

## **ADVERTISEMENT FOR BIDS**

BID OPENING: FRIDAY, AUGUST 2, 2013, AT 11:00 A.M. (M.S.T.)

TRACTS NO 8B MA 117 H800001C PROJ NO STP-B08-B-(200)T

TERMINI YUMA – CASA GRANDE HWY LOCATION I-8 TO GILLESPIE CANAL

ROUTE NO. MILEPOST DISTRICT ITEM NO. Bus 8 117.13 to120.25 YUMA 72313

The amount programmed for this contract is \$4,700,000. The location and description of the proposed work and the representative items and approximate quantities are as follows:

The proposed work is located on SR Bus 8 in Maricopa County, beginning at Milepost 117.1 and extending easterly to Milepost 120.2 for a distance of approximately 3.1 miles. The project is located in Gila Bend between I - 8 and Gillespie Canal. The project consists of milling the existing deteriorated pavement and replacing it with Asphaltic Concrete ¾ inch (End Product). The project also includes curb & sidewalk replacement, micro silica modified concrete on three (3) bridges, guard rail replacement, temporary striping and new permanent striping along with other project related traffic control items.

REPRESENTATIVE ITEMS	UNIT	QUANTITY
Removal of Concrete Curb and Gutter	LFT	2086
Removal of Concrete Sidewalks, Driveways and Slabs	SQ.FT.	17,273
Remove Bituminous Pavement (Milling 3") and (2")	SQ.YD.	109,991
Bituminous Tack	TON	36
Asphalt Concrete (3/4" Mix) (End Product)	TON	17,928
Asphalt Binder (PG 76-16)	TON	896
Changeable Message Board	Each-Day	76
Flagging Service (Local Law Enforcement)	Hour	48
Flagging Service (DPS)	Hour	200
Pavement Marker, Raised, Type C	EA	815
Pavement Marker, Raised, Type E	EA	1,626
Permanent Pavement Marking (W & Y)	LFT	64,960
Dual Component Pavement Marking(W & Y Epoxy)	LFT	97,440
Seeding (Class II)	ACRE	8
Loop Detector (Speed/Classification)(Full Replacement)	EA	1
Guard Rail, W-Beam, Single Face	LFT	16,650
Guard Rail Terminal (Tangent Type)	EA	11
Ground-In Rumble Strip(12 Inch)	LFT	56,845
Contractor Quality Control	LS	1
Construction Surveying & Layout	LS	1

The time allowed for the completion of the work included in this project will be 120 working days.

The Arizona Department of Transportation hereby notifies all bidders that pursuant to this advertisement for bids, Disadvantaged Business Enterprises will be afforded full opportunity to submit bids in response to this solicitation and will not be discriminated against on the grounds of race, color, sex, or national origin in consideration for an award.

The minimum contract-specified goal for participation by Disadvantaged Business Enterprises in the work, as a percentage of the total amount bid, shall be 3.38.

Project plans, special provisions, and proposal pamphlets may be purchased from Contracts and Specifications Section, 1651 W. Jackson, Room 121F, Phoenix, AZ 85007-3217, (602) 712-7221. Plans and bidding documents should be available for sale to bidders within one week following the advertisement for bids. The cost is \$45, payable at time of order by cash, check or money order. Please indicate whether a bid proposal package or a subcontractor/supplier set is desired. An additional fee of \$5, will be charged for each set of Special Provisions requested which is not accompanied by the purchase of a related set of project plans. Checks should be made payable to the Arizona Department of Transportation. No refund will be made for plans and specifications returned. We cannot guarantee mail delivery.

This project is eligible for electronic bidding.

No contracting firm will be issued a proposal pamphlet until it has become prequalified. The Application for Contractor Prequalification shall be filed at least 15 calendar days prior to the bid opening date. The Application may be obtained from Contracts and Specifications Section.

No award will be made to any contractor who is not a duly licensed contractor in accordance with Arizona Revised Statutes 32-1101 through 32-1170.03.

All labor employed on this project shall be paid in accordance with the minimum wage rates shown in the General Wage Decision. These rates have been determined in accordance with the requirements of the law and issued by the Secretary of Labor for this project. The wage scale is on file in Contracts and Specifications Section and copies may be obtained at all reasonable times.

A proposal guaranty in the form of either a certified or a cashier's check made payable to the State Treasurer of Arizona for not less than ten percent of the amount of the bid or in the form of a surety (bid) bond for ten percent of the amount of the bid shall accompany the proposal.

Surety (bid) bonds will be accepted only on the form provided by the Department and only from corporate sureties authorized to do business in Arizona.

Proposal pamphlets shall be submitted only in the envelope provided by the Department to:

Arizona Department of Transportation Intermodal Transportation Division Contracts and Specifications Section 1651 West Jackson Street, Room 121F Phoenix, Arizona 85007-3217

Sealed bids will be received until the hour indicated and then publicly opened and read. No bids will be received after the time specified.

Engineering Specialist: James Wimmenauer 602-712-7765 Construction Supervisor: Jamie Hernandez 928-317-2158

> STEVE HULL, Engineer-Manager Contracts & Specifications Section

6/28/13

JW: jw: u drive: H800001C

# ARIZONA DEPARTMENT OF TRANSPORTATION INTERMODAL TRANSPORTATION DIVISION CONTRACTS AND SPECIFICATIONS SECTION

## **BID RESULTS**

## Completion Date:

110 Working Days

The proposed scour retrofit project is located on I-10 in Cochise County east of the town of San Simon at Milepost 381.68. The scour work will performed on the San Simon River Wash. The work consists of constructing concrete floors underneath the bridges (Str. # 1167, 1168 & 230), placing shotcrete and other related work.

Engineer Specialist: Ghorbani Mahmood Prequalification Required, Bid Opening Date: 08/23/2013,

	Project No.	Highway Termini	Location
010 CF	010 CH 381 H837101C 010-F-(217)T	BENSON-STEINS PASS HWY, I-10	I-10 SAN SIMON RIV BR SCOUR RE Safford District 15513
Rank	Bid Amount	Contractor Name	Address of Contractor
	\$469,137.50	DEPARTMENT	
~	\$470,000.00	K.A.Z. CONSTRUCTION, INC.	1138 S. SANTA RITA AVENUE TUCSON, AZ 85719
7	\$504,899.75	VASTCO, INC.	425 INDUSTRIAL DRIVE CHINO VALLEY, AZ 86323
က	\$527,875.00	SOUTHWEST CONCRETE PAVING CO.	2222 W. PINNACLE PEAK RD SUITE #190 PHOENIX, AZ 85027
4	\$551,642.00	MERIDIAN ENGINEERING COMPANY	3855 NORTH BUSINESS CENTER DRIVE TUCSON, AZ 85705
ιο Pa	\$621,897.50	STANDARD CONSTRUCTION COMPANY, INC.	810 E WESTERN AVE AVONDALE, AZ 85323
ဖ ige 225	\$692,316.00	CKC CONSTRUCTION & MATERIALS LLC	1234 E. AIRPORT ROAD SAFFORD, AZ 85546

Page 2 of 2

Printed: 09/03/2013

Address of Contractor	3045 SOUTH 7TH STREET PHOENIX, AZ 85040
Contractor Name	BUESING CORP.
Bid Amount	\$1,033,834.32
Rank	7

Apparent Low Bidder is 0.2% Over Department Estimate (Difference = \$862.50)

## **ADVERTISEMENT FOR BIDS**

BID OPENING: FRIDAY, AUGUST 23, 2013 AT 11:00 A.M. (M.S.T.)

TRACS NO 010 CH 381 H837101C

PROJ NO BR-010-F(217)T

TERMINI BENSON-STEINS PASS HIGHWAY I-10

LOCATION SAN SIMON RIVER BRIDGES (STR # 1167, 1168 & 230)

ROUTE NO. MILEPOST DISTRICT ITEM NO. 1-10 381 to 382 SAFFORD 15513

The amount programmed for this contract is \$495,000. The location and description of the proposed work and the representative items and approximate quantities are as follows:

The proposed scour retrofit project is located on I-10 in Cochise County east of the town of San Simon at Milepost 381.68. The scour work will performed on the San Simon River Wash. The work consists of constructing concrete floors underneath the bridges (Str. # 1167, 1168 & 230), placing shotcrete and other related work.

REPRESENTATIVE ITEMS	UNIT	QUANTITY
Structural Excavation	Cu.Yd.	4,460
Structural Concrete (Class S) (f'c=3,000)	Cu.Yd.	800
Reinforcing Steel	Lb.	58,325
Erosion Control (Silt Fence)	L.Ft.	950
Seeding (Class II)	Acre	4

The time allowed for the completion of the work included in this project will be 110 working days.

The Arizona Department of Transportation hereby notifies all bidders that pursuant to this advertisement for bids, Disadvantaged Business Enterprises will be afforded full opportunity to submit bids in response to this solicitation and will not be discriminated against on the grounds of race, color, sex, or national origin in consideration for an award.

The minimum contract-specified goal for participation by Disadvantaged Business Enterprises in the work, as a percentage of the total amount bid, shall be 8.85%.

Project plans, special provisions, and proposal pamphlets may be purchased from Contracts and Specifications Section, 1651 W. Jackson, Room 121F, Phoenix, AZ 85007-3217, (602) 712-7221. Plans and bidding documents should be available for sale to bidders within one week following the advertisement for bids. The cost is \$10.00, payable at time of order by cash, check or money order. Please indicate whether a bid proposal package or a subcontractor/supplier set is desired. An additional fee of \$5.00 will be charged for each set of Special Provisions requested which is not accompanied by the purchase of a related set of project plans. Checks should be made payable to the Arizona Department of Transportation. No refund will be made for plans and specifications returned. We cannot guarantee mail delivery.

This project is eligible for electronic bidding.

No contracting firm will be issued a proposal pamphlet until it has become prequalified. The Application for Contractor Prequalification shall be filed at least 15 calendar days prior to the bid opening date. The Application may be obtained from Contracts and Specifications Section.

No award will be made to any contractor who is not a duly licensed contractor in accordance with Arizona Revised Statutes 32-1101 through 32-1170.03.

All labor employed on this project shall be paid in accordance with the minimum wage rates shown in the General Wage Decision. These rates have been determined in accordance with the requirements of the law and issued by the Secretary of Labor for this project. The wage scale is on file in Contracts and Specifications Section and copies may be obtained at all reasonable times.

A proposal guaranty in the form of either a certified or a cashier's check made payable to the State Treasurer of Arizona for not less than ten percent of the amount of the bid or in the form of a surety (bid) bond for ten percent of the amount of the bid shall accompany the proposal.

Surety (bid) bonds will be accepted only on the form provided by the Department and only from corporate sureties authorized to do business in Arizona.

Proposal pamphlets shall be submitted only in the envelope provided by the Department to:

Arizona Department of Transportation Intermodal Transportation Division Contracts and Specifications Section 1651 West Jackson Street, Room 121F Phoenix. Arizona 85007-3217

Sealed bids will be received until the hour indicated and then publicly opened and read. No bids will be received after the time specified.

Engineering Specialist: Mahmood B. Ghorbani (602) 712-6093 Construction Supervisor: Brian Jevas (928) 432-4936

> STEVE HULL, Engineer-Manager Contracts & Specifications Section

010 CH 381 H837101C BR-010-F(217)T

Advertisement date: 06/07/2013

# ARIZONA DEPARTMENT OF TRANSPORTATION INTERMODAL TRANSPORTATION DIVISION CONTRACTS AND SPECIFICATIONS SECTION

## **BID RESULTS**

## Completion Date:

95 Working Days

The project is located in Cochise County staring at MP 322.0 and ending at MP 336.25. The work includes milling bituminous pavement and overlaying with AR-ACFC, seal bridge deck, sign and pavement marking, and other related items.

Engineer Specialist: Pirooz Brian Bid Opening Date: 08/23/2013, Prequalification Required,

ltem	12213					
Location	DRAGOON RD - WEST WILLCOX TI ( Safford District	Address of Contractor	4602 E. THOMAS RD. PHOENIX, AZ 85018	115 S. 48TH ST TEMPE, AZ 85281	1403 INDUSTRIAL WAY PRESCOTT, AZ 86301	1302 W. DRIVERS WAY TEMPE, AZ 85284
Highway Termini	BENSON - STEINS PASS HWY	Contractor Name	MEADOW VALLEY CONTRACTORS, INC. 4	FNF CONSTRUCTION, INC.	FANN CONTRACTING, INC	FISHER SAND & GRAVEL CO. DBA SOUTHWEST 1 ASPHALT PAVING
Project No.	010 CH 318 H815101C IM-010-F(216)T	Bid Amount	\$5,638,858.06	\$6,020,248.14	\$6,118,557.70	\$6,174,000.00
	010 CH 318 H	Rank	<b>~</b>	2	е	4

Apparent Low Bidder is 11.5% Under Department Estimate (Difference = (\$731,012.04))

DEPARTMENT

\$6,369,870.10

## ADVERTISEMENT FOR BIDS

BID OPENING: FRIDAY JUNE 21, 2013, AT 11:00 A.M. (M.S.T.)

TRACS NO 010 CH 319 H8151 01C

PROJ NO IM 010 F(216)T

TERMINI BENSON – STEINS PASS HWY

LOCATION DRAGOON RD – WEST WILLCOX TI (WB)

ROUTE NO. MILEPOST DISTRICT ITEM NO. 1-10 322.00 to 336.25 SAFFORD 12213

The amount programmed for this contract is \$9,000,000.00. The location and description of the proposed work and the representative items and approximate quantities are as follows:

The project is located in Cochise County staring at MP 322.0 and ending at MP 336.25. The work includes milling bituminous pavement and overlaying with AR-ACFC, seal bridge deck, sign and pavement marking, and other related items.

REPRESENTATIVE ITEMS	UNIT	QUANTITY
Remove Bituminous Pavement (Milling)	Sq.yd.	250,000
Asphalt Concrete Friction Course	Ton	6,317
Asphalt Binder (PG 70-10)	Ton	2,878
Asphalt Concrete 3/4" Mix, End Product	Ton	57,552
Seal Bridge Deck	Sq.Yd.	1,470
Guard Rail	L.Ft.	1,300
Temporary Pavement Markings	L.Ft.	365,000
Shoulder Build Up (Milled AC)	L.Ft.	150,000
Contractor Quality Control	L.Sum.	1
Construction Surveying and Layout	L.Sum	1
Mobilization	L.Sum	1
Erosion Control	L.Ft	3,500

The time allowed for the completion of the work included in this project will be 95 working days.

The Arizona Department of Transportation hereby notifies all bidders that pursuant to this advertisement for bids, Disadvantaged Business Enterprises will be afforded full opportunity to submit bids in response to this solicitation and will not be discriminated against on the grounds of race, color, sex, or national origin in consideration for an award.

The minimum contract-specified goal for participation by Disadvantaged Business Enterprises in the work, as a percentage of the total amount bid, shall be **1.36%**.

Project plans, special provisions, and proposal pamphlets may be purchased from Contracts and Specifications Section, 1651 W. Jackson, Room 121F, Phoenix, AZ 85007-3217, (602) 712-7221. Plans and bidding documents should be available for sale to bidders within one week following the advertisement for bids. The cost is \$30 payable at time of order by cash, check or money order. Please indicate whether a bid proposal package or a subcontractor/supplier set is desired. An additional fee of \$5 will be charged for each set of Special Provisions requested which is not accompanied by the purchase of a related set of project plans. Checks should be made payable to the Arizona Department of Transportation. No refund will be made for plans and specifications returned. We cannot guarantee mail delivery.

This project is eligible for electronic bidding.

No contracting firm will be issued a proposal pamphlet until it has become prequalified. The Application for Contractor Prequalification shall be filed at least 15 calendar days prior to the bid opening date. The Application may be obtained from Contracts and Specifications Section.

No award will be made to any contractor who is not a duly licensed contractor in accordance with Arizona Revised Statutes 32-1101 through 32-1170.03.

All labor employed on this project shall be paid in accordance with the minimum wage rates shown in the General Wage Decision. These rates have been determined in accordance with the requirements of the law and issued by the Secretary of Labor for this project. The wage scale is on file in Contracts and Specifications Section and copies may be obtained at all reasonable times.

A proposal guaranty in the form of either a certified or a cashier's check made payable to the State Treasurer of Arizona for not less than ten percent of the amount of the bid or in the form of a surety (bid) bond for ten percent of the amount of the bid shall accompany the proposal.

Surety (bid) bonds will be accepted only on the form provided by the Department and only from corporate sureties authorized to do business in Arizona.

Proposal pamphlets shall be submitted only in the envelope provided by the Department to:

Arizona Department of Transportation Intermodal Transportation Division Contracts and Specifications Section 1651 West Jackson Street, Room 121F Phoenix, Arizona 85007-3217

Sealed bids will be received until the hour indicated and then publicly opened and read. No bids will be received after the time specified.

Engineering Specialist: Brian Pirooz (602) 712 8269 Construction Supervisor: Jackie Watkins (520) 586 2949

> STEVE HULL, Engineer-Manager Contracts & Specifications Section

010 CH 318 H8151 01C IM 010 F(216)T Advertise: May 28, 2013 Page 1 of 1

# ARIZONA DEPARTMENT OF TRANSPORTATION INTERMODAL TRANSPORTATION DIVISION CONTRACTS AND SPECIFICATIONS SECTION

## **BID RESULTS**

## Completion Date:

130 Working Days

The proposed work of project IM-015-A(202)T is located in Mohave County on Interstate 15. The project begins at milepost 21.92 and extends northeasterly to milepost 22.94. The work consists of bridge deck rehabilitation for the southbound side of Virgin River Bridge #7, girder repair and other miscellaneous work.

The proposed work of project IM-015-A(203)T is located in Mohave County on Interstate 15. The project begins at milepost 12.60 and extends northeasterly to milepost 14.88. The work consists of bridge deck rehabilitation for the southbound side of Virgin River Bridge #3, southbound side deck joint replacement at Pier 1 of Virgin River Bridge #2, and other miscellaneous work.

Engineer Specialist : Sarker Sajedur Rahman Prequalification Required, Bid Opening Date: 08/23/2013,

	Project No.	Highway Termini	Location	ltem
8	115 MO 021 H830901C IM-015A(202)T	MESQUITE-LITTLEFIELD-NORTH HIGHWAY (I-15)	VIRGIN RIVER BRIDGE #7 Flagstaff District	32213
0	015 MO 012 H832501C IM-015A(203)T	MESQUITE-LITTLEFIELD-NORTH HIGHWAY (I-15)	VIRGIN RIVER BRIDGE #3 Flagstaff District	32113
	Bid Amount	Contractor Name	Address of Contractor	
	\$2,811,115.10	VASTCO, INC. 45	425 INDUSTRIAL DRIVE CHINO VALLEY, AZ 86323	

1301 WEST WATKINS STREET PHOENIX, AZ 85007-4312	PENHALL COMPANY, 14045 NORTHDALE BLVD ROGERS, MN 55374	1350 EAST DRAPER PARKWAY DRAPER, UT 84020
LAWRENCE CONSTRUCTION COMPANY	PENHALL COMPANY	WADSWORTH BROTHERS, INC. (FN)
\$3,359,221.64	\$3,588,679.28	\$3,709,026.08
7	ဧ	4

DEPARTMENT

\$2,851,465.44

## ADVERTISEMENT FOR BIDS

BID OPENING: FRIDAY, AUGUST 16, 2013, AT 11:00 A.M. (M.S.T.)

TRACS NO	015 MO 021 H8309 01C
PROJ NO	NHPP-BR-IM-015-A(202)T
TERMINI	MESQUITE – LITTLEFIELD – NORTH HIGHWAY (I-15)
LOCATION	VIRGIN RIVER BRIDGE #7
TRACS NO	015 MO 012 H8325 01C
PROJ NO	NHPP-BR-IM-015-A(203)T
TERMINI	MESQUITE – LITTLEFIELD – NORTH HIGHWAY (I-15)
LOCATION	VIRGIN RIVER BRIDGE #3

ROUTE NO.	MILEPOST	DISTRICT	ITEM NO.
I-15	21.92 – 22.94	FLAGSTAFF	32213
I-15	12.60 – 14.88	FLAGSTAFF	32113

The amount programmed for this contract is \$4,300,000. The locations and descriptions of the proposed work and the representative items and approximate quantities are as follows:

The proposed work of project IM-015-A(202)T is located in Mohave County on Interstate 15. The project begins at milepost 21.92 and extends northeasterly to milepost 22.94. The work consists of bridge deck rehabilitation for the southbound side of Virgin River Bridge #7, girder repair and other miscellaneous work.

The proposed work of project IM-015-A(203)T is located in Mohave County on Interstate 15. The project begins at milepost 12.60 and extends northeasterly to milepost 14.88. The work consists of bridge deck rehabilitation for the southbound side of Virgin River Bridge #3, southbound side deck joint replacement at Pier 1 of Virgin River Bridge #2, and other miscellaneous work.

REPRESENTATIVE ITEMS	UNIT	QUANTITY
Remove Existing Concrete Median Barrier	L.FT.	1,680
Removal of Asphaltic Concrete Pavement	SQ. YD.	2,260
Remove (Structural Concrete)	CU. YD.	24
Structural Concrete (Class S)(F'C=4,500)	CU.YD.	24
Bridge Repair (Penetrating Crack Seal)	SQ. YD.	11,655
Temporary Concrete Barrier (Inst. & Removal)	L.FT.	23,916
Flagging Services (DPS)	HOUR	3,684
Duel Component Pavement Marking (Yellow & White)	L.FT.	90,780
Seeding (Class II)	ACRE	6
Median Glare Screen	L.FT.	1,680
Concrete Barrier (C-10.40) (32" Median)	L.FT.	1,680
Provide On-The-Job Training	HOUR	500
Force Account Work (Hydrodemo. Class II Removal)	L.SUM	1
Force Account Work (Bridge Deck Reinforc. Repair)	L.SUM	1
Force Account Work (Girder Repairs)	L.SUM	1
Force Account Work (Lead-based Striping Removal)	L.SUM	1
Misc. Work (Hydrodemolition: Class I Removal)	SQ. FT.	35,035
Misc. Work (Microsilica Modified Concrete)	CU. YD.	314
Contractor Quality Control	L.SUM	1
Construction Surveying and Layout	L.SUM	1

The time allowed for the completion of the work included in this project will be 130 working days.

The Arizona Department of Transportation hereby notifies all bidders that pursuant to this advertisement for bids, Disadvantaged Business Enterprises will be afforded full opportunity to submit bids in response to this solicitation and will not be discriminated against on the grounds of race, color, sex, or national origin in consideration for an award.

The minimum contract-specified goal for participation by Disadvantaged Business Enterprises in the work, as a percentage of the total amount bid, shall be 3.96.

Project plans, special provisions, and proposal pamphlets may be purchased from Contracts and Specifications Section, 1651 W. Jackson, Room 121F, Phoenix, AZ 85007-3217, (602) 712-7221. Plans and bidding documents should be available for sale to bidders within one week following the advertisement for bids. The cost is \$48.00, payable at time of order by cash, check or money order. Please indicate whether a bid proposal package or a subcontractor/supplier set is desired. An additional fee of \$5.00 will be charged for each set of Special Provisions requested which is not accompanied by the purchase of a related set of project plans. Checks should be made payable to the Arizona Department of Transportation. No refund will be made for plans and specifications returned. We cannot guarantee mail delivery.

This project is eligible for electronic bidding.

No contracting firm will be issued a proposal pamphlet until it has become prequalified. The Application for Contractor Prequalification shall be filed at least 15 calendar days prior to the bid opening date. The Application may be obtained from Contracts and Specifications Section.

No award will be made to any contractor who is not a duly licensed contractor in accordance with Arizona Revised Statutes 32-1101 through 32-1170.03.

All labor employed on this project shall be paid in accordance with the minimum wage rates shown in the General Wage Decision. These rates have been determined in accordance with the requirements of the law and issued by the Secretary of Labor for this project. The wage scale is on file in Contracts and Specifications Section and copies may be obtained at all reasonable times.

A proposal guaranty in the form of either a certified or a cashier's check made payable to the State Treasurer of Arizona for not less than ten percent of the amount of the bid or in the form of a surety (bid) bond for ten percent of the amount of the bid shall accompany the proposal.

Surety (bid) bonds will be accepted only on the form provided by the Department and only from corporate sureties authorized to do business in Arizona.

Proposal pamphlets shall be submitted only in the envelope provided by the Department to:

Arizona Department of Transportation Intermodal Transportation Division Contracts and Specifications Section 1651 West Jackson Street, Room 121F Phoenix, Arizona 85007-3217 Sealed bids will be received until the hour indicated and then publicly opened and read. No bids will be received after the time specified.

Engineering Specialist: Sarker Rahman (602) 712-8262 Construction Engineer: David C. Sikes (928) 266-2688

> STEVE HULL, Engineer-Manager Contracts & Specifications Section

015 MO 021 H8309 01C & 015 MO 012 H8325 01C NHPP-BR-IM-015-A(202)T & NHPP-BR-IM-015-A(203)T 6/27/2013 U:\SR\_JOBS\H830901C\_SP(1)

# ARIZONA DEPARTMENT OF TRANSPORTATION INTERMODAL TRANSPORTATION DIVISION CONTRACTS AND SPECIFICATIONS SECTION

## **BID RESULTS**

## Completion Date:

275 Working Days

The proposed project is located on various local roads in Yavapai County within the jurisdictions of the City of Prescott, the Towns of Prescott Valley, Chino Valley, Dewey-Humboldt and unincorporated Yavapai County. The project consists of removing and salvaging existing sign panels, removing existing sign posts and foundations, furnishing and installing replacement panels, posts and foundations and other related work.

Engineer Specialist: Howard Sara Prequalification Required, Bid Opening Date: 08/23/2013,

	Project No.	Highway Termini	Location
0000 Y	0000 YV CYM SH47601C CYM-0-(200)T	CENTRAL YAV METRO ORGZCYMPO	CENTRAL YAV METRO ORGZCYMPO Prescott District LOCAL-FA
Rank	Bid Amount	Contractor Name	Address of Contractor
-	\$1,059,035.10	SUNLINE CONTRACTING, LLC	820 N 17TH AVENUE PHOENIX, AZ 85007
7	\$1,092,652.00	ABBCO SIGN GROUP, INC.	8557 W. POTTER DRIVE PEORIA, AZ 85382
	\$1,153,859.00	DEPARTMENT	
က	\$1,173,417.68	ARIZONA HIGHWAY SAFETY SPECIALISTS, INC.	762 EAST ROAD 2 SOUTH CHINO VALLEY, AZ 86323
4	\$1,252,574.00	C S CONSTRUCTION, INC.	22023 N 20TH AVE SUITE A PHOENIX, AZ 85027
ις Pá	\$1,396,450.50	AJP ELECTRIC, INC.	11250 N. CAVE CREEK RD. PHOENIX, AZ 85020

ဖ

\$1,539,046.26

2478 PATTERSON ROAD #17 GRAND JUNCTION, CO 81505

TK MINING SERVICE, LLC AND AFFILIATES

Printed: 09/03/2013

tor	4Z 85021
Address of Contractor	2035 W. MOUNTAIN VIEW ROAD PHOENIX, AZ 85021
Contractor Name	ROADWAY ELECTRIC, LLC
Bid Amount	\$1,784,833.50
Rank	7

Apparent Low Bidder is 8.2% Under Department Estimate (Difference = (\$94,823.90))

## **ADVERTISEMENT FOR BIDS**

BID OPENING: Friday, August 23, 2013, AT 11:00 A.M. (M.S.T.)

TRACS NO 0000 YV CYM SH476 01C

PROJ NO HSIP-CYM-0(200)T

TERMINI Central Yav Metro Orgz – CYMPO

LOCATION Various Locations

ROUTE NO. MILEPOST DISTRICT ITEM NO. N/A N/A Prescott Local-FA

The amount programmed for this contract is \$1,200,000. The location and description of the proposed work and the representative items and approximate quantities are as follows:

The proposed project is located on various local roads in Yavapai County within the jurisdictions of the City of Prescott, the Towns of Prescott Valley, Chino Valley, Dewey-Humboldt and unincorporated Yavapai County. The project consists of removing and salvaging existing sign panels, removing existing sign posts and foundations, furnishing and installing replacement panels, posts and foundations and other related work.

REPRESENTATIVE ITEMS	UNIT	QUANTITY
Sign Post (2S) (Perforated)	LF	47,480
Foundation For Sign Post (Concrete)	EA	3,600
Sign Panel	SF	27,000

The time allowed for the completion of the work included in this project will be 275 working days.

The Arizona Department of Transportation hereby notifies all bidders that pursuant to this advertisement for bids, Disadvantaged Business Enterprises will be afforded full opportunity to submit bids in response to this solicitation and will not be discriminated against on the grounds of race, color, sex, or national origin in consideration for an award.

The minimum contract-specified goal for participation by Disadvantaged Business Enterprises in the work, as a percentage of the total amount bid, shall be 4.22%.

Project plans, special provisions, and proposal pamphlets may be purchased from Contracts and Specifications Section, 1651 W. Jackson, Room 121F, Phoenix, AZ 85007-3217, (602) 712-7221. Plans and bidding documents should be available for sale to bidders within one week following the advertisement for bids. The cost is \$7, payable at time of order by cash, check or money order. Please indicate whether a bid proposal package or a subcontractor/supplier set is desired. An additional fee of \$5 will be charged for each set of Special Provisions requested which is not accompanied by the purchase of a related set of project plans. Checks should be made payable to the Arizona Department of Transportation. No refund will be made for plans and specifications returned. We cannot guarantee mail delivery.

This project is eligible for electronic bidding.

No contracting firm will be issued a proposal pamphlet until it has become prequalified. The Application for Contractor Prequalification shall be filed at least 15 calendar days prior to the bid opening date. The Application may be obtained from Contracts and Specifications Section.

No award will be made to any contractor who is not a duly licensed contractor in accordance with Arizona Revised Statutes 32-1101 through 32-1170.03.

All labor employed on this project shall be paid in accordance with the minimum wage rates shown in the General Wage Decision. These rates have been determined in accordance with the requirements of the law and issued by the Secretary of Labor for this project. The wage scale is on file in Contracts and Specifications Section and copies may be obtained at all reasonable times.

A proposal guaranty in the form of either a certified or a cashier's check made payable to the State Treasurer of Arizona for not less than ten percent of the amount of the bid or in the form of a surety (bid) bond for ten percent of the amount of the bid shall accompany the proposal.

Surety (bid) bonds will be accepted only on the form provided by the Department and only from corporate sureties authorized to do business in Arizona.

Proposal pamphlets shall be submitted only in the envelope provided by the Department to:

Arizona Department of Transportation Intermodal Transportation Division Contracts and Specifications Section 1651 West Jackson Street, Room 121F Phoenix, Arizona 85007-3217

Sealed bids will be received until the hour indicated and then publicly opened and read. No bids will be received after the time specified.

Engineering Specialist: Sara Howard (602) 712-6834 Construction Supervisor: Andrew Roth (928) 759-2426

> STEVE HULL, Engineer-Manager Contracts & Specifications Section

0000 YV CYM SH476 01C 6/28/2013

# ARIZONA DEPARTMENT OF TRANSPORTATION INTERMODAL TRANSPORTATION DIVISION CONTRACTS AND SPECIFICATIONS SECTION

## **BID RESULTS**

## Completion Date:

300 Calendar Days

The proposed roadway widening project is located in Pinal County on the Hunt Highway. The project is approximately 1.8 miles in length beginning at the Empire Boulevard intersection and ending just east of the Thompson Road intersection. The work consists of widening Hunt Highway including AC removal, roadway excavation, drainage improvements including construction of four box culverts, and construction of pipe culverts at two locations, construction of concrete curb and gutters, median work, traffic signal improvements, signing and marking, and other related work.

Engineer Specialist: Haque Rashidul Prequalification Required, Bid Opening Date: 08/09/2013, וְיִי

		Project No.	Highway Termini	Location Item	Ē
]0	S NAG NA 000	0000 PN PPN SS91901C PPN-0-(205)T	PINAL COUNTY	HUNT HIGHWAY PHASE 1A Tucson District LOCAL-FA	IL-F/
	Rank	Bid Amount	Contractor Name	Address of Contractor	
J		\$5,879,189.53	SKANSKA USA CIVIL WEST ROCKY MOUNTAIN DISTRICT INC.	14050 N. 83RD AVENUE SUITE #280 PEORIA, AZ 85381	
	2	\$6,226,163.84	AMES CONSTRUCTION, INC.	8333 E. HARTFORD DRIVE SCOTTSDALE, AZ 85255	
		\$6,270,695.00	DEPARTMENT		
	က	\$6,275,060.41	NESBITT CONTRACTING CO., INC.	100 SOUTH PRICE ROAD TEMPE, AZ 85281	
Page	4	\$6,287,269.10	INTERMOUNTAIN WEST CIVIL CONSTRUCTORS, INC.	2020 S. MCCLINTOCK DRIVE SUITE #100 TEMPE, AZ 85282	
e 240 of 3	2	\$6,296,654.50	BLUCOR CONTRACTING, INC.	6939 E. PARKWAY NORTE MESA, AZ 85212	
309	9	\$6,310,800.00	MARKHAM CONTRACTING CO., INC.	22820 NORTH 19TH AVENUE PHOENIX, AZ 85027	

Page 2 of 2

Printed: 09/03/2013

Rank	Bid Amount	Contractor Name	Address of Contractor
7	\$6,372,907.68	HAYDON BUILDING CORP	4640 E. COTTON GIN LOOP PHOENIX, AZ 85040
∞	\$6,488,186.90	ACHEN-GARDNER CONSTRUCTION, LLC	550 S. 79TH STREET CHANDLER, AZ 85226
<b>o</b>	\$6,516,793.24	MEADOW VALLEY CONTRACTORS, INC.	4602 E. THOMAS RD. PHOENIX, AZ 85018
10	\$6,555,609.22	LAWRENCE CONSTRUCTION COMPANY	1301 WEST WATKINS STREET PHOENIX, AZ 85007-4312
7	\$6,801,273.98	FNF CONSTRUCTION, INC.	115 S. 48TH ST TEMPE, AZ 85281

Apparent Low Bidder is 6.2% Under Department Estimate (Difference = (\$391,505.47))

6423 S. ASH AVENUE TEMPE, AZ 85283

J. BANICKI CONSTRUCTION, INC.

\$7,105,919.80

12

## **ADVERTISEMENT FOR BIDS**

BID OPENING: (FRIDAY, JULY 12, 2013), AT 11:00 A.M. (M.S.T.)

TRACS NO 0000 PN PPN SS91901C PROJ NO HPP-STP-PPN-0(205)T

TERMINI PINAL COUNTY

LOCATION HUNT HIGHWAY (EMPIRE BLVD TO THOMPSON ROAD)

ROUTE NO. MILEPOST DISTRICT ITEM NO. N/A TUCSON LOCAL- FA

The amount programmed for this contract is \$7,441,500. The location and description of the proposed work and the representative items and approximate quantities are as follows:

The proposed roadway widening project is located in Pinal County on the Hunt Highway. The project is approximately 1.8 miles in length beginning at the Empire Boulevard intersection and ending just east of the Thompson Road intersection. The work consists of widening Hunt Highway including AC removal, roadway excavation, drainage improvements including construction of four box culverts, and construction of pipe culverts at two locations, construction of concrete curb and gutters, median work, traffic signal improvements, signing and marking, and other related work.

REPRESENTATIVE ITEMS	UNIT	QUANTITY
Clearing and Grubbing	Acre	10
Removal of Pipe	L.Ft.	657
Removal of Riprap	Cu. Yd.	556
Remove and Salvage (Sign)	Each	35
Remove Guard Rail	L.Ft.	1,414
Excavation	Cu. Yd.	73,068
Borrow (In-Place)	Cu. Yd.	1,945
Geotextile Fabric/Geomembrane/Geogrid	Sq.Yd.	148,007
Aggregate Base, Class 2	Sq.Yd.	10,122
Fog Coat	Ton	24
Asphalt Concrete (Misc. Structural)	Ton	2,286
Asphalt Concrete (3/4 " Mix)(End Product)	Ton	26,470
Pipe, Reinforced Concrete(15'/18"/24")	L.Ft.	1,015
Structural Concrete (Class S)(F'C=3000)	Cu. Yd.	2,243
Reinforcing Steel	Lb.	336,224
Sign Post (Perforated ) (Single)	L.Ft.	960
Warning, Marker, or Regulatory Sign Panel	Sq.Ft.	254
Metal Handrail	Ĺ.Ft.	553
Pole (Type R)	Each	4
Electric Conduit (Various Size)(PVC)	L.Ft.	4,002
Pull Box (No. 5 / No. 7)	Each	8
Traffic Signal Face (Type F/Q)	Each	20

Page 1 of 3

Pre-Empt Sensors	Each	17
Seeding (Class II)	Acre	2
Reset Frame and Cover For Valve Box	Each	20
Remove and Reconstruct Fence	L.Ft.	1,807
Guard Rail	L.Ft.	2,119
Concrete Curb/Curb and Gutter	L.Ft.	8,879
Concrete Valley Gutter/Sidewalk	Sq.Ft.	3,023
Riprap (Dumped/Slope Mattress)	Cu. Yd.	6,813
Wall (Block)	Sq.Ft.	4,592
Contractor Quality Control	L.Sum.	1
Construction Surveying	L.Sum.	1

The time allowed for the completion of the work included in this project will be 300 calendar days.

The Arizona Department of Transportation hereby notifies all bidders that pursuant to this advertisement for bids, Disadvantaged Business Enterprises will be afforded full opportunity to submit bids in response to this solicitation and will not be discriminated against on the grounds of race, color, sex, or national origin in consideration for an award.

The minimum contract-specified goal for participation by Disadvantaged Business Enterprises in the work, as a percentage of the total amount bid, shall be 4.91.

Project plans, special provisions, and proposal pamphlets may be purchased from Contracts and Specifications Section, 1651 W. Jackson, Room 121F, Phoenix, AZ 85007-3217, (602) 712-7221. Plans and bidding documents should be available for sale to bidders within one week following the advertisement for bids. The cost is \$64, payable at time of order by cash, check or money order. Please indicate whether a bid proposal package or a subcontractor/supplier set is desired. An additional fee of \$5 will be charged for each set of Special Provisions requested which is not accompanied by the purchase of a related set of project plans. Checks should be made payable to the Arizona Department of Transportation. No refund will be made for plans and specifications returned. We cannot guarantee mail delivery.

This project is eligible for electronic bidding.

Cross sections and/or earthwork quantity sheets, if available, may be ordered from the Control Desk of Roadway Design Section at (602) 712-8667. Orders must be placed at least five days prior to bid opening to insure availability. Documents may be picked up and paid for at Contracts & Specifications Section.

No contracting firm will be issued a proposal pamphlet until it has become prequalified. The Application for Contractor Prequalification shall be filed at least 15 calendar days prior to the bid opening date. The Application may be obtained from Contracts and Specifications Section.

No award will be made to any contractor who is not a duly licensed contractor in accordance with Arizona Revised Statutes 32-1101 through 32-1170.03.

All labor employed on this project shall be paid in accordance with the minimum wage rates shown in the General Wage Decision. These rates have been determined in accordance with the requirements of the law and issued by the Secretary of Labor for this project. The wage scale is on file in Contracts and Specifications Section and copies may be obtained at all reasonable times.

A proposal guaranty in the form of either a certified or a cashier's check made payable to the State Treasurer of Arizona for not less than ten percent of the amount of the bid or in the form of a surety (bid) bond for ten percent of the amount of the bid shall accompany the proposal.

Surety (bid) bonds will be accepted only on the form provided by the Department and only from corporate sureties authorized to do business in Arizona.

Proposal pamphlets shall be submitted only in the envelope provided by the Department to:

Arizona Department of Transportation Intermodal Transportation Division Contracts and Specifications Section 1651 West Jackson Street, Room 121F Phoenix, Arizona 85007-3217

Sealed bids will be received until the hour indicated and then publicly opened and read. No bids will be received after the time specified.

Engineering Specialist: Rashidul Haque 602-712-8261 Construction Supervisor: Adam Brahm 602-712-2302

> STEVE HULL, Engineer-Manager Contracts & Specifications Section

0000 PN PPN SS91901C HPP-STP-PPN-0(205) T May 24, 2013 Page 1 of 1

# ARIZONA DEPARTMENT OF TRANSPORTATION INTERMODAL TRANSPORTATION DIVISION CONTRACTS AND SPECIFICATIONS SECTION

## **BID RESULTS**

## Completion Date:

60 Working Days

The proposed striping and signing projects are located in Yuma County in various locations. The work consists of upgrading striping in Yuma County and upgrading striping and signing in the City of Somerton school zone and other related work.

Engineer Specialist: Howard Sara Prequalification Required, Bid Opening Date: 08/02/2013,

	Project No.	Highway Termini	Location	Item
₹ 0000	0000 YU SOM SH51301C S0M-0-(206)T	CITY OF SOMERTON	CITY OF SOMERTON SCHOOL AREA R Tucson District LOCAL-FA	LOCAL-FA
۸ 0000	0000 YU YCT SH51201C YCT-0-(207)T	YUMA COUNTY	YUMA COUNTY OLD US HIGHWAY STR Yuma District LOCAL-FA	LOCAL-FA
Rank	Bid Amount	Contractor Name	Address of Contractor	

8949 S BECK AVE TEMPE, AZ 85284	3015 E ILLINI STREET PHOENIX, AZ 85040		820 N 17TH AVENUE PHOENIX, AZ 85007
PAVEMENT MARKING, INC.	ROADSAFE TRAFFIC SYSTEMS, INC.	DEPARTMENT	SUNLINE CONTRACTING, LLC
\$198,402.25	\$200,944.20	\$202,074.00	\$222,138.10
_	7		ო

Apparent Low Bidder is 1.8% Under Department Estimate (Difference = (\$3,671.75))

## **ADVERTISEMENT FOR BIDS**

BID OPENING: August 02, 2013, AT 11:00 A.M. (M.S.T.)

TRACS NO 0000 YU YCT SH512 01C

PROJ NO HSIP-YCT-0(207)T

TERMINI Yuma County

LOCATION Old US 80 from Ligurta to Ave 31E & Ave 29E from Old US 80

to Co. 14<sup>th</sup> St.

TRACS NO 0000 YU SOM SH513 01C

PROJ NO HSIP-SOM-0(206)T
TERMINI City of Somerton
LOCATION Various Locations

ROUTE NO. MILEPOST DISTRICT ITEM NO. N/A N/A Yuma Local-FA

The amount programmed for this contract is \$210,000. The location and description of the proposed work and the representative items and approximate quantities are as follows:

The proposed striping and signing projects are located in Yuma County in various locations. The work consists of upgrading striping in Yuma County and upgrading striping and signing in the City of Somerton school zone and other related work.

REPRESENTATIVE ITEMS	UNIT	QUANTITY
Warning, Marker and Regulatory Sign Panels	SF	760
Pavement Marking Thermoplastic Extruded (.090")	LF	380,000

The time allowed for the completion of the work included in this project will be 60 working days.

The Arizona Department of Transportation hereby notifies all bidders that pursuant to this advertisement for bids, Disadvantaged Business Enterprises will be afforded full opportunity to submit bids in response to this solicitation and will not be discriminated against on the grounds of race, color, sex, or national origin in consideration for an award.

Project plans, special provisions, and proposal pamphlets may be purchased from Contracts and Specifications Section, 1651 W. Jackson, Room 121F, Phoenix, AZ 85007-3217, (602) 712-7221. Plans and bidding documents should be available for sale to bidders within one week following the advertisement for bids. The cost is \$7, payable at time of order by cash, check or money order. Please indicate whether a bid proposal package or a subcontractor/supplier set is desired. An additional fee of \$5 will be charged for each set of Special Provisions requested which is not accompanied by the purchase of a related set of project plans. Checks should be made payable to the Arizona Department of Transportation. No refund will be made for plans and specifications returned. We cannot guarantee mail delivery.

This project is eligible for electronic bidding.

No contracting firm will be issued a proposal pamphlet until it has become prequalified. The Application for Contractor Prequalification shall be filed at least 15 calendar days prior to the bid opening date. The Application may be obtained from Contracts and Specifications Section.

No award will be made to any contractor who is not a duly licensed contractor in accordance with Arizona Revised Statutes 32-1101 through 32-1170.03.

All labor employed on this project shall be paid in accordance with the minimum wage rates shown in the General Wage Decision. These rates have been determined in accordance with the requirements of the law and issued by the Secretary of Labor for this project. The wage scale is on file in Contracts and Specifications Section and copies may be obtained at all reasonable times.

A proposal guaranty in the form of either a certified or a cashier's check made payable to the State Treasurer of Arizona for not less than ten percent of the amount of the bid or in the form of a surety (bid) bond for ten percent of the amount of the bid shall accompany the proposal.

Surety (bid) bonds will be accepted only on the form provided by the Department and only from corporate sureties authorized to do business in Arizona.

Proposal pamphlets shall be submitted only in the envelope provided by the Department to:

Arizona Department of Transportation Intermodal Transportation Division Contracts and Specifications Section 1651 West Jackson Street, Room 121F Phoenix, Arizona 85007-3217

Sealed bids will be received until the hour indicated and then publicly opened and read. No bids will be received after the time specified.

Engineering Specialist: Sara Howard (602) 712-6834 Construction Supervisor: Jamie Hernandez (928) 317-2158

> STEVE HULL, Engineer-Manager Contracts & Specifications Section

0000 YU YCT SH512 01C 0000 YU SOM SH513 01C 6/14/2013

# ARIZONA DEPARTMENT OF TRANSPORTATION INTERMODAL TRANSPORTATION DIVISION CONTRACTS AND SPECIFICATIONS SECTION

## **BID RESULTS**

## Completion Date:

110 Working Days

The proposed project is at four locations on US 60 within the San Carlos Apache Reservation and White Mountain Apache Reservation, both located in Gila County, with the southern limit located approximately 35 miles north of the City of Globe beginning at milepost (MP) 290.0. The work is being performed at sites near MPs 290, 295, 296, and 321. The northerly limit is approximately 18 miles southwest of the City of Show Low.

The work consists of repairing rock containment fences and support structures, rock scaling and hauling off the scaled materials, minor pavement widening, pavement milling and resurfacing, placement of temporary concrete barrier and associated end terminals, and grading and excavating ditches. Work also includes cleaning culverts, replacement of access gates, pavement marking and other related work.

Engineer Specialist: Vidra Leonard Prequalification Required, Bid Opening Date: 08/09/2013,

	Project No.	Highway Termini	Location	Item
090 GI	060 GI 290 H808302C 060-E-(206)T	GLOBE-SHOW LOW HIGHWAY (US 60)	MP'S 290,295, 296,& 321 Globe District	27413
Rank	Bid Amount	Contractor Name	Address of Contractor	
	\$788,111.30	DEPARTMENT		
_	\$851,607.18	SHOW LOW CONSTRUCTION, INC. 18	1801 WEST DEUCE OF CLUBS, SUITE 300 SHOW LOW, AZ 85901	

6423 S. ASH AVENUE TEMPE, AZ 85283 J. BANICKI CONSTRUCTION, INC. \$1,060,692.45

FANN CONTRACTING, INC

\$914,322.00

2

က

PO BOX 4356 PRESCOTT, AZ 86302

Apparent Low Bidder is 8.1% Over Department Estimate (Difference = \$63,495.88)

### **ADVERTISEMENT FOR BIDS**

BID OPENING: FRIDAY, AUGUST 2, 2013 AT 11:00 A.M. (M.S.T.)

TRACS NO 060 GI 290 H8083 02C

PROJ NO ER 060-E(206)T

TERMINI GLOBE – SHOW LOW HIGHWAY (US 60)

LOCATION US 60, MP 290, 295, 296, and 321

ROUTE NO. MILEPOST DISTRICT ITEM NO. US 60 290 to 321 GLOBE 27413

The amount programmed for this contract is \$1,000,000. The location and description of the proposed work and the representative items and approximate quantities are as follows:

The proposed project is at four locations on US 60 within the San Carlos Apache Reservation and White Mountain Apache Reservation, both located in Gila County, with the southern limit located approximately 35 miles north of the City of Globe beginning at milepost (MP) 290.0. The work is being performed at sites near MPs 290, 295, 296, and 321. The northerly limit is approximately 18 miles southwest of the City of Show Low.

The work consists of repairing rock containment fences and support structures, rock scaling and hauling off the scaled materials, minor pavement widening, pavement milling and resurfacing, placement of temporary concrete barrier and associated end terminals, and grading and excavating ditches. Work also includes cleaning culverts, replacement of access gates, pavement marking and other related work.

REPRESENTATIVE ITEMS	UNIT	QUANTITY
Pavement Milling (1/2 inch)	SY	13,350
Slope Scaling	HR	300
AC for Pavement Replacement	Ton	50
AC Misc. Structural	Ton	50
AC Friction Course (Misc.)	Ton	375
Temporary Concrete Barrier	LF	1,725
Temp. Impact Attenuators	EA	4
Temp. Preformed Marking	LF	8,980
Obliterate Pavement Marking	LF	8,980
Flagging Services (DPS)	HR	400
Repair ADIEM Modules	EA	1
Sand Barrel Crash Cushion	EA	1
Seeding	AC	3
Rip Rap	CY	255
Wattles & Sediment Logs	LF	2,600
Chain Link Fence Gate	EA	1
Containment Fence Repair	LS	1

This project is located on a Native American Reservation, in the San Carlos Apache Reservation and White Mountain Apache Reservation area, which may subject the contractor to the laws and regulations of the San Carlos Apache Reservation and White Mountain Apache Reservation and its TERO office. Contractors are advised to make themselves aware of any taxes, fees or any conditions that may be imposed by the San Carlos Apache Reservation and White Mountain Apache Reservation on work performed on the Reservation.

The time allowed for the completion of the work included in this project will be **110** working days.

The Arizona Department of Transportation hereby notifies all bidders that pursuant to this advertisement for bids, Disadvantaged Business Enterprises will be afforded full opportunity to submit bids in response to this solicitation and will not be discriminated against on the grounds of race, color, sex, or national origin in consideration for an award.

The minimum contract-specified goal for participation by Disadvantaged Business Enterprises in the work, as a percentage of the total amount bid, shall be 4.44.

Project plans, special provisions, and proposal pamphlets may be purchased from Contracts and Specifications Section, 1651 W. Jackson, Room 121F, Phoenix, AZ 85007-3217, (602) 712-7221. Plans and bidding documents should be available for sale to bidders within one week following the advertisement for bids. The cost is \$22.00, payable at time of order by cash, check or money order. Please indicate whether a bid proposal package or a subcontractor/supplier set is desired. An additional fee of \$5.00 will be charged for each set of Special Provisions requested which is not accompanied by the purchase of a related set of project plans. Checks should be made payable to the Arizona Department of Transportation. No refund will be made for plans and specifications returned. We cannot guarantee mail delivery.

A Rockfall Evaluation Report on CD is available for purchase at Contracts and Specifications Section. The cost is \$5.00.

This project is eligible for electronic bidding.

No contracting firm will be issued a proposal pamphlet until it has become prequalified. The Application for Contractor Prequalification shall be filed at least 15 calendar days prior to the bid opening date. The Application may be obtained from Contracts and Specifications Section.

No award will be made to any contractor who is not a duly licensed contractor in accordance with Arizona Revised Statutes 32-1101 through 32-1170.03.

All labor employed on this project shall be paid in accordance with the minimum wage rates shown in the General Wage Decision. These rates have been determined in accordance with the requirements of the law and issued by the Secretary of Labor for this project. The wage scale is on file in Contracts and Specifications Section and copies may be obtained at all reasonable times.

A proposal guaranty in the form of either a certified or a cashier's check made payable to the State Treasurer of Arizona for not less than ten percent of the amount of the bid or in the form of a surety (bid) bond for ten percent of the amount of the bid shall accompany the proposal.

Surety (bid) bonds will be accepted only on the form provided by the Department and only from corporate sureties authorized to do business in Arizona.

Proposal pamphlets shall be submitted only in the envelope provided by the Department to:

Arizona Department of Transportation Intermodal Transportation Division Contracts and Specifications Section 1651 West Jackson Street, Room 121F Phoenix, Arizona 85007-3217

Sealed bids will be received until the hour indicated and then publicly opened and read. No bids will be received after the time specified.

Engineering Specialist: Construction Supervisor:

Leonard Vidra Elaine Leavens (602) 712-8158 (928) 532-2330

STEVE HULL, Engineer-Manager Contracts & Specifications Section

060 GI 290 H8083 02C ER 060-E(206)T Date: 6-13-13 Adv Date: 6-13-13

SH:LV

# ARIZONA DEPARTMENT OF TRANSPORTATION INTERMODAL TRANSPORTATION DIVISION CONTRACTS AND SPECIFICATIONS SECTION

## **BID RESULTS**

## Completion Date:

220 Working Days

The proposed project is located in Gila County, on State Route 77 (SR 77), between milepost 147.56 to 147.72, approximately 13 miles north of Winkelman. The proposed work includes removing and replacing the existing bridge. Additional work includes approach slab, pavement markings, and other related items.

Bid Opening Date: 08/02/2013, Prequalification Required, Engineer Specialist: Pirooz Brian

ltem	15514								
Location	SR 77 DRIPPING SPRING BRIDGE Globe District	Address of Contractor	8333 E. HARTFORD DRIVE SCOTTSDALE, AZ 85255	14050 N. 83RD AVENUE SUITE #280 PEORIA, AZ 85381	P.O. BOX 27406 TUCSON, AZ 85726	1301 WEST WATKINS STREET PHOENIX, AZ 85007-4312	2727 S. COUNTRY CLUB ROAD TUCSON, AZ 85713	425 INDUSTRIAL DRIVE CHINO VALLEY, AZ 86323	22023 N 20TH AVE SUITE A PHOENIX, AZ 85027
Highway Termini	ORACLE JUNCTION - GLOBE HIGHWAY SR 77	Contractor Name	AMES CONSTRUCTION, INC.	SKANSKA USA CIVIL WEST ROCKY MOUNTAIN 14 DISTRICT INC.	BORDERLAND CONSTRUCTION CO., INC.	LAWRENCE CONSTRUCTION COMPANY 13	THE ASHTON COMPANY, INC. CONTRACTORS & 27 ENGINEERS	VASTCO, INC.	C S CONSTRUCTION, INC.
Project No.	077 GI 147 H832201C 077-A-(207)T	Bid Amount	\$2,029,608.99	\$2,139,991.20	\$2,223,642.94	\$2,254,733.79	\$2,265,701.78	\$2,286,934.25	\$2,305,000.00
	077 GI 147 H8;	Rank	_	2	ဇ	4	S.	ن ا	<b>\</b>

Printed: 09/03/2013

Rank	Bid Amount	Contractor Name	Address of Contractor
	\$2,320,834.80	DEPARTMENT	
∞	\$2,430,134.50	MEADOW VALLEY CONTRACTORS, INC.	4602 E. THOMAS RD. PHOENIX, AZ 85018
თ	\$2,639,426.47	HUNTER CONTRACTING COMPANY	701 N COOPER ROAD GILBERT, AZ 85233
10	\$2,832,993.85	HAYDON BUILDING CORP	4640 E. COTTON GIN LOOP PHOENIX, AZ 85040

Apparent Low Bidder is 12.5% Under Department Estimate (Difference = (\$291,225.81))

### ADVERTISEMENT FOR BIDS

BID OPENING: FRIDAY, AUGUST 2, 2013 AT 11:00 A.M. (M.S.T.)

TRACS NO 077 GI 147 H8322 01C PROJ NO BR 077-A(207)T

TERMINI ORACLE JUNCTION-GLOBE HWY. (SR 77) LOCATION DRIPPING SPRINGS BRIDGE #20068

ROUTE NO. MILEPOST DISTRICT ITEM NO. SR 77 147.56 to 147.72 GLOBE 15514

The amount programmed for this contract is \$3,000,000. The location and description of the proposed work and the representative items and approximate quantities are as follows:

The proposed project is located in Gila County, on State Route 77 (SR 77), between milepost 147.56 to 147.72, approximately 13 miles north of Winkelman. The proposed work includes removing and replacing the existing bridge. Additional work includes approach slab, pavement markings, and other related items.

REPRESENTATIVE ITEMS	UNIT	QUANTITY
Clearing and Grubbing	AC	4
Remove AC Pavement	SY	1,741
Roadway, Structural & Drainage Excavation	CY	5,258
AB, Class 2	CY	754
AC Misc. Structural	Ton	971
AC Friction Course (Misc.)	Ton	50
Temporary Concrete Barrier	LF	1,695
Temp. Impact Attenuators	EA	10
Flagging Services (Civilian)	HR	392
Flagging Services (DPS)	HR	80
Pavement Marking (Extruded & Painted)	LF	13,500
Temporary Traffic Signals (Portable)	LS	1
Seeding	AC	4
Wattles	LF	1,265
Silt Fence	LF	1,380
Flood Gate	LF	460
Fence Gate	EA	2
Guardrail	LF	337
Guardrail Terminal & Anchor Assembly	EA	4
Rip Rap	CY	95
Force Account (Removal Of Lead Based Steel Girders)	LS	1
Force Account (Removal Of Asbestos Material)	LS	1
Contractor Quality Control	LS	1
Construction Surveying & Layout	LS	1
Remove Bridge	LS	1
Structure Backfill	CY	430
Structural Concrete	CY	2,006
Concrete Barrier & Transition	LF OF	498
Approach Slab	SF	1,630
Reinforcing Steel	LB	343,355

The time allowed for the completion of the work included in this project will be 230 working days.

The Arizona Department of Transportation hereby notifies all bidders that pursuant to this advertisement for bids, Disadvantaged Business Enterprises will be afforded full opportunity to submit bids in response to this solicitation and will not be discriminated against on the grounds of race, color, sex, or national origin in consideration for an award.

The minimum contract-specified goal for participation by Disadvantaged Business Enterprises in the work, as a percentage of the total amount bid. shall be **13.44.** 

Project plans, special provisions, and proposal pamphlets may be purchased from Contracts and Specifications Section, 1651 W. Jackson, Room 121F, Phoenix, AZ 85007-3217, (602) 712-7221. Plans and bidding documents should be available for sale to bidders within one week following the advertisement for bids. The cost is **\$41.00**, payable at time of order by cash, check or money order. Please indicate whether a bid proposal package or a subcontractor/supplier set is desired. An additional fee of \$5.00 will be charged for each set of Special Provisions requested which is not accompanied by the purchase of a related set of project plans. Checks should be made payable to the Arizona Department of Transportation. No refund will be made for plans and specifications returned. We cannot guarantee mail delivery.

A Geotechnical Exploration Report on CD is available for purchase at Contracts and Specifications Section. The cost is \$5.00.

This project is eligible for electronic bidding.

No contracting firm will be issued a proposal pamphlet until it has become prequalified. The Application for Contractor Prequalification shall be filed at least 15 calendar days prior to the bid opening date. The Application may be obtained from Contracts and Specifications Section.

No award will be made to any contractor who is not a duly licensed contractor in accordance with Arizona Revised Statutes 32-1101 through 32-1170.03.

All labor employed on this project shall be paid in accordance with the minimum wage rates shown in the General Wage Decision. These rates have been determined in accordance with the requirements of the law and issued by the Secretary of Labor for this project. The wage scale is on file in Contracts and Specifications Section and copies may be obtained at all reasonable times.

A proposal guaranty in the form of either a certified or a cashier's check made payable to the State Treasurer of Arizona for not less than ten percent of the amount of the bid or in the form of a surety (bid) bond for ten percent of the amount of the bid shall accompany the proposal.

Surety (bid) bonds will be accepted only on the form provided by the Department and only from corporate sureties authorized to do business in Arizona.

Proposal pamphlets shall be submitted only in the envelope provided by the Department to:

Arizona Department of Transportation Intermodal Transportation Division Contracts and Specifications Section 1651 West Jackson Street, Room 121F Phoenix, Arizona 85007-3217

Sealed bids will be received until the hour indicated and then publicly opened and read. No bids will be received after the time specified.

Engineering Specialist: Leonard Vidra (602) 712-8158 Construction Supervisor: Elaine Leavens (928) 402-5627

> STEVE HULL, Engineer-Manager Contracts & Specifications Section

077 GI 147 H8322 01C BR 077-A(207)T 6-21-13 ADV 6-21-13

# ARIZONA DEPARTMENT OF TRANSPORTATION INTERMODAL TRANSPORTATION DIVISION CONTRACTS AND SPECIFICATIONS SECTION

# **BID RESULTS**

### Completion Date:

240 Calendar Days

The proposed Design-Build HOV ramp work is located in Maricopa County on a portion of the Agua Fria Freeway (SR 101L) from Bethany Home Road (Milepost 5.9) to Glendale Avenue (Milepost 7.0). The work includes the construction of new HOV ramps at Maryland Avenue. The work also consists of constructing retaining walls, drainage improvements, signing, pavement marking, lighting, FMS improvements, barrier, ACFC and signals.

Engineer Specialist: Shah Rimpal Prequalification Required, Bid Opening Date: 08/23/2013,

	Project No.		Highway Termini	Location	E
101 MA	101 MA 005 H853301C 101-A-NFA		AGUA FRIA FREEWAY (SR 101L)	SR101L (AGUA FRIA) MARYLAND AV Phoenix District 45913	913
Rank	Bid Amount "A+B"	"A" Amount	Contractor Name		
_	12,972,206.76	\$10,572,206.76	\$10,572,206.76 PULICE CONSTRUCTION, INC.	2033 W. MOUNTAIN VIEW RD. PHOENIX, AZ 85021	
8	13,323,000.00	\$11,163,000.00 HUNTER	HUNTER CONTRACTING COMPANY	701 N COOPER ROAD GILBERT, AZ 85233	
ო	13,645,000.00	\$11,725,000.00	\$11,725,000.00 COFFMAN SPECIALTIES, INC.	9685 VIA EXCELENCIA, SUITE 200 SAN DIEGO, CA 92126	
4	13,877,601.12	\$11,321,601.12	\$11,321,601.12 FNF CONSTRUCTION, INC.	115 S. 48TH ST TEMPE, AZ 85281	
	13,936,887.00	\$11,056,887.00 DEPARTM	DEPARTMENT		

Apparent Low Bidder is 4.4% Under Department Estimate (Difference = (\$484,680.24)) ( Percentage Based on "A" Amount )

6423 S. ASH AVENUE TEMPE, AZ 85283

\$13,987,000.00 J. BANICKI CONSTRUCTION, INC.

16,255,000.00

2

CONTRACTS AND SPECIFICATIONS SECTION

AND

ENGINEERING CONSULTANTS SECTION

PUBLIC NOTICE
REQUEST FOR DESIGN-BUILD PROPOSALS

101 MA 005 H853301C 101-A-NFA

Agua Fria Freeway (SR 101L) SR 101L at Maryland Avenue HOV Ramps

The ARIZONA DEPARTMENT OF TRANSPORTATION (ADOT or Department) is soliciting Statement of Qualifications from Design-Build Proposer, under A.R.S. Title 28, Chapter 20, Article 13 relating to Design-Build Contracts, to utilize the Design-Build contracting procedure for the design and construction of High Occupancy Vehicle (HOV) ramps on Agua Fria Freeway (SR 101L) at Maryland Avenue within the city of Glendale.

The Department programmed amount for this contract is **\$14,100,000**. The location and description of the proposed work are as follows:

The proposed Design-Build HOV ramp work is located in Maricopa County on a portion of the Agua Fria Freeway (SR 101L) from Bethany Home Road (Milepost 5.9) to Glendale Avenue (Milepost 7.0). The work includes the construction of new HOV ramps at Maryland Avenue. The work also consists of constructing retaining walls, drainage improvements, signing, pavement marking, lighting, FMS improvements, barrier, ACFC and signals.

The Department has determined that the work on this project will be considered as being divided into two phases: the **Construction Phase (Phase I)** and the **ACFC Phase (Phase II)**.

The Department-determined Construction Phase (Phase I) Time for completion of the work included in the Constuction Phase (Phase I) will be 230 calendar days.

The Department-determined completion date for ACFC Phase (Phase II) is November 24, 2014.

Proposals containing a Design-Builder Specified Construction Phase (Phase I) Time that is greater than the Department-determined Construction Phase (Phase I) Time will be considered non-responsive. In addition, proposals containing a schedule showing the completion of the ACFC Phase (Phase II) work after November 24, 2014 will also be considered non-responsive.

The method for determining the lowest Price Proposal for this project is known as "A+B", and will take into account the price offering of the Design-Build Proposer, the Technical Proposal Score, and the time within which the Design-Builder will achieve Substantial Completion of the Construction Phase (Phase I) of the entire project.

Disadvantaged Business Enterprises will be afforded full opportunity to submit bids in response to this solicitation and will not be discriminated against on the grounds of race, color, sex, or national origin in consideration for an award.

A Design-Build Package may be obtained from Contracts and Specifications Section, 1651 West Jackson, Room 121F, Phoenix, AZ (Telephone: (602) 712-7221). These documents should be available for sale to interested parties within one week following the advertisement. The cost is \$18 for a proposal or non-proposal Design-Build Package including Additional Reports, Studies, and Reference Materials which are provided on CD, payable at time of order by cash, check or money order. Checks should be made payable to the Arizona Department of Transportation. No refund will be made for any documents returned. The Department cannot guarantee mail delivery.

Any interested party may receive a non-proposal design build package, which does not include the proposal form.

This project is not eligible for electronic bidding.

Statements of Qualifications for firms interested in the project will be received in sealed packages until **2:00 PM (Arizona Standard Time) on Wednesday, April 17, 2013**, at the office of Contracts and Specifications Section, 1651 West Jackson, Room 121F, Phoenix, AZ 85007. No Statements will be accepted after the time specified.

One original and ten copies of the Statements of Qualifications are required by the Department. Statements shall be submitted in a sealed package. The outer wrapping will clearly indicate the following information:

101 MA 005 H853301C Agua Fria Freeway (SR 101L) SR 101L at Maryland Avenue HOV Ramps

### STATEMENT OF QUALIFICATIONS

**Submitted By:** (Design-Build Proposer's name)

The format as outlined in the Request for Qualifications format instructions (Section B-1) shall be followed. Statements of Qualifications not conforming to the correct format will be rejected.

In order to qualify for selection, interested Design-Build Proposers shall be pre-qualified through the Department for the performance of the work. If the Design-Build Proposer is a consortium, all members shall be pre-qualified with the Department, as either a contractor or a designer. A member's share of a consortium may not exceed its pre-qualification limit. Design-Build Proposers that are not pre-qualified shall submit the prequalification application a minimum of **five days** prior to the submittal of Statement of Qualifications. Firms proposing as a joint venture shall submit their joint venture application a minimum of **five days** prior to the Statement of Qualifications due date to Contracts and Specifications Section.

Contractor Pre-qualification information may be obtained through Contracts and Specifications Section, 1651 West Jackson Street, Room 121F, Phoenix, AZ 85007-3212, Telephone: (602) 712-7221.

Designer Pre-qualification information may be obtained through Engineering Consultants Section's website: http://www.azdot.gov/Highways/ecs/index.asp.

The Department will select at least three Design-Build Proposers for further consideration from among those submitting Statements of Qualifications. Those selected for further consideration will be requested to submit separate Technical and Price Proposals. Final Contract award will be determined through a selection process that considers a Technical Proposal and a Price Proposal.

The right is reserved by the Department to reject any and all Statements of Qualifications and Design-Build Proposals.

Firms submitting Statements of Qualifications shall have the appropriate licenses in compliance with Arizona Revised Statutes, Title 32, Chapter 1 - Architects, Assayers, Engineers, Geologists, Landscape Architects, and Land Surveyors; and Arizona Revised Statutes, Title 32, Chapter 10 - Contractors.

Licensing information is available from:

Registrar of Contractors 3838 N. Central Ave, Suite 400

Phoenix, AZ 85012-1906 Phone: (602) 542-1525 Fax: (602) 542-1599 Board of Technical Registration 1110 W. Washington Street, Suite 240

Phoenix, AZ 85007 Phone: (602) 364-4930 Fax: (602) 364-4931

### SELECTION PROCESS CALENDAR

The calendar of the various activities which make-up the Selection process is:

<u>Activity</u>	<u>Date</u>	Time (Arizona Standard Time)
Advertise Request for Statements of Qualifications	3/15/13	
Submittal of Statement of Qualifications	4/17/13	2:00 PM
Announcement of Short-listed firms	5/8/13	
Request for One-on-One Meeting & Submittal of Meeting Agenda	5/16/13	2:00 PM
One-on-One Meetings	5/23/13	
Request for Alternative Technical Concept Meeting	6/12/10	2:00 PM
Submittal of Alternative Technical Concept Proposals	6/13/10	2:00 PM
Alternative Technical Concept Meetings	6/20/10	
Submittal of Technical and Price Proposals	8/7/13	2:00 PM

Activity	<u>Date</u>	Time (Arizona Standard Time)
Submittal of Escrow Documentation	8/15/13	4:00 PM
Interview	8/29/13	
Public Opening of Price Proposals	9/13/13	11:00 AM
Award of Contract	Transportation Board (Octo	ober 11, 2013)
Contract Start Time	Date of Notice of Award +	30 Calendar Days
Submittal of Schedule of Payment Items	Date of Notice of Award +	30 Calendar Days
Project Construction Phase Completion	Contract Start Time + "B" (	Calendar Days

Effective the date of Public Advertisement of this project, no contact is allowed with ADOT Staff, the General Consultant and City of Glendale.

All questions, comments or notices shall be directed to the attention of Rimpal Shah (602-712-8377; rshah@azdot.gov). All communications shall be submitted electronically via e-mail.

The Escrow Documentation will be delivered to the office of Contracts and Specification Section, 1651 W. Jackson Street, Phoenix, Arizona prior to the date and time as listed above. The affidavit will be attached to the outside of the Escrow Documentation container.

The Department will make every effort to respond to questions submitted by the Design-Build Teams prior to Noon on July 25, 2013. Questions submitted after this date may not receive an answer from the Department.

# ARIZONA DEPARTMENT OF TRANSPORTATION INTERMODAL TRANSPORTATION DIVISION CONTRACTS AND SPECIFICATIONS SECTION

# **BID RESULTS**

### Completion Date:

100 Working Days

The proposed project is located on US 160 in Navajo County, approximately 15 miles west of Kayenta. The project begins at milepost 375.20 and extends easterly to milepost 376.85. The work consists of constructing passing lanes, milling friction course, overlaying asphaltic concrete, extending pipe culverts, replacing pavement markings, and other miscellaneous work.

Engineer Specialist: Shah Manish Prequalification Required, Bid Opening Date: 08/23/2013,

	Project No.	Highway Termini	Location	Item
160 NA	160 NA 375 H512001C 160-A-(201)T	TUBA CITY-FOUR CORNERS HIGHWAY (US 160)	JCT SR 564 - TSEGI Holbrook District	11710
Rank	Bid Amount	Contractor Name	Address of Contractor	
	\$3,871,330.85	DEPARTMENT		
<del>-</del>	\$3,998,531.15	FANN CONTRACTING, INC	1403 INDUSTRIAL WAY PRESCOTT, AZ 86301	
0	\$4,444,000.00	FISHER SAND & GRAVEL CO. DBA SOUTHWEST ASPHALT PAVING	1302 W. DRIVERS WAY TEMPE, AZ 85284	
က	\$4,570,355.66	FNF CONSTRUCTION, INC.	115 S. 48TH ST TEMPE, AZ 85281	

Apparent Low Bidder is 3.3% Over Department Estimate (Difference = \$127,200.30)

### **ADVERTISEMENT FOR BIDS**

BID OPENING: FRIDAY, AUGUST 23, 2013, AT 11:00 A.M. (M.S.T.)

TRACS NO 160 NA 375 H512001C

PROJ NO NH 160-A(201)T

TERMINI TUBA CITY-FOUR CORNERS HIGHWAY (US 160)

LOCATION JCT. SR 564 – TSEGI

ROUTE NO. MILEPOST DISTRICT ITEM NO. US 160 375.20 to 376.85 HOLBROOK 11710

The amount programmed for this contract is \$4,500,000. The location and description of the proposed work and the representative items and approximate quantities are as follows:

The proposed project is located on US 160 in Navajo County, approximately 15 miles west of Kayenta. The project begins at milepost 375.20 and extends easterly to milepost 376.85. The work consists of constructing passing lanes, milling friction course, overlaying asphaltic concrete, extending pipe culverts, replacing pavement markings, and other miscellaneous work.

REPRESENTATIVE ITEMS	UNIT	QUANTITY
Remove Bituminous Pavement (Milling)	SQ.YD.	24,000
Roadway Excavation	CU.YD.	24,000
Borrow	CU.YD.	5,200
Aggregate Base, Class 2	CU.YD.	6,700
Asphaltic Concrete Friction Course (Asphalt-Rubber)	TON	1,800
Asphaltic Concrete (3/4" Mix) (End Product)	TON	19,700
Pipe, Corrugated Metal	L.FT.	750
Permanent Pavement Marking (Painted)	L.FT.	40,000
Dual Component Pavement Marking	L.FT.	62,500
Seeding (Class II)	ACRE	20
Contractor Quality Control	L.SUM	1
Construction Surveying And Layout	L.SUM	1
Ground-In Rumble Strip (6 Inch)	L.FT.	20,000

This project is located on a Native American Reservation, in the Navajo Indian Reservation area, which may subject the contractor to the laws and regulations of the Navajo Indian Reservation and its TERO office. Contractors are advised to make themselves aware of any taxes, fees or any conditions that may be imposed by the Navajo Indian Reservation on work performed on the Reservation.

The time allowed for the completion of the work included in this project will be 100 working days.

The Arizona Department of Transportation hereby notifies all bidders that pursuant to this advertisement for bids, Disadvantaged Business Enterprises will be afforded full opportunity to submit bids in response to this solicitation and will not be discriminated against on the grounds of race, color, sex, or national origin in consideration for an award.

The minimum contract-specified goal for participation by Disadvantaged Business Enterprises in the work, as a percentage of the total amount bid, shall be 2.79%.

Project plans, special provisions, and proposal pamphlets may be purchased from Contracts and Specifications Section, 1651 W. Jackson, Room 121F, Phoenix, AZ 85007-3217, (602) 712-7221. The cost is \$39.00, payable at time of order by cash, check or money order. Please indicate whether a bid proposal package or a subcontractor/supplier set is desired. An additional fee of \$5.00 will be charged for each set of Special Provisions requested which is not accompanied by the purchase of a related set of project plans. Checks should be made payable to the Arizona Department of Transportation. No refund will be made for plans and specifications returned. We cannot guarantee mail delivery.

This project is eligible for electronic bidding.

Cross sections and/or earthwork quantity sheets, if available, may be ordered from the Control Desk of Roadway Design Section at (602) 712-8667. Orders must be placed at least five days prior to bid opening to insure availability. Documents may be picked up and paid for at Contracts & Specifications Section.

No contracting firm will be issued a proposal pamphlet until it has become prequalified. The Application for Contractor Prequalification shall be filed at least 15 calendar days prior to the bid opening date. The Application may be obtained from Contracts and Specifications Section.

No award will be made to any contractor who is not a duly licensed contractor in accordance with Arizona Revised Statutes 32-1101 through 32-1170.03.

All labor employed on this project shall be paid in accordance with the minimum wage rates shown in the General Wage Decision. These rates have been determined in accordance with the requirements of the law and issued by the Secretary of Labor for this project. The wage scale is on file in Contracts and Specifications Section and copies may be obtained at all reasonable times.

A proposal guaranty in the form of either a certified or a cashier's check made payable to the State Treasurer of Arizona for not less than ten percent of the amount of the bid or in the form of a surety (bid) bond for ten percent of the amount of the bid shall accompany the proposal.

Surety (bid) bonds will be accepted only on the form provided by the Department and only from corporate sureties authorized to do business in Arizona.

Proposal pamphlets shall be submitted only in the envelope provided by the Department to:

Arizona Department of Transportation Intermodal Transportation Division Contracts and Specifications Section 1651 West Jackson Street, Room 121F Phoenix, Arizona 85007-3217

Sealed bids will be received until the hour indicated and then publicly opened and read. No bids will be received after the time specified.

C&S Technical Leader Manish Shah (602) 712-7216 Construction Supervisor: Carl Ericksen (928) 524-5421

> STEVE HULL, Engineer-Manager Contracts & Specifications Section

Project advertised on June 28, 2013

# ARIZONA DEPARTMENT OF TRANSPORTATION INTERMODAL TRANSPORTATION DIVISION CONTRACTS AND SPECIFICATIONS SECTION

# **BID RESULTS**

### Completion Date:

210 Calendar Days

The proposed work is located in Gila County on SR 188 between mileposts 254 and 257, approximately 10 miles northwest of Roosevelt. The project consists of installing a new double barrel 10' x 7' and a new single barrel 6' x 6' reinforced concrete box culverts. Additional work includes removing existing pipes, removing gabion baskets, and removing guardrail, replacing pavement markings, replacing Asphaltic Concrete (AC) pavement, placing chip seal coat, and other miscellaneous work.

Engineer Specialist: William Nanni Prequalification Required, Bid Opening Date: 08/23/2013,

Item	20213							
Location	ROOSEVELT - PUNKIN CENTER Globe District	Address of Contractor		425 INDUSTRIAL DRIVE CHINO VALLEY, AZ 86323	1301 WEST WATKINS STREET PHOENIX, AZ 85007-4312	4602 E. THOMAS RD. PHOENIX, AZ 85018	P.O. BOX 29 SHOW LOW, AZ 85902-0029	6423 S. ASH AVENUE TEMPE, AZ 85283
Highway Termini	CLAYPOOL - JAKES CORNER HIGHWAY SR 188	Contractor Name	DEPARTMENT	VASTCO, INC.	LAWRENCE CONSTRUCTION COMPANY	MEADOW VALLEY CONTRACTORS, INC. 4	SHOW LOW CONSTRUCTION, INC.	J. BANICKI CONSTRUCTION, INC.
Project No.	188 GI 254 H620101C 188-A-(204)T	Bid Amount	\$948,577.50	\$984,249.10	\$998,883.95	\$1,056,758.30	\$1,111,282.75	\$1,119,992.59
	188 GI 254 H6	Rank		7-	2	က	4	ιο Paç

9

\$1,164,869.00

2020 S. MCCLINTOCK DRIVE SUITE #100 TEMPE, AZ 85282

INTERMOUNTAIN WEST CIVIL CONSTRUCTORS, INC.

Page 2 of 2

Printed	Printed: 09/03/2013		Page
Rank	Bid Amount	Contractor Name	Address of Contractor

Address of Contractor	1138 S. SANTA RITA AVENUE TUCSON, AZ 85719	22023 N 20TH AVE SUITE A PHOENIX, AZ 85027	701 N COOPER ROAD GILBERT, AZ 85233	2222 W. PINNACLE PEAK RD SUITE #190 PHOENIX, AZ 85027	206 W. 1ST. ST. WINSLOW, AZ 86047	1903 W. PARKSIDE LANE SUITE 100 PHOENIX, AZ 85027
Contractor Name	K.A.Z. CONSTRUCTION, INC.	C S CONSTRUCTION, INC.	HUNTER CONTRACTING COMPANY	SOUTHWEST CONCRETE PAVING CO.	MCCAULEY CONSTRUCTION INC.	QUEST CIVIL CONSTRUCTORS, INC.
Bid Amount	\$1,200,000.00	\$1,203,000.00	\$1,203,139.33	\$1,242,109.00	\$1,252,265.44	\$1,287,287.00
Rank	7	ω	<b>o</b>	10	7	12

810 W. FIRST STREET TEMPE, AZ 85281-2676 SDB, INC. **BID REJECTED** 

Bid of \$1,226,889.00 was read at bid opening. Proposal subsequently declared non-responsive due to incomplete DBE Assurances Affidavit.

Apparent Low Bidder is 3.8% Over Department Estimate (Difference = \$35,671.60)

### **ADVERTISEMENT FOR BIDS**

BID OPENING: FRIDAY, AUGUST 23, 2013, AT 11:00 A.M. (M.S.T.)

TRACS NO 188 GI 254 H620101C PROJ NO STP-188-A(204)T

TERMINI CLAYPOOL – JAKES CORNER HIGHWAY (SR 188)

LOCATION ROOSEVELT – PUNKIN CENTER

ROUTE NO. MILEPOST DISTRICT ITEM NO. SR 188 254 to 257 GLOBE 20213

The amount programmed for this contract is \$1,300,000. The location and description of the proposed work and the representative items and approximate quantities are as follows:

The proposed work is located in Gila County on SR 188 between mileposts 254 and 257, approximately 10 miles northwest of Roosevelt. The project consists of installing a new double barrel 10' x 7' and a new single barrel 6' x 6' reinforced concrete box culverts. Additional work includes removing existing pipes, removing gabion baskets, and removing guardrail, replacing pavement markings, replacing Asphaltic Concrete (AC) pavement, placing chip seal coat, and other miscellaneous work.

REPRESENTATIVE ITEMS	UNIT	QUANTITY
Asphaltic Concrete (Miscellaneous Structural)	Ton	1,500
Structural Concrete (Class S) (F'c = 3,500)	Cu.Yd.	305
Reinforcing Steel	Lb.	50,000
Temporary Concrete Barrier	L.Ft.	103,000
Guard Rail, W-Beam, Single Face	L.Ft.	4,000
Riprap (Dumped)	Cu.Yd.	400
Riprap (Gabions)	Cu.Yd.	540
Embankment Curb	L.Ft.	29,000
Construction Surveying and Layout	L.Sum	1

The time allowed for the completion of the work included in this project will be 160 calendar days.

The Arizona Department of Transportation hereby notifies all bidders that pursuant to this advertisement for bids, Disadvantaged Business Enterprises will be afforded full opportunity to submit bids in response to this solicitation and will not be discriminated against on the grounds of race, color, sex, or national origin in consideration for an award.

The minimum contract-specified goal for participation by Disadvantaged Business Enterprises in the work, as a percentage of the total amount bid, shall be 6.95 percent.

Project plans, special provisions, and proposal pamphlets may be purchased from Contracts and Specifications Section, 1651 W. Jackson, Room 121F, Phoenix, AZ 85007-3217, (602) 712-7221. The cost is \$38.00, payable at time of order by cash, check or money order. Please indicate whether a bid proposal package or a subcontractor/supplier set is desired. An additional fee of \$5.00 will be charged for each set of Special Provisions requested which is not accompanied by the purchase of a related set of project plans. Checks should be

made payable to the Arizona Department of Transportation. No refund will be made for plans and specifications returned. We cannot guarantee mail delivery.

This project is eligible for electronic bidding.

No contracting firm will be issued a proposal pamphlet until it has become prequalified. The Application for Contractor Prequalification shall be filed at least 15 calendar days prior to the bid opening date. The Application may be obtained from Contracts and Specifications Section.

No award will be made to any contractor who is not a duly licensed contractor in accordance with Arizona Revised Statutes 32-1101 through 32-1170.03.

All labor employed on this project shall be paid in accordance with the minimum wage rates shown in the General Wage Decision. These rates have been determined in accordance with the requirements of the law and issued by the Secretary of Labor for this project. The wage scale is on file in Contracts and Specifications Section and copies may be obtained at all reasonable times.

A proposal guaranty in the form of either a certified or a cashier's check made payable to the State Treasurer of Arizona for not less than ten percent of the amount of the bid or in the form of a surety (bid) bond for ten percent of the amount of the bid shall accompany the proposal.

Surety (bid) bonds will be accepted only on the form provided by the Department and only from corporate sureties authorized to do business in Arizona.

Proposal pamphlets shall be submitted only in the envelope provided by the Department to:

Arizona Department of Transportation Intermodal Transportation Division Contracts and Specifications Section 1651 West Jackson Street, Room 121F Phoenix, Arizona 85007-3217

Sealed bids will be received until the hour indicated and then publicly opened and read. No bids will be received after the time specified.

Engineering Specialist: William Nanni (602) 712-6899 Construction Supervisor: Elaine Leavens (928) 402-5627

> STEVE HULL, Engineer-Manager Contracts & Specifications Section

WN: 188 GI 254 H620101C

June 28, 2013

# ARIZONA DEPARTMENT OF TRANSPORTATION INTERMODAL TRANSPORTATION DIVISION CONTRACTS AND SPECIFICATIONS SECTION

# **BID RESULTS**

### Completion Date:

150 Working Days

The proposed work is located on US 191 in Cochise County, beginning at Milepost 37.97 and extending west to Milepost 45.80 for a distance of approximately 7.83 miles. The project is located north of Douglas between Sunizona and Pearce. The project consists of milling the existing deteriorated pavement and replacing it with Asphaltic Concrete (3/4" Mix) (End Product) and new Asphalt Rubber-Asphaltic Concrete Friction Course (AR-ACFC). The project also includes roadway excavation and borrow for widening of shoulders, modified silica concrete for bridge deck, temporary striping and new permanent striping, traffic control and other related work.

Engineer Specialist: James Wimmenauer Prequalification Required, Bid Opening Date: 08/16/2013,

Item	72813						
Location	JCT SR 181 - PEARCE RD Safford District	Address of Contractor	1302 W. DRIVERS WAY TEMPE, AZ 85284		4602 E. THOMAS RD. PHOENIX, AZ 85018	4115 E ILLINOIS ST TUCSON, AZ 85714	115 S. 48TH ST TEMPE, AZ 85281
Highway Termini	DOUGLAS - WILCOX HWY	Contractor Name	FISHER SAND & GRAVEL CO. DBA SOUTHWEST ASPHALT PAVING	DEPARTMENT	MEADOW VALLEY CONTRACTORS, INC.	GRANITE CONSTRUCTION COMPANY	FNF CONSTRUCTION, INC.
Project No.	191 CH 038 H812401C 191-A-(202)T	Bid Amount	\$5,416,000.00	\$5,830,274.00	\$6,267,908.18	\$6,820,286.00	\$6,961,816.25
	191 CH 03	Rank	<b>-</b>		7	ო	4

S

\$7,189,494.03

1234 E. AIRPORT ROAD SAFFORD, AZ 85546

CKC CONSTRUCTION & MATERIALS LLC

Page 2 of 2 Printed: 09/03/2013

Address of Contractor	TEMPE A7 85283
	6423 S ASH AVENUE TEMPE AZ 85283
Contractor Name	L BANICKI CONSTRUCTION INC.
Bid Amount	\$9 211 392 10
Rank	ď

Apparent Low Bidder is 7.1% Under Department Estimate (Difference = (\$414,274.00))

### **ADVERTISEMENT FOR BIDS**

BID OPENING: FRIDAY, AUGUST 16, 2013, AT 11:00 A.M. (M.S.T.)

TRACTS NO 191 CH 038 H812401C
PROJ NO STP-191-A-(202)T
TERMINI SR 181 TO PEARCE RD.
LOCATION DOUGLAS – WILCOX HWY

ROUTE NO. MILEPOST DISTRICT ITEM NO. US 191 37.97 TO 45.80 SAFFORD 72813

The amount programmed for this contract is \$ 8,430,000. The location and description of the proposed work and the representative items and approximate quantities are as follows:

The proposed work is located on US 191 in Cochise County, beginning at Milepost 37.97 and extending west to Milepost 45.80 for a distance of approximately 7.83 miles. The project is located north of Douglas between Sunizona and Pearce. The project consists of milling the existing deteriorated pavement and replacing it with Asphaltic Concrete (3/4" Mix) (End Product) and new Asphalt Rubber-Asphaltic Concrete Friction Course (AR-ACFC). The project also includes roadway excavation and borrow for widening of shoulders, modified silica concrete for bridge deck, temporary striping and new permanent striping, traffic control and other related work.

REPRESENTATIVE ITEMS	UNIT	QUANTITY
Roadway Excavation	CYD	28585
Borrow	CYD	25382
Aggregate Base Class 2	CYD	18236
Remove Bituminous Pavement (Milling 3")(2.5")(5")	SQ.YD.	11659
Bituminous Tack	TON	130
Asphalt Concrete Friction Course	TON	3622
Asphalt Concrete (3/4" Mix) (End Product)	TON	17928
Asphalt Binder (PG 64-22)	TON	2226
Changeable Message Board	Each-Day	510
Flagging Service (Local Law Enforcement)	Hour	870
Flagging Service (DPS)	Hour	1310
Pavement Marker, Raised, Type D	EA	1240
Pavement Marker, Raised, Type G	EA	90
Permanent Pavement Marking (W & Y)	LFT	134000
Seeding (Class II)	ACRE	91
Loop Detector (Speed/Classification)(Full Replacement)	EA	2
Erosion Control Wattles	LFT	82175
Micro Silica Concrete	CYD	24
Ground-In Rumble Strip(12 Inch)	LFT	62400
Contractor Quality Control	LS	1
Construction Surveying & Layout	LS	1

The time allowed for the completion of the work included in this project will be **150** working days.

The Arizona Department of Transportation hereby notifies all bidders that pursuant to this advertisement for bids, Disadvantaged Business Enterprises will be afforded full opportunity to submit bids in response to this solicitation and will not be discriminated against on the grounds of race, color, sex, or national origin in consideration for an award.

The minimum contract-specified goal for participation by Disadvantaged Business Enterprises in the work, as a percentage of the total amount bid, shall be 4.87.

Project plans, special provisions, and proposal pamphlets may be purchased from Contracts and Specifications Section, 1651 W. Jackson, Room 121F, Phoenix, AZ 85007-3217, (602) 712-7221. Plans and bidding documents should be available for sale to bidders within one week following the advertisement for bids. The cost is \$50.00, payable at time of order by cash, check or money order. Please indicate whether a bid proposal package or a subcontractor/supplier set is desired. An additional fee of \$5.00 will be charged for each set of Special Provisions requested which is not accompanied by the purchase of a related set of project plans. Checks should be made payable to the Arizona Department of Transportation. No refund will be made for plans and specifications returned. We cannot guarantee mail delivery.

This project is eligible for electronic bidding.

Cross sections and/or earthwork quantity sheets, if available, may be ordered from the Control Desk of Roadway Design Section at (602) 712-8667. Orders must be placed at least five days prior to bid opening to insure availability. Documents may be picked up and paid for at Contracts & Specifications Section.

No contracting firm will be issued a proposal pamphlet until it has become prequalified. The Application for Contractor Prequalification shall be filed at least 15 calendar days prior to the bid opening date. The Application may be obtained from Contracts and Specifications Section.

No award will be made to any contractor who is not a duly licensed contractor in accordance with Arizona Revised Statutes 32-1101 through 32-1170.03.

All labor employed on this project shall be paid in accordance with the minimum wage rates shown in the General Wage Decision. These rates have been determined in accordance with the requirements of the law and issued by the Secretary of Labor for this project. The wage scale is on file in Contracts and Specifications Section and copies may be obtained at all reasonable times.

A proposal guaranty in the form of either a certified or a cashier's check made payable to the State Treasurer of Arizona for not less than ten percent of the amount of the bid or in the form of a surety (bid) bond for ten percent of the amount of the bid shall accompany the proposal.

Surety (bid) bonds will be accepted only on the form provided by the Department and only from corporate sureties authorized to do business in Arizona.

Proposal pamphlets shall be submitted only in the envelope provided by the Department to:

Arizona Department of Transportation Intermodal Transportation Division Contracts and Specifications Section 1651 West Jackson Street, Room 121F Phoenix, Arizona 85007-3217

Sealed bids will be received until the hour indicated and then publicly opened and read. No bids will be received after the time specified.

Engineering Specialist: James Wimmenauer (602) 712-7765 Construction Supervisor: Rene Teran (520) 705-5721

> STEVE HULL, Engineer-Manager Contracts & Specifications Section

191 CH 038 H812401C STP-191-A-(202)T 06/28/13 150 WD JW: jw adv4bid H812401C

# ARIZONA DEPARTMENT OF TRANSPORTATION INTERMODAL TRANSPORTATION DIVISION CONTRACTS AND SPECIFICATIONS SECTION

# **BID RESULTS**

### Completion Date:

270 Working Days

The proposed work is located in Gila County on SR 260 approximately 17 miles east of the Town of Payson. The work consists of reconstructing the existing bridge approaches of eight structures between MP 267.20 and MP 277.20 on the eastbound and westbound roadways. The work also includes repairs to the bridge abutment diaphragms on the Tonto Creek Bridge located at MP 268.29, milling and replacing asphaltic concrete friction course, reconstructing guardrail, replacing pavement markings, and other miscellaneous work.

Engineer Specialist: Hossain Iqbal Prequalification Required, Bid Opening Date: 08/16/2013,

	Project No.	Highway Termini	Location Its	ltem
260 GI 2	260 GI 267 H863701C 260-B-(219)T	PAYSON - SHOW LOW HWY (SR 260)	TONTO CREEK BR TO WILDLIFE UND Prescott District 200	20513
Rank	Bid Amount	Contractor Name	Address of Contractor	
_	\$2,952,401.60	AMES CONSTRUCTION, INC.	8333 E. HARTFORD DRIVE SCOTTSDALE, AZ 85255	
7	\$3,098,389.12	LAWRENCE CONSTRUCTION COMPANY	1301 WEST WATKINS STREET PHOENIX, AZ 85007-4312	
ო	\$3,159,650.60	SKANSKA USA CIVIL WEST ROCKY MOUNTAIN DISTRICT INC.	14050 N. 83RD AVENUE SUITE #280 PEORIA, AZ 85381	

S

\$3,486,061.60

425 INDUSTRIAL DRIVE CHINO VALLEY, AZ 86323

PO BOX 4356 PRESCOTT, AZ 86302

FANN CONTRACTING, INC

DEPARTMENT

\$3,160,348.10

VASTCO, INC

\$3,326,416.60

4

Page 2 of 2 Printed: 09/03/2013

Address of Contractor	2801 S. 49TH AVENUE PHOENIX, AZ 85043
Contractor Name	COMBS CONSTRUCTION COMPANY, INC.
Bid Amount	\$3,716,270.10
Rank	9

Apparent Low Bidder is 6.6% Under Department Estimate (Difference = (\$207,946.50))

### ADVERTISEMENT FOR BIDS

BID OPENING: FRIDAY, AUGUST 16, 2013, AT 11:00 A.M. (M.S.T.)

TRACS NO 260 GI 267 H863701C PROJ NO NH-260-B(219)T

TERMINI PAYSON –SHOW LOW HWY (SR 260)

LOCATION TONTO CREEK BRIDGE TO WILDLIFE UNDERPASS #2

ROUTE NO. MILEPOST DISTRICT ITEM NO. SR 260 267.20 to 277.20 PRESCOTT 20513

The amount programmed for this contract is \$4,700,000. The location and description of the proposed work and the representative items and approximate quantities are as follows:

The proposed work is located in Gila County on SR 260 approximately 17 miles east of the Town of Payson. The work consists of reconstructing the existing bridge approaches of eight structures between MP 267.20 and MP 277.20 on the eastbound and westbound roadways. The work also includes repairs to the bridge abutment diaphragms on the Tonto Creek Bridge located at MP 268.29, milling and replacing asphaltic concrete friction course, reconstructing guardrail, replacing pavement markings, and other miscellaneous work.

REPRESENTATIVE ITEMS	UNIT	QUANTITY
Remove Bituminous Pavement (Milling)	Sq. Yd.	9,300
Roadway Excavation	Cu. Yd.	11,400
Structure Backfill	Cu. Yd.	3,900
Borrow	Cu. Yd.	4,650
Aggregate Base, Class 3	Cu. Yd.	3,700
Asphaltic Concrete Friction Course	Ton	950
Asphaltic Concrete (Miscellaneous Structural)	Ton	4,400
Structural Concrete	Cu .Yd.	80
Approach Slab	Sq. Ft.	29,300
Reinforcing Steel	Lb.	9,200
Pavement Marking (Painted)	L. Ft.	13,800
Pavement Marking (Epoxy)	L. Ft.	17,500
Reconstruct Guardrail	L. Ft.	3,500
Reconstruct Thrie-Beam Guardrail Transition System	Each	32
Provide On-The-Job Training	Hour	500
Cement Treated Slurry	Cu. Yd.	210
Pressure Grouting	Cu. Yd.	70
Contractor Quality Control	L. Sum	1
Construction Surveying and Layout	L. Sum	1
Ground-In Rumble Strip (12 Inch)	L. Ft.	7,900

The time allowed for the completion of the work included in this project will be 270 working days.

The Arizona Department of Transportation hereby notifies all bidders that pursuant to this advertisement for bids, Disadvantaged Business Enterprises will be afforded full opportunity to submit bids in response to this solicitation and will not be discriminated against on the grounds of race, color, sex, or national origin in consideration for an award.

The minimum contract-specified goal for participation by Disadvantaged Business Enterprises in the work, as a percentage of the total amount bid, shall be 5.26 percent.

Project plans, special provisions, and proposal pamphlets may be purchased from Contracts and Specifications Section, 1651 W. Jackson, Room 121F, Phoenix, AZ 85007-3217, (602) 712-7221. Plans and bidding documents should be available for sale to bidders within one week following the advertisement for bids. The cost is \$36.00, payable at time of order by cash, check or money order. Please indicate whether a bid proposal package or a subcontractor/supplier set is desired. An additional fee of \$5.00 will be charged for each set of Special Provisions requested which is not accompanied by the purchase of a related set of project plans. Checks should be made payable to the Arizona Department of Transportation. No refund will be made for plans and specifications returned. We cannot guarantee mail delivery.

This project is eligible for electronic bidding.

No contracting firm will be issued a proposal pamphlet until it has become prequalified. The Application for Contractor Prequalification shall be filed at least 15 calendar days prior to the bid opening date. The Application may be obtained from Contracts and Specifications Section.

No award will be made to any contractor who is not a duly licensed contractor in accordance with Arizona Revised Statutes 32-1101 through 32-1170.03.

All labor employed on this project shall be paid in accordance with the minimum wage rates shown in the General Wage Decision. These rates have been determined in accordance with the requirements of the law and issued by the Secretary of Labor for this project. The wage scale is on file in Contracts and Specifications Section and copies may be obtained at all reasonable times.

A proposal guaranty in the form of either a certified or a cashier's check made payable to the State Treasurer of Arizona for not less than ten percent of the amount of the bid or in the form of a surety (bid) bond for ten percent of the amount of the bid shall accompany the proposal.

Surety (bid) bonds will be accepted only on the form provided by the Department and only from corporate sureties authorized to do business in Arizona.

Proposal pamphlets shall be submitted only in the envelope provided by the Department to:

Arizona Department of Transportation Intermodal Transportation Division Contracts and Specifications Section 1651 West Jackson Street, Room 121F Phoenix, Arizona 85007-3217

Sealed bids will be received until the hour indicated and then publicly opened and read. No bids will be received after the time specified.

C&S Technical Leader Iqbal Hossain (602) 712-7471 Construction Supervisor: Tom Goodman (928) 468-5063

> STEVE HULL, Engineer-Manager Contracts & Specifications Section

I.H.: 260 GI 267 H863701C Advertised on 6/28/13

Printed: 09/03/2013

Page 1 of 1

# ARIZONA DEPARTMENT OF TRANSPORTATION INTERMODAL TRANSPORTATION DIVISION CONTRACTS AND SPECIFICATIONS SECTION

# **BID RESULTS**

### Completion Date:

260 Working Days

The proposed Construct Landscape and Irrigation project is located in Maricopa County, within the City of Surprise on State Route 303L. The proposed work begins approximately one half mile north of Waddell Road, MP 114.72. The proposed work consists of constructing landscaping, irrigation, landform graphics, seeding, granite mulch and other related items of work.

Engineer Specialist: Shah Rimpal Prequalification Required, Bid Opening Date: 08/16/2013,

	Project No.	Highway Termini	Location	_
303 MA	303 MA 112 H833101C 303-A-NFA	SR 303L	SR 303 PEORIA AVE - WADDELL RD Phoenix District 45112	2
Rank	Bid Amount	Contractor Name	Address of Contractor	
	\$2,140,709.00	DEPARTMENT		
<b>~</b>	\$2,178,701.75	M. ANDERSON CONSTRUCTION, CORP.	4650 N KAIN AVENUE TUCSON, AZ 85705	
7	\$2,295,027.00	VALLEY CREST LANDSCAPE DEVELOPMENT, INC.	VALLEY CREST LANDSCAPE DEVELOPMENT, INC. 24151 VENTURN BOULEVARD CALABASAS, CA 91302	
က	\$2,319,218.00	UNDERWOOD BROS., INC. DBA AAA LANDSCAPE	3747 E. SOUTHERN AVENUE PHOENIX, AZ 85040	
4	\$2,519,870.60	HAYDON BUILDING CORP	4640 E. COTTON GIN LOOP PHOENIX, AZ 85040	

Apparent Low Bidder is 1.8% Over Department Estimate (Difference = \$37,992.75)

3104 E. CAMELBACK RD #507 PHOENIX, AZ 85016

RECON INC.

\$2,693,580.72

2

### **ADVERTISEMENT FOR BIDS**

BID OPENING: FRIDAY, AUGUST 16, 2013 AT 11:00 A.M. (M.S.T.)

TRACS NO 303 MA 112 H833101C

PROJ NO 303-A-NFA TERMINI SR 303L

LOCATION PEORIA AVENUE – WADDELL ROAD

ROUTE NO. MILEPOST DISTRICT ITEM NO. SR 303L 112.67 PHOENIX 45112

The amount programmed for this contract is \$2,500,000. The location and description of the proposed work and the representative items and approximate quantities are as follows:

The proposed Construct Landscape and Irrigation project is located in Maricopa County, within the City of Surprise on State Route 303L. The proposed work begins approximately one half mile north of Peoria Avenue, MP 112.67 and continues north to approximately one half mile north of Waddell Road, MP 114.72. The proposed work consists of constructing landscaping, irrigation, landform graphics, seeding, granite mulch and other related items of work.

REPRESENTATIVE ITEMS	UNIT	QUANTITY
AGGREGATE BASE, CLASS 2 PIPE (SLEEVES) (3" AND 12") GRANITE MULCH (1 1/4" MINUS) (GOLD)	CU.YD. L.FT. SQ.YD.	•
GRANITE MULCH (3/4" SCREENED) (GOLD) ROCK MULCH (GRADATION C MODIFIED) SEEDING (CLASS II)	SQ.YD. CU.YD. ACRE	14,407 791 5
TREE (FIVE AND 15 GALLON) TREE (PALM)	EACH EACH	695 24
SHRUB (ONE AND FIVE GALLON) CACTUS (FIVE GALLON) EMITTER (ASSEMBLY)	EACH EACH EACH	4,090 463 3,105
COMPUTÈRIZED CONTROL SYSTEM CONTROL VALVE (REMOTE) (ELECTRIC) (1')	EACH EACH	2 68
PIPE (PVC) (VARIOUS TYPES AND SIZES) EROSION CONTROL (WATTLES) (9" AND 12") MISCELLANEOUS WORK (IRRIGATION MOISTURE SENSOR)	L.FT. L.FT. EACH	115,402 1,500 24
LANDSCAPE ESTABLISHMENT MISCELLANEOUS WORK (IRRIGATION STATION ENCLOSURE MISCELLANEOUS WORK (LANDFORM GRAPHICS)	L.SUM EACH EACH	1 2 8
CONSTRUCTION SURVEYING AND LAYOUT	L.SUM	1

The time allowed for the completion of the work included in the Construction Phase of the contract will be 260 working days.

The time allowed for the completion of the work included in the Landscape Establishment Phase of the contract will be 365 calendar days.

The Arizona Department of Transportation hereby notifies all bidders that pursuant to this advertisement for bids, Disadvantaged Business Enterprises will be afforded full opportunity to submit bids in response to this solicitation and will not be discriminated against on the grounds of race, color, sex, or national origin in consideration for an award.

Project plans, special provisions, and proposal pamphlets may be purchased from Contracts and Specifications Section, 1651 W. Jackson, Room 121F, Phoenix, AZ 85007-3217, (602) 712-7221. Plans and bidding documents should be available for sale to bidders within one week following the advertisement for bids. The cost is \$64.00 payable at time of order by cash, check or money order. Please indicate whether a bid proposal package or a subcontractor/supplier set is desired. An additional fee of \$5.00 will be charged for each set of Special Provisions requested which is not accompanied by the purchase of a related set of project plans. Checks should be made payable to the Arizona Department of Transportation. No refund will be made for plans and specifications returned. We cannot guarantee mail delivery.

This project is eligible for electronic bidding.

No contracting firm will be issued a proposal pamphlet until it has become prequalified. The Application for Contractor Prequalification shall be filed at least 15 calendar days prior to the bid opening date. The Application may be obtained from Contracts and Specifications Section.

No proposal will be accepted from any contractor who is not a duly licensed contractor in accordance with Arizona Revised Statutes 32-1101 through 32-1170.03.

A proposal guaranty in the form of either a certified or a cashier's check made payable to the State Treasurer of Arizona for not less than ten percent of the amount of the bid or in the form of a surety (bid) bond for ten percent of the amount of the bid shall accompany the proposal.

Surety (bid) bonds will be accepted only on the form provided by the Department and only from corporate sureties authorized to do business in Arizona.

Proposal pamphlets shall be submitted only in the envelope provided by the Department to:

Arizona Department of Transportation Intermodal Transportation Division Contracts and Specifications Section 1651 West Jackson Street, Room 121F Phoenix, Arizona 85007-3217

Sealed bids will be received until the hour indicated and then publicly opened and read. No bids will be received after the time specified.

Engineering Specialist: Rimpal Shah (602) 712-8377 Construction Supervisor: Kirk Kiser (602) 712-3780

> STEVE HULL, Engineer-Manager Contracts & Specifications Section

303 MA 112 H833101C 303-A-NFA June 17, 2013

## ARIZONA DEPARTMENT OF TRANSPORTATION CONTRACTS AND SPECIFICATIONS SECTION INTERMODAL TRANSPORTATION DIVISION

# **BID RESULTS**

### Completion Date:

120 Working Days

The proposed pavement rehabilitation and pedestrian hybrid beacon projects are located in Pinal County on State Route 387 beginning at the SR 84/SR287 junction, and extending east to the Santa Cruz Wash Bridge in Casa Grande. The proposed work consists of milling existing asphalt, paving, handicap ramps, retro fitting detectable warning strips, pedestrian hybrid beacon, pavement markings and other related work.

	- Pig	Bid Opening Date: 08/02/2013, Prequalification Required, Engineer Specialist: Howard Sara	Engineer Specialist : Howard Sara	
	Project No.	Highway Termini	Location	ltem
387 PN	387 PN 000 H810901C 387-A-(201)T	CASA GRANDE-I-10-COOLIDGE HWY, SR 387	JCT SR 84/SR 287 - SANTA CRUZ Tucson District	13913
387 PN	387 PN 001 H855501C 387-A-(202)T	CASA GRANDE - I-10 - COOLIDGE HWY	SR 387 AT SAN CARLOS TRAIL Tucson District	34413
Rank	Bid Amount	Contractor Name	Address of Contractor	

Printed: 09/03/2013

Address of Contractor	115 S. 48TH ST TEMPF A7 85281
Contractor Name	ENE CONSTRUCTION INC.
Bid Amount	\$2 101 167 00
Rank	۷

Apparent Low Bidder is 5.0% Over Department Estimate (Difference = \$88,637.05)

### ADVERTISEMENT FOR BIDS

BID OPENING: Friday, August 2, 2013, AT 11:00 A.M. (M.S.T.)

TRACS NO 387 PN 000 H8109 01C PROJ NO STP-387-A(200)T

TERMINI CASA GRANDE – I-10 – COOLIDGE HWY, SR 387

LOCATION Jct SR 84/SR 287 – Santa Cruz Wash Bridge

TRACS NO 387 PN 001 H8555 01C

PROJ NO STP-387-A(202)T

TERMINI CASA GRANDE – I-10 – COOLIDGE HWY, SR 387

LOCATION SR 387 – San Carlos Trail School Crosswalk

 ROUTE NO.
 MILEPOST
 DISTRICT
 ITEM NO.

 SR 387
 0 to 2.59
 Tucson
 13913

 SR 387
 1
 Tucson
 34413

The amount programmed for this contract is \$2,313,000. The location and description of the proposed work and the representative items and approximate quantities are as follows:

The proposed pavement rehabilitation and pedestrian hybrid beacon projects are located in Pinal County on State Route 387 beginning at the SR 84/SR287 junction, and extending east to the Santa Cruz Wash Bridge in Casa Grande. The proposed work consists of milling existing asphalt, paving, handicap ramps, retro fitting detectable warning strips, pedestrian hybrid beacon, pavement markings and other related work.

REPRESENTATIVE ITEMS	UNIT	QUANTITY
Remove Bituminous Pavement (Milling)	SY	92,000
Asphalt Binder (PG 76-16)	TN	820
AC (3/4" Mix)(End Product)(Special Mix)	TN	16,300
Loop Detector For Traffic Signal	EA	31
Contractor Quality Control	LS	1
Construction Survey and Layout	LS	1

The time allowed for the completion of the work included in this project will be 120 working days.

The Arizona Department of Transportation hereby notifies all bidders that pursuant to this advertisement for bids, Disadvantaged Business Enterprises will be afforded full opportunity to submit bids in response to this solicitation and will not be discriminated against on the grounds of race, color, sex, or national origin in consideration for an award.

The minimum contract-specified goal for participation by Disadvantaged Business Enterprises in the work, as a percentage of the total amount bid, shall be 2.53.

Project plans, special provisions, and proposal pamphlets may be purchased from Contracts and Specifications Section, 1651 W. Jackson, Room 121F, Phoenix, AZ 85007-3217, (602) 712-7221. Plans and bidding documents should be available for sale to bidders within one week following the advertisement for bids. The cost is \$56, payable at time of order by cash, check or money order. Please indicate whether a bid proposal package or a subcontractor/supplier set is desired. An additional fee of \$5 will be charged for each set of

Special Provisions requested which is not accompanied by the purchase of a related set of project plans. Checks should be made payable to the Arizona Department of Transportation. No refund will be made for plans and specifications returned. We cannot guarantee mail delivery.

This project is eligible for electronic bidding.

No contracting firm will be issued a proposal pamphlet until it has become prequalified. The Application for Contractor Prequalification shall be filed at least 15 calendar days prior to the bid opening date. The Application may be obtained from Contracts and Specifications Section.

No award will be made to any contractor who is not a duly licensed contractor in accordance with Arizona Revised Statutes 32-1101 through 32-1170.03.

All labor employed on this project shall be paid in accordance with the minimum wage rates shown in the General Wage Decision. These rates have been determined in accordance with the requirements of the law and issued by the Secretary of Labor for this project. The wage scale is on file in Contracts and Specifications Section and copies may be obtained at all reasonable times.

A proposal guaranty in the form of either a certified or a cashier's check made payable to the State Treasurer of Arizona for not less than ten percent of the amount of the bid or in the form of a surety (bid) bond for ten percent of the amount of the bid shall accompany the proposal.

Surety (bid) bonds will be accepted only on the form provided by the Department and only from corporate sureties authorized to do business in Arizona.

Proposal pamphlets shall be submitted only in the envelope provided by the Department to:

Arizona Department of Transportation Intermodal Transportation Division Contracts and Specifications Section 1651 West Jackson Street, Room 121F Phoenix, Arizona 85007-3217

Sealed bids will be received until the hour indicated and then publicly opened and read. No bids will be received after the time specified.

Engineering Specialist: Sara Howard (602) 712-6834 Construction Supervisor: Adam Carreon (520) 826-2501

> STEVE HULL Engineer-Manager Contracts & Specifications Section

387 PN 000 H8109 01C 387 PN 001 H8555 01C 6/25/2013 Page 1 of 1

# ARIZONA DEPARTMENT OF TRANSPORTATION INTERMODAL TRANSPORTATION DIVISION

# **BID RESULTS**

CONTRACTS AND SPECIFICATIONS SECTION

### Completion Date:

200 Working Days

The proposed project is located on: I-10 at MP 195.6 in Pinal County, I-17 at MP 264.7 in Yavapai County, SR 64 at MP 213.9 in Coconino County, SR 69 at MP 282.1 in Yavapai County, SR 77 at MP 387.5 and SR 87 at MP 339.9 in Navajo County, and SR 95 at MP 143.0 in La Paz County. The proposed work consists of furnishing and installing support structures and foundations for Department furnished DMS signs, installing Department furnished DMS controller cabinets, and other related items.

Engineer Specialist: Mowery-Racz Thomas Prequalification Required, Bid Opening Date: 08/16/2013,

	Project No.	Highway Termini	Location
MS 666	999 SW 000 H858901C STP-999-A(387)T	I-10, I-17, SR-64, SR-69, SR-77, SR-87, SR-95	VARIOUS LOCATIONS - STATEWIDE Phoenix District 22413
Rank	Bid Amount	Contractor Name	Address of Contractor
-	\$1,209,742.42	C S CONSTRUCTION, INC.	22023 N 20TH AVE SUITE A PHOENIX, AZ 85027
7	\$1,249,000.00	ROADWAY ELECTRIC, LLC	2035 W. MOUNTAIN VIEW ROAD PHOENIX, AZ 85021
	\$1,313,543.48	DEPARTMENT	
ო	\$1,340,983.18	G.U.Y. CONSTRUCTION, L.L.C.	1050 N. FAIRWAY DR SUITE H-111 AVONDALE, AZ 85323
4	\$1,515,672.96	CONTRACTORS WEST, INC.	1830 W. BROADWAY RD. MESA, AZ 85202

Apparent Low Bidder is 7.9% Under Department Estimate (Difference = (\$103,801.06))

4722 N. 24TH STREET, SUITE #250 PHOENIX,, AZ 85016-4852

GANNETT FLEMING PROJECT DEVELOPMENT CORPORATION

\$1,595,139.47

S

### **ADVERTISEMENT FOR BIDS**

BID OPENING: Friday, August 16, 2013, AT 11:00 A.M. (M.S.T.)

TRACS No.: 999 SW 000 H858901C

Project No.: STP-999-A(387)T

Termini: I-10, I-17, SR 64, SR 69, SR 77, SR 87, SR 95

Location: Various Locations - Statewide

ROUTE No. MILEPOST DISTRICT ITEM No. 999 n/a Various 22413

The amount programmed for this contract is \$ 2,587,000. The location and description of the proposed work and the representative items and approximate quantities are as follows:

The proposed project is located on: I-10 at MP 195.6 in Pinal County, I-17 at MP 264.7 in Yavapai County, SR 64 at MP 213.9 in Coconino County, SR 69 at MP 282.1 in Yavapai County, SR 77 at MP 387.5 and SR 87 at MP 339.9 in Navajo County, and SR 95 at MP 143.0 in La Paz County. The proposed work consists of furnishing and installing support structures and foundations for Department furnished DMS signs, installing Department furnished DMS controller cabinets, and other related items.

REPRESENTATIVE ITEMS	UNIT	QUANTITY
Bridge Sign Structure (SD9.52, Type 3F & 4F)	Each	4
Sign Structure Foundation (SD9.20)	Each	8
2-Post Sign Structure with Foundations	Each	3
Variable Message Sign Assembly and Installation	Each	7
DMS Control Cabinet Foundation	Each	7
DPS Flagging Services	Hour	88
Type A, Sand Barrel Crash Cushion	Each.	1
Elec. Conduit (Trench) (Var. Size & Config.)	L.Ft.	1,950
Conductors (Various Gauges)	L.Ft.	4,805
Install ADOT Furnished 450 MHz Data Transceiver Sys.	Each	7
Type II Load Center Cabinet	Each	7
Guard Rail	L.Ft.	951
Asphaltic Concrete for Guard Rail & End Pads	Ton	104
Provide Electrical Service	L.Sum	1
Asphalt Maintenance Pads	Each	3
Surveying and Layout	L.Sum	1

One DMS site on State Route 95 is located within the Colorado River Indian Reservation, which may subject the contractor to the laws and regulations of the Colorado River Indian Tribes (CRIT) and its TERO office. Contractors are advised to make themselves aware of any taxes, fees or any conditions that may be imposed by the Colorado River Indian Tribes on work performed on the Reservation.

The time allowed for the completion of the work included in this project will be 200 working days.

The Arizona Department of Transportation hereby notifies all bidders that pursuant to this advertisement for bids, Disadvantaged Business Enterprises will be afforded full opportunity to submit bids in response to this solicitation and will not be discriminated against on the grounds of race, color, sex, or national origin in consideration for an award.

The minimum contract-specified goal for participation by Disadvantaged Business Enterprises in the work, as a percentage of the total amount bid, shall be 7.04 percent.

Project plans, special provisions, and proposal pamphlets may be purchased from Contracts and Specifications Section, 1651 W. Jackson, Room 121F, Phoenix, AZ 85007-3217, (602) 712-7221. Plans and bidding documents should be available for sale to bidders within one week following the advertisement for bids. The cost is \$31.00, payable at time of order by cash, check or money order. Please indicate whether a bid proposal package or a subcontractor/supplier set is desired. An additional fee of \$5.00 will be charged for each set of Special Provisions requested which is not accompanied by the purchase of a related set of project plans. Checks should be made payable to the Arizona Department of Transportation. No refund will be made for plans and specifications returned. We cannot guarantee mail delivery.

This project is eligible for electronic bidding.

No contracting firm will be issued a proposal pamphlet until it has become prequalified. The Application for Contractor Prequalification shall be filed at least 15 calendar days prior to the bid opening date. The Application may be obtained from Contracts and Specifications Section.

No award will be made to any contractor who is not a duly licensed contractor in accordance with Arizona Revised Statutes 32-1101 through 32-1170.03.

All labor employed on this project shall be paid in accordance with the minimum wage rates shown in the General Wage Decision. These rates have been determined in accordance with the requirements of the law and issued by the Secretary of Labor for this project. The wage scale is on file in Contracts and Specifications Section and copies may be obtained at all reasonable times.

A proposal guaranty in the form of either a certified or a cashier's check made payable to the State Treasurer of Arizona for not less than ten percent of the amount of the bid or in the form of a surety (bid) bond for ten percent of the amount of the bid shall accompany the proposal.

Surety (bid) bonds will be accepted only on the form provided by the Department and only from corporate sureties authorized to do business in Arizona.

Proposal pamphlets shall be submitted only in the envelope provided by the Department to:

Arizona Department of Transportation Intermodal Transportation Division Contracts and Specifications Section 1651 West Jackson Street, Room 121F Phoenix, Arizona 85007-3217

Sealed bids will be received until the hour indicated and then publicly opened and read. No bids will be received after the time specified.

Engineering Specialist: Tom Mowery-Racz (602) 712-6741 Construction Supervisor: Girgis Girgis (602) 712-6813

> STEVE HULL, Engineer-Manager Contracts & Specifications Section

999 SW 000 H858901C STP-999-A(387)T June 19, 2013; SH:TM-R

## ARIZONA DEPARTMENT OF TRANSPORTATION CONTRACTS AND SPECIFICATIONS SECTION INTERMODAL TRANSPORTATION DIVISION

# **BID RESULTS**

### Completion Date:

90 Working Days

The proposed project is located in Maricopa County on the embankments between I-17 and Durango Street, beginning at MP 197.87 and continuing to MP 198.37. The proposed work includes regrading the embankment slopes between southbound I-17 and Durango Street, and between northbound I-17 and the exit ramp for 19th Avenue. Additional work includes installation of slope protection, including wire-tied riprap and decomposed granite; construction of catch basins; removal of trees and CMP planters; removal and replacement of irrigation systems, planting of new trees, and other related work.

Engineer Specialist: Susan Webber Prequalification Required, Bid Opening Date: 08/16/2013,

	Project No.	Highway Termini	Location
017 MA	017 MA 198 H865401C IM-017A(233)T	PHOENIX - CORDES JUNCTION HWY (I-17)	PHOENIX DURANGO CURVE Phoenix District 79513
Rank	Bid Amount	Contractor Name	Address of Contractor
	\$571,930.00	DEPARTMENT	
~	\$642,669.00	INTERMOUNTAIN WEST CIVIL CONSTRUCTORS, INC.	2020 S. MCCLINTOCK DRIVE SUITE #100 TEMPE, AZ 85282
7	\$707,205.20	MCDONALD BROS. CONSTRUCTION, INC.	1535 S. QUARTER HORSE LANE CAMP VERDE, AZ 86322
က	\$758,085.29	BUESING CORP.	3045 SOUTH 7TH STREET PHOENIX, AZ 85040
4	\$813,407.55	AJP ELECTRIC, INC.	11250 N. CAVE CREEK RD. PHOENIX, AZ 85020

Apparent Low Bidder is 12.4% Over Department Estimate (Difference = \$70,739.00)

810 E WESTERN AVE AVONDALE, AZ 85323

STANDARD CONSTRUCTION COMPANY, INC.

2

\$1,126,174.55

### **ADVERTISEMENT FOR BIDS**

BID OPENING: FRIDAY, AUGUST 16, 2013, AT 11:00 A.M. (M.S.T.)

TRACS NO 017 MA 198 H8654 01C

PROJ NO IM-017-A(233)T

TERMINI PHOENIX – CORDES JUNCTION HWY (I-17)

LOCATION PHOENIX DURANGO CURVE

ROUTE NO. MILEPOST DISTRICT ITEM NO. 1-17 197.87 to 198.37 PHOENIX 79513

The amount programmed for this contract is \$720,000. The location and description of the proposed work and the representative items and approximate quantities are as follows:

The proposed project is located in Maricopa County on the embankments between I-17 and Durango Street, beginning at MP 197.87 and continuing to MP 198.37. The proposed work includes regrading the embankment slopes between southbound I-17 and Durango Street, and between northbound I-17 and the exit ramp for 19<sup>th</sup> Avenue. Additional work includes installation of slope protection, including wire-tied riprap and decomposed granite; construction of catch basins; removal of trees and CMP planters; removal and replacement of irrigation systems, planting of new trees, and other related work.

REPRESENTATIVE ITEMS	UNIT	QUANTIT
		Υ
Removal of Trees	Each	38
Remove (Corrugated Metal Pipe Planters)	Each	43
Drainage Excavation	Cu. Yd.	2,532
Borrow (In Place)	Cu. Yd.	3,226
Portland Cement Concrete (C-22.10 Utility Line Slab)	Sq. Yd.	33
Storm Drain Pipe (18")	L. Ft.	22
Concrete Catch Basin	Each	3
Truck Mounted Attenuator	Each-Day	4
Changeable Message Board (Contractor Furnished)	Each-Day	30
Electrical Conduit (1 1/2" and 2") (PVC)	L. Ft.	506
Pull Box (No. 5)	Each	2
Conductor (No. 8 and No. 6)	L. Ft.	2,192
Granite Mulch (1 1/4" Minus)	Sq. Yd.	20,628
Rock Mulch (1" to 4" Angular)	Sq. Yd.	4,629
Tree (24") ("Blue Palo Verde and Ironwood)	Each	27
Pipe (PVC) (3/4" and 1") (SDR 21) (Class 200)	L. Ft.	575
Pipe (PVC) (1" and 2") (Schedule 40)	L. Ft.	1,321
Riprap (Dumped and Wire-Tied)	Cu. Yd.	1,587
Contractor Quality Control	L. Sum	1
Construction Surveying and Layout	L. Sum	1

The time allowed for the completion of the work included in the Construction Phase of the contract will be 90 working days.

The time allowed for the completion of the work included in the Landscape Establishment Phase of the contract will be 365 calendar days.

The Arizona Department of Transportation hereby notifies all bidders that pursuant to this advertisement for bids, Disadvantaged Business Enterprises will be afforded full opportunity to submit bids in response to this solicitation and will not be discriminated against on the grounds of race, color, sex, or national origin in consideration for an award.

The minimum contract-specified goal for participation by Disadvantaged Business Enterprises in the work, as a percentage of the total amount bid, shall be 4.93 percent.

Project plans, special provisions, and proposal pamphlets may be purchased from Contracts and Specifications Section, 1651 W. Jackson, Room 121F, Phoenix, AZ 85007-3217, (602) 712-7221. Plans and bidding documents should be available for sale to bidders within one week following the advertisement for bids. The cost is \$26, payable at time of order by cash, check or money order. Please indicate whether a bid proposal package or a subcontractor/supplier set is desired. An additional fee of \$5 will be charged for each set of Special Provisions requested which is not accompanied by the purchase of a related set of project plans. Checks should be made payable to the Arizona Department of Transportation. No refund will be made for plans and specifications returned. We cannot guarantee mail delivery.

This project is eligible for electronic bidding.

No contracting firm will be issued a proposal pamphlet until it has become prequalified. The Application for Contractor Prequalification shall be filed at least 15 calendar days prior to the bid opening date. The Application may be obtained from Contracts and Specifications Section.

No award will be made to any contractor who is not a duly licensed contractor in accordance with Arizona Revised Statutes 32-1101 through 32-1170.03.

All labor employed on this project shall be paid in accordance with the minimum wage rates shown in the General Wage Decision. These rates have been determined in accordance with the requirements of the law and issued by the Secretary of Labor for this project. The wage scale is on file in Contracts and Specifications Section and copies may be obtained at all reasonable times.

A proposal guaranty in the form of either a certified or a cashier's check made payable to the State Treasurer of Arizona for not less than ten percent of the amount of the bid or in the form of a surety (bid) bond for ten percent of the amount of the bid shall accompany the proposal.

Surety (bid) bonds will be accepted only on the form provided by the Department and only from corporate sureties authorized to do business in Arizona.

Proposal pamphlets shall be submitted only in the envelope provided by the Department to:

Arizona Department of Transportation Intermodal Transportation Division Contracts and Specifications Section 1651 West Jackson Street, Room 121F Phoenix, Arizona 85007-3217

Sealed bids will be received until the hour indicated and then publicly opened and read. No bids will be received after the time specified.

Engineering Specialist: Susan Webber (602) 712-6879 Construction Supervisor: John Halvarson (602) 769-5580

> STEVE HULL, Engineer-Manager Contracts & Specifications Section

H8654 01C IM-017-A(233)T 6/27/13 SW: H8654 01C

Printed: 09/03/2013

# ARIZONA DEPARTMENT OF TRANSPORTATION INTERMODAL TRANSPORTATION DIVISION CONTRACTS AND SPECIFICATIONS SECTION

## **BID RESULTS**

### Completion Date:

365 Calendar Days

The proposed project is located in Maricopa County on I-17 and SR 303L within the City of Phoenix. The project limits along I-17 begin at SR 101L (MP 215) and extend north to Anthem Way (MP 229) and the project limits along SR 303L begin at I-17 and extend west 2 miles to 51st Avenue. The proposed work includes installation of conduit and fiber optic cables for closed circuit television cameras, overhead sign structures with dynamic message signs, loop detectors, ramp meter installations, and other related items.

Engineer Specialist: Mowery-Racz Thomas Prequalification Required, Bid Opening Date: 08/23/2013,

	Project No.	Highway Termini	Location
017 MA	017 MA 215 H844501C CM-017A(230)T	PHOENIX-CORDES JCT. HWY. (I-17) AND SR-303L	I-17,SR-101L TO ANTHEM WAY & S Phoenix District 45313
Rank	Bid Amount	Contractor Name	Address of Contractor
	\$4,264,152.96	DEPARTMENT	
~	\$5,139,065.40	GANNETT FLEMING PROJECT DEVELOPMENT CORPORATION	4722 N. 24TH STREET, SUITE #250 PHOENIX,, AZ 85016-4852
7	\$6,123,128.60	ROADWAY ELECTRIC, LLC	2035 W. MOUNTAIN VIEW ROAD PHOENIX, AZ 85021
က	\$6,241,117.00	C S CONSTRUCTION, INC.	22023 N 20TH AVE SUITE A PHOENIX, AZ 85027
4	\$6,776,821.06	CONTRACTORS WEST, INC.	1830 W. BROADWAY RD. MESA, AZ 85202
5	\$7,683,642.00	G.U.Y. CONSTRUCTION, L.L.C.	1050 N. FAIRWAY DR SUITE H-111 AVONDALE, AZ 85323

### **ADVERTISEMENT FOR BIDS**

BID OPENING: Friday, August 23, 2013 at 11:00 A.M. (M.S.T.)

TRACS No.: 017 MA 215 H844501C

Project No.: CM-017-A(230)T

Termini: Phoenix-Cordes Jct. Hwy. I-17 and SR-303L

Location: I-17, SR-101L to Anthem Way and SR-303L, I-17 to 51<sup>st</sup> AVE.

ROUTE NO. MILEPOST DISTRICT ITEM NO. I-17 & SR-303L 215 to 229 & 137 to 139. Phoenix 45313

The amount programmed for this contract is \$ 7,700,000. The location and description of the proposed work and the representative items and approximate quantities are as follows:

The proposed project is located in Maricopa County on I-17 and SR 303L within the City of Phoenix. The project limits along I-17 begin at SR 101L (MP 215) and extend north to Anthem Way (MP 229) and the project limits along SR 303L begin at I-17 and extend west 2 miles to 51<sup>st</sup> Avenue. The proposed work includes installation of conduit and fiber optic cables for closed circuit television cameras, overhead sign structures with dynamic message signs, loop detectors, ramp meter installations, and other related items.

REPRESENTATIVE ITEMS	UNIT	QUANTITY
Removal of Loop Lead-In Cables	L.Ft.	21,750
Bridge Sign Structure (SD9.52, Type 4F)	Each	6
Sign Structure Foundation (SD9.20, Shoulder & Median)	Each	12
Variable Message Sign Assembly and Installation	Each	7
Install DMS Catwalk and Supports	Each	1
Flagging Services (DPS)	Hour	960
Thermoplastic Pavement Marking	L.Ft.	48
Pole (55 Foot CCTV)	Each	15
Elec. Conduit (Trench & Dir. Drill) (Var. Size & Config.)	L.Ft.	75,000
1" Cable Innerduct	L.Ft.	3,840
Pull Box (No. 7 and 9)	Each	111
Conductors (Various Gauges)	L.Ft.	12,850
Single Mode Fiber Optic Cable (12 & 144 Fiber)	L.Ft.	175,755
Fiber Optic Transceiver (Terminal Server)	Each	7
Gigabit Ethernet Switch	Each	52
Node 15 Equipment	L.Sum	1
Cabinet (Control Type 341A & 343, Load Cntr Type IV)	Each	46
Ramp Meter Assembly	Each	4
Transformer Cabinet Assembly (3 & 10 KVA)	Each	25
Loop Detector (6' X 6')	Each	60
CCTV Field Equipment	Each	15
Model 2070 Controller	Each	15
Model 204 Flasher Unit	Each	2
Model 200 Load Switch	Each	2
Decomposed Granite	L.SUM	1
Surveying and Layout	L.Sum	1
Provide On-the-Job Training	Hour	1,000

The time allowed for the completion of the work included in this project will be 365 calendar days.

The Arizona Department of Transportation hereby notifies all bidders that pursuant to this advertisement for bids, Disadvantaged Business Enterprises will be afforded full opportunity to submit bids in response to this solicitation and will not be discriminated against on the grounds of race, color, sex, or national origin in consideration for an award.

The minimum contract-specified goal for participation by Disadvantaged Business Enterprises in the work, as a percentage of the total amount bid, shall be 7.73 percent.

Project plans, special provisions, and proposal pamphlets may be purchased from Contracts and Specifications Section, 1651 W. Jackson, Room 121F, Phoenix, AZ 85007-3217, (602) 712-7221. Plans and bidding documents should be available for sale to bidders within one week following the advertisement for bids. The cost is \$148.00, payable at time of order by cash, check or money order. Please indicate whether a bid proposal package or a subcontractor/supplier set is desired. An additional fee of \$5.00 will be charged for each set of Special Provisions requested which is not accompanied by the purchase of a related set of project plans. Checks should be made payable to the Arizona Department of Transportation. No refund will be made for plans and specifications returned. We cannot guarantee mail delivery.

This project is eligible for electronic bidding.

No contracting firm will be issued a proposal pamphlet until it has become prequalified. The Application for Contractor Prequalification shall be filed at least 15 calendar days prior to the bid opening date. The Application may be obtained from Contracts and Specifications Section.

No award will be made to any contractor who is not a duly licensed contractor in accordance with Arizona Revised Statutes 32-1101 through 32-1170.03.

All labor employed on this project shall be paid in accordance with the minimum wage rates shown in the General Wage Decision. These rates have been determined in accordance with the requirements of the law and issued by the Secretary of Labor for this project. The wage scale is on file in Contracts and Specifications Section and copies may be obtained at all reasonable times.

A proposal guaranty in the form of either a certified or a cashier's check made payable to the State Treasurer of Arizona for not less than ten percent of the amount of the bid or in the form of a surety (bid) bond for ten percent of the amount of the bid shall accompany the proposal.

Surety (bid) bonds will be accepted only on the form provided by the Department and only from corporate sureties authorized to do business in Arizona.

Proposal pamphlets shall be submitted only in the envelope provided by the Department to:

Arizona Department of Transportation Intermodal Transportation Division Contracts and Specifications Section 1651 West Jackson Street, Room 121F Phoenix, Arizona 85007-3217

Sealed bids will be received until the hour indicated and then publicly opened and read. No bids will be received after the time specified.

Engineering Specialist: Tom Mowery-Racz (602) 712-6741 Construction Supervisor: Girgis Girgis (602) 712-6813

> STEVE HULL, Engineer-Manager Contracts & Specifications Section

017 MA 215 H844501C CM-017-A(230)T (June 24, 2013) Advertisement Date: June 26, 2013 SH:TM-R Page 1 of 1

# ARIZONA DEPARTMENT OF TRANSPORTATION INTERMODAL TRANSPORTATION DIVISION CONTRACTS AND SPECIFICATIONS SECTION

## **BID RESULTS**

### Completion Date:

90 Working Days

The proposed striping and signing projects are located in Maricopa and Pinal Counties in various locations. The work consists of upgrading striping in the Town of Buckeye, Queen Creek and City of Coolidge and upgrading signing in the City of El Mirage and other related work.

Engineer Specialist: Howard Sara Prequalification Required, Bid Opening Date: 08/23/2013,

Project No.	Highway Termini	Location	Item
0000 PN CLG SH49701C CLG-0-(202)T	CITY OF COOLIDGE	CITY OF COOLIDGE CITY STREET P Tucson District	LOCAL-FA
0000 PN QCR SH48701C QCR-0-(210)T	TOWN OF QUEEN CREEK	TOWN OF QUEEN CREEK - EMPIRE B Phoenix District	LOCAL-FA
0000 MA BKY SH48901C BKY-0-(206)T	TOWN OF BUCKEYE	TOWN OF BUCKEYE INTERSECTION L Phoenix District LOCAL-FA	LOCAL-FA
0000 MA ELM SH54801C ELM-0-(207)T	CITY OF EL MIRAGE	CITY OF ELMIRAGE, VARIOUS LOCAT Phoenix District LOCAL-FA	LOCAL-FA

Address of Contractor	11250 N. CAVE CREEK RD. PHOENIX, AZ 85020	820 N 17TH AVENUE PHOENIX, AZ 85007	22023 N 20TH AVE SUITE A PHOENIX, AZ 85027	
Contractor Name	AJP ELECTRIC, INC.	SUNLINE CONTRACTING, LLC	C S CONSTRUCTION, INC.	DEPARTMENT
Bid Amount	\$394,131.35	\$428,977.22	\$508,192.48	\$536,236.10
Rank	~	7	ო	

Apparent Low Bidder is 26.5% Under Department Estimate (Difference = (\$142,104.75))

### ADVERTISEMENT FOR BIDS

BID OPENING: Friday, August 23, 2013, AT 11:00 A.M. (M.S.T.)

TRACS NO 0000 PN QCR SH487 01C PROJ NO HSIP-QCR-0(210)T

TERMINI Town of Queen Creek

LOCATION Hunt Hwy at Empire Blvd from Power Rd to Signal Butte

TRACS NO 0000 MA BKY SH489 01C

PROJ NO HSIP-BKY-0(206)T TERMINI Town of Buckeye

LOCATION Old Watson and Southern Ave

TRACS NO 0000 PN CLG SH497 01C

PROJ NO HSIP-CLG-0(202)T
TERMINI City of Coolidge
LOCATION Various Locations

TRACS NO 0000 MA ELM SH548 01C

PROJ NO HSIP-ELM-0(207)T
TERMINI City of El Mirage
LOCATION Various Locations

ROUTE NO. MILEPOST DISTRICT ITEM NO. N/A N/A Tucson Local-FA

The amount programmed for this contract is \$643,500. The location and description of the proposed work and the representative items and approximate quantities are as follows:

The proposed striping and signing projects are located in Maricopa and Pinal Counties in various locations. The work consists of upgrading striping in the Town of Buckeye, Queen Creek and City of Coolidge and upgrading signing in the City of El Mirage and other related work.

REPRESENTATIVE ITEMS	UNIT	QUANTITY
Sign Panel (Street Name Signs)	SF	6,300
Pavement Marking Thermoplastic (0.090")	LF	642,430
Pavement Marker, Raised	EA	8,950
Sign Mounting Brackets	EA	1,400

The time allowed for the completion of the work included in this project will be 90 working days.

The Arizona Department of Transportation hereby notifies all bidders that pursuant to this advertisement for bids, Disadvantaged Business Enterprises will be afforded full opportunity to submit bids in response to this solicitation and will not be discriminated against on the grounds of race, color, sex, or national origin in consideration for an award.

The minimum contract-specified goal for participation by Disadvantaged Business Enterprises in the work, as a percentage of the total amount bid, shall be 2.54%.

Project plans, special provisions, and proposal pamphlets may be purchased from Contracts and Specifications Section, 1651 W. Jackson, Room 121F, Phoenix, AZ 85007-3217, (602) 712-7221. Plans and bidding documents should be available for sale to bidders within one week following the advertisement for bids. The cost is \$11, payable at time of order by cash, check or

money order. Please indicate whether a bid proposal package or a subcontractor/supplier set is desired. An additional fee of \$5 will be charged for each set of Special Provisions requested which is not accompanied by the purchase of a related set of project plans. Checks should be made payable to the Arizona Department of Transportation. No refund will be made for plans and specifications returned. We cannot guarantee mail delivery.

This project is eligible for electronic bidding.

No contracting firm will be issued a proposal pamphlet until it has become prequalified. The Application for Contractor Prequalification shall be filed at least 15 calendar days prior to the bid opening date. The Application may be obtained from Contracts and Specifications Section.

No award will be made to any contractor who is not a duly licensed contractor in accordance with Arizona Revised Statutes 32-1101 through 32-1170.03.

All labor employed on this project shall be paid in accordance with the minimum wage rates shown in the General Wage Decision. These rates have been determined in accordance with the requirements of the law and issued by the Secretary of Labor for this project. The wage scale is on file in Contracts and Specifications Section and copies may be obtained at all reasonable times.

A proposal guaranty in the form of either a certified or a cashier's check made payable to the State Treasurer of Arizona for not less than ten percent of the amount of the bid or in the form of a surety (bid) bond for ten percent of the amount of the bid shall accompany the proposal.

Surety (bid) bonds will be accepted only on the form provided by the Department and only from corporate sureties authorized to do business in Arizona.

Proposal pamphlets shall be submitted only in the envelope provided by the Department to:

Arizona Department of Transportation Intermodal Transportation Division Contracts and Specifications Section 1651 West Jackson Street, Room 121F Phoenix, Arizona 85007-3217

Sealed bids will be received until the hour indicated and then publicly opened and read. No bids will be received after the time specified.

Engineering Specialist: Sara Howard (602) 712-6834 Construction Supervisor: Adam Carreon (520) 826-2501

> STEVE HULL, Engineer-Manager Contracts & Specifications Section

0000 PN QCR SH487 01C 0000 MA BKY SH489 01C 0000 PN CLG SH497 01C 0000 MA ELM SH548 01C

6/27/2013

# ARIZONA DEPARTMENT OF TRANSPORTATION INTERMODAL TRANSPORTATION DIVISION CONTRACTS AND SPECIFICATIONS SECTION

## **BID RESULTS**

### Completion Date:

70 Working Days

The proposed work is located in Yavapai County, on SR 69, beginning at MP 281.05 and extending easterly to MP 292.12. The work consists of removing and installing traffic signal equipment at six traffic signal locations, maintaining traffic signals during construction, traffic control and other related work.

Engineer Specialist: Gutierrez Adrian Bid Opening Date: 08/16/2013, Prequalification Required,

	Project No.	Highway Termini	Location	E
069 YV 281 HX24201C 069-A-(210)T	T(0)	CORDES JCT PRESCOTT HIGHWAY. SR 69	SR 69, 281.05 TO 292.12 Prescott District 15813	313
Bid Amount		Contractor Name	Address of Contractor	
\$168,612.50		ROADWAY ELECTRIC, LLC	2035 W. MOUNTAIN VIEW ROAD PHOENIX, AZ 85021	
\$173,733.50		G.U.Y. CONSTRUCTION, L.L.C.	1050 N. FAIRWAY DR SUITE H-111 AVONDALE, AZ 85323	
\$173,942.00		C S CONSTRUCTION, INC.	22023 N 20TH AVE SUITE A PHOENIX, AZ 85027	
\$203,025.00		DEPARTMENT		
\$205,569.00		CONTRACTORS WEST, INC.	1830 W. BROADWAY RD. MESA, AZ 85202	

Apparent Low Bidder is 16.9% Under Department Estimate (Difference = (\$34,412.50))

11250 N. CAVE CREEK RD. PHOENIX, AZ 85020

AJP ELECTRIC, INC.

\$246,185.00

2

### **ADVERTISEMENT FOR BIDS**

BID OPENING: FRIDAY, AUGUST 16, 2013, AT 11:00 A.M. (M.S.T.)

TRACS NO 069 YV 281 HX24201C PROJ NO HSIP-069-A(210)T

TERMINI CORDES JCT – PRESCOTT HIGHWAY, SR 69

LOCATION Dewey Humboldt (MP 281.05) to Prescott Valley (MP 292.12)

ROUTE NO. MILEPOST DISTRICT ITEM NO. SR 69 281.05 to 292.12 PRESCOTT 15813

The amount programmed for this contract is \$248,000.00. The location and description of the proposed work and the representative items and approximate quantities are as follows:

The proposed work is located in Yavapai County, on SR 69, beginning at MP 281.05 and extending easterly to MP 292.12. The work consists of removing and installing traffic signal equipment at six traffic signal locations, maintaining traffic signals during construction, traffic control and other related work.

REPRESENTATIVE ITEMS	UNIT	QUANTITY
Remove Type R Pole	EA	2
Remove Mast Arm	EA	13
Remove Traffic Signal Face	EA	42
Remove Traffic Signal Assembly	EA	40
Pole, Type W	EA	2
Mast Arm (20' Thru 60')	EA	13
Traffic Signal Face (Type F & R)	EA	52
Traffic Signal Mounting Assembly (Type II, IV, V, VII)	Ea	51
Maintain Existing Traffic Signals	LSUM	1
Construction Surveying	LSUM	1

The time allowed for the completion of the work included in this project will be **70** working days.

The Arizona Department of Transportation hereby notifies all bidders that pursuant to this advertisement for bids, Disadvantaged Business Enterprises will be afforded full opportunity to submit bids in response to this solicitation and will not be discriminated against on the grounds of race, color, sex, or national origin in consideration for an award.

The minimum contract-specified goal for participation by Disadvantaged Business Enterprises in the work, as a percentage of the total amount bid, shall be 3.14.

Project plans, special provisions, and proposal pamphlets may be purchased from Contracts and Specifications Section, 1651 W. Jackson, Room 121F, Phoenix, AZ 85007-3217, (602) 712-7221. Plans and bidding documents should be available for sale to bidders within one week following the advertisement for bids. The cost is \$12.00, payable at time of order by cash, check or money order. Please indicate whether a bid proposal package or a subcontractor/supplier set is desired. An additional fee of \$5.00 will be charged for each set of Special Provisions requested which is not accompanied by the purchase of a related set of project plans. Checks should be made payable to the Arizona Department of Transportation. No refund will be made for plans and specifications returned. We cannot guarantee mail delivery.

This project is eligible for electronic bidding.

No contracting firm will be issued a proposal pamphlet until it has become prequalified. The Application for Contractor Prequalification shall be filed at least 15 calendar days prior to the bid opening date. The Application may be obtained from Contracts and Specifications Section.

No award will be made to any contractor who is not a duly licensed contractor in accordance with Arizona Revised Statutes 32-1101 through 32-1170.03.

All labor employed on this project shall be paid in accordance with the minimum wage rates shown in the General Wage Decision. These rates have been determined in accordance with the requirements of the law and issued by the Secretary of Labor for this project. The wage scale is on file in Contracts and Specifications Section and copies may be obtained at all reasonable times.

A proposal guaranty in the form of either a certified or a cashier's check made payable to the State Treasurer of Arizona for not less than ten percent of the amount of the bid or in the form of a surety (bid) bond for ten percent of the amount of the bid shall accompany the proposal.

Surety (bid) bonds will be accepted only on the form provided by the Department and only from corporate sureties authorized to do business in Arizona.

Proposal pamphlets shall be submitted only in the envelope provided by the Department to:

Arizona Department of Transportation Intermodal Transportation Division Contracts and Specifications Section 1651 West Jackson Street, Room 121F Phoenix, Arizona 85007-3217

Sealed bids will be received until the hour indicated and then publicly opened and read. No bids will be received after the time specified.

Engineering Specialist: Adrian C. Gutierrez (602) 712-8257 Construction Supervisor: Andrew Roth (928) 759-2426

> STEVE HULL, Engineer-Manager Contracts & Specifications Section

089 YV 281 HX24201C HSIP-069—A(210)T ADVERTISE, JUNE 24, 2013 SH:ACG:U:ADV4BID:

# ARIZONA DEPARTMENT OF TRANSPORTATION INTERMODAL TRANSPORTATION DIVISION CONTRACTS AND SPECIFICATIONS SECTION

## **BID RESULTS**

### Completion Date:

90 Calendar Days

The proposed project is located in Santa Cruz County on State Route 83 beginning at Milepost 11.9 and extending to Milepost 14. The work consists of pavement removal, furnishing and placing aggregate base and asphaltic concrete, drainage swale grading, pavement marking, and other related work.

Engineer Specialist: Ghorbani Mahmood Prequalification Required, Bid Opening Date: 08/02/2013,

Item	18413				
Location	N OF PARKER CANYON LK TO CANEL Tucson District	Address of Contractor	4115 E ILLINOIS ST TUCSON, AZ 85714		THE ASHTON COMPANY, INC. CONTRACTORS & 2727 S. COUNTRY CLUB ROAD TUCSON, AZ 85713 ENGINEERS
Highway Termini	PARKER CYN LAKE-MTN VIEW HWY (SR 83)	Contractor Name	GRANITE CONSTRUCTION COMPANY	DEPARTMENT	THE ASHTON COMPANY, INC. CONTRACTORS & ENGINEERS
Project No.	083 SC 011 H850101C 083-A-(205)T	Bid Amount	\$1,251,485.00	\$1,337,603.85	\$1,465,088.56
	083 SC 01	Rank	-		7

Apparent Low Bidder is 6.4% Under Department Estimate (Difference = (\$86,118.85))

1601 PASEO SAN LUIS - STE #202 SIERRA VISTA, AZ 85635

KE&G CONSTRUCTION, INC.

\$1,648,000.00

4

SOUTHERN ARIZONA PAVING & CONSTRUCTION, 4102 E ILLINOIS ST TUCSON, AZ 85714 CO.

\$1,514,021.00

က

### **ADVERTISEMENT FOR BIDS**

BID OPENING: FRIDAY, AUGUST 02, 2013 AT 11:00 A.M. (M.S.T.)

TRACS NO 083 SC 011 H850101C PROJ NO STP -083-A(205)T

TERMINI PARKER CYN LAKE – MTN VIEW HWY (SR 83) LOCATION NORTH PARKER CANYON LAKE TO CANELO

ROUTE NO. MILEPOST DISTRICT ITEM NO. SR 83 11.90 to 14.00 TUCSON 18413

The amount programmed for this contract is \$1,800,000. The location and description of the proposed work and the representative items and approximate quantities are as follows:

The proposed project is located in Santa Cruz County on State Route 83 beginning at Milepost 11.9 and extending to Milepost 14. The work consists of pavement removal, furnishing and placing aggregate base and asphaltic concrete, drainage swale grading, pavement marking, and other related work.

REPRESENTATIVE ITEMS	UNIT	QUANTITY
Clearing and Grubbing	Acre	2
Remove and Salvage Cattle Guard	Each	1
Remove Bituminous Pavement (Milling)	Sq. Yd.	36,508
Shoulder Build-up (Milled AC)	L. Ft.	23,096
Roadway Excavation	Cu.Yd.	117
Aggregate Base, Class 2	Cu.Yd.	3,982
Asphaltic Concrete (Miscellaneous Structural)	Ton	5,329
Separation Geotextile Fabric	Sq.Yd.	10,307
Permanent Pavement Marking (E. T. 0.090")(W & Y)	L. Ft.	64,262
Pavement Marker, Raised, Type D	Each	292
Permanent Pavement Marking (White and Yellow)	L. Ft.	34,530
Temporary Traffic Signals(Portable)	L.Sum	1
Cattle Guard ( 5 Unit)	Each	1
Force Account Work (Removal of Asbestos and L. B. P.)	L.Sum	1
Seeding (Class II )	Acre	2
Contractor Quality Control	L.Sum	1
Construction Surveying and Layout	L.Sum	1

The time allowed for the completion of the work included in this project will be 90 calendar days.

The Arizona Department of Transportation hereby notifies all bidders that pursuant to this advertisement for bids, Disadvantaged Business Enterprises will be afforded full opportunity to submit bids in response to this solicitation and will not be discriminated against on the grounds of race, color, sex, or national origin in consideration for an award.

The minimum contract-specified goal for participation by Disadvantaged Business Enterprises in the work, as a percentage of the total amount bid, shall be 2.83%.

Project plans, special provisions, and proposal pamphlets may be purchased from Contracts and Specifications Section, 1651 W. Jackson, Room 121F, Phoenix, AZ 85007-3217, (602) 712-7221. Plans and bidding documents should be available for sale to bidders within one week following the advertisement for bids. The cost is \$28.00 payable at time of order by cash, check or money order. Please indicate whether a bid proposal package or a subcontractor/supplier set is desired. An additional fee of \$5.00 will be charged for each set of Special Provisions requested which is not accompanied by the purchase of a related set of project plans. A Geotechnical Report is also available on compact disk for \$5.00. Checks should be made payable to the Arizona Department of Transportation. No refund will be made for plans and specifications returned. We cannot guarantee mail delivery.

This project is eligible for electronic bidding.

No contracting firm will be issued a proposal pamphlet until it has become prequalified. The Application for Contractor Prequalification shall be filed at least 15 calendar days prior to the bid opening date. The Application may be obtained from Contracts and Specifications Section.

No award will be made to any contractor who is not a duly licensed contractor in accordance with Arizona Revised Statutes 32-1101 through 32-1170.03.

All labor employed on this project shall be paid in accordance with the minimum wage rates shown in the General Wage Decision. These rates have been determined in accordance with the requirements of the law and issued by the Secretary of Labor for this project. The wage scale is on file in Contracts and Specifications Section and copies may be obtained at all reasonable times.

A proposal guaranty in the form of either a certified or a cashier's check made payable to the State Treasurer of Arizona for not less than ten percent of the amount of the bid or in the form of a surety (bid) bond for ten percent of the amount of the bid shall accompany the proposal.

Surety (bid) bonds will be accepted only on the form provided by the Department and only from corporate sureties authorized to do business in Arizona.

Proposal pamphlets shall be submitted only in the envelope provided by the Department to:

Arizona Department of Transportation Intermodal Transportation Division Contracts and Specifications Section 1651 West Jackson Street, Room 121F Phoenix, Arizona 85007-3217 Sealed bids will be received until the hour indicated and then publicly opened and read. No bids will be received after the time specified.

Engineering Specialist: Mahmood B. Ghorbani (602) 712-6093 Construction Supervisor: Jerry James (520) 388-4219

> STEVE HULL, Engineer-Manager Contracts & Specifications Section

083 SC 011 H8501 01C STP-083-A(205)T

Advertisement Date: 6/25/2013

# ARIZONA DEPARTMENT OF TRANSPORTATION INTERMODAL TRANSPORTATION DIVISION CONTRACTS AND SPECIFICATIONS SECTION

## **BID RESULTS**

### Completion Date:

40 Working Days

The proposed work is located in Yavapai County. The work includes the reconstruction of the Southwest corner of SR 89A and SR 260, at approximate SR 89A Milepost 355.20. The work consists of removal and replacement of Portland Cement Concrete Pavement, curb & gutter, sidewalk, relocation and replacement of existing traffic signals, signing, pavement markings, and other related work.

Engineer Specialist: Gutierrez Adrian Prequalification Required, Bid Opening Date: 08/02/2013,

	Project No.	Highway Termini	Location	Item
089A Y NHEB-,	089A YV 353 H830101C NHEB-A89A(208)T	PRESCOTT - FLAGSTAFF HIGHWAY, SR 89A	INTERSECTION AT SR 89A & SR 26 Prescott District	71213
Rank	Bid Amount	Contractor Name	Address of Contractor	
	\$127,077.60	DEPARTMENT		

	810 E WESTERN AVE AVONDALE, AZ 85323	1050 N. FAIRWAY DR SUITE H-111 AVONDALE, AZ 85323	425 INDUSTRIAL DRIVE CHINO VALLEY, AZ 86323	2801 S. 49TH AVENUE PHOENIX, AZ 85043	11250 N. CAVE CREEK RD. PHOENIX, AZ 85020
	STANDARD CONSTRUCTION COMPANY, INC.	G.U.Y. CONSTRUCTION, L.L.C.	VASTCO, INC.	COMBS CONSTRUCTION COMPANY, INC.	AJP ELECTRIC, INC.
00:10,1210	\$148,289.05	\$169,216.00	\$175,827.90	\$181,286.80	\$186,333.30
	7-	7	ო	4	ιΩ Page

Apparent Low Bidder is 16.7% Over Department Estimate (Difference = \$21,211.45)

### ADVERTISEMENT FOR BIDS

BID OPENING: FRIDAY, AUGUST 2, 2013, AT 11:00 A.M. (M.S.T.)

TRACS NO 89A YV 353 H830101C PROJ NO NH-EB-A89-A(208)T

TERMINI PRESCOTT – FLAGSTAFF HIGHWAY, SR 89A

LOCATION INTERSECTION AT SR 89A AT SR 260

ROUTE NO. MILEPOST DISTRICT ITEM NO. SR 89A 355.20 FLAGSTAFF 71213

The amount programmed for this contract is \$224,000.00. The location and description of the proposed work and the representative items and approximate quantities are as follows:

The proposed work is located in Yavapai County. The work includes the reconstruction of the Southwest corner of SR 89A and SR 260, at approximate SR 89A Milepost 355.20. The work consists of removal and replacement of Portland Cement Concrete Pavement, curb & gutter, sidewalk, relocation and replacement of existing traffic signals, signing, pavement markings, and other related work.

REPRESENTATIVE ITEMS	UNIT	QUANTITY
Remove (Traffic Signal Pole and Traffic Signals)	EA	1
Portland Cement Concrete Pavement (12")	SY	125
Pole (Type W) (Department Furnished)	EA	1
Pole Foundation (Type W)	EA	1
Mast Arm (65 FT)(Tapered)(Department Furnished)	EA	1
Traffic Signal Faces (Department Furnished)	EA	5
Pedestrian Signal (LED Countdown Assembly)	EA	2
Signal Mounting Assemblies (Depart Furnished)	EA	5
Loop Detectors	EA	4
Concrete Curb and Gutter (C-05.10)(Type D-3)	LF	168
Concrete Sidewalk (C-05.20)	SF	844
Construction Surveying	LSUM	1

The time allowed for the completion of the work included in this project will be **40** working days. The Arizona Department of Transportation hereby notifies all bidders that pursuant to this advertisement for bids, Disadvantaged Business Enterprises will be afforded full opportunity to submit bids in response to this solicitation and will not be discriminated against on the grounds of race, color, sex, or national origin in consideration for an award.

The minimum contract-specified goal for participation by Disadvantaged Business Enterprises in the work, as a percentage of the total amount bid, shall be **3.38**.

Project plans, special provisions, and proposal pamphlets may be purchased from Contracts and Specifications Section, 1651 W. Jackson, Room 121F, Phoenix, AZ 85007-3217, (602) 712-7221. Plans and bidding documents should be available for sale to bidders within one week following the advertisement for bids. The cost is \$14.00, payable at time of order by cash, check or money order. Please indicate whether a bid proposal package or a subcontractor/supplier set is desired. An additional fee of \$5.00 will be charged for each set of Special Provisions requested which is not accompanied by the purchase of a related set of project plans. Checks should be made payable to the Arizona Department of Transportation. No refund will be made for plans and specifications returned. We cannot guarantee mail delivery.

This project is eligible for electronic bidding.

Cross sections and/or earthwork quantity sheets, if available, may be ordered from the Control Desk of Roadway Design Section at (602) 712-8667. Orders must be placed at least five days prior to bid opening to insure availability. Documents may be picked up and paid for at Contracts & Specifications Section.

No contracting firm will be issued a proposal pamphlet until it has become prequalified. The Application for Contractor Prequalification shall be filed at least 15 calendar days prior to the bid opening date. The Application may be obtained from Contracts and Specifications Section.

No award will be made to any contractor who is not a duly licensed contractor in accordance with Arizona Revised Statutes 32-1101 through 32-1170.03.

All labor employed on this project shall be paid in accordance with the minimum wage rates shown in the General Wage Decision. These rates have been determined in accordance with the requirements of the law and issued by the Secretary of Labor for this project. The wage scale is on file in Contracts and Specifications Section and copies may be obtained at all reasonable times.

A proposal guaranty in the form of either a certified or a cashier's check made payable to the State Treasurer of Arizona for not less than ten percent of the amount of the bid or in the form of a surety (bid) bond for ten percent of the amount of the bid shall accompany the proposal.

Surety (bid) bonds will be accepted only on the form provided by the Department and only from corporate sureties authorized to do business in Arizona.

Proposal pamphlets shall be submitted only in the envelope provided by the Department to:

Arizona Department of Transportation Intermodal Transportation Division Contracts and Specifications Section 1651 West Jackson Street, Room 121F Phoenix, Arizona 85007-3217

Sealed bids will be received until the hour indicated and then publicly opened and read. No bids will be received after the time specified.

Engineering Specialist: Adrian C Gutierrez (602) 712-8257 Construction Supervisor: Tom Goodman (928) 468-5061

> STEVE HULL, Engineer-Manager Contracts & Specifications Section

089A YV H830101C NH-EB-A89-A(208)T Advertise: June 28, 2013 SH:ACG:U:ADV4BID Page 1 of 1

# ARIZONA DEPARTMENT OF TRANSPORTATION INTERMODAL TRANSPORTATION DIVISION CONTRACTS AND SPECIFICATIONS SECTION

## **BID RESULTS**

### Completion Date:

60 Calendar Days

The proposed work is located in Santa Cruz County on SR 189 between mileposts 0.00 and 3.75. The work consists of constructing left turn lanes, installing Department Furnished traffic signal equipment, installing a microwave communication system, placing Portland cement concrete pavement, installing sidewalk and curb and gutter, signing, pavement markings, and other miscellaneous work.

Engineer Specialist: Shah Manish Prequalification Required, Bid Opening Date: 08/23/2013,

	Project No.	Highway Termini	Location	tem
189 SC	189 SC 000 H866001C 189-A-NFA	NOGALES PRIMARY CONNECTION	SR 189, MARIPOSA ROAD AND I-19 Tucson District 28014	3014
Rank	Bid Amount	Contractor Name	Address of Contractor	
	\$413,760.75	DEPARTMENT		
~	\$548,754.50	AJP ELECTRIC, INC.	11250 N. CAVE CREEK RD. PHOENIX, AZ 85020	
2	\$562,967.50	G.U.Y. CONSTRUCTION, L.L.C.	1050 N. FAIRWAY DR SUITE H-111 AVONDALE, AZ 85323	

Apparent Low Bidder is 32.6% Over Department Estimate (Difference = \$134,993.75)

### **ADVERTISEMENT FOR BIDS**

BID OPENING: FRIDAY, AUGUST 23, 2013, AT 11:00 A.M. (M.S.T.)

TRACS NO 189 SC 000 H866001C

PROJ NO 189-A-NFA

TERMINI NOGALES PRIMARY CONNECTION LOCATION SR 189, MARIPOSA ROAD AND I - 19

ROUTE NO. MILEPOST DISTRICT ITEM NO. SR 189 0.00 to 3.75 TUCSON 28014

The amount programmed for this contract is \$800,000. The location and description of the proposed work and the representative items and approximate quantities are as follows:

The proposed work is located in Santa Cruz County on SR 189 between mileposts 0.00 and 3.75. The work consists of constructing left turn lanes, installing Department Furnished traffic signal equipment, installing a microwave communication system, placing Portland cement concrete pavement, installing sidewalk and curb and gutter, signing, pavement markings, and other miscellaneous work.

REPRESENTATIVE ITEMS	UNIT	QUANTITY
Portland Cement Concrete Pavement (10")	SQ.YD.	500
Concrete Catch Basin (C-15.40)	EACH	3
Pavement Marking (Extruded Thermoplastic) (0.090")	L.FT.	10,000
Pole (Department Furnished)	EACH	4
Mast Arm (Department Furnished)	EACH	4
Electrical Conduit (PVC)	L.FT.	370
Conductors	L.SUM	1
Traffic Signal Face (Department Furnished)	EACH	15
Pedestrian Push Button (Department Furnished)	EACH	4
Luminaire (Department Furnished)	EACH	2
Concrete Curb And Gutter (C-05.10)	L.FT.	900
Concrete Sidewalk (C-05.20)	SQ.FT.	3,200
Microwave Communication System	L.SUM	1
Construction Surveying And Layout	L.SUM	1

The time allowed for the completion of the work included in this project will be 60 calendar days.

The Arizona Department of Transportation hereby notifies all bidders that pursuant to this advertisement for bids, Disadvantaged Business Enterprises will be afforded full opportunity to submit bids in response to this solicitation and will not be discriminated against on the grounds of race, color, sex, or national origin in consideration for an award.

Project plans, special provisions, and proposal pamphlets may be purchased from Contracts and Specifications Section, 1651 W. Jackson, Room 121F, Phoenix, AZ

85007-3217, (602) 712-7221. Plans and bidding documents should be available for sale to bidders within one week following the advertisement for bids. The cost is \$16.00, payable at time of order by cash, check or money order. Please indicate whether a bid proposal package or a subcontractor/supplier set is desired. An additional fee of \$5.00 will be charged for each set of Special Provisions requested which is not accompanied by the purchase of a related set of project plans. Checks should be made payable to the Arizona Department of Transportation. No refund will be made for plans and specifications returned. We cannot guarantee mail delivery.

This project is eligible for electronic bidding.

No contracting firm will be issued a proposal pamphlet until it has become prequalified. The Application for Contractor Prequalification shall be filed at least 15 calendar days prior to the bid opening date. The Application may be obtained from Contracts and Specifications Section.

No proposal will be accepted from any contractor who is not a duly licensed contractor in accordance with Arizona Revised Statutes 32-1101 through 32-1170.03.

A proposal guaranty in the form of either a certified or a cashier's check made payable to the State Treasurer of Arizona for not less than ten percent of the amount of the bid or in the form of a surety (bid) bond for ten percent of the amount of the bid shall accompany the proposal.

Surety (bid) bonds will be accepted only on the form provided by the Department and only from corporate sureties authorized to do business in Arizona.

Proposal pamphlets shall be submitted only in the envelope provided by the Department to:

Arizona Department of Transportation Intermodal Transportation Division Contracts and Specifications Section 1651 West Jackson Street, Room 121F Phoenix, Arizona 85007-3217

Sealed bids will be received until the hour indicated and then publicly opened and read. No bids will be received after the time specified.

C&S Technical Leader Manish Shah (602) 712-7216 Construction Supervisor: Jeremy Moore (520) 260-2384

> STEVE HULL, Engineer-Manager Contracts & Specifications Section

Project Advertised on July 26, 2013