FY 2016 – 2020 <u>Final Five-Year Transportation Facilities</u> Construction Program

Michael Kies, Assistant Director Multimodal Planning Division

Public Comments

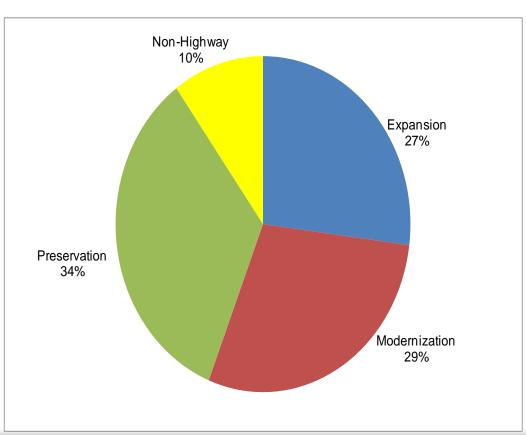
- ADOT Conducted 3
 Public Meetings held in Tucson, Phoenix, and Chino Valley
- Public submits comments via the web, in person, written, etc...

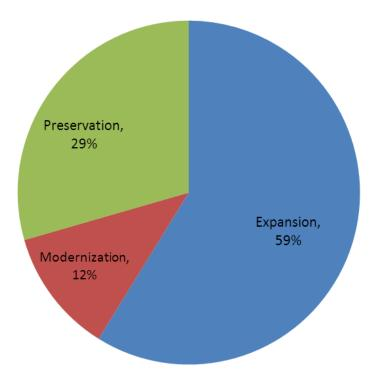
- Public Comments were collected through May 26th, 2015
- ▶ 68 comments were recieved

2016-2020 Tentative Facilities Construction Program

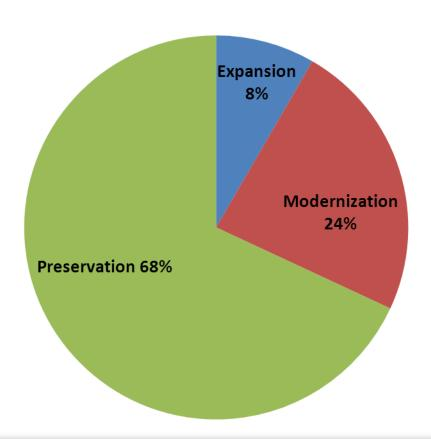
Recommended Investment Choice (RIC)



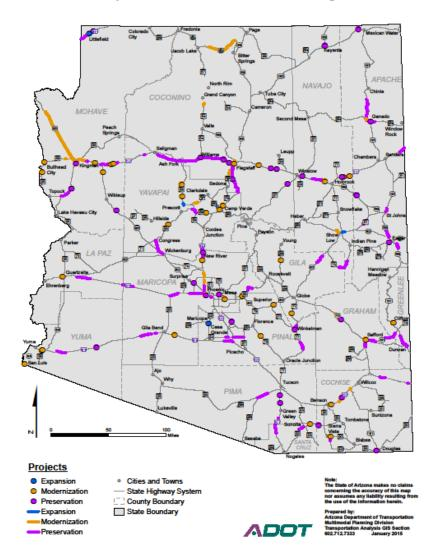




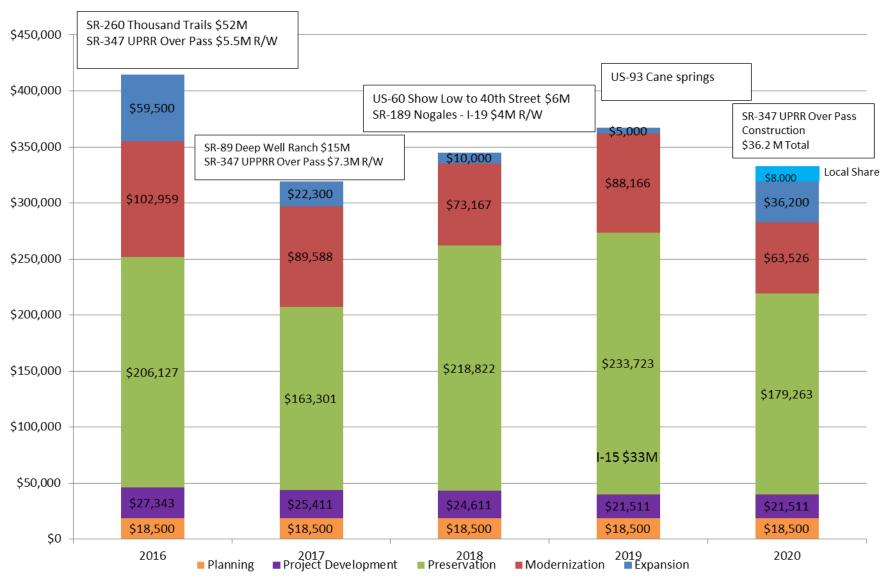
Greater Arizona Tentative 5-Year Highway Delivery Program(FY16- FY20)



Tentative 2016-2020 Five-Year Transportation Facilities Construction Program

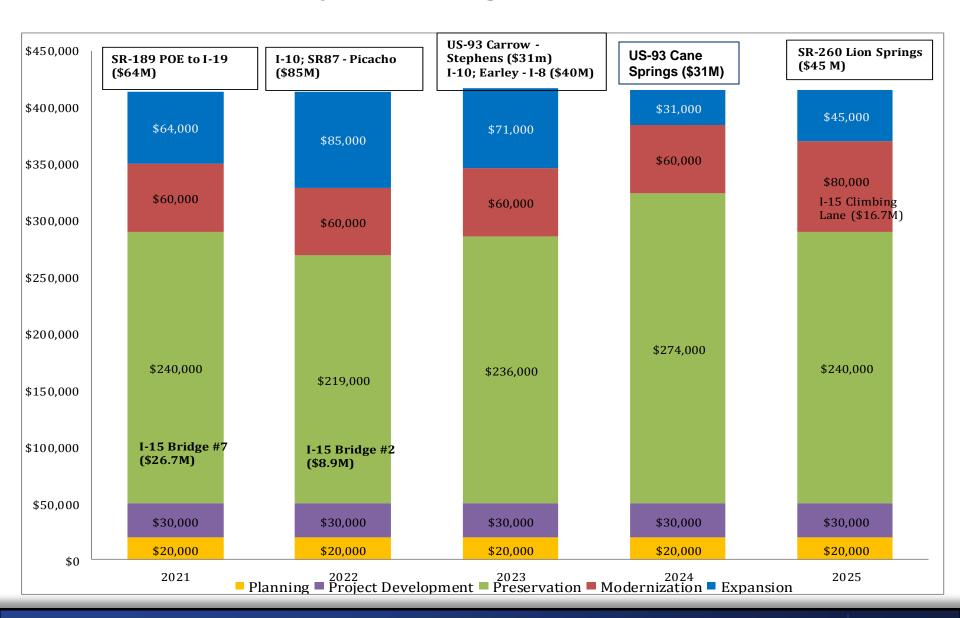


Delivery Program 2016-2020 Proposed Program





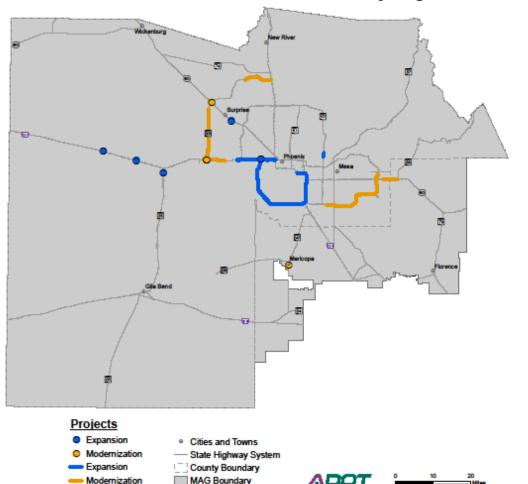
Development Program 2021-2025





MAG Area Freeway Program (FY16- FY20)

Tentative 2016-2020 Five-Year Transportation Facilities Construction Program MAG RTP Freeway Program

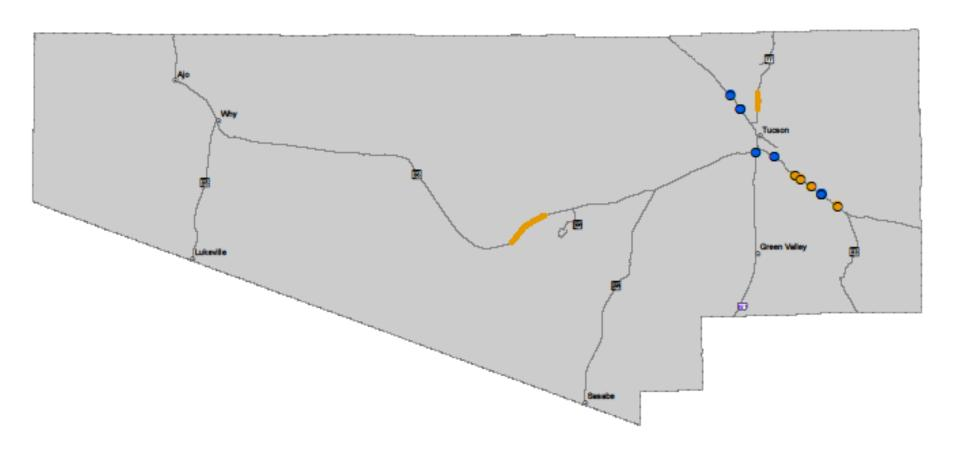


ote:

The State of Arizona makes no claims concerning the accuracy of this map nor assumes any liability resulting for the use of the information herein.

Prepared by: Arizona Department of Tra Multimodal Planning Divis Transportation Analysis G

PAG Tentative Program(FY16- FY20)



Project Updates

SR 260 Thousand Trails to I-17

- The project would complete the conversion from 2 lanes to a 4 lane divided highway between Camp Verde and Cottonwood.
- Current Status
 - CMAR Delivery; CMAR and Designer on board (5/5/15)
 - Environmental Clearance anticipated in July
 - Construction start expected March 2016
- Current Cost Estimate
 - \$62 Million (\$10M for R/W and Utilities advanced to FY15)
 - \$52 Million programmed in FY16
- <u>Delivery Risk</u> Utility issues, including Camp Verde Water relocation

SR89 – Jct. SR89A to Deep Well Ranch Road

- The project is located in Yavapai Co. and will widen the SR-89 corridor to improve capacity. Coordinated with Willow Creek Bypass project to be completed Dec 2016.
- Current Status
 - 30% Design is complete
 - Environmental Clearance anticipated Jan 2016
 - Advertise for Construction anticipated 3rd Quarter FY17.
- Current Cost Estimate \$15 Million including R/W
- Delivery Risk
 - City of Prescott project to be completed in advance of advertisement for this project. Utility relocations

SR 347 Overpass; Project Status

- The project would construct a new SR347 grade separated crossing over the UPRR Mainline, including relocation of the existing AMTRAK station
- Current Status
 - Environmental Clearance received in March 2015
 - Design Phase will start summer of 2015
- Current Cost Estimate \$55 Million (\$8 Million Local)
 - Costs Phased over several Fiscal Years
- <u>Delivery Risk</u> Numerous property takes and utility relocations

SR-189 Design Concept Report and Environmental Assessment

- The study is located in Santa Cruz Co. and will improve operations along the SR-189 corridor.
- <u>Current Status</u> Ongoing study, DCR and EA underway, proposed build alternative anticipated Summer 2015.
- Draft Environmental Assessment; Winter 2016
- Current Cost Estimate
 - \$6 M for Design in FY16 and FY18,
 - \$ 64 M for Construction in Development Program (FY 21)
- <u>Delivery Risk</u> None identified at this time, Risks may be identified as study progresses

2016-2020 Program

