

### I-11 & Intermountain West Corridor





In partnership with







Michael Kies Multimodal Planning Division

November 20th, 2015



# Tier 1 – End Results



Goal is to recommend a single 2000' wide corridor from north of Wickenburg to Nogales

Obtain Record of Decision on preferred corridor

Complete within 3 years of NOI

# Tier 1 – Location Decision (Corridors)

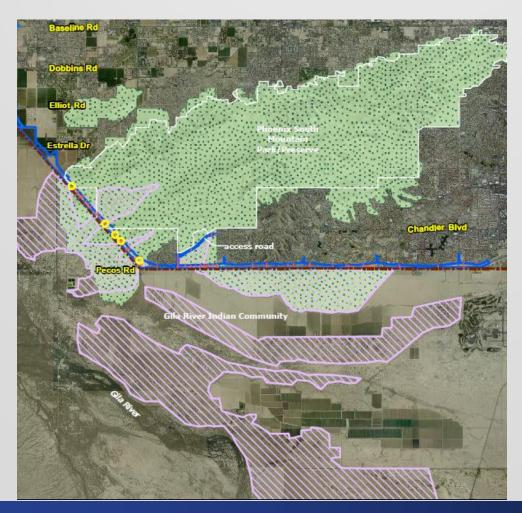


Example of 2,000'
Corridors and 500'
Working Alignments

Preferred Corridor selected in Tier 1

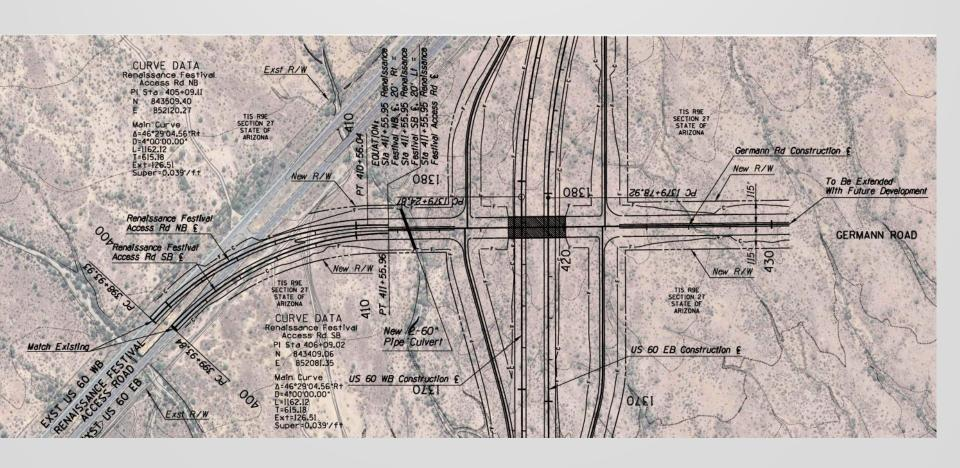
Variations and shifting of a defined footprint within the Tier 1 Preferred Alignment would be in Tier 2

# Tier 1 – GIS Level Inventory



Corridor-level impacts to resources such as parks, endangered species and critical habitat are comparatively assessed

# Tier 2 – Design Decisions (footprint)





# Pima County Proposal

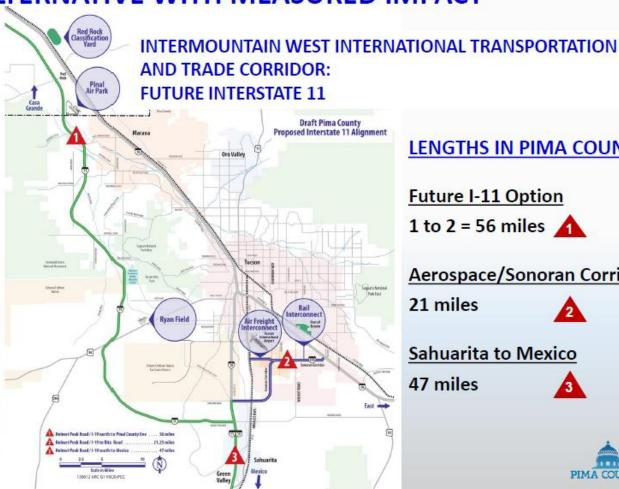
#### ONE ALTERNATIVE WITH MEASURED IMPACT

#### **IMPACTS**

Right of Way, 2035 acres

Ownership	Acres	%
State Trust	827	41
City, County and Federal	716	35
Private; mostly vacant agricultural	492	24

- Residential Structures 47
- Mitigation Obligation 4,964 acres to buffer public reserves and protect wildlife corridors



#### LENGTHS IN PIMA COUNTY

Future I-11 Option

1 to 2 = 56 miles 1



Aerospace/Sonoran Corridor

21 miles



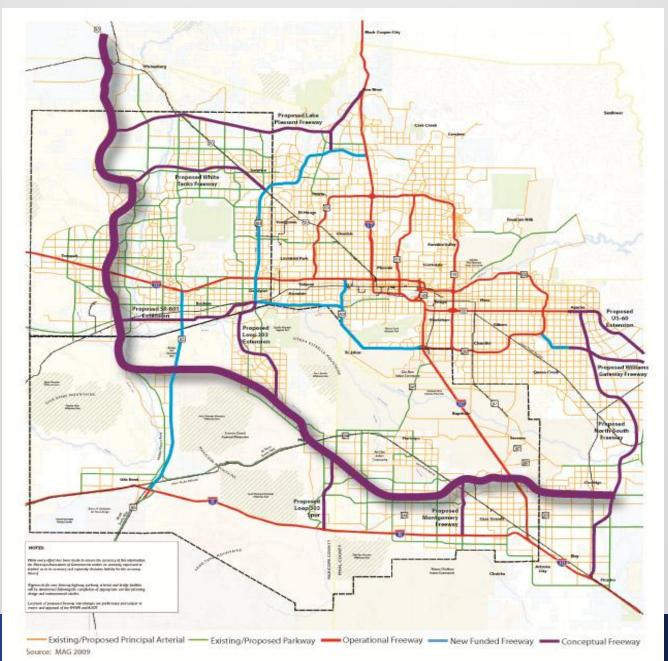
Sahuarita to Mexico

47 miles





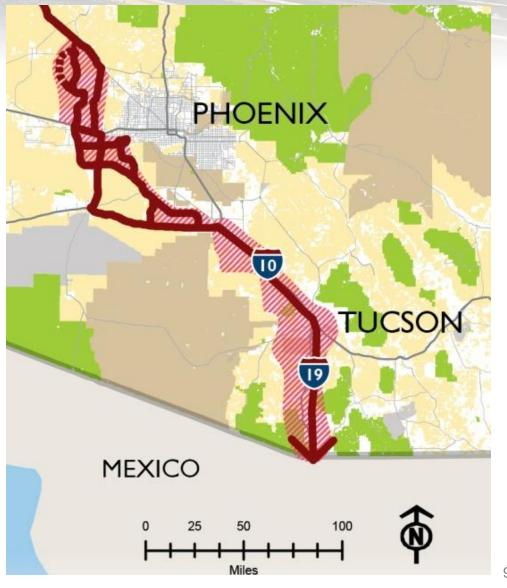
# MAG HASSAYAMPA FREEWAY







- Complicated **Alternative Selection Process** 
  - Team Selected
- Enormous Community **Outreach Effort** 
  - Innovative Methods
  - Continuous Communication
- Tier 1 EIS, New Tool for Arizona
  - Public Expectation
  - Agency Expectation



### I-11 and Intermountain West Corridor Tier 1 EIS

**January** 

**February** 

March

**April** 

May

June

July

**August** 

September

October

November

December

Planning Environmental Linkages (PEL) document Approval

**Develop Project Team (internal) / Identify Stakeholders** 

Stakeholder Outreach on Scope of Work / Approach

Request For Planning Proposals (RFP) Advertisement

Public Outreach Strategy

Consultant Selection

**ADOT Project Manager Position Advertisement** 

**ADOT Project Manager Selection** 

**ADOT-INDOT Tier 1 EIS Peer Exchange** 

I-11 and IMW Corridor; Lessons Learned

I-11 and IMW Corridor Tier 1 EIS Kick-Off Meeting



# Planning and Environmental Linkages (PEL)

INTERMOUNTAIN WEST CORRIDOR STUDY



# Stakeholder Outreach

### I-11 and Intermountain West Corridor Tier 1 EIS

#### **Tribal Governments**

- Ak-Chin Indian Community
- Gila River IndianCommunity
- Salt River Pima-Maricopa Indian Community
- Tohono O'OdhamNation

#### **Federal Agencies**

- FHWA
- BLM
- **BOR**
- USFWS
- Corps
- **NPS**

#### **State Agencies**

- ADEQ
- ▶ ADOT
- AGFD

#### COGs/MPOs

- **► MAG**
- PAG
- ▶ SCMPO

#### **Local Public Agencies**

- City of Buckye
- City of Goodyear
- City of Surprise
- Town of Wickenburg
- Pima County
- Pinal County
- Maricopa Co.



### I-11 and Intermountain West Corridor Tier 1 EIS

Planning Environmental Linkages (PEL) document Approva **January February** March **April** Request For Planning Proposals (RFP) Advertisement May **Public Outreach Strategy / Consultant Selection** June July **ADOT Project Manager Position Advertisement August ADOT Project Manager Selection** September **ADOT-INDOT Tier 1 EIS Peer Exchange** October I-11 and IMW Corridor; Lessons Learned November December



### I-11 and Intermountain West Corridor Tier 1 EIS

Planning Environmental Linkages (PEL) document Approva **January February** March **April** Request For Planning Proposals (RFP) Advertisement May June July **ADOT Project Manager Position Advertisement August ADOT Project Manager Selection** September **ADOT-INDOT Tier 1 EIS Peer Exchange** October I-11 and IMW Corridor; Lessons Learned November December



### I-11 and Intermountain West Corridor Tier 1 EIS

Planning Environmental Linkages (PEL) document Approva **January February** March **April** Request For Planning Proposals (RFP) Advertisement May June July **ADOT Project Manager Position Advertisement August ADOT Project Manager Selection** September **ADOT-INDOT Tier 1 EIS Peer Exchange** October I-11 and IMW Corridor: Lessons Learned November December



# I-69 Tier 1 EIS



### Tier 1

- 1999 Resource agency meeting held on tiered approach.
- 2001 NOI published re TIER 1 EIS from Evansville to Indianapolis(I-64 to I-465)

### study bands, corridors, and working alignments

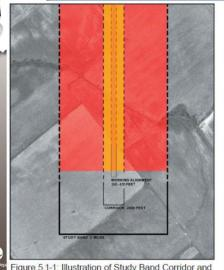


Figure 5.1-1: Illustration of Study Band Corridor and Working Alignment

- Study band 2-mile wide band within which environmental data-gathering (field verification) focused.
- Corridor generally 2000' wide - Tier 1 ROD would select a corridor.
- · Working alignment generally 240 - 470' potential alignment within 2000' corridor used to estimate impacts.

### Study area-wide GIS

#### Indiana Division Office

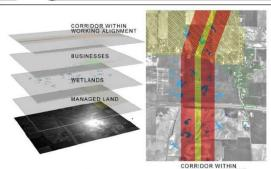


Figure S-4: Illustration of GIS Layering

- GIS encompass ¼ of state
- Working alignments superimposed to determine impacts during Tier I
- · Subsequently field verified and supplemented

### I-11 and Intermountain West Corridor Tier 1 EIS

Planning Environmental Linkages (PEL) document Approva **January February** March **April** May June July **ADOT Project Manager Position Advertisement August ADOT Project Manager Selection** September **ADOT-INDOT Tier 1 EIS Peer Exchange** October I-11 and IMW Corridor; Lessons Learned November **Consultant Notice to Proceed Notices** December I-11 and IMW Corridor Tier 1 EIS Kick-Off Meetings





# Interim Improvements

- Southern Arizona
  - Upgrade existing Corridors
  - SR189; I-10; I-19; I-8
- Central Arizona
  - Potential connection from I-10 to Wickenburg
  - Upgrade SR85
- Northern Arizona
  - Widen US 93 to a 4-lane roadway





I-19 Ajo Way Interchange;

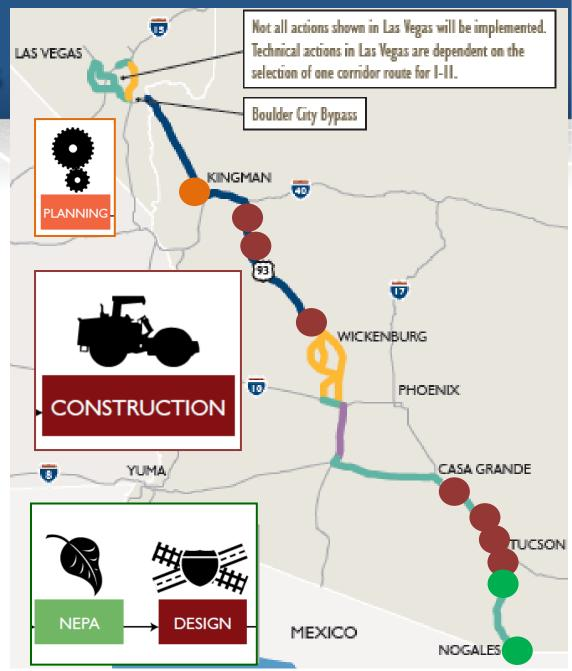
I-19 Irvington Interchange;

**Under Construction** 

Under Design in FY19

**SR189 Corridor Plan:** 

Design Concept Study and EA





Michael Kies, PE
Arizona Department of Transportation
206 S. 17th Avenue
Phoenix, AZ 85007
mkies@azdot.gov
(602) 712-8140