# **ARIZONA STATE TRANSPORTATION BOARD**

Douglas A. Ducey, Governor

Joseph E. La Rue, Chair Deanna Beaver, Vice Chair William Cuthbertson, Member Jack W. Sellers, Member Michael S. Hammond, Member Kelly Anderson, Member

Welcome to a meeting of the Arizona State Transportation Board. The Transportation Board consists of seven private citizen members appointed by the Governor, representing specific transportation districts. Board members are appointed for terms of six years each, with terms expiring on the third Monday in January of the appropriate year.

#### **BOARD AUTHORITY**

Although the administration of the Department of Transportation is the responsibility of the director, the Transportation Board has been granted certain policy powers in addition to serving in an advisory capacity to the director. In the area of highways the Transportation Board is responsible for establishing a system of state routes. It determines which routes are accepted into the state system and which state routes are to be improved. The Board has final authority on establishing the opening, relocating, altering, vacating or abandoning any portion of a state route or a state highway. The Transportation Board awards construction contracts and monitors the status of construction projects. With respect to aeronautics the Transportation Board distributes monies appropriated to the Aeronautics Division from the State Aviation Fund for planning, design, development, land acquisition, construction and improvement of publicly-owned airport facilities. The Board also approves airport construction. The Transportation Board has the exclusive authority to issue revenue bonds for financing needed transportation improvements throughout the state. As part of the planning process the Board determines priority planning with respect to transportation facilities and annually adopts the five year construction program.

#### **CITIZEN INPUT**

Citizens may appear before the Transportation Board to be heard on any transportation-related issue. Persons wishing to protest any action taken or contemplated by the Board may appear before this open forum. The Board welcomes citizen involvement, although because of Arizona's open meeting laws, no actions may be taken on items which do not appear on the formal agenda. This does not, however, preclude discussion of other issues.

#### **MEETINGS**

The Transportation Board typically meets on the third Friday of each month. Meetings are held in locations throughout the state. In addition to the regular business meetings held each month, the Board also conducts three public hearings each year to receive input regarding the proposed five-year construction program. Meeting dates are established for the following year at the December organization meeting of the Board.

#### **BOARD MEETING PROCEDURE**

Board members receive the agenda and all backup information one week before the meeting is held. They have studied each item on the agenda and have consulted with Department of Transportation staff when necessary. If no additional facts are presented at the meeting, they often act on matters, particularly routine ones, without further discussion. In order to streamline the meetings the Board has adopted the "consent agenda" format, allowing agenda items to be voted on en masse unless discussion is requested by one of the board members or Department of Transportation staff members.

#### **BOARD CONTACT**

Transportation Board members encourage citizens to contact them regarding transportation-related issues. Board members may be contacted through the Arizona Department of Transportation, 206 South 17th Avenue, Phoenix, Arizona 85007, Telephone (602) 712-7550.

#### NOTICE OF BOARD MEETING OF THE STATE TRANSPORTATION BOARD

Pursuant to A.R.S. Sec. 38-431.02, notice is hereby given to the members of the State Transportation Board and to the general public that the State Transportation Board will hold a meeting open to the public on Friday, January 15, 2016 at 9:00 a.m. at the City of San Luis Council Chambers, 1090 E. Union Street, San Luis, AZ 85349. The Board may vote to go into Executive Session to discuss certain matters, which will not be open to the public. Members of the Transportation Board will attend either in person or by telephone conference call. The Board may modify the agenda order, if necessary.

#### **EXECUTIVE SESSION OF THE STATE TRANSPORTATION BOARD**

Pursuant to A.R.S. 38-431.02, notice is hereby given to the members of the Arizona State Transportation Board and to the general public that the Board may meet in Executive Session for discussion or consultation of legal advice with legal counsel at its meeting on Friday, January 15, 2016, relating to any items on the agenda. Pursuant to A.R.S. 38-431.03 (A), the Board may, at its discretion, recess and reconvene the Executive Session as needed, relating to any items on the agenda.

#### **CIVIL RIGHTS**

Pursuant to Title VI of the Civil Rights Act of 1964, and the Americans with Disabilities Act (ADA), the Arizona State Transportation Board does not discriminate on the basis of race, color, national origin, age, gender or disability. Citizens that require a reasonable accommodation based on language or disability should contact ADOT Civil Rights at (602) 712-8946 or <u>civilrightsoffice@azdot.gov</u>. Requests should be made as early as possible to ensure the state has an opportunity to address the accommodation.

Personas que requieren asistencia o una adaptación razonable por habilidad limitada en inglés o discapacidad deben ponerse en contacto con la Oficina de Derechos Civiles de ADOT al (602) 712-8946 or <a href="mailto:civilrightsoffice@azdot.gov">civilrightsoffice@azdot.gov</a>. Las solicitudes deben hacerse tan pronto como sea posible para asegurar que el estado tiene la oportunidad de abordar el alojamiento.

#### **AGENDA**

A copy of the agenda for this meeting will be available at the office of the Transportation Board at 206 South 17th Avenue, Room 135, Phoenix, Arizona at least 24 hours in advance of the meeting.

#### ORDER DEFERRAL AND ACCELERATIONS OF AGENDA ITEMS, VOTE WITHOUT DISCUSSION

In the interest of efficiency and economy of time, the Arizona Transportation Board, having already had the opportunity to become conversant with items on its agenda, will likely defer action in relation to certain items until after agenda items requiring discussion have been considered and voted upon by its members. After all such discussional items have been acted upon, the items remaining on the Board's agenda will be expedited and action may be taken on deferred agenda items without discussion. It will be a decision of the Board itself as to which items will require discussion and which may be deferred for expedited action without discussion.

The Chairman will poll the members of the Board at the commencement of the meeting with regard to which items require discussion. Any agenda item identified by any Board member as one requiring discussion will be accelerated ahead of those items not identified as requiring discussion. All such accelerated agenda items will be individually considered and acted upon ahead of all other agenda items. With respect to all agenda items not accelerated. i.e., those items upon which action has been deferred until later in the meeting, the Chairman will entertain a single motion and a single second to that motion and will call for a single vote of the members without any discussion of any agenda items so grouped together and so singly acted upon. Accordingly, in the event any person desires to have the Board discuss any particular agenda item, such person should contact one of the Board members before the meeting or Mary Beckley, at 206 South 17th Avenue, Room 135, Phoenix, Arizona 85007, or by phone (602) 712-7550. Please be prepared to identify the specific agenda item or items of interest.

Dated this 8th day of January, 2016 STATE TRANSPORTATION BOARD By: Mary Beckley

## Arizona Highways, Airports, and Railroads



## **ARIZONA STATE TRANSPORTATION BOARD**

#### STATE TRANSPORTATION BOARD MEETING

9:00 a.m., Friday, January 15, 2016
City of San Luis
Council Chambers
1090 E. Union Street
San Luis, AZ 85349

Pursuant to A.R.S. Sec. 38-431.02, notice is hereby given to the members of the State Transportation Board and to the general public that the State Transportation Board will hold a meeting open to the public on Friday, January 15, 2016, at 9:00 a.m. at the City of San Luis Council Chambers, 1090 E. Union Street, San Luis, AZ 85349. The Board may vote to go into Executive Session, which will not be open to the public. Members of the Transportation Board will attend either in person or by telephone conference call. The Board may modify the agenda order, if necessary.

#### **EXECUTIVE SESSION OF THE STATE TRANSPORTATION BOARD**

Pursuant to A.R.S. 38-431.03 (A)(3), notice is hereby given to the members of the Arizona State Transportation Board and to the general public that the Board may meet in Executive Session for discussion or consultation for legal advice with legal counsel at its meeting on Friday, January 15, 2016. The Board may, at its discretion, recess and reconvene the Executive Session as needed, relating to any items on the agenda.

#### **PLEDGE**

The Pledge of Allegiance

### **ROLL CALL**

Roll call by Board Secretary Mary Beckley

#### **OPENING REMARKS**

Opening remarks by Chairman Joseph La Rue

#### **CALL TO THE AUDIENCE (Information and discussion)**

An opportunity for citizens to discuss items of interest with the Board. Please fill out a Request for Public Input Form and turn in to the Secretary if you wish to address the Board. A three minute time limit will be imposed.

#### **ITEM 1:** District Engineer's Report

Staff will provide an update and overview of issues of regional significance including updates on current and upcoming construction projects, district operations, maintenance activities, and any regional transportation studies

(For information and discussion only — Paul Patane, Southwest District Engineer)

#### ITEM 2: Director's Report

The Director will provide a report on current issues and events affecting ADOT. (For information and discussion only — John Halikowski, Director)

#### A) Status Update on South Mountain P3 Process/Time Frame

#### B) Last Minute Items to Report

(For information only. The Transportation Board is not allowed to propose, discuss, deliberate or take action on any matter under "Last Minute Items to Report," unless the specific matter is properly noticed for action.)

## \*ITEM 3: Consent Agenda

Page 7

Consideration by the Board of items included in the Consent Agenda. Any member of the Board may ask that any item on the Consent Agenda be pulled for individual discussion and disposition. (For information and possible action)

#### Items on the Consent Agenda generally consist of the following:

- · Minutes of previous Board Meeting
- Minutes of Special Board Meeting
- Right-of-Way Resolutions
- Construction Contracts that have no bidder protest or State Engineer inquiry and meet the following criteria:
  - Low bidder is no more than 15% under state estimate
  - Low bidder is no more than 10% over state estimate
- Programming changes for items that are a part of the approved scope of the project if they exceed 15% or \$200,000, whichever is lesser.

#### ITEM 4: Legislative Report

Staff will provide a report on State and Federal legislative issues, including a summary on analyzing the Fixing America's Surface Transportation (FAST) Act.

(For information and discussion only — Kevin Biesty, Deputy Director for Policy)

#### ITEM 5: Financial Report

Staff will provide an update on financing issues and summaries on the items listed below: (For information and discussion only — Kristine Ward, Chief Financial Officer)

- Revenue Collections for Highway User Revenues
- Maricopa Transportation Excise Tax Revenues
- Aviation Revenues
- Interest Earnings
- HELP Fund status
- Federal-Aid Highway Program
- HURF and RARF Bonding
- GAN issuances
- Board Funding Obligations
- Contingency Report

#### ITEM 6: Multimodal Planning Division Report

Staff will present an update on the current planning activities pursuant to A.R.S. 28-506. (For information and discussion only — Michael Kies, Assistant Director, Multimodal Planning Division)

## \*ITEM 7: Priority Planning Advisory Committee (PPAC)

Page 119

Staff will present recommended PPAC actions to the Board including consideration of changes to the FY2016 - 2020 Statewide Transportation Facilities Construction Program. (For discussion and possible action — Michael Kies, Assistant Director, Multimodal Planning Division)

### ITEM 8: State Engineer's Report

**Page 135** 

Staff will present a report showing the status of highway projects under construction, including total number and dollar value.

(For information and discussion only — Dallas Hammit, Deputy Director of Transportation/ State Engineer)

#### \*ITEM 9: Construction Contracts

Page 162

Staff will present recommended construction project awards that are not on the Consent Agenda.

(For discussion and possible action — Dallas Hammit, Deputy Director of Transportation/State Engineer)

#### **ITEM 10:** Suggestions

Board Members will have the opportunity to suggest items they would like to have placed on future Board Meeting agendas.

<sup>\*</sup>Adjournment

<sup>\*</sup>ITEMS that may require Board Action

#### Items on the Consent Agenda generally consist of the following:

- Minutes of previous Board Meeting
- Minutes of Special Board Meeting
- Right-of-Way Resolutions
- Construction Contracts that have no bidder protest or State Engineer inquiry and meet the following criteria:
  - Low bidder is no more than 15% under state estimate
  - Low bidder is no more than 10% over state estimate
- Programming changes for items that are a part of the approved scope of the project if they exceed 15% or \$200,000, whichever is lesser.

#### MINUTES APPROVAL

Board Meeting Minutes, November 20, 2015

#### RIGHT OF WAY RESOLUTIONS (action as noted)

ITEM 3a: RES. NO. 2016–01–A–001

PROJECT: 260 YV 209 H8699 / 260-A(208)S

HIGHWAY: COTTONWOOD – CAMP VERDE – MOGOLLON RIM

SECTION: Thousand Trails Rd. – Jct. I–17

ROUTE NO.: State Route 260 ENG. DIST.: Northcentral COUNTY: Yavapai

RECOMMENDATION: Establish new right of way as a state route and state highway to accommodate

design change and facilitate the imminent construction phase, entailing the installation of roundabouts and other improvements necessary to enhance

convenience and safety for the traveling public.

ITEM 3b: RES. NO. 2016-01-A-002

PROJECT: 191 GH 120 H8324 / 191–B(203)T HIGHWAY: BOWIE JUNCTION – SAFFORD SECTION: Relation Street – Junction U. S. 70

ROUTE NO.: U. S. Route 191
ENG. DIST.: Southeast
COUNTY: Graham

RECOMMENDATION: Establish new right of way as a state route and state highway to accommodate

design change and facilitate the imminent construction phase for upgraded pedestrian facilities and other improvements necessary to enhance conven-

ience and safety for the traveling public.

## **CONSENT AGENDA**

ITEM 3c: RES. NO. 2016–01–A–003

PROJECT: 010 PM 248 H8479 / 010-D(216)S

HIGHWAY: CASA GRANDE – TUCSON

SECTION: Ina Road T. I.

ROUTE NO.: Interstate Route 10

ENG. DIST.: Southcentral

COUNTY: Pima

RECOMMENDATION: Establish new right of way as a state route and state highway to accommodate

design change and facilitate the imminent construction phase for reconfiguration of this Interstate 10 Interchange, necessary to enhance convenience and

safety for the traveling public.

ITEM 3d: RES. NO. 2016–01–A–004

PROJECT: 040 MO 081 H8801 / 040-B(222)T

HIGHWAY: KINGMAN – ASH FORK

SECTION: Willow Springs
ROUTE NO.: Interstate Route 40

ENG. DIST.: Northwest COUNTY: Mohave

RECOMMENDATION: Establish a temporary construction easement to accommodate rehabilitation

of existing slopes for rockfall hazard mitigation necessary to enhance conven-

ience and safety for the traveling public.

ITEM 3e: RES. NO. 2016–01–A–005

PROJECT: NON F. A. 80

HIGHWAY: KINGMAN – ASH FORK SECTION: Ash Fork Streets ROUTE NO.: State Route 40B ENG. DIST.: Northwest COUNTY: Yavapai

DISPOSAL: Yavapai D–NW–003

RECOMMENDATION: Vacate and extinguish according to law all of the State's interest in and to a

portion of highway easement right of way originally acquired for U. S. Route 66

that is no longer needed for the State Transportation System.

ITEM 3f: RES. NO. 2016–01–A–006

PROJECT: VLT 435–701

HIGHWAY: CLARKDALE – COTTONWOOD

SECTION: Cottonwood Streets
ROUTE NO.: State Route 89A
ENG. DIST.: Northwest

COUNTY: Yavapai
DISPOSAL: D-NW-002

RECOMMENDATION: Vacate and extinguish according to law all of the State's interest in and to a

certain right of way easement acquired for slope purposes that is no longer

needed for the State Transportation System.

## CONSENT AGENDA

ITEM 3g: RES. NO. 2016–01–A–007

PROJECT: 077 GI 156 H8559 / 077—A(212)T
HIGHWAY: TUCSON — ORACLE JUNCTION — GLOBE
SECTION: MP 156.8 Rockfall Hazard Mitigation

ROUTE NO.: State Route 77
ENG. DIST.: Southeast
COUNTY: Gila

RECOMMENDATION: Establish new right of way as a state highway to facilitate the imminent con-

struction phase to reduce and stabilize high rock faces along State Route 77

necessary to enhance convenience and safety for the traveling public.

ITEM 3h: RES. NO. 2016–01–A–008

PROJECT: 087 PN 148 H8465 / 087–A(206)T

HIGHWAY: COOLIDGE – CHANDLER

SECTION: Gila River Bridge, Structure #635

ROUTE NO.: State Route 87 ENG. DIST.: Southcentral

COUNTY: Pinal

RECOMMENDATION: Establish a temporary construction easement for scour retrofit, railbank pro-

tection and other improvements of the Gila River Bridge necessary to enhance

convenience and safety for the traveling public.

ITEM 3i: RES. NO. 2016–01–A–009

PROJECTS: 303L MA 002 H7139 01R / 303–A(206)N; and

303L MA 104 H8577 / 303-A(216)S

HIGHWAY: BOB STUMP MEMORIAL PARKWAY SECTION: I–10 Traffic Interchange (Phase II)

ROUTE NO.: State Route 303 Loop

ENG. DIST.: Central COUNTY: Maricopa

RECOMMENDATION: Establish new right of way as a state route and state highway to accommodate

design change and facilitate the imminent construction phase for ramp construction and the southerly extension of the State Route 303 Loop necessary to

enhance convenience and safety for the traveling public.

#### **CONTRACTS: (Action As Noted)**

Federal-Aid ("A" "B" "T" "D") projects do not need FHWA concurrence, but must comply with DBE regulations; other projects are subject to FHWA and/or local government concurrence and compliance with DBE regulations.

\*ITEM 3j: BOARD DISTRICT NO.: 1 Page 165

BIDS OPENED: December 18, 2015

HIGHWAY: US 60

SECTION: BELL ROAD TRAFFIC INTERCHANGE

COUNTY: MARICOPA

**ROUTE NO.: US60 (GRAND AVENUE)** 

PROJECT: TRACS: 060-B-(NFA); 060 MA 142 H848501C

FUNDING: 100% STATE

LOW BIDDER: COFFMAN SPECIALTIES INC.

LOW BID AMOUNT: \$41,965,000.00

STATE ESTIMATE: \$40,825,115.00

\$ OVER ESTIMATE: \$ 1,139,885.00

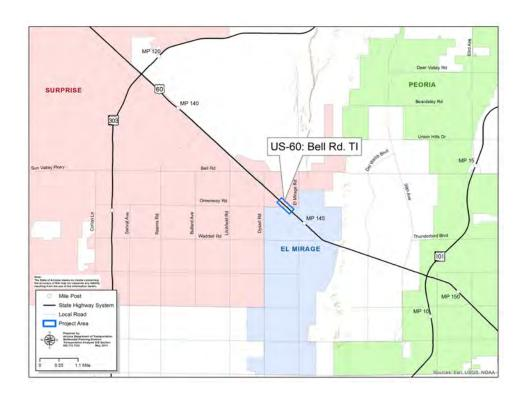
% OVER ESTIMATE: 2.8%

PROJECT DBE GOAL: N/A

BIDDER DBE PLEDGE: N/A

NO. BIDDERS: 3

RECOMMENDATION: AWARD



## MINUTES

## STATE TRANSPORTATION BOARD MEETING

9:00 a.m., Friday, November 20, 2015 Town of Parker Council Chambers 1314 11<sup>th</sup> Street Parker, AZ 85344

#### Pledge

The Pledge of Allegiance was led by Board member Deanna Beaver.

### Roll call by Board Secretary Mary Beckley

In attendance: Kelly Anderson, Joe La Rue, Deanna Beaver, William Cuthbertson, Jack Sellers and Michael

Hammond Absent: None.

#### **Opening Remarks**

Chairman Anderson thanked Town of Parker/Mayor Beaver and Lori Wedemeyer, Town Manager for the hospitality shown to the Board for tour of all of the great projects happening in and around Parker, as well as the dinner at the beautiful Havasu Springs Resort. The Board appreciates the Town hosting the board meeting.

#### Call to the Audience

The following member of the public addressed the Board:

- Dan Beaver, Parker Mayor, re: welcome to board; extend appreciation to ADOT for projects and partnerships over a few years, Colorado bridge dedication in 2014, welcoming addition; California Ave. Spur 95 sidewalk enhancement project; port of entry modernization; overhead signage and lane widening; mentioned Parker 425 off road race, Mayor Beaver has promoted and entered 40 consecutive years in the race and only place race for three blocks on city streets, bringing 50,000 people to Parker for four days; commended Paul Patane and appreciation for his work.
- Skip Becker, President/CEO La Paz Economic Development Corporation, re: Roseacre Farms (RAF)
  many site plan revisions in October; ADOT staff/Yuma office went out of their way to help with the
  RAF project due to change in business and industry wasn't able to apply for grant; will not waste time
  once the roads and plans are finalized.
- 3. Chris Bridges, CYMPO Administrator, re: Willow Creek Road realignment moving dirt; 89 design is at 30 percent and thanked ADOT and Board for that project; appreciate ADOT partnering with State Parks on the Yarnell Hill Memorial Trail and parking lot projects.
- 4. Christian Price, City of Maricopa Mayor, re: Maricopa won Tiger Grant of \$15 million and huge win to apply that grant toward the 347 overpass; applied seven times and finally won it, very competitive area with over hugely competitive \$500 million awarded, over 10.1 billion in requests over 50 states; awarded 39 projects in 34 states; important for safety purposes; thank to Board and all involved.
- 5. Guillermo Valencia, Chairman of Greater Nogales Santa Cruz Co. Port Authority, re: reaffirm support and advocate for improving SR189; exports for first half year up \$750 million from last year and close to \$10 billion in exports by end of year; biggest challenge is all growth needs the infrastructure; invest in Mexico will help AZ economy; ports are gaining recognition; turned in resolution adopted by many MPOs in support for acceleration of the SR 189 Project in the five year plan.

## STATE TRANSPORTATION BOARD MEETING - NOVEMBER 20, 2015 INDEX

_	-	-	_
_	73		-
г.	_		_

ITEM 1: DISTRICT ENGINEER'S REPORT (Paul Patane)
ITEM 2: DIRECTOR'S REPORT (Floyd Roehrich, Jr.)
ITEM 3: CONSENT AGENDA
ACTION TAKEN  MOTION TO APPROVE CONSENT AGENDA
ITEM 4: LEGISLATIVE REPORT (Floyd Roehrich, Jr.)
ITEM 5: FINANCIAL REPORT (Kristine Ward)1
ITEM 6: MULTIMODAL PLANNING DIVISION REPORT (Michael Kies)
ITEM 7: PRIORITY PLANNING ADVISORY COMMITTEE (PPAC) (Michael Kies)
ACTION TAKEN  MOTION TO APPROVE PROJECT MODIFICATIONS 7a through 7d
ITEM 8: STATE ENGINEER'S REPORT (Dallas Hammit)
ITEM 9: CONSTRUCTION CONTRACTS (Dallas Hammit)41
ACTION TAKEN  MOTION TO REJECT BID AND APPROVE ITEM 9a
ITEM 10: DRAFT 2016 BOARD MEETING AND PUBLKIC HEARING DATES/LOCATIONS48
ACTION TAKEN  MOTION TO APPROVE 2016 BOARD MEETING SCHEDULE
ITEM 11: SUGGESTIONS50

(Beginning of excerpt.)

CHAIRMAN ANDERSON: That concludes the call to the audience. District engineer's report. Paul Patane. You're welcome.

MR. PATANE: Good morning. Thank you, Mr. Chair, members of the Board. Welcome to Parker, and welcome to the southwest district. Today I'm....

UNIDENTIFIED SPEAKER: (Inaudible.)

ME. PATANE: Today I'm going to give you a presentation on happenings within the district. My focus will be on La Paz County. As you're aware, that the Board will come to the southwest district in January, so on January leading up to ADOT projects in the Yuma and Maricopa County areas.

So under construction, currently we have four projects under construction in diverse areas within the county. They range from pavement preservation to the port of entry to the safety improvements. This is on I-10 near Vicksburg, Vicksburg Junction, the community of Vicksburg. It's a pavement preservation along the Interstate I-10. As you know, we're committed to preserving our interstates and maintaining the mobility throughout our region. Projects like this definitely are big boosts to the roadway system all with the district. So we're near completion. We're just doing the final pavement markings, doing installation, and it should be completed by the first of the year, end of the year.

WWW.ARIZONACOURTREPORTERS.COM GRIFFIN AND ASSOCIATES - 602.264.2230 The next project, I think you all had a tour on it, it is (inaudible) Springs Road. This is a safety project that was eligible for HSIP funds, and so we're -- started it this summer, and expecting completion after the first of the year. We're close to 50 -- 70 percent complete. We're installing turn lanes to help access (inaudible) this area.

Next is one of our bigger projects at the Ehrenberg port of entry. The port of entries are critical to our mission as an agency and protecting our infrastructure.

This is a -- phase one is what we're under construction. Phase two is a design, and this project's a little over \$9 million.

Progressing well. They started doing the (inaudible) pavement this week. We're looking at a new building, inspection building, along with increased parking for the projected traffic numbers along I-10.

This is the Parker port of entry. You might have heard of this project already earlier today, but this is a remodel, and part of remodeling is to include infrastructure for new technologies. As you know, our folks at ECD are adopting new types of technologies, and so your buildings, your infrastructure have to have this setup in the buildings to make (inaudible), and they can make sure the trucks that come into our region are compliant.

Now, local government projects that we have on their way, we're responsible for administration of the local

projects. They're important to the communities. They're small on dollar wise, but they do have significant impacts to the communities as far as enhancements. And projects, sometimes really we oversee the design and the construction, and that's the case in these three projects where ADOT did the design and administering construction.

4 5

The first one is -- was mentioned earlier, also, today. It's within Parker along 95 alternative route, 95 Spur, and it's an enhancement to help pedestrians and pedestrian traffic to access businesses. To start it, we just got underway and should be completed by late spring.

This one's within the town of Quartzsite. It's called a (inaudible) binding project. (inaudible) binding sign. It helps you to -- the purpose of the signs is to help you get to destinations, and this particular destination is (inaudible). This is where back in the -- I believe in the Civil War, we had camels here training and were -- I don't know if it was the Civil War. It was back in time where we had the military trying out camels in the region. And so part of the project is also some landscape improvements, some bus shelters, because Quartzsite is -- has kicked off a transit teasibility study. So they have some shelters to accommodate pedestrians as they walk through the (inaudible).

MR. ROEHRICH: Oh, is that an enhancement (inaudible)? Is that (inaudible)?

WWW.ARIZONACOURTREPORTERS.COM GRIFFIN AND ASSOCIATES - 602.264.2230

1	MR. PATANE: Yes.
2	MR. ROEHRICH: Okay. (Inaudible.) I just want.
3	to make sure the Board we're not putting highway money
4	(inaudible)
5	(Indiscernible conversation.)
6	MR. PATANE: It's one of the good attractions of
7	Quartzsite. A lot of (inaudible) go there, and they look up the
8	history, just like the history just like when they come to
9	Parker, the history is important.
10	MR. HAMMIT: How is it (inaudible)?
11	MR. ROEHRICH: Well, Mr. Chair Mr. Hammit, and
12	Mr. Hammond, the funding (inaudible) transportation has the
13	money, which is used it's a small pot of money that we get
14	through the federal aid. It could be used for
15	transportation-related activities, usually at the local level,
16	although we do at ADOT have done some enhancement projects
17	through that as well. But it is money that goes for specific
18	things like this. Repurposing, you know, old, like, railroad
19	stations or old buildings and the things like that that are
20	transportation related provides a small amount of money. It
21	does come through the board (inaudible) projects.
22	MS. BEAVER: 1 might just (inaudible). This
23	monument was even built by the State Transportation back in the
24	1930s. They as the highway system was developing, they built

WWW.ARIZONACOURTREPORTERS.COM GRIFFIN AND ASSOCIATES - 602.264.2230

several of them. There's also one in Ehrenberg at the cemetery.

vear.

So they've got them across the state, these type of monuments.

So it was something that the State Transportation Department kind of had an initial investment in.

MR. PATANE: Okay. Moving on, this is another project within the Town of Quartzsite. It's one of their arterial streets. It's Blue Mountain Road, and the purpose of the project is to reconstruct almost a mile of streets, along with we also got some Eunding, Safe Routes to School funding, to create a more safe pedestrian pathway for the students to get to school.

Some of the upcoming projects, they range from spot improvements to pavement rehabilitation, along with some interaction improvements. We'll go through those.

The first project is on Exit 17 in Quartzsite. The term is the west T1 is what the locals use, and the purpose of the project is to do spot improvements, to improve the ramp and improve operations along this area. We have a Love's truck stop. There's a new truck stop being proposed there as well, and so these improvements will definitely help traffic operations, and it's anticipated to go out to bid probably fourth quarter of this year.

Again, continuing on with our pavement preservation, this job will end at US-60 junction. We're going to go from US-60 back east and tie up to where we just completed. So the project cost is a little over \$12 million,

WWW.ARIZONACOURTREPORTERS.COM GRIFFIN AND ASSOCIATES - 602.264.2230 Here's within the Town of Parker. This is toward the south end of town is Mohave Road Indian section, also known as Indian Route 1. The purpose of this project is intersection improvements where we're going to install traffic signals, and so we're expected to start design this -- later this year and get under construction in fiscal year '17.

and we should be advertising here in the fourth quarter of this

Another project that's under design but is currently not in the program, it's a pavement preservation on State Route 72. It goes from just east of (phonetic) to Vicksburg Road is the project limits. We're looking at doing some pavement rehabilitation for the folks -- local folks. We all know that's heavily used by trucks, oversized loads going to different points, to California and also east through the state.

Just real quick, since the last time I talked to you was in Wickenburg last year, just some of our accomplishments, some of the projects that we completed over the last year. I think you had a tour of this one. The big one is the Colorado River Bridge. This is a joint project with Caltrans, and ADOT does pay 50 percent of the cost, where Caltrans is responsible for the administration -- design and construction administration, so (inaudible).

This is in Ehrenberg, Exit 1 at Interstate 10.

This is on the south side of the interchange. It's a rural --

1	typical rural TI that was modified and included a round they
2	built a roundabout on the south side to help improve traffic
3	operations (inaudible),
4	This is again in Ehrenberg, another enhancement
5	project. The purpose of the project was to this bicycle
6	multi use path connects to the Colorado River Bridge and takes
7	you into Blythe. So what we did here, we just paved the path,
8	and La Paz County was the sponsor of the project. It's
9	(inaudible) and improve the aesthetics in the area.
10	One of the other projects is a rest area. The
11	rest areas are very important to the public, and we've been on a
12	statewide effort to rehabilitate those, and we get quite a bit
13	of use on (inaudible) keep that infrastructure as well.
14	So this is a quick snapshot of what we spent in
15	La Paz County over the last four four fiscal years, just to
16	see we're committed to the investment in the county. We all
17	have other parts within the state, and so (inaudible) over the
18	last few years.
19	Questions? Comments?
20	MS. BEAVER; Mr. Chair.
21	CHAIRMAN ANDERSON: Ms. Beaver.
22	MS. BEAVER: This presentation is going to be on
23	the web site?
24	MR. PATANE: Yes. (Inaudible.)
25	MS. BEAVER: (Inaudible.)

WWW.ARIZONACOURTREPORTERS.COM GRIFFIN AND ASSOCIATES - 602.264.2230

	CHAIRMAN ANDERSON: (Inaudible.)
	UNIDENTIFIED SPEAKER: It will be on the Arizoda
State Transp	portation Board web site, aztransportationboard.gov.
	UNIDENTIFIED SPEAKER: On Monday.
	CHAIRMAN ANDERSON: Further comments or
questions?	
	Mr. Patane, on behalf of the Board, (inaudible)
staff, and w	we appreciate all the work that you guys do up here,
and keep up	the good work.
	MR. FATANE: Thank you, (inaudible).
	CHAIRMAN ANDERSON: Director's report. Okay.
Floyd (inaud	íble).
	MR. ROEHRICH: Mr. Chair, members of the Board,
(inaudible)	he is having post-operative surgery on his knee. He
does expect	to only be out for a few days. He said he'll be
available by	phone, but we do expect him back in next week, so
a good we	ek or so. So if there's any issue that you do have,
(inaudible)	him or get ahold of me, and we'll be sure to
(inaudible).	
	CHAIRMAN ANDERSON: (Inaudible) report?
	MR. ROEHRICH: There is no (inaudible) report
(inaudible).	
	CHAIRMAN ANDERSON: So no director's report from
you?	
	MR. ROBHRICH: Correct.

```
1
                    CHAIRMAN ANDERSON: Okay. Consent agenda. I
 2
     think, Floyd, we had (inaudible).
 3
                   MR. ROEHRICH: Yes, sir. I do want to
      acknowledge (inaudible) consent agent, but they were doing the
     change that wouldn't be incorporated. So (inaudible) members of
 5
     the Board, in the consent agenda, on page 62 of 232, there's a
     graphic which was identified as part of one of the right-of-way
 8
     resolutions. That graphic (inaudible), they have corrected
     that. Mary has incorporated that in the final packet that will
     be adopted today. So I just want to make sure and just make
11
     sure that you're aware that when you approve the consent agenda,
12
     there will be a new graphic in there that will change from what
13
     was originally sent out, and that will be included in the final
14
     recorded (inaudible). So I still think (inaudible) still
15
     approve the consent agenda, but that on page 62 of 232, that
16
     graphic has been changed (inaudible).
17
                   CHAIRMAN ANDERSON: (Inaudible.)
18
                   MR. SELLERS: Item 3J, just a curiosity question.
19
     Why is City of Tucson contributing 4 percent to a Maricopa
     County project?
21
                   UNIDENTIFIED SPEAKER: (Inaudible) why didn't I
     (inaudible).
23
                   MR. SELLERS: 11 of 232.
24
                   MR. ROEHRICH: On what page is that, sir?
25
                   MR. SELLERS: 11 of 232.
```

WWW.ARIZONACOURTREPORTERS.COM GRIFFIN AND ASSOCIATES - 602.264.2230

```
1
                    UNIDENTIFIED SPEAKER: (Inaudible.)
 2
                    MR: SELLERS: It's not a big deal, but I -- just
 3
     curiosity.
 4
                    MR: HAMMOND: (Inaudible) to get full funding of
 5
     189.
 6
                    UNIDENTIFIED SPEAKER: (Inaudible.)
                    MR. ROEHRICH: Mr. Chair, Mr. Sellers, I -- off
     of my head, I can't tell you why that funding was set that way.
 8
 9
     If you want to follow up and not approve this, I recommend that
     you remove Item 3J from the consent agenda and defer it to next
10
     month, and we'll get that answered, or if you're fine -- 1 just
11
12
     want to know what it is (inaudible). (Inaudible) because it
     went through financial analysis. I just don't know why
13
14
     (inaudible)
15
                   MR. SELLERS: I don't have a problem with the
16
     project. I'm just curious, so ...
17
                    MR. ROEHRICH: Okay.
18
                   MR. SELLERS: We can approve it. Okay.
19
                   MR. ROEHRICH: And I can follow up with the
20
     reason why, I guess (inaudible) report back if that would
21
     (inaudible).
22
                   UNIDENTIFIED SPEAKER: (Inaudible.)
23
                   UNIDENTIFIED SPEAKER: Yeah. I'm assuming Pima
     County agreed to this.
                   MR. ROEHRICH: Mr. Chair, (inaudible). We don't
```

WWW.ARIZONACOURTREPORTERS.COM GRIFFIN AND ASSOCIATES - 602.264.2230

24

25

5

6

9

10

11

12

13

14

15

16

17

18

19

20

21

22

23

24

25

```
take their money without them knowing (inaudible). (Inaudible)
 2
      We do collaboratively coordinate those financial issues
 3
      (inaudible)
 4
                    CHAIRMAN ANDERSON: (Inaudible.)
 5
                    MR. LA RUE: I've got to make an ASU, U of A
      (inaudible)
 7
                    (Indiscernable conversation.)
 8
                    MR. SELLERS: Mr. Chairman, I will move for
 9
     approval of the consent agenda.
10
                    CHAIRMAN ANDERSON: (Inaudible.)
11
                    MR. HAMMOND: Second.
12
                    CHAIRMAN ANDERSON: Seconded to approve consent
     agenda (inaudible) by Mr. Roehrich. All in favor?
14
                    BOARD MEMBERS: Aye.
15
                    CHAIRMAN ANDERSON: Opposed?
                    Legislative report. Floyd.
17
                   MR. ROEHRICH: Mr. Chair, again, Kevin
     (inaudible) make it (inaudible) regret.
18
19
                    The really -- probably the biggest issue what
     we're dealing with at the federal level and throughout
20
     (inaudible) MAP-21 funding. Originally the continuing
21
22
     resolution extended funding for the transportation program
23
     through today, expecting that the House and the Senate would go
     through the Conference Committee and reconcile both of the
24
    transportation bills that they have been working on. That's did
25
```

WWW.ARIZONACOURTREPORTERS.COM GRIFFIN AND ASSOCIATES - 602.264.2230 not happen, so this week they did pass another continuing resolution that goes until December 4th. It's like the 35th or 36th continuing resolution, but now they've extended it until December 4th, and then they'll continue to work the Conference Committee, come to a final transportation bill that they can send to the President.

The expectation is that the bill they're talking about is a six-year bill, but only funding for the first three years. They still have to figure out the funding for the three years at the end of the bill. They are expecting that they can (inaudible) forward with that type of funding and that during the next (inaudible) years (inaudible) figure out how to fund the (inaudible) the last three years of the bill will (inaudible) they move forward into the future. So we're expecting that (inaudible) in a couple of weeks. If not, we anticipate more continuing resolution. So that's all I have on the legislative update.

 $\ I$  do have a one (inaudible) questions regarding that. I do have one other issue that Kevin was going to talk on the communication side.

On the communication side, in the past we've had a number of conversations with individual board members as well as the whole board member at the study session. I talked how we can continue to improve the flow of communication that comes through ADOT efficiently (inaudible) board members. So Kevin,

in working with his strategic communication staff, is starting to develop a strategy of looking at bi-monthly e-mail updates that will include the timely recurrent issues that are continuing to happen, give an update on where those issues are at so the Board sees that. We will continue to provide through Mary updates to the Board on press releases and significant issues that have come through (inaudible). So immediately those will continue on.

They're also going to look at creating one-page fact sheets as well as talking points that can be provided to all board members on the state of transportation (inaudible) funding and current issues, so you'll have those (inaudible) you'll be able to share when you're asked by constituents or when you're out in part of your board duties talking with other organizations.

I also want to make you aware that don't forget we have a communication team available if you have to do presentations or you have to speak at an event. They can help develop slides. They can help develop general comments and talking points that you can use. And the other thing is they're available to assist with preparing you for any regional meetings you have, your COG or NPO meetings, boards that you sit on as part of your Transportation Board responsibilities. Our communication team is available to assist in working on those issues and preparing -- helping prepare you with background data

WWW.ARIZONACOURTREPORTERS.COM GRIFFIN AND ASSOCIATES - 602.264.2230 So we've got a great team, through myself, Kevin or Mary. Work with us (inaudible) and we can get them to work on an issue that you may need. But meanwhile, we'll continue to develop a communication plan and strategy that gives you more information and more (inaudible).

MR. HAMMOND: Mr. Chair.

CHAIRMAN ANDERSON: Mr. Hammond.

MR. HAMMOND: Floyd, just in my short tenure here on the Board, I've been very impressed with ADOT's responsiveness to my questions. I don't know how often other Board members tap that resource, but it's very good, very professional and very quick.

To the point -- to the point you can anticipate

To the point -- to the point you can anticipate those issues, it would be something if you -= improvement's not the word, but it would be nice when an issue happens in an area that you know is going to be controversial that you maybe be proactive, if possible, on updating the board member. I have no problem being proactive myself. But that communication has been very good, and to the extent it can be improved, I'm all for it.

MR. ROEHRICH: Mr. Chair, Mr. Hammond, that's part of what our communication team is working on, the strategy of -- by giving you those routine updates. it keeps you current on the ongoing issues (inaudible) develop over time, brings a new issue (inaudible) we expect will help you keep current as,

1	you know, you talk to stakeholders, you talk to other people out
2	there (inaudible). We want to make sure that you have the most
3	current information available.
4	CHAIRMAN ANDERSON: Thank you, Floyd.
5	Financial report, Kristine.
6	MS. WARD: Good morning.
7	BOARD MEMBBRS: Good morning.
8	MS. WARD: I haven't seen you in a few months.
9	UNIDENTIFIED SPEAKER: Where have you been?
10	MS. WARD: I'm very happy to be here.
11	THE WITNESS: What was your name again?
12	MS. WARD: I don't want you to I don't want
13	you to pass out as soon as I say it, knowing that the financial
14	report's soming.
15	All right. So where are we with HURF? We are
16	right on the edge of going above forecast. Gas tax has been
17	moderate. Gas tax revenues have been moderate. We're looking
18	at about 6.2 percent growth year to date. Diesel has also been
19	pretty moderate growth, about 5.3 percent year to date. And
20	overall, VLT has had a strong year to date with about 7.7
21	percent growth.
22	In terms of the Regional Area Road Fund, we have
23	had our (inaudible) were about 3.7 percent above last
24	September, and we're looking at 95 million collected year to
25	date, and about 4-and-a-half percent growth. Retail sales have

WWW.ARIZONACOURTREPORTERS.COM GRIFFIN AND ASSOCIATES - 602.264.2230

1	been strong.
2	Contracting might throw you off a little when you
3	see a negative 15.5 percent. That might be scary, but that took
4	while it says (inaudible) growth, it actually should be I
5	should have put in there anticipated growth. We are only 1.1
6	percent off of forecast, and the reason that says that is
7	because there was a legislative change that changed the way our
8	contracting is taxed. So that's it's really not as scary as
9	it seems.
10	Going on, restaurant and bar, thank you for
11	eating out. 6.8 percent year to growth year to date growth.
12	The fed aid program, Floyd, you covered it. The
13	President signed it this morning, signed the
14	MR. ROEHRICH: (Inaudible.)
15	MS. WARD: The continuation through December 4th.
16	Now I will have to say I would appreciate if they would get
17	along, return these every few days. Make the financial people a
18	little antsy.
19	In terms of our debt program, we anticipate, as
20	you know, issuing about \$1.1 billion in debt over this five-year
21	program, and we (inaudible) issues you'll be seeing some
22	resolutions coming your way probably here in the next six months
23	for some bond issues.
24	Cash management, there's really nothing great to
25	say. We've only earned 662 percent on our investments

through the year, but that has its advantages as well, with about \$2 million earned.

That concludes my report, and I'd be happy to take any questions.

CHAIRMAN ANDERSON: Thank you, Ms. Ward.

Mr. Hammond.

MR. HAMMOND: Just a question, if this budget, federal budget, goes beyond the day-to-day extension and gives us two to six years, will that change our view of the need for reserves, the amounts of that sort to protect against, you know, projected defunding issues? In my short tenure on the Board, I understand we have made that fund a little more robust in anticipation of issues like that: Would this allow us to free up additional dollars to put into the program or not? Two years isn't a long time, I know.

MS, WARD: Oh, Mr. Chair, Mr. Hammond, our current target for an operating cash threshold is about \$160 million, and with regards to if we get a long-term authorization, would we look to adjust that downward, and I would not, and this is why.

The world that you have been -- and I have experienced in terms of funding in the state highway fund has been a very unusual world. Understand that, you know, half of that fund normally existed with anywhere from 2 to \$400 million as an operating cash balance. We have changed that to a hundred

WWW.ARIZONACOURTREPORTERS.COM GRIFFIN AND ASSOCIATES - 602.264.2230 -- just striving to get to \$160 million, and the basis of that number is that we are issuing contractor payments, and ranging anywhere from 35 to \$75 million in a month, and we issue our payroll, which is 11 to \$12 million every two weeks, and things like that.

And just in my tenure here, we've had repeated occasions that have nothing to actually do with the highway trust fund and the implications there, but just in the transference of money from the federal government to those reimbursements, we've had multiple occasions where, oh, I don't know, a \$68 million reimbursement is delayed. Now, this is a cause for anxiety. And so we try to ensure that we have an adequate cash balance there to deal with all of those types of elements.

MR. HAMMOND: Understood.

MR. LA RUE: Mr. Chair, if I could help,

Kristine, (inaudible) because our bond rating and our bond council, our (inaudible) debt service reserves (inaudible). Do they talk to (inaudible) about operating reserves and what we should keep (inaudible)?

MS. WARD: Mr. Chair, Member La Rue, as a matter of fact, we were just in conversations with (inaudible) this week where they asked us about our operating cash balances. They are our resolution. Do not speak to a state highway fund operating cash balance. They do speak to a couple reserve

9

10

11

12

13

14

15

16

17

18

19

20

21

22

23

24

25

Funds, one for our GAN, GAN credit, one for our HURF credit. 2 But they look to every time we provide a POS, every time we --3 they -- the rating agencies call us with questions, it is a standard question as to what our operating reserves are. Does that answer your question? 6 MR. LA RUE: Well, it does, but just shows you (inaudible) 1.1 billion bond, and so, you know, these operating reserves are probably scrutinized by the rating agency and all 8 9 of those. So it's something to -- you know, we've got to 10 seriously -- and you are. 11 MS WARD: Uh-huh\_ 12 MR. LA RUE: You're keeping your eye on it very seriously with that policy in place. 14 MS. WARD: Uh-huh. 15 MR. LA RUE: While I'd like to lower the reserves to put more work, I also know we need to balance how the rating 17 agencies look at it. So (inaudible) 1.1 billion in bonds. So it's a halance (inaudible) you guys are looking at that balance 18 19 quite well. 20 MR. ROEHRICH: Mr. Chair, 1 would like to make --21 I don't remember if I made this comment during my remarks on the 22 legislative. The highway bill, the funding that they're looking at passing, even (inaudible), year to year, it's basically the same obligation. We're going to anticipate any additional 24 25 funding that would allow us to grow the program.

> WWW.ARIZONACOURTREPORTERS.COM GRIFFIN AND ASSOCIATES - 602.264.2230

	They have talked about I know in the Senate
	bill, at one point they talked about a larger number,
	identifying the funding for that larger number, that would bring
	in more funds to the State, but they were never able to come to
	some recognition on that. So I think what Kristine and I
	(inaudible) conference committee to basically any highway bill
	that (inaudible) will be about the same funding (inaudible). If
	there's something different than that, obviously then we'll be
ļ.	able to share that once we get the final final piece of
	legislation. But at this point, I think we're expecting
	(inaudible) will be just the same funding as we basically are
	seeing today. They're keeping the current program (inaudible).
	CHAIRMAN ANDERSON: Further question or comment?
	Thank you.
	MS. WARD: Thank you.
	CHAIRMAN ANDERSON: Item six is (inaudible) the
	Multimodal Planning Division report, Mr. Kies.
	MR. KIES: Thank you, Mr. Chair. Good morning,
4	Board.
	This month, as I explained to you last month, I
,	wanted to provide the Board an update to the I-11 and
	Intermountain West corridor activities that we have currently
Y.	going on. We're approaching a year since the Board provided
9	funding for ADOT to move to the next step on this large
	cross-state project, and so I wanted to give you an update on

20.

some of the activities that you may be hearing about or soon we'll hear about.

First, first item is we concluded a two-year study in partnership with NDOT about a year ago, or now it's approaching a year-and-a-half ago, and there are two major steps that we're -- are happening to move those ideas that came out of that effort forward.

First is that there actually is a couple sessions of Interstate 11 that are under construction, and I bring that up, they happen -- they are in Nevada. It's related to the Boulder City bypass where there's a new interstate connection being constructed around Boulder City in Nevada and connecting to the bridge at Hoover Dam. But I do get calls from the public, especially in the Kingman area or Mohave County, hearing that I-11's under construction and wondering when impacts are going to happen in their area, and I do have to continuously explain that that is in Nevada and it's limited to Nevada. I just wanted you to be aware of that.

The other major effort is tier one EIS that this Board provided funding for last December, and that the bulk of my presentation will be on that activity.

So the tier one EIS, the results or the end results of this activity is the expectation that will recommend a single 2,000-foot wide corridor from Wickenburg to Nogales that will clarify the concepts and the routes of a new

WWW.ARIZONACOURTREPORTERS.COM GRIFFIN AND ASSOCIATES - 602.264.2230 transportation facility or an enhanced transportation facility that connects to Mexico in the Nogales area and provides reliable transportation relief up and through the Tucson area and potentially around the Phoenix metro area.

The goal of this activity is to obtain a record of decision on this preferred corridor from the federal government, from FHWA. What this will allow then is that all activities can be then -- future activities can be focused on that 2,000-foot wide corridor that's recommended from this activity. That could allow local communities to start planning land uses around the idea of this corridor. That could allow people to start thinking about right-of-way preservation that could happen. So it's a big event that will happen at the end of tier one. Our expectation is that within three years of publishing that's referred that as the notice of intent, we'll be getting that record of decision.

So what do we mean by a 2,000-foot wide corridor? Well, this graphic kind of showed that idea, is that if we -- what we'll be doing is working with what we call working alignments. We'll be laying out a potential transportation enhancement or idea on a route. That will be something that's reasonably expected to be what a facility like this would look like, but then we'll be recommending a 2,000-foot wide corridor, which would mean 1,000 feet on each side of wherever that working alignment turns out to be.

2.0

The working alignment is just for technical analysis, but it would -- it's not a recommended alignment that would be constructed. That would happen at the tier two process. And that is something that I continuously work with our stakeholders and agencies on to get them to understand that we're not doing a project-level environmental document. We're doing a tier one, and it's a wider corridor than people are expecting.

Also what I continuously need to remind our stakeholders in other agencies is that we're -- this analysis is going to be at what we call a GIS level analysis, meaning high level, look at data. We're not going to be doing noise analysis on the ground. We're not going to be going out in the field and locating cultural sites or mitigating cultural sites. It's more of a high-level look at these resources and making decisions about where is that appropriate 2,000-foot wide corridor based on what we know trom this level of analysis.

This is what many of our agencies expect when we get to an end of an environmental study, that's the project related where there's a defined alignment. There's the actual footprint of the project laid out on a map. Again, this is not what we're doing at this level of study, and this is, again, what we're still working with our agencies to get them to understand that the difference between a tier one and a tier two analysis.

WWW.ARIZONACOURTREPORTERS.COM GRIFFIN AND ASSOCIATES - 602.264.2230 This tier one study will recommend, again, a final corridor, and so some of these proposals that ADOT has been provided, this is some detail about a proposal that Pima County has provided us in the previous work that we did in partnership with NDOT, where the idea is maybe there's a new transportation corridor that rings around the Tucson area through a valley called Avra Valley.

You can see some of the data that Pima County provided to ADOT on this slide of how many homes this might — this would impact, what type of mitigation, how many acres would be set aside to — for this proposal. Again, this is not the detail that the tier one EIS will get to. If we were to recommend an idea like this, again, it would be a 2,000-foot wide corridor, and the details that Pima County provided us in this proposal would be dealt with at a later date in the tier two analysis.

Another idea that has been provided to us that many of you are aware of is that MAG has proposed what they call the Hassayampa Freeway. This will be vetted through this process, and portions or maybe all of this idea could be part of the recommendations out of this effort.

So with that said, what we -- what we've learned over the past 11 months or so is that we've got some challenges as we go through the tier one process. Again, we have a very complicated alternative (inaudible) process that we're going to

go through. As you see on the map, we've got a five to 50-mile wide corridor that we're working with to get down, and to get from there to a 2,000-foot corridor is going to mean that we have a lot of people that we work with, that we have to do analysis on to look at a lot of options and then come down to that recommendation.

As we've talked with stakeholders, they have let us know that they want us to have a very robust outreach effort. So we've been working on what is the scope and scale of that outreach effort that we're going to be doing over the next two years.

And then the last here on this slide is one that 1'm still working with agencies onto get them to understand that this is a new tool for Arizona. Actually, we've only had one successful tier one document get to draft a stage, and that's currently in a passenger rail study that's been done from Tucson to Phoenix, and it's at a draft tier one level right now. So this is a new tool that a lot of our agencies aren't used to.

So with that, what's the current status of the tier one EIS that this board provided us funding to move ahead on? So I just want to go through all the major activities that have been happening over the last year. The first one is when in last December, we still were not complete with the previous work that we were partnered with on NDOT. We have one last document to produce and get approved, and that's what we

WWW.ARIZONACOURTREPORTERS.COM GRIFFIN AND ASSOCIATES - 602.264.2230 call the planning environmental linkage document.

why this document was important to us was to make sure that we created it and had it approved not only by ADOT, but the Federal Highway Administration. As you may recall from our previous work is we looked at all kinds of alternatives of where a corridor like this might be located, and that map in the bottom left-hand side of the slide shows all the alternatives that have been addressed in the previous work, and I still --recently I was in a meeting in the Douglas area, and there was a question that came up as why isn't ADOT considering Interstate 11 coming to the Douglas area? And this document, it really does answer that question. It has all the documentation of all the analysis that we've done on all these alternatives and how we came to the single corridor that you see on the right side of the slide.

So this is a very helpful document as we get into the tier one and we get those questions. We -- you know, we may get questions here in the La Paz County area as to why isn't it -- why isn't I-11 in consideration in this area, but the document explains how we got from that -- all those alternatives to this single alternative.

The other thing that we did early in this year was, again, get out and talk to all of -- as many agencies that would listen to us about this process and how we should approach it, get a common expectation of the type of analysis we were

going to do and how we would get to a recommended corridor.

These are all the one-on-one meetings that we had in the winter and early spring of this year talking about our scope of work, and so all of this input led to us writing a scope of work of --so that we could communicate our expectations to a consultant team of how we intend to complete this tier one EIS.

So the second major milestone that we've completed over the last year is we wrote that scope of work, and then we had a request for proposals out to a consultant team to actually help us fulfill the work, and that was a process of putting cut an RFP, getting proposals in, having a group of people that we call the selection panel, which included ADOT, representation from MAG, PAG and the Sun Corridor NPO, all get together and look at which proposals were more favorable, go through an interview process and then recommend a certain team for selection. And then that started a negotiation period that where we work with that consultant team to get them under contract.

One other thing that happened in that time frame, whether it be good or bad, I was promoted from my previous position to the position that I'm in now, and thank you everybody for supporting me on that. However, there was the internal decision that then I know -- I've been managing all of this activity up to this point that I don't have the opportunity to continue to be the day-to-day manager of this activity, and

WWW.ARIZONACOURTREPORTERS.COM GRIFFIN AND ASSOCIATES - 602.264.2230 with the limited -- limitations that ADOT currently has for hiring new employees, we decided that we would go back out to our consultant community and hire another consultant to fulfill some of the needs that we have on this project.

So that started another consultant selection process to hire a ADOT project manager, a consultant who is going to act as our internal ADOT project manager for us, and that took awhile to get to selection. And during -- after we made that decision, we decided to put the negotiations on pause of that previous selection so that when this person comes on board, then we can include that person in those negotiations. So that provided a little more delay in getting everything going.

Another activity that we're very happy that we had the opportunity to do was through our partners at Federal Highways, we were able to bring representatives from the Indiana Department of Transportation to Arizona and have what we call a peer exchange about tier one activities. As you may not be aware, Indiana went through a tier one EIS process, or what's called Interstate 69 or I-69, which is a nearly 200-mile project from Evansville, Indiana to Indianapolis. They started this tier one EIS back in 2001. It was completed in 2007. That was a six-year duration, which gave us a little concern with our three-year schedule, but one of the powerful things about this peer exchange is that we got to learn a lot of the lessons

learned that Indiana went through, and maybe we can expedite our process based on that

Those slides on the right side of the screen show how similar their process was to what we're proposing. They did look at a -- generally a 2,000-foot wide tier one record of decision. So they worked on a two-mile wide band and then got down to a 2,000-foot wide recommended corridor, which they got a record of decision on. All of their analysis was kind of what they called a study area wide GIS format, meaning, again, high level data, which corresponds directly to what we're doing. This gave us a lot of opportunity to confirm our scope of work and also let our consultant team understand some of the lessons learned from Indiana that we're now working with in the negotiations with our consultant team.

So lastly is the consultant's notice to proceed, and I'm happy to announce that just yesterday or the day before, our ADOT PM consultant is on board, and we are very, very close to having our main team on board for the consultant activity.

ECS lets me know that either Monday or Tuesday of next week. We may have that team under contract, which then allows us to kick off everything, and so we expect by the end of the calendar year that we'll start having kickoff meetings for the tier one EIS, both internal at ADOT and with stakeholders throughout the study area.

With that said, it seems like it's taken up a

WWW.ARIZONACOURTREPORTERS.COM GRIFFIN AND ASSOCIATES - 602.264.2230 long period of time to get all of this going and get our arms around the scope of work and get our consultants on board and get everything kicked off. I do want to remind the Board that we are all -- we're still working what we call our interim corridor and moving forward with projects that are moving the interim corridor along as we continue to do all the planning work for what we're calling the ultimate corridor, which could eventually be a full interstate highway or a multimodal corridor from Hoover Dam to Nogales.

So again, just to remind the Board, there are a lot of projects that are either in the currently under construction or currently in the existing five to ten-year program that are looking to make improvements along this interim corridor as all the planning work happens for the bigger scaled project that could be quite a ways off into the future. So with that said, that was my update on the I-11 and Intermountain West corridor, and I'd be happy to answer any questions of the Board.

CHAIRMAN ANDERSON: (Inaudible.)

MS. BEAVER: (Inaudible.) Just one point that just (inaudible) public than anything. The difference between what Nevada's able to do right now is because they have a dedicated funding source.

MR. KIES: That -- Mr. Chair and Ms. Beaver, that's true. There are sort of two factors that Nevada took advantage of to get under construction with what they have now.

3

6

7

8

9

10

11

12

13

14

15

16

17

18

19

20

21

22

23

24

25

First, the idea of a Boulder City bypass has been something that they've been working on for about 20 years. They started the planning activities a couple decades ago. They worked to get environmental clearance and all of the things that we're working towards with some of the sections that we're talking about in Arizona. So when this idea of Interstate 11 came along, they were much closer to being shovel ready than we are in some of our areas of Arizona.

And then secondly, yes, you're correct, their county took advantage of a state law that allowed counties to raise or add to their gaps. Their local gas tax in Clark

3

5

8

9

10

11

13

14

15

16

17

18

19

20

21

22

23

24

county took advantage of a state law that allowed counties to raise or add to their gaps. Their local gas tax in Clark County, which is where Las Vegas is, did raise their gas tax. They called it indexing, which raises it against inflation, but yes, they took it upon Lhemselves to raise their taxes to pay for that project.

MR. LA RUE: You know, Mr. Chair, sounds like we didn't fully think through Mike's promotion before we promoted him (inaudible). Probably too late to unring that bell.

 $\label{eq:mr_KIES: Unintended (inaudible) of my} $$ presentation.$ 

MR. ROEHRICH: Mr. Chair, Mr. La Rue, (inaudible) on the director, we're happy that Mike did get the promotion, but that doesn't mean we're not going to (inaudible) 1-11.

MR. LA RUE: You know, we're going to keep pushing  $\dot{\text{I}}\text{t},$  and appreciate that we're shifting to bring somebody

WWW.ARIZONACOURTREPORTERS.COM GRIFFIN AND ASSOCIATES - 602.264.2230

from the outside in, but we've got to keep that (inaudible), MR. SELLERS: I'll just make a quick comment. Mike made this presentation to a group that I attended a couple weeks ago at Arizona (inaudible), and people requested a presentation, but in general, the main attitude was impatience. MR. KIES: Yes, and I --MR. SELLERS: That's a good word. MR. KIES: I felt it. UNIDENTIFIED SPEAKER: (Inaudible.) MR. KIES: The only other thing, Mr. Chair, that since there was discussions about that there could be a potential for a longer term transportation bill that's being debated in Congress, there are a couple items that are related to this idea of I-11 that are being considered in the conferencing of that federal bill. One is that there could be the designation of Interstate 11 from Wickenburg down to Nogales as an official act as Congress. As you may know, it's only been officially designated from Las Vegas to Wickenburg. And there's also the designation on the Nevada side where they're hoping that they get designation from Las Vegas up to Reno. And then secondly, there's the idea that some of these larger, high priority corridors may benefit from some exceptions from some of the federal requirements that require funding to be identified before you do the planning work, and

> WWW.ARIZONACOURTREPORTERS.COM GRIFFIN AND ASSOCIATES - 602.264.2230

that paragraph or language of that has been worked on over the

```
last couple weeks to see if that could be a pilot process that
     Congress is interested in. So just for you (inaudible).
 3
                    MR. HAMMOND: All right. I don't know whether it
     was ADOT or PAG. I think PAG might have collected the data on
     funding sources and then impact, and what other states have been
     doing and the amount of money if you do X, whether it's the
 7
     sales tax, gas tax, users tax. It was an excellent study that I
 8
     saw in the last 30 days, and it may have come from PAG, that
 9
     first of all, the Board should get, but should be probably --
10
     should probably get put on a web site so the public can see the
11
     various options that are available.
12
                    And the 800-pound gorilla in that study is the
13
     impact of a nickel, a dime of gas tax. That is really where,
14
     you know, the serious funds are to solve some of these
     infrastructure problems, and, you know, the -- I saw in the
16
     paper this morning, gas dropped to $1.95 a gallon in Tucson.
17
     The public is -- if there's going to be any support, and I may
18
     be in a minority on this, it has to come from the public,
19
     because I think the political environment is very clear on
20
     (inaudible), and if that's going to change or we want to change,
     it's going to have to come from the public.
22
                   So I don't know whether this speech is
     inappropriate for a board member, but we've got to find funding
23
     solutions, and that study was a real eye opener even to me. It
24
25
     pays a lot of attention to really where is the money to do
```

WWW.ARIZONACOURTREPORTERS.COM GRIFFIN AND ASSOCIATES - 602.264.2230

1	something substantive. And again, just by the look on your
2	face, Floyd, that did not come from ADOT?
3	MR. ROEHRICH: Mr. Chair, Mr. Hammond, last month
4	when we had the study session on revenues, ADOT did send out
5	MR. HAMMOND: (Inaudible.)
6	MR. ROEHRICH: (Inaudible) report. It was an
7	ACRA (phonetic) report. We did share with the board members
8.	MR. HAMMOND: Okay.
9	MR. ROEHRICH: the ACRA report on revenues
10	that was compiled around the country (inaudible)
11	MR. HAMMOND: That's exact
12	MR. ROEHRICH: separate report. I can check
13	with them to see if that
14	MR. HAMMOND: That's what I'm talking about.
15	MR. ROEHRICH: Okay.
16	MR. HAMMOND: Is that on the web site?
17	MR. ROEHRICH: I don't know off the top of my
18	head if it's on the web site. It's on ACRA's web site, because
19	that's where
20	MR. HAMMOND: Okay.
21	MR. ROEHRICH: (Inaudible), but it is reference
22	to the web site (inaudible). We can either make that a link or
23	we can also put it up. I'll look into having that.
24	MR. HAMMOND: Yeah. I thought it was very
25	objective, very fair, very informative, and the public, as much

1	as we can, needs to see that. So I (inaudible) I saw it is
2	at the study sessions
3	MS. BEAVER: Mr. Chairman, just for
4	clarification, too, when we talk about web sites (inaudible) of
5	ADOT's web site, and then there's the State Transportation
6	Board, and this would be under the State Transportation Board,
7	correct?
8	UNIDENTIFIED SPEAKER: (Inaudible_)
9	MR. HAMMOND: Sure. You were talking about the
10	ASHTO funding?
11	UNIDENTIFIED SPEAKER: (Inaudible_)
12	CHAIRMAN ANDERSON: (Inaudible.)
13	MR. HAMMOND: And I receive a lot of press
14	releases from ADOT. Could that go out on a press release if it
15	is available? Because my guess is that is a broad distribution
16	list. It's objective.
17	MR. ROEHRICH: Mr. Chair, Mr. Hammond,
18	(inaudible) look at that, but it's an actual report.
19	(Inaudible) ASHTO. I think we can post it up there and not only
20	show a copy of it, but also provide a link to ASHTO itself. We
21	have our == there's a lot of other information on there as well
22	that ASHTO has compiled. (Inaudible) red one because that was
23	what the topic was for the study session. We'll look into
24	(inaudible),
25	MR. HAMMOND: Okay,

WWW.ARIZONACOURTREPORTERS.COM GRIFFIN AND ASSOCIATES - 602.264.2230

1	MR. ROEHRICH: I don't want to commit that,
because I don't	think (inaudible) and, you know, maybe we
shouldn't have	even downloaded it and printed it for you all
without checking	g with ASHTO. I didn't do that (inaudible),
	(Speaking simultaneously.)
Į.	MS. BEAVER: (Inaudible.) Can I just clarify?
The last time we	e had a gap, a gap tax increases was in 1991?
	MR. KIES: Yes. 1 believe it was state was
raised in 1991,	and federal was raised in '92 or '93, but the
early '90s when	is the last time that the gap tax was raised.
	Mr. Chair, that concludes my MPD report:
	CHAIRMAN ANDERSON: PPAC?
	MR. KIES: PPAC agenda items. Yeah.
	The project modification items are Items 7A
through 7D, and	if the Board well, if the Board has no
questions or com	mments on the project modifications, I'd ask them
to approve Items	7A through 7D.
Ċ	CHAIRMAN ANDERSON: The Board's pleasure on
project modifica	tions 7A through 7D?
N	S. BEAVER: 1 move for approval.
C	HAIRMAN ANDERSON: Moved by Ms. Beaver.
M	R. LA RUE: Second.
	HAIRMAN ANDERSON: Second by Mr. La Rue to
approve and acce	pt project modifications Items 7A through 7D.
Further discussi	on?

```
All in favor?
 2
                    BOARD MEMBERS: Aye.
 3
                    CHAIRMAN ANDERSON: New projects.
 4
                    MR. KIES: Mr. Chair, we've got some new
 5
     projects. Our Items 7E through 7M.
 6
                    CHAIRMAN ANDERSON: Now, Mike (inaudible) the
     public about the (inaudible) memorial. Can you just elaborate a
 8
     little bit more on that (inaudible).
 9
                    MR. KIES: Oh, sure. Actually, I think I've
IO
     (inaudible). Mr. Chairman, members of the board, the Yarnell
11
     memorial project here, the project that -- State Parks came to
12
     us and asked us should we partner with them. The -- it's a
     parking lot that would allow folks to park, hike up, and they
13
14
     will be working on the trail and have a -- basically a tribute
15
     to the fallen Prescott Hotshots. So this is a project we're
     using with Transportation Enhancement Fund to fund this project,
17
     both the design of it and in the construction (inaudible)
18
     transportation. Any other questions?
19
                   CHAIRMAN ANDERSON: Questions on the project?
20
     Thank you.
21
                   UNIDENTIFIED SPEAKER: (Inaudible.)
22
                   CHAIRMAN ANDERSON: Back to new projects.
23
                   MR. KIES: Yes. New projects are Items 7E
24
    through 7M. So if there aren't any further questions or
25
     comments from the Board, I'd ask for the approval of Item 7E
```

WWW.ARIZONACOURTREPORTERS.COM GRIFFIN AND ASSOCIATES - 602.264.2230

1	through 7M.
2	MR. SELLERS: So moved
3	CHAIRMAN ANDERSON: Moved by Mr. Sellers. Second
4	by Mr. La Rue to approve new projects 7E through 7M. Further
5	discussion?
6	All in favor?
7	BOARD MEMBERS: Aye.
8	CHAIRMAN ANDERSON: Airport projects?
9	MR. KIES: Thank you, Mr. Chair. Yes. Items 7N
10	through 7U are the airport projects. There are eight of them,
11	and if there aren't any questions or comments about any of these
12	projects, I'd ask for the to approve Items 7N through 7U.
13	CHAIRMAN ANDERSON: Board's pleasure?
14	MS. BEAVER: So moved.
15	CHAIRMAN ANDERSON: Moved by Ms. Beaver.
16	MR. SELLERS: Second.
17	CHAIRMAN ANDERSON: Second by Mr. Sellers to
18	approve airport projects 7N through 7U. Further discussion?
19	All in favor?
20	BOARD MEMBERS: Aye.
21	MR. KIES: Thank you, Mr. Chair.
22	CHAIRMAN ANDERSON: Thank you (inaudible).
23	Mr. Hammit.
24	MR. HAMMIT: Thank you, Mr. Chair.
25	State engineer's report. Currently we have 127

4

5

6

8

9

10

11

12

13

14

15

16

17

18

19

20

21

22

23

24

25

```
projects under construction, totaling 792 -- did I say 700 --
     127 projects under construction totaling $792.7 million. In
     October we finalized nine projects totaling 6.9 million, and
     year to date we have totaled our final 58 projects.
 5
                    Any questions on the state engineer's report?
 6
                    CHAIRMAN ANDERSON: Questions on the report?
     Moving on to construction contracts.
 8
                   MR. HAMMIT: Thank you for approving the three
     projects on the consent agenda. We have three -- or six
10
     projects to talk about that need new justification.
11
                    The first project is in -- it's a local project
12
     in the town of Avondale. If you remember, we talked about this
13
     a little bit last month, and I asked you to postpone and come
     back with you -- this is a sign installation project. We
15
     reviewed this project. The low bid had multiple (inaudible)
16
     control items where they had a bid of zero. We reviewed this,
     asked them to respond, and we have deemed this project
17
18
     non-responsive, because they did not respond to or they bid zero
19
     on traffic control items where they're going to need traffic
     control. So after review, the department recommends rejection
     of the bid of Traffic (inaudible) Signs (inaudible), Inc. There
21
22
     will be a second motion on the rest of the project later.
23
                   CHAIRMAN ANDERSON: Moved by the first
24
     (inaudible)?
25
                   MR. HAMMIT: Yes.
```

WWW.ARIZONACOURTREPORTERS.COM GRIFFIN AND ASSOCIATES - 602.264.2230

(	CHAIRMAN ANDERSON: Staff is asking to reject the
(inaudible) Sale	es Inc. bid. Board's pleasure?
4	MR. HAMMOND: Move to accept staff's
recommendation.	
C	CHAIRMAN ANDERSON: Moved by Mr. Hammond.
N	MR. CUTHBERTSON: Second.
M	S. BEAVER: Second.
C	CHAIRMAN ANDERSON: Second by Mr. Cuthbertson to
reject (inaudibl	e) Sales, Inc. Further discussion?
(Inaudible:)	
В	OARD MEMBERS: Aye.
M	R. HAMMIT: So moving forward, now the low bid
after that on th	at project was \$154,969. The State's estimate
was \$225,030, le	aving the project under the State's estimate
\$70,061 or 31.1	percent. In looking at it, we got very good
prices in the si	gn panels, and even with the second bidder, we
got good prices	on traffic control. We have reviewed the bids,
and the departme	nt believes that this bid is a reasonable and
responsive bid a	nd would recommend award to CS Construction,
Inc.	
C	HAIRMAN ANDERSON: Board's pleasure on 9A?
М	R. LA RUE: I'd move to recommend it.
C	HAIRMAN ANDERSON: By Mr. La Rue.
M	R. SELLERS: Second.
C	HAIRMAN ANDERSON: Second by Mr. Sellers to

```
accept and approve staff's recommendation to award the contract
 1
 2
      9A to CS Construction, Inc. Further discussion?
 3
                   All in favor?
 4
                    BOARD MEMBERS: Aye.
 5
                   MR. HAMMIT: The next project is also in
     Avondale, Item 98. The low bid was $1,560,582.60. The
 7
     department's estimate was $1,277,702, or the project was over
     the State's estimate $282,880,60 or 22.1 percent. As we've
 9
     looked at it, this is a local project. It has some decorative
10
     light poles. We underestimated what those poles, those fixtures
     would be. We are - we saw because of the small quantities and
12
     higher-than-expected price with the pavement. Again, this is a
     local project funded with local funds. We have reviewed it and
13
14
     believe that it is a responsible and -- responsive and
15
     responsible bid and would recommend award to Combs Construction
16
     Company, Inc.
17
                   CHAIRMAN ANDERSON: Board's pleasure on 9B?
18
                   MR. LA RUE: I have a question. So I quess
19
     (inaudible). I move to approve.
20
                MS. BEAVER: Second.
21
                   CHAIRMAN ANDERSON: Moved by Mr. La Rue, second
22
     by Ms. Beaver to award the contract to Combs Construction
23
     Company. Further discussion?
24
                Mr. La Rue.
25
                MR. LA RUE: So I'm assuming, Dallas, your
```

WWW.ARIZONACOURTREPORTERS.COM GRIFFIN AND ASSOCIATES = 602.264.2230

recommendation, the local is accepting the bids and asking for this even though (inaudible). 3 MR. HAMMIT: That is correct. We have checked, and they have -- they're using -- they've apportioned some federal funds that are apportioned to MAG, and they're using from those funds. But yes, they are covering those (inaudible). 7 MR. LA RUE: So it's kind of in their best 8 interest to value (inaudible) in their best interest. 9 MR. HAMMIT: Yes, sir. (Inaudible.) 10 CHAIRMAN ANDERSON: Further discussion? 11 All in favor? 12 BOARD MEMBERS: Aye. 13 CHAIRMAN ANDERSON: 9C. 14 MR. HAMMIT: Thank you, Mr. Chairman. 15 Another local project in Mohave County. The project low bid was \$842,842. The State's estimate was 16 628,712 -- or 214,130 over the State's estimate of 34.1 percent. 17 18 Again, this is a local project. They took projects -- five 19 different small projects throughout Mohave County, combined them into one. There was striping in one area, a guardrail in 20 another, intersection improvements, rumble strip installation 21 and roadway widening. Because there's so many areas, we saw 22 23 higher-than-expected prices for mobilization, which increased 24 asphalt and pavement markings. We worked with (inaudible) covering the differences, just like on the last one. We have 25

reviewed the estimate, and the department believes that it is a 2 responsible and responsive bid and would recommend award to Intermountain West Civil Contractors, Inc. 4 CHAIRMAN ANDERSON: Board's pleasure on 9C? 5 MS\_ BEAVER: So moved. 6 CHAIRMAN ANDERSON: Moved by Ms. Beaver. MR. CUTHBERTSON: Second. 8 CHAIRMAN ANDERSON: Second by Mr. Cuthbertson to accept and approve staff's recommendation to award the contract 9 of 9C to Intermountain West Civil Contractors, Inc. Further 10 11 discussion? 12 All in favor? 13 BOARD MEMBERS: Aye. 14 MR. HAMMIT: Mr. Chairman, Item 9D is a project in Show Low, and in August I came to the Board and -- brought 15 16 this Board and asked the Board to postpone this. This project. the low bid was \$775,000 even. The State's estimate was 17 18 516,507.50, or \$258,498.50 over the State's estimate 50 --19 basically 50 percent. We saw -- it is a sidewalk, curb and gutter and new lights. We saw a higher-than-expected price on the concrete items due to the location, and again, they have 21 22 decorative poles. The local had to come up with the difference in funds. They took some time, but they were able to come up 23 24 with the money. The City of Show Low came back to us and said, 25 "Yes, we're ready to go." Since it had already been over 60

> WWW.ARIZONACOURTREPORTERS.COM GRIFFIN AND ASSOCIATES - 602.264.2230

1 days, we talked to the low bidder. They will honor their bid, and so with that, the staff believes that it is a reasonable and responsive bid and would recommend award KAZ Construction, Inc. 4 CHAIRMAN ANDERSON: Board's pleasure on 9D? 5 ME. CUTHBERTSON: So moved. 6 CHAIRMAN ANDERSON: Moved by Mr. Cuthbertson. 7 MR. LA RUE: Second. 8 CHAIRMAN ANDERSON: Second by Mr. La Rue to 9 accept and approve staff's recommendation to award the contract 10 for Item 9D to KAZ Construction, Inc. Further discussion? 11 MS. BEAVER: (Inaudible.) They agree to do 12 anything in writing (inaudible)? 13 MR. HAMMIT: Mr. Chairman, Ms. Beaver, yes, we did an agreement. We update the JPA, and they make the funds 14 15 available to our folks before we go to award. So yes, they have 16 made those funds available. 17 CHAIRMAN ANDERSON: Further questions on 9D? 18 If not, all in favor? 19 BOARD MEMBERS: Aye. 20 CHAIRMAN ANDERSON: 9E, Mr. Hammit. 21 MR. HAMMIT: Thank you, Mr. Chair. 22 This is a project in Casa Grande. It's a Safe Routes to School project. The low bid was \$89,549.90. State's 23 24 estimate was \$54,702. It was \$34,847.90 over the State's 25 estimate or 63.7 percent. Big percentage, but as you see, it's

8

9

10

11

12

13

14

15

16

17

18

19

20

21

22

23

24

25

```
a very low dollar amount, doing a federal project. We saw
     higher-than-expected prices for traffic control, pavement
     marking. In reviewing the bid, the department believes it is a
     responsible and responsive bid and would recommend award to
 5
     Falcone Brothers & Associates, Inc.
 6
                   CHAIRMAN ANDERSON: Board's pleasure on 9E?
 7
                   MR. HAMMOND: I'll make a motion.
 8
                    CHAIRMAN ANDERSON: Moved by Mr. Hammond.
 9
                   MS. BEAVER: Second.
10
                   CHAIRMAN ANDERSON: Second by Ms. Beaver to
     accept and approve staff's recommendation to award the contract
11
     For Item 9E to Falcone Brothers & Associates, Inc. Further
12
13
     discussion?
14
                   All in favor?
15
                   BOARD MEMBERS: Aye.
16
                   MR. HAMMIT: Mr. Chairman, the last project, 9F,
     is on State Route 86. This is a state project. Pavement
17
     preservation and some drainage improvements, putting in some
18
19
     pipes and box culverts. The low bid was $7,806,454.73. The
20
     State's estimate was $7,075,204.15. The project was over the
     State's estimate $731,250.58 or 10.3 percent. With the
22
     location, we did see higher-than-expected prices in our asphalt,
23
     concrete, the roadway excavation and our aggregate base. There
24
     is some trucking cost to get it out that far. We have reviewed
25
     the bids. The department believes it is a reasonable and
```

WWW.ARIZONACOURTREPORTERS.COM GRIFFIN AND ASSOCIATES - 602.264.2230

responsive	bid and would recommend award to Show Low
Constructi	on, Inc.
	CHAIRMAN ANDERSON: The Board's pleasure on 9F?
	MS. BEAVER: So moved.
	CHAIRMAN ANDERSON: Moved by Ms. Beaver.
	MR. SELLERS: Second.
	CHAIRMAN ANDERSON: Second by Mr. Sellers to
accept and	approve $\operatorname{staff}^{\dagger} s$ recommendation to award the contract
for 9F to	Show Low Construction, Inc. Further discussion?
	All in favor?
	BOARD MEMBERS: Aye.
	CHAIRMAN ANDERSON: Thank you, Mr. Hammit
	MR. HAMMIT: Thank you, Mr. Chair.
	CHAIRMAN ANDERSON: Item 10, (inaudible) 2016
Board (inau	udible) public hearing date and (inaudible), and
(inaudible)	you have guestions or comment and (inaudible).
	MR. LA RUE: Well, I would move it.
	CHAIRMAN ANDERSON: It's a surprise.
	MR. LA RUE: Well, no. I would move the draft
(inaudible)	, but I do have a comment once it's been seconded.
	MS. BEAVER: Second.
	(Speaking simultaneously.)
	MR. LA RUE: (Inaudible.)
	CHAIRMAN ANDERSON: Discussion?
	MR. LA RUE: Well, I think in discussion we've

heard so much about the (inaudible) we should preempt one of these (inaudible) UNIDENTIFIED SPEAKER: Second. MR. LA RUE: Invite all the (inaudible). 5 MR. ROEHRICH: Mr. Chair, Mr. La Rue, I would 6 point out that even though (inaudible) coordination, adjustments 7 can be made (inaudible) time to coordinate the arrangement. 8 It's not written in stone. 9 CHAIRMAN ANDERSON: Do we have a motion and a 10 second on this? (Inaudible.) 11 MR. ROEHRICH: I would like to make just some 12 real quick comments (inaudible). I (inaudible) everybody 13 realizes in August we're not having an official board meeting, as we did this year, but just remind the Board, we will have to 15 coordinate a telephonic meeting, because the statutory time 1.6 frame to award projects, we'll have to award projects at that 17 month so -- or at least take action on projects to ensure we 18 keep things moving along. 19 And the reciprocation, again, of the study sessions in January would be (inaudible) the suggestion for a 21 tentative five-year program, (inaudible) public hearing for (inaudible) would be to hear any final comments or adjustments 22 23 in the program that the Board hears from the study session, and 24 then, of course, we can have other topics as time permits as 25 well. So just those are my comments. I want to make sure just

> WWW.ARIZONACOURTREPORTERS.COM GRIFFIN AND ASSOCIATES - 602.264.2230

1	to remind the Board (inaudible) part of these things.
2	CHAIRMAN ANDERSON: Further questions on the
3	location (inaudible)?
4	All in favor?
5	BOARD MEMBERS: Aye.
6	CHAIRMAN ANDERSON: Opposed?
7	The motion passes.
8	Suggestions for the final meeting (inaudible) of
9	the best chairman ever?
10	MR. ROEHRICH: And a reminder, Mr. Chair, Board
11	members, that meeting will take place in Maricopa next month in
12	December.
13	MS. BEAVER: (Inaudible.)
14	CHAIRMAN ANDERSON: (Inaudible.)
15	MR. LA RUE: Mr. Chair, I do have a suggestion.
16	I don't know if it's a study session topic or further.
17	First, I want to, you know, kind of self-disclose
18	that I you know, I've been on here going on four years, and I
19	would say that over those four years, I've been very kind of
20	a little bit of tunnel vision and a little (inaudible) really
21	more focused on pavement and asphalts and lane (inaudible) and
22	those things.
23	And up here in Parker, I've had a chance to
24	dialogue with a few enforcement officers at the ports of entry
25	and things. And it's opened my eyes to say, you know you

know, much like the (inaudible) and making sure those guys are adequately funded (inaudible). I would -- I, as a board member, would like to learn more about our enforcement mechanisms across the state, our port of entries, all of those things, and how those things (inaudible) way of operation can actually roll in to making sure that our highways -- we're getting the most out of those (inaudible), the most out of our pavement, the safety and security (inaudible) traveling public, as well as given all the events happening around this globe and, you know, this unreal time period we find ourselves in, what can we do to just create a safer environment for all of us.

And I'd be interested if we have a strategic plan on that. What does that look like? How are we deploying it? What are our goals and objectives? Are there resources (inaudible). I think I've made a few votes on this board where I've (inaudible) on pavement and asphalt and those things. But I, for one would, like to have a deeper dive into that and see how we support that as a board, because I think that's critical, and as we heard earlier from the speaker about all the foreign trade, the foreign and domestic trade, this (inaudible) going forward. (Inaudible.) So I would suggest that (inaudible) figure out (inaudible) study.

MR. ROEHRICH: Mr. Chair, Mr. -- absolutely, and I'll work with Chief Lane. He's here and we'll work out exactly the mechanism for that and set it up, and it can be a regular

WWW.ARIZONACOURTREPORTERS.COM GRIFFIN AND ASSOCIATES - 602.264.2230 board meeting or a study session, just depending on how detailed you want (inaudible) or how much time you want to put into it. Study session seems probably a little bit more reasonable because then it's less formal. You got more time to really dialogue it and talk back and forth and really have good interactions. But let's put together something, (inaudible) outline what it's going to be like, and then we'll find the best time to (inaudible).

I think that's a great idea. We're seeing a lot more activity, especially at the federal level and local level and impact or emphasis on the overweight vehicle -- (inaudible) vehicle, because of the freight, commerce, the activities of it, and these enforcement remain in activities at the port of entry along the infrastructure. It does make a difference to how much damage happens to the infrastructure, and then it makes a difference how much you have to spend on preservation or (inaudible) other improvements (inaudible) upgrade and expand. So all that can relate to that. Enforcement is a key component of the safe operation. So we'll work on (inaudible). We'll find a time. Probably sometime in 2016. I don't see it happening next month.

MR. LA RUE: All right.

 $$\operatorname{MR}$.$  ROBHRICH: Definitely 2016. We'll do it as early as we can.

CHAIRMAN ANDERSON: And it might even (inaudible)

WWW.ARIZONACOURTREPORTERS.COM GRIFFIN AND ASSOCIATES - 602.264.2230

1	to one of these ports of entry to sometimes (inaudible) walking			
2	through and (inaudible) and maybe Nogales or something, but that			
3	would be (inaudible).			
4	MR. SELLERS: And, well, as a part of that topic,			
5	I guess I would like to also have some discussion around what			
6	the State's responsible for and what the federal government's			
7	responsible for and how that might differ from our state and			
8	other states.			
9	UNIDENTIFIED SPEAKER: Yes, sir.			
10	CHAIRMAN ANDERSON: Any other comments or			
11	suggestions of future board meetings?			
12	MR. ROEHRICH: Mr. Chair, members of the Board, I			
13	do have to just one last comment.			
14	I have to apologize to the Board. You're missing			
15	a lot of things that you normally have here that makes the Board			
16	go smoother, but I also want to recognize the significant role			
17	that Mary Beckley has done. She was handed a very tough			
18	situation today. She entrusted her board (inaudible) a member			
19	of ADOT staff who seemingly either lost it, misplaced it or was			
20	stolen out of his vehicle (inaudible). (Inaudible) pretty			
21	significantly in order to make this work, and the Board, you			
22	guys managed to spot this without a change of heart to either of			
23	them. So between the board and Mary, you guys did phenomenal.			
24	But that ADOT staff person (inaudible).			
25	UNIDENTIFIED SPEAKER: (Inaudible.) Thank you.			

WWW.ARIZONACOURTREPORTERS.COM GRIFFIN AND ASSOCIATES - 602.264.2230

1	UNIDENTIFIED SPEAKER: (Inaudible.)
2	(Speaking simultaneously,)
3	(End of excerpt.)
4	
5	
6	
7	
8	
9	
10	
11	
12	
13	
14	
15	
16	
17	
18	
19	
20	
21	
22	
23	
24	
25	

WWW.ARIZONACOURTREPORTERS.COM GRIFFIN AND ASSOCIATES - 602.264.2230 2016 Transportation Board Meeting Locations

Date	2016 Board Locations	Remarks
January 15	San Luis	Board Meeting & Rural Transportation Summit
January 26	Phoenix-HRDC	Study Session
February 19	Nogales	
March 18	Oro Valley	Board Meeting & Public Hearing
April 15	Phoenix	Board Meeting & Public Hearing
May 20	Flagstaff	Board Meeting & Public Hearing
May 31	Phoenix-HRDC	Study Session
June 17	Holbrook	Board adopts 5-YR Program
July 15	Camp Verde	
August	BREAK	No meeting scheduled
August 30	Phoenix-HRDC	Study Session
September 16	<b>Bullhead City</b>	
October 21	Wickenburg	
November 1	Phoenix-HRDC	Study Session
November 18	Safford	
December 16	Surprise	

A motion to adjourn the November 20, 201.	5 Board meeting was made by Jack Sellers and seconded by
Deanna Beaver. In a voice vote, the motion	n carries.
Meeting adjourned at 10:35 a.m. MST.	
	Kelly O. Anderson, Chairman
	State Transportation Board

Adjournment

Floyd P. Roehrich, Jr., Executive Officer Arizona Department of Transportation

RES. NO. 2016-01-A-001

PROJECT: 260 YV 209 H8699 / 260-A(208)S

HIGHWAY: COTTONWOOD - CAMP VERDE - MOGOLLON RIM

SECTION: Thousand Trails Rd. - Jct. I-17

ROUTE NO.: State Route 260 ENG. DIST.: Northcentral

COUNTY: Yavapai

### REPORT AND RECOMMENDATION

#### TO THE HONORABLE ARIZONA STATE TRANSPORTATION BOARD:

The Intermodal Transportation Division has made a thorough investigation concerning the establishment of new right of way as a state route and state highway for the improvement of State Route 260 within the above referenced project.

The existing alignment was first established as a state route by Resolution of the Arizona State Highway Commission, dated January 10, 1955, on Page 136 of its Official Minutes, designating the Yavapai County roadway between Camp Verde and Alternate U. S. Route 89 as State Route 279. It was then established as a state highway by Resolution 61-92, dated December 15, 1960. Additional rights of way were established as a state route and state highway for relocation and improvements through Resolutions numbered: 56-9, dated February 20, 1956; 61-138, dated April 20, 1961; 62-125, dated September 09, 1962; 64-66, dated September 15, 1964; 68-29, dated May 17, 1968; and Arizona State Transportation Board Resolution 80-14-A-63, dated December 03, 1980. It was renumbered and redesignated as State Route 260 by Resolution 89-12-A-95, dated December 15, 1989; Resolution 2000-12-A-096, dated December 15, 2000, established the State Route Plan for this corridor. Additional rights of way for various improvements along State Route 260 were established under the following Board actions: Resolution 99-01-A-005, dated January 15, 1999; Resolution 2002-03-A-009, dated March 15, 2002; Resolution 2002-09-A-048, dated September 20, 2002; Resolution 2007-03-A-022, dated March 16, 2007; and Resolution 2008-05-A-024, dated May 16, 2008. Recently, Resolution 2014-08-A-028, dated August 08, 2014, established new right of way as a state route for the above referenced project.

RES. NO. 2016-01-A-001

PROJECT: 260 YV 209 H8699 / 260-A(208)S

HIGHWAY: COTTONWOOD - CAMP VERDE - MOGOLLON RIM

SECTION: Thousand Trails Rd. - Jct. I-17

ROUTE NO.: State Route 260 ENG. DIST.: Northcentral

COUNTY: Yavapai

New right of way is now needed to accommodate design change and facilitate the imminent construction phase of the Thousand Trails Rd. - Jct. I-17 Project, for the installation of roundabouts and other improvements necessary to enhance convenience and safety for the traveling public. Accordingly, it is necessary to establish and acquire the new right of way as a state route and state highway, and that access be controlled as necessary for this improvement project.

The new right of way to be established as a state route and state highway and acquired for this improvement, to include access control as necessary, is depicted in Appendix "A" and delineated on maps and plans on file in the office of the State Engineer, Intermodal Transportation Division, Phoenix, Arizona, entitled: "Right of Way Plans of the COTTONWOOD - CAMP VERDE - MOGOLLON RIM HIGHWAY, Thousand Trails Rd. - Jct. I-17, Project 260 YV 209 H8699 / 260-A(208)S".

In the interest of public safety, necessity and convenience, I recommend that the new right of way depicted in Appendix "A" be established as a state route and state highway, and that access is controlled.

I recommend the acquisition of the new right of way, pursuant to Arizona Revised Statutes Sections 28-7092 and 28-7094, as an estate in fee, or such other interest as is required, including advance, future and early acquisition, access rights, exchanges or donations, including material for construction, haul roads and various easements necessary for or incidental to the improvements, as delineated on said maps and plans.

RES. NO. 2016-01-A-001

PROJECT: 260 YV 209 H8699 / 260-A(208)S

HIGHWAY: COTTONWOOD - CAMP VERDE - MOGOLLON RIM

SECTION: Thousand Trails Rd. - Jct. I-17

ROUTE NO.: State Route 260 ENG. DIST.: Northcentral

COUNTY: Yavapai

I further recommend the immediate establishment of existing county, town and city roadways into the state highway system as a controlled access state route and state highway which are necessary for or incidental to the improvement as delineated on said maps and plans, to be effective upon signing of this recommendation. This resolution is considered the conveying document for such existing county, town and city roadways and no further conveyance is legally required.

Pursuant to Arizona Revised Statutes Section 28-7046, I recommend the adoption of a resolution making this recommendation effective.

Respectfully submitted,

JOHN S. HALIKOWSKI, Director Arizona Department of Transportation ARIZONA DEPARTMENT OF TRANSPORTATION 205 South 17th Avenue R/W Titles Section, MD 612E Phoenix, AZ 85007-3212

January 15, 2016

RES. NO. 2016-01-A-001

PROJECT: 260 YV 209 H8699 / 260-A(208)S

HIGHWAY: COTTONWOOD - CAMP VERDE - MOGOLLON RIM

SECTION: Thousand Trails Rd. - Jct. I-17

ROUTE NO.: State Route 260 ENG. DIST.: Northcentral

COUNTY: Yavapai

### RESOLUTION OF ESTABLISHMENT

JOHN S. HALIKOWSKI, Director of the Arizona Department of Transportation, on January 15, 2016, presented and filed with the Arizona State Transportation Board his written report under Arizona Revised Statutes Section 28-7046, recommending the establishment and acquisition of new right of way as a state route and state highway for the improvement of State Route 260, as set forth in the above referenced project.

New right of way is now needed to accommodate design change and facilitate the imminent construction phase of the Thousand Trails Rd. - Jct. I-17 Project, for the installation of roundabouts and other improvements necessary to enhance convenience and safety for the traveling public. Accordingly, it is necessary to establish and acquire the new right of way as a state route and state highway, and that access be controlled as necessary for this improvement project.

The new right of way to be established as a state route and state highway and acquired for this improvement, to include access control as necessary, is depicted in Appendix "A" and delineated on maps and plans on file in the office of the State Engineer, Intermodal Transportation Division, Phoenix, Arizona, entitled: "Right of Way Plans of the COTTONWOOD - CAMP VERDE - MOGOLLON RIM HIGHWAY, Thousand Trails Rd. - Jct. I-17, Project 260 YV 209 H8699 / 260-A(208)S".

RES. NO. 2016-01-A-001

PROJECT: 260 YV 209 H8699 / 260-A(208)S

HIGHWAY: COTTONWOOD - CAMP VERDE - MOGOLLON RIM

SECTION: Thousand Trails Rd. - Jct. I-17

ROUTE NO.: State Route 260 ENG. DIST.: Northcentral

COUNTY: Yavapai

WHEREAS establishment as a state route and state highway, and acquisition of the new right of way as an estate in fee, or such other interest as required, is necessary for this improvement, with authorization pursuant to Arizona Revised Statutes Sections 28-7092 and 28-7094 to include advance, future and early acquisition, access control, exchanges, donations and material for construction, haul roads and various easements in any property necessary for or incidental to the improvements, as delineated on said maps and plans; and

WHEREAS because of these premises, this Board finds public safety, necessity and convenience require the recommended establishment and acquisition of the new right of way as a state route and state highway needed for this improvement and that access to the highway be controlled as delineated on the maps and plans; and

WHEREAS the existing county, town or city roadways as delineated on said maps and plans are hereby established as a state route and state highway by this resolution action and that no further conveying document is required; therefore, be it

RESOLVED that the recommendation of the Director is adopted and made part of this resolution; be it further

RESOLVED that the right of way depicted in Appendix "A" is hereby designated a state route and state highway, to include any existing county, town or city roadways, and that ingress and egress to and from the highway and to and from abutting, adjacent, or other lands be denied, controlled or regulated as delineated on said maps and plans. Where no access is shown, none will be allowed to exist; be it further

RES. NO. 2016-01-A-001

PROJECT: 260 YV 209 H8699 / 260-A(208)S

HIGHWAY: COTTONWOOD - CAMP VERDE - MOGOLLON RIM

SECTION: Thousand Trails Rd. - Jct. I-17

ROUTE NO.: State Route 260 ENG. DIST.: Northcentral

COUNTY: Yavapai

RESOLVED that the Director is hereby authorized to acquire by lawful means, pursuant to Arizona Revised Statutes Sections 28-7092 and 28-7094, an estate in fee, or such other interest as is required, to include advance, future and early acquisition, access rights, exchanges or donations, including material for construction, haul roads, and various easements in any property necessary for or incidental to the improvements, as delineated on said maps and plans; be it further

RESOLVED that written notice be provided to the County Board of Supervisors in accordance with Arizona Revised Statute 28-7043, and to the affected governmental jurisdictions for whose local existing roadways are being immediately established as a state route and state highway herein; be it further

RESOLVED that the Director secure an appraisal of the property to be acquired, including access rights, and that necessary parties be compensated - with the exception of any existing county, town or city roadways being immediately established herein as a state route and state highway. Upon failure to acquire said lands by other lawful means, the Director is authorized to initiate condemnation proceedings.

RES. NO. 2016-01-A-001

PROJECT: 260 YV 209 H8699 / 260-A(208)S

HIGHWAY: COTTONWOOD - CAMP VERDE - MOGOLLON RIM

SECTION: Thousand Trails Rd. - Jct. I-17

ROUTE NO.: State Route 260 ENG. DIST.: Northcentral

COUNTY: Yavapai

# CERTIFICATION

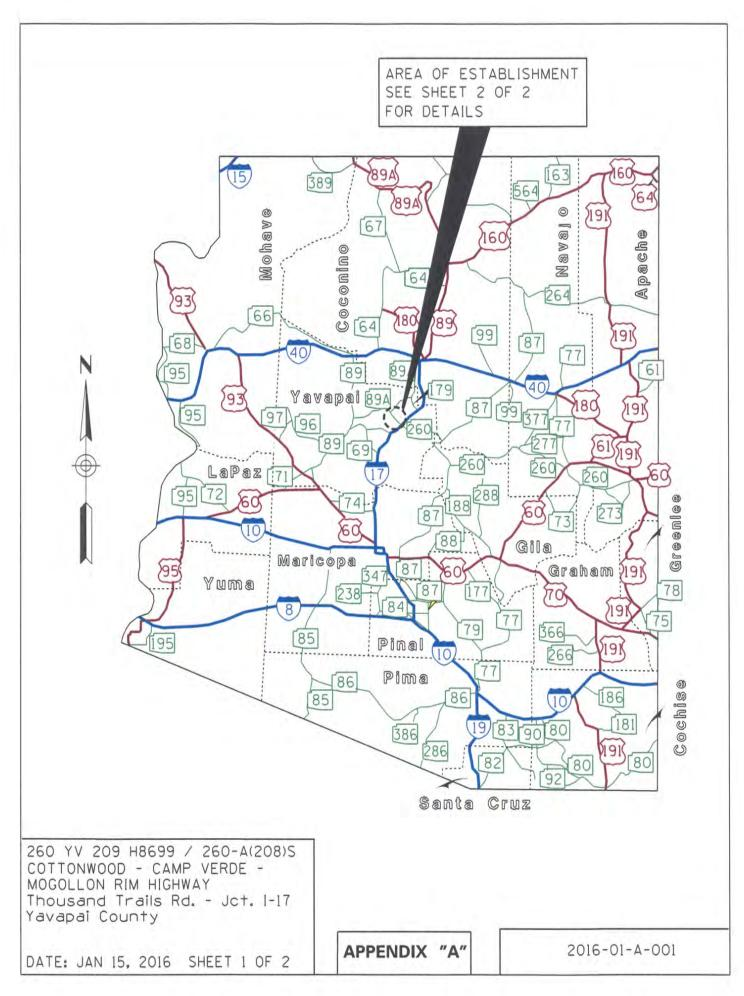
I, JOHN S. HALIKOWSKI, Director of the Arizona Department of Transportation, do hereby certify that the foregoing is a true and correct copy from the minutes of the Arizona State Transportation Board, made in official session on January 15, 2016.

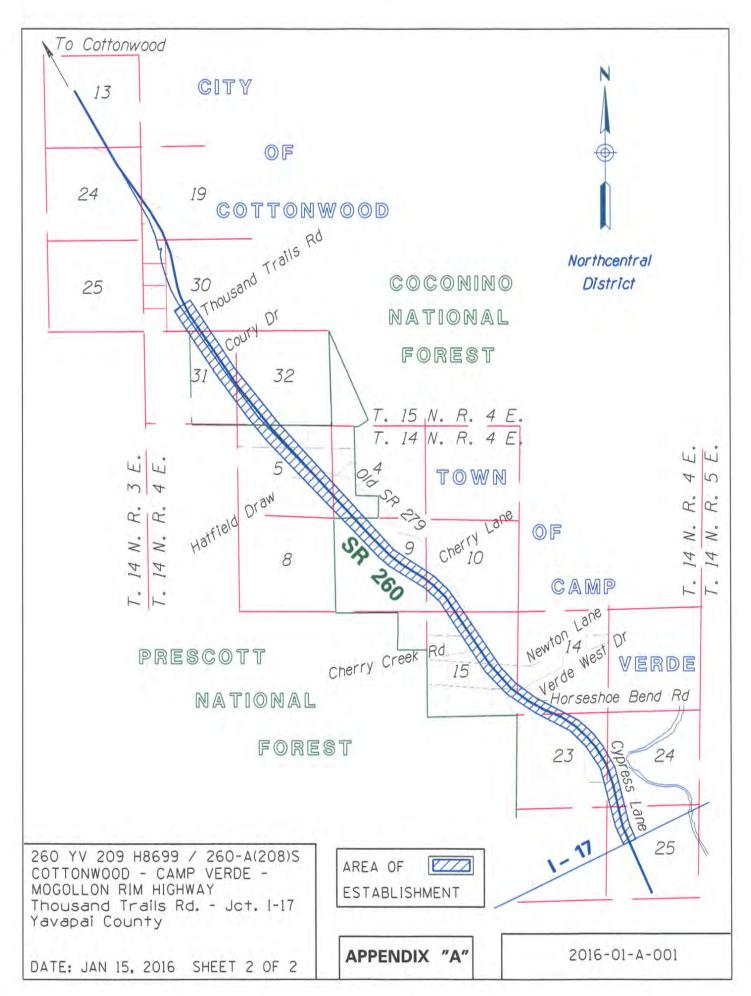
IN WITNESS WHEREOF I have hereunto set my hand and the official seal of the Arizona State Transportation Board on January 15, 2016.

JOHN S. HALIKOWSKI, Director Arizona Department of Transportation

APPROVED

Assistant Attorney General ttorney for Department of Transportation





RES. NO. 2016-01-A-002

PROJECT: 191 GH 120 H8324 / 191-B(203)T

HIGHWAY: BOWIE JUNCTION - SAFFORD

SECTION: Relation Street - Junction U. S. 70

ROUTE NO.: U. S. Route 191

ENG. DIST.: Southeast COUNTY: Graham

#### REPORT AND RECOMMENDATION

#### TO THE HONORABLE ARIZONA STATE TRANSPORTATION BOARD:

The Intermodal Transportation Division has made a thorough investigation concerning the establishment of new right of way as a state route and state highway for the improvement of U. S. Route 191 within the above referenced project.

The existing alignment was previously established as a state highway, designated State Route 81, by Resolution of the State Highway Commission, dated September 09, 1927, shown on Page 26 of its Official Minutes, and depicted on its Official Map of State Routes and State Highways, incorporated by reference therein. Additional right of way was established for the relocation of the highway by the Resolution of May 10, 1935, Page 207 of Official Thereafter, the American Association of State Highway Minutes. Officials administratively renumbered the highway; and it was redesignated as U. S. Route 666, as disclosed on Page 516 of the Official Minutes of March 29, 1938; and on Page 309 of those of August 08, 1952. For improvements at various locations, rights of way were established by the Resolution of May 31, 1957, on Page 199 of the Minutes, and by Resolution 61-121 of March 07, 1961; Resolution 69-56 of June 27, 1969; Transportation Board Resolution 92-01-A-03 of January 16, 1992; and Resolution 94-05-A-25 of May 13, 1994. All 666-numbered route designations were eliminated, and the highway redesignated U. S. Route 191 by Resolution 92-09-A-64 of September 18, 1992. Resolution 2006-03-A-013 of March 17, 2006; and Resolution 2009-11-A-067 of November 20, 2009, established right of way for improvements. Recently, Resolution 2015-07-A-031, dated July 17, 2015, established new right of way as a state route for the above referenced project.

RES. NO. 2016-01-A-002

PROJECT: 191 GH 120 H8324 / 191-B(203)T

HIGHWAY: BOWIE JUNCTION - SAFFORD

SECTION: Relation Street - Junction U. S. 70

ROUTE NO.: U. S. Route 191

ENG. DIST.: Southeast COUNTY: Graham

New right of way is now needed to accommodate design change and facilitate the imminent construction phase of the Relation Street – Junction U. S. 70 Project for upgraded pedestrian facilities and other improvements necessary to enhance convenience and safety for the traveling public. Accordingly, it is necessary to establish and acquire the new right of way as a state route and state highway, and that access be controlled as necessary for this improvement project.

The new right of way to be established as a state route and state highway and acquired for this improvement, to include access control as necessary, is depicted in Appendix "A" and delineated on maps and plans on file in the office of the State Engineer, Intermodal Transportation Division, Phoenix, Arizona, entitled: "Right of Way Plans of the BOWIE JUNCTION - SAFFORD HIGHWAY, Relation Street - Junction U. S. 70, Project 191 GH 120 H8324 / 191-B(203)T".

In the interest of public safety, necessity and convenience, I recommend that the new right of way depicted in Appendix "A" be established as a state route and state highway, and that access is controlled.

I recommend the acquisition of the new right of way, pursuant to Arizona Revised Statutes Sections 28-7092 and 28-7094, as an estate in fee, or such other interest as is required, including advance, future and early acquisition, access rights, exchanges or donations, including material for construction, haul roads and various easements necessary for or incidental to the improvements, as delineated on said maps and plans.

RES. NO. 2016-01-A-002

PROJECT: 191 GH 120 H8324 / 191-B(203)T

HIGHWAY: BOWIE JUNCTION - SAFFORD

SECTION: Relation Street - Junction U. S. 70

ROUTE NO.: U. S. Route 191

ENG. DIST.: Southeast COUNTY: Graham

I further recommend the immediate establishment of existing county, town and city roadways into the state highway system as a controlled access state route and state highway which are necessary for or incidental to the improvement as delineated on said maps and plans, to be effective upon signing of this recommendation. This resolution is considered the conveying document for such existing county, town and city roadways and no further conveyance is legally required.

Pursuant to Arizona Revised Statutes Section 28-7046, I recommend the adoption of a resolution making this recommendation effective.

Respectfully submitted,

JOHN S. HALIKOWSKI, Director Arizona Department of Transportation ARIZONA DEPARTMENT OF TRANSPORTATION 205 South 17th Avenue R/W Titles Section, MD 612E Phoenix, AZ 85007-3212

January 15, 2016

RES. NO. 2016-01-A-002

PROJECT: 191 GH 120 H8324 / 191-B(203)T

HIGHWAY: BOWIE JUNCTION - SAFFORD

SECTION: Relation Street - Junction U. S. 70

ROUTE NO.: U. S. Route 191

ENG. DIST.: Southeast COUNTY: Graham

### RESOLUTION OF ESTABLISHMENT

JOHN S. HALIKOWSKI, Director of the Arizona Department of Transportation, on January 15, 2016, presented and filed with the Arizona State Transportation Board his written report under Arizona Revised Statutes Section 28-7046, recommending the establishment and acquisition of new right of way as a state route and state highway for the improvement of U. S. Route 191, as set forth in the above referenced project.

New right of way is now needed to accommodate design change and facilitate the imminent construction phase of the Relation Street – Junction U. S. 70 Project for upgraded pedestrian facilities and other improvements necessary to enhance convenience and safety for the traveling public. Accordingly, it is necessary to establish and acquire the new right of way as a state route and state highway, and that access be controlled as necessary for this improvement project.

The new right of way to be established as a state route and state highway and acquired for this improvement, to include access control as necessary, is depicted in Appendix "A" and delineated on maps and plans on file in the office of the State Engineer, Intermodal Transportation Division, Phoenix, Arizona, entitled: "Right of Way Plans of the BOWIE JUNCTION - SAFFORD HIGHWAY, Relation Street - Junction U. S. 70, Project 191 GH 120 H8324 / 191-B(203)T".

RES. NO. 2016-01-A-002

PROJECT: 191 GH 120 H8324 / 191-B(203)T

HIGHWAY: BOWIE JUNCTION - SAFFORD

SECTION: Relation Street - Junction U. S. 70

ROUTE NO.: U. S. Route 191

ENG. DIST.: Southeast COUNTY: Graham

WHEREAS establishment as a state route and state highway, and acquisition of the new right of way as an estate in fee, or such other interest as required, is necessary for this improvement, with authorization pursuant to Arizona Revised Statutes Sections 28-7092 and 28-7094 to include advance, future and early acquisition, access control, exchanges, donations and material for construction, haul roads and various easements in any property necessary for or incidental to the improvements, as delineated on said maps and plans; and

WHEREAS because of these premises, this Board finds public safety, necessity and convenience require the recommended establishment and acquisition of the new right of way as a state route and state highway needed for this improvement and that access to the highway be controlled as delineated on the maps and plans; and

WHEREAS the existing county, town or city roadways as delineated on said maps and plans are hereby established as a state route and state highway by this resolution action and that no further conveying document is required; therefore, be it

RESOLVED that the recommendation of the Director is adopted and made part of this resolution; be it further

RESOLVED that the right of way depicted in Appendix "A" is hereby designated a state route and state highway, to include any existing county, town or city roadways, and that ingress and egress to and from the highway and to and from abutting, adjacent, or other lands be denied, controlled or regulated as delineated on said maps and plans. Where no access is shown, none will be allowed to exist; be it further

RES. NO. 2016-01-A-002

PROJECT: 191 GH 120 H8324 / 191-B(203)T

HIGHWAY: BOWIE JUNCTION - SAFFORD

SECTION: Relation Street - Junction U. S. 70

ROUTE NO.: U. S. Route 191

ENG. DIST.: Southeast COUNTY: Graham

RESOLVED that the Director is hereby authorized to acquire by lawful means, pursuant to Arizona Revised Statutes Sections 28-7092 and 28-7094, an estate in fee, or such other interest as is required, to include advance, future and early acquisition, access rights, exchanges or donations, including material for construction, haul roads, and various easements in any property necessary for or incidental to the improvements, as delineated on said maps and plans; be it further

RESOLVED that written notice be provided to the County Board of Supervisors in accordance with Arizona Revised Statute 28-7043, and to the affected governmental jurisdictions for whose local existing roadways are being immediately established as a state route and state highway herein; be it further

RESOLVED that the Director secure an appraisal of the property to be acquired, including access rights, and that necessary parties be compensated - with the exception of any existing county, town or city roadways being immediately established herein as a state route and state highway. Upon failure to acquire said lands by other lawful means, the Director is authorized to initiate condemnation proceedings.

RES. NO. 2016-01-A-002

PROJECT: 191 GH 120 H8324 / 191-B(203)T

HIGHWAY: BOWIE JUNCTION - SAFFORD

SECTION: Relation Street - Junction U. S. 70

ROUTE NO.: U. S. Route 191

ENG. DIST.: Southeast COUNTY: Graham

## CERTIFICATION

I, JOHN S. HALIKOWSKI, Director of the Arizona Department of Transportation, do hereby certify that the foregoing is a true and correct copy from the minutes of the Arizona State Transportation Board, made in official session on January 15, 2016.

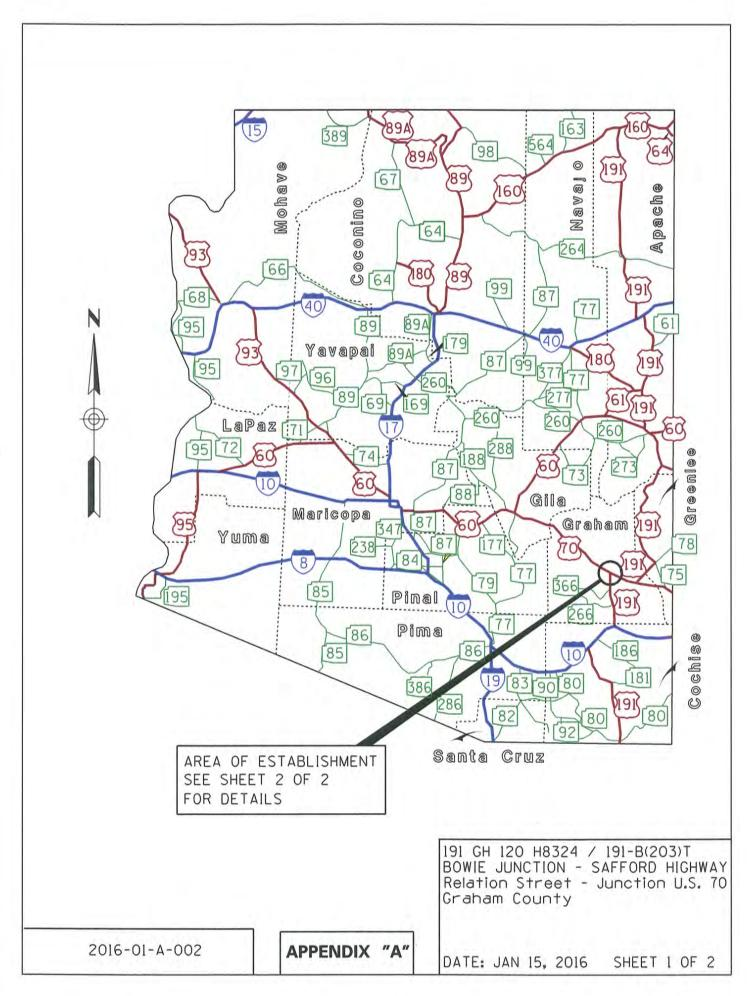
IN WITNESS WHEREOF I have hereunto set my hand and the official seal of the Arizona State Transportation Board on January 15, 2016.

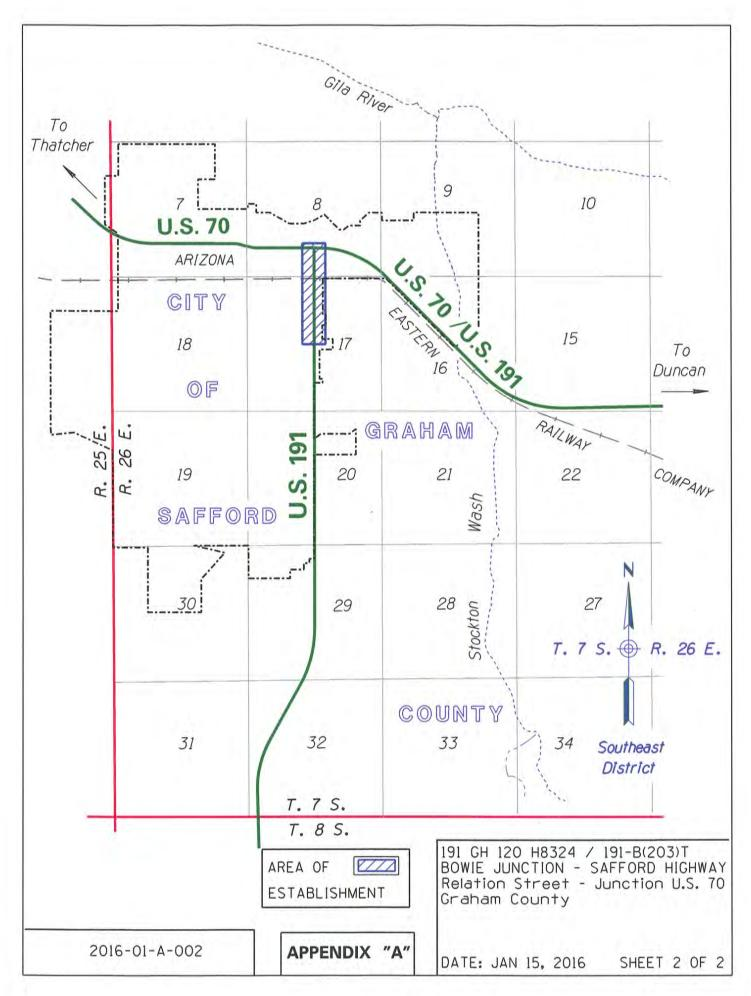
JOHN S. HALIKOWSKI, Director Arizona Department of Transportation

APPROVED

Assistant Attorney General Attorney for Department of Transportation

Date 12/30/2015





RES. NO. 2016-01-A-003

PROJECT: 010 PM 248 H8479 / 010-D(216)S

HIGHWAY: CASA GRANDE - TUCSON

SECTION: Ina Road T.I.

ROUTE NO.: Interstate Route 10

ENG. DIST.: Southcentral

COUNTY: Pima

### REPORT AND RECOMMENDATION

#### TO THE HONORABLE ARIZONA STATE TRANSPORTATION BOARD:

The Intermodal Transportation Division has made a thorough investigation concerning the establishment of new right of way as a state route and state highway for the improvement of Interstate Route 10 within the above referenced project.

The existing alignment was previously established as a state route and state highway, designated State Route 84, by Resolution of the Arizona State Highway Commission, dated September 09, 1927, shown on Page 26 of its Official Minutes, and depicted on its Official Map of State Routes and State Highways, incorporated by reference therein. The Resolution of November 03, 1931, Page 390 of the Minutes, established the location and relocation of the highway under Federal Aid Project 94. Resolutions dated June 08, 1945, on Page 70; and September 02, 1947, on Page 218 of the Minutes led to approval of the route for inclusion within the National System of Interstate Highways. The Resolution of October 06, 1950, Page 457, established new and existing right of way as a state highway for the location, relocation and alteration of the highway. For further relocation, Resolutions 62-6 and 62-7 of July 14, 1961, established additional right of way as an access controlled state highway, named the Casa Grande - Tucson Highway. Additional right of way for improvements was established by State Transportation Board Resolution 88-11-A-99 of November 18, 1988; by Resolution 89-03-A-17 of March 17, 1989; and by Resolution 98-10-A-053 of October 16, 1998. New right of way at Ina Road was established as a state route in Resolution 2013-04-A-013 of April 2013. For design change, Resolution 2014-10-A-042, dated October 10, 2014 established the project as referenced above.

RES. NO. 2016-01-A-003

PROJECT: 010 PM 248 H8479 / 010-D(216)S

HIGHWAY: CASA GRANDE - TUCSON

SECTION: Ina Road T.I.

ROUTE NO.: Interstate Route 10

ENG. DIST.: Southcentral

COUNTY: Pima

New right of way is now needed to accommodate design change and facilitate the imminent construction phase of the Ina Road T.I. Project for reconfiguration of the traffic interchange necessary to enhance convenience and safety for the traveling public. Accordingly, it is necessary to establish and acquire the new right of way as a state route and state highway, and that access be controlled as necessary for this improvement project.

The new right of way to be established as a state route and state highway and acquired for this improvement, to include access control as necessary, is depicted in Appendix "A" and delineated on maps and plans on file in the office of the State Engineer, Intermodal Transportation Division, Phoenix, Arizona, entitled: "Right of Way Plans of the CASA GRANDE - TUCSON HIGHWAY, Ina Road T.I., Project 010 PM 248 H8479 / 010-D(216)S".

In the interest of public safety, necessity and convenience, I recommend that the new right of way depicted in Appendix "A" be established as a state route and state highway, and that access is controlled.

I recommend the acquisition of the new right of way, pursuant to Arizona Revised Statutes Sections 28-7092 and 28-7094, as an estate in fee, or such other interest as is required, including advance, future and early acquisition, access rights, exchanges or donations, including material for construction, haul roads and various easements necessary for or incidental to the improvements, as delineated on said maps and plans.

RES. NO. 2016-01-A-003

PROJECT: 010 PM 248 H8479 / 010-D(216)S

HIGHWAY: CASA GRANDE - TUCSON

SECTION: Ina Road T.I.

ROUTE NO.: Interstate Route 10

ENG. DIST.: Southcentral

COUNTY: Pima

I further recommend the immediate establishment of existing county, town and city roadways into the state highway system as a controlled access state route and state highway which are necessary for or incidental to the improvement as delineated on said maps and plans, to be effective upon signing of this recommendation. This resolution is considered the conveying document for such existing county, town and city roadways and no further conveyance is legally required.

Pursuant to Arizona Revised Statutes Section 28-7046, I recommend the adoption of a resolution making this recommendation effective.

Respectfully submitted,

JOHN S. HALIKOWSKI, Director Arizona Department of Transportation ARIZONA DEPARTMENT OF TRANSPORTATION 205 South 17th Avenue R/W Titles Section, MD 612E Phoenix, AZ 85007-3212

January 15, 2016

RES. NO. 2016-01-A-003

PROJECT: 010 PM 248 H8479 / 010-D(216)S

HIGHWAY: CASA GRANDE - TUCSON

SECTION: Ina Road T.I.

ROUTE NO.: Interstate Route 10

ENG. DIST.: Southcentral

COUNTY: Pima

### RESOLUTION OF ESTABLISHMENT

JOHN S. HALIKOWSKI, Director of the Arizona Department of Transportation, on January 15, 2016, presented and filed with the Arizona State Transportation Board his written report under Arizona Revised Statutes Section 28-7046, recommending the establishment and acquisition of new right of way as a state route and state highway for the improvement of Interstate Route 10, as set forth in the above referenced project.

New right of way is now needed to accommodate design change and facilitate the imminent construction phase of the Ina Road T.I. Project for reconfiguration of the traffic interchange necessary to enhance convenience and safety for the traveling public. Accordingly, it is necessary to establish and acquire the new right of way as a state route and state highway, and that access be controlled as necessary for this improvement project.

The new right of way to be established as a state route and state highway and acquired for this improvement, to include access control as necessary, is depicted in Appendix "A" and delineated on maps and plans on file in the office of the State Engineer, Intermodal Transportation Division, Phoenix, Arizona, entitled: "Right of Way Plans of the CASA GRANDE - TUCSON HIGHWAY, Ina Road T.I., Project 010 PM 248 H8479 / 010-D(216)S".

RES. NO. 2016-01-A-003

PROJECT: 010 PM 248 H8479 / 010-D(216)S

HIGHWAY: CASA GRANDE - TUCSON

SECTION: Ina Road T.I.

ROUTE NO.: Interstate Route 10

ENG. DIST.: Southcentral

COUNTY: Pima

WHEREAS establishment as a state route and state highway, and acquisition of the new right of way as an estate in fee, or such other interest as required, is necessary for this improvement, with authorization pursuant to Arizona Revised Statutes Sections 28-7092 and 28-7094 to include advance, future and early acquisition, access control, exchanges, donations and material for construction, haul roads and various easements in any property necessary for or incidental to the improvements, as delineated on said maps and plans; and

WHEREAS because of these premises, this Board finds public safety, necessity and convenience require the recommended establishment and acquisition of the new right of way as a state route and state highway needed for this improvement and that access to the highway be controlled as delineated on the maps and plans; and

WHEREAS the existing county, town or city roadways as delineated on said maps and plans are hereby established as a state route and state highway by this resolution action and that no further conveying document is required; therefore, be it

RESOLVED that the recommendation of the Director is adopted and made part of this resolution; be it further

RESOLVED that the right of way depicted in Appendix "A" is hereby designated a state route and state highway, to include any existing county, town or city roadways, and that ingress and egress to and from the highway and to and from abutting, adjacent, or other lands be denied, controlled or regulated as delineated on said maps and plans. Where no access is shown, none will be allowed to exist; be it further

RES. NO. 2016-01-A-003

PROJECT: 010 PM 248 H8479 / 010-D(216)S

HIGHWAY: CASA GRANDE - TUCSON

SECTION: Ina Road T.I.

ROUTE NO.: Interstate Route 10

ENG. DIST.: Southcentral

COUNTY: Pima

RESOLVED that the Director is hereby authorized to acquire by lawful means, pursuant to Arizona Revised Statutes Sections 28-7092 and 28-7094, an estate in fee, or such other interest as is required, to include advance, future and early acquisition, access rights, exchanges or donations, including material for construction, haul roads, and various easements in any property necessary for or incidental to the improvements, as delineated on said maps and plans; be it further

RESOLVED that written notice be provided to the County Board of Supervisors in accordance with Arizona Revised Statute 28-7043, and to the affected governmental jurisdictions for whose local existing roadways are being immediately established as a state route and state highway herein; be it further

RESOLVED that the Director secure an appraisal of the property to be acquired, including access rights, and that necessary parties be compensated - with the exception of any existing county, town or city roadways being immediately established herein as a state route and state highway. Upon failure to acquire said lands by other lawful means, the Director is authorized to initiate condemnation proceedings.

RES. NO. 2016-01-A-003

PROJECT: 010 PM 248 H8479 / 010-D(216)S

HIGHWAY: CASA GRANDE - TUCSON

SECTION: Ina Road T.I.

ROUTE NO.: Interstate Route 10

ENG. DIST.: Southcentral

COUNTY: Pima

## CERTIFICATION

I, JOHN S. HALIKOWSKI, Director of the Arizona Department of Transportation, do hereby certify that the foregoing is a true and correct copy from the minutes of the Arizona State Transportation Board, made in official session on January 15, 2016.

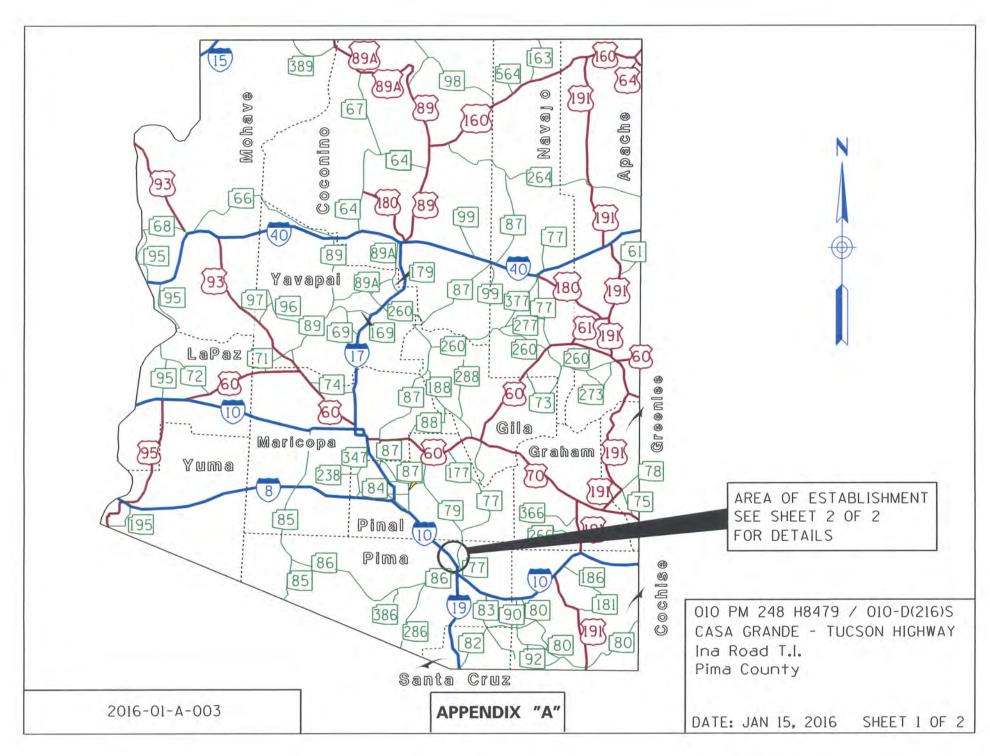
IN WITNESS WHEREOF I have hereunto set my hand and the official seal of the Arizona State Transportation Board on January 15, 2016.

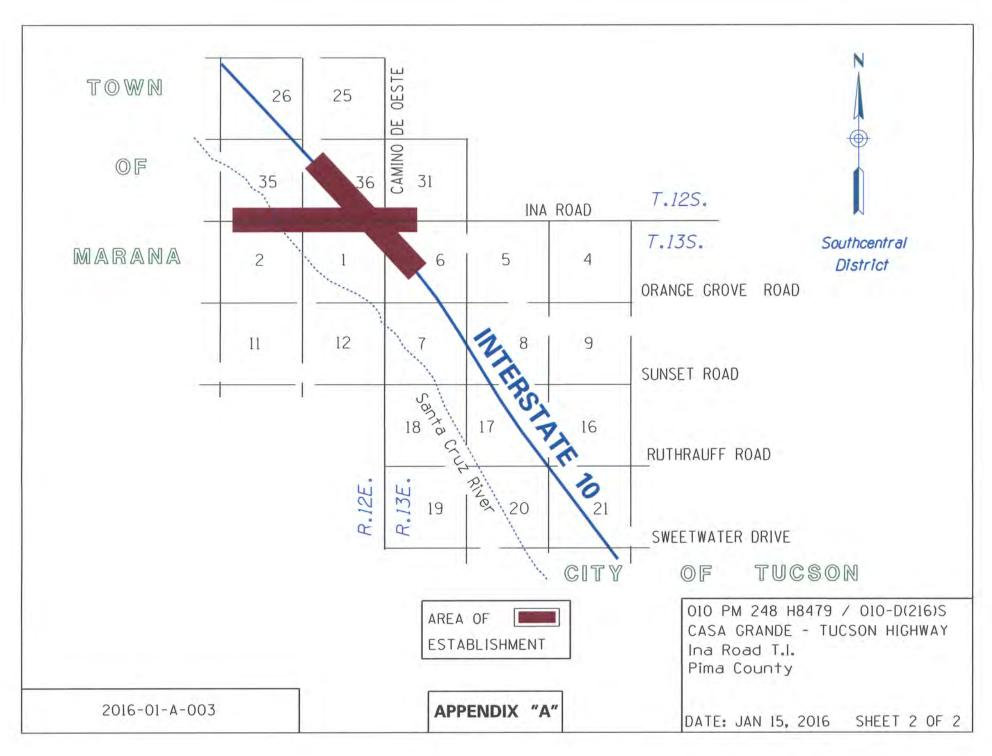
JOHN S. HALIKOWSKI, Director Arizona Department of Transportation

APPROVED

Assistant Attorney General Attorney for Department of Transportation

Date 12/30/2015





RES. NO. 2016-01-A-004

PROJECT: 040 MO 081 H8801 / 040-B(222)T

HIGHWAY: KINGMAN - ASH FORK

SECTION: Willow Springs

ROUTE NO.: Interstate Route 40

ENG. DIST.: Northwest COUNTY: Mohave

#### REPORT AND RECOMMENDATION

#### TO THE HONORABLE ARIZONA STATE TRANSPORTATION BOARD:

The Intermodal Transportation Division has made a thorough investigation concerning the establishment and improvement of a portion of Interstate Route 40 within the above referenced project.

This portion was previously recommended for inclusion within the routes of the National System of Interstate Highways by an action of the Arizona State Highway Commission, dated June 08, 1945, as disclosed on Page 70 of its Official Minutes. The highway was established as a controlled access state highway, and constructed under Project No. I-40-2(28)79 through the Commission's Resolution 67-61, dated September 06, 1967.

This project involves improvements for the existing right of way. A temporary construction easement outside the existing right of way are needed to accommodate rehabilitation of existing slopes along Interstate 40 for rockfall hazard mitigation to enhance convenience and safety for the traveling public. Accordingly, it is now necessary to establish and acquire the temporary construction easement needed.

The area of temporary construction easement required for this improvement is depicted in Appendix "A" and delineated on maps and plans on file in the office of the State Engineer, Intermodal Transportation Division, Phoenix, Arizona, entitled: "60% Design Plans, dated November, 2015, KINGMAN - ASH FORK HIGHWAY, Willow Springs, Project 040 MO 081 H8801 / 040-B(222)T"

RES. NO. 2016-01-A-004

PROJECT: 040 MO 081 H8801 / 040-B(222)T

HIGHWAY: KINGMAN - ASH FORK

SECTION: Willow Springs

ROUTE NO.: Interstate Route 40

ENG. DIST.: Northwest COUNTY: Mohave

In the interest of public safety, necessity and convenience, I recommend that the temporary construction easement depicted in Appendix "A" be acquired in order to improve this portion of Interstate Route 40.

I further recommend the acquisition of material for construction, haul roads and various easements necessary for or incidental to the improvement.

Pursuant to Arizona Revised Statutes Section 28-7046, I recommend the adoption of a resolution making this recommendation effective.

Respectfully submitted,

JOHN S. HALIKOWSKI, Director Arizona Department of Transportation ARIZONA DEPARTMENT OF TRANSPORTATION 205 South 17th Avenue R/W Titles Section, MD 612E Phoenix, AZ 85007-3212

January 15, 2016

RES. NO. 2016-01-A-004

PROJECT: 040 MO 081 H8801 / 040-B(222)T

HIGHWAY: KINGMAN - ASH FORK

SECTION: Willow Springs

ROUTE NO.: Interstate Route 40

ENG. DIST.: Northwest COUNTY: Mohave

### RESOLUTION OF ESTABLISHMENT

JOHN S. HALIKOWSKI, Director of the Arizona Department of Transportation, on January 15, 2016, presented and filed with the Arizona State Transportation Board his written report under Arizona Revised Statutes Section 28-7046, recommending the establishment of a temporary construction easement necessary for the improvement of Interstate Route 40.

This project involves improvements for the existing right of way. A temporary construction easement outside the existing right of way are needed to accommodate rehabilitation of existing slopes along Interstate 40 for rockfall hazard mitigation to enhance convenience and safety for the traveling public. Accordingly, it is now necessary to establish and acquire the temporary construction easement needed.

The areas of temporary construction easement required for this improvement are depicted in Appendix "A" and delineated on maps and plans on file in the office of the State Engineer, Intermodal Transportation Division, Phoenix, Arizona, entitled: "60% Design Plans, dated November, 2015, KINGMAN - ASH FORK HIGHWAY, Willow Springs, Project 040 MO 081 H8801 / 040-B(222)T".

WHEREAS a temporary construction easement is needed beyond the existing right of way to accommodate rehabilitation of existing slopes along Interstate 40 for rockfall hazard mitigation; and

WHEREAS because of these premises, this Board finds that public safety, necessity and convenience require the recommended improvement of said highway; therefore, be it

RES. NO. 2016-01-A-004

PROJECT: 040 MO 081 H8801 / 040-B(222)T

HIGHWAY: KINGMAN - ASH FORK

SECTION: Willow Springs

ROUTE NO.: Interstate Route 40

ENG. DIST.: Northwest COUNTY: Mohave

RESOLVED that the recommendation of the Director is adopted and made a part of this resolution; be it further

RESOLVED that the Director is hereby authorized to acquire by lawful means including condemnation authority, in accordance with Arizona Revised Statutes Section 28-7092, temporary construction easements or such other interest as is required, including material for construction, haul roads, and various easements in any property necessary for or incidental to the improvements as delineated on said maps and plans; be it further

RESOLVED that the Director compensate the necessary parties for the temporary construction easement to be acquired. Upon failure to acquire said lands by other lawful means, the Director is authorized to initiate condemnation proceedings.

RES. NO.

2016-01-A-004

PROJECT:

040 MO 081 H8801 / 040-B(222)T

HIGHWAY:

KINGMAN - ASH FORK

SECTION:

Willow Springs

ROUTE NO.:

Interstate Route 40

ENG. DIST.: Northwest

COUNTY:

Mohave

### CERTIFICATION

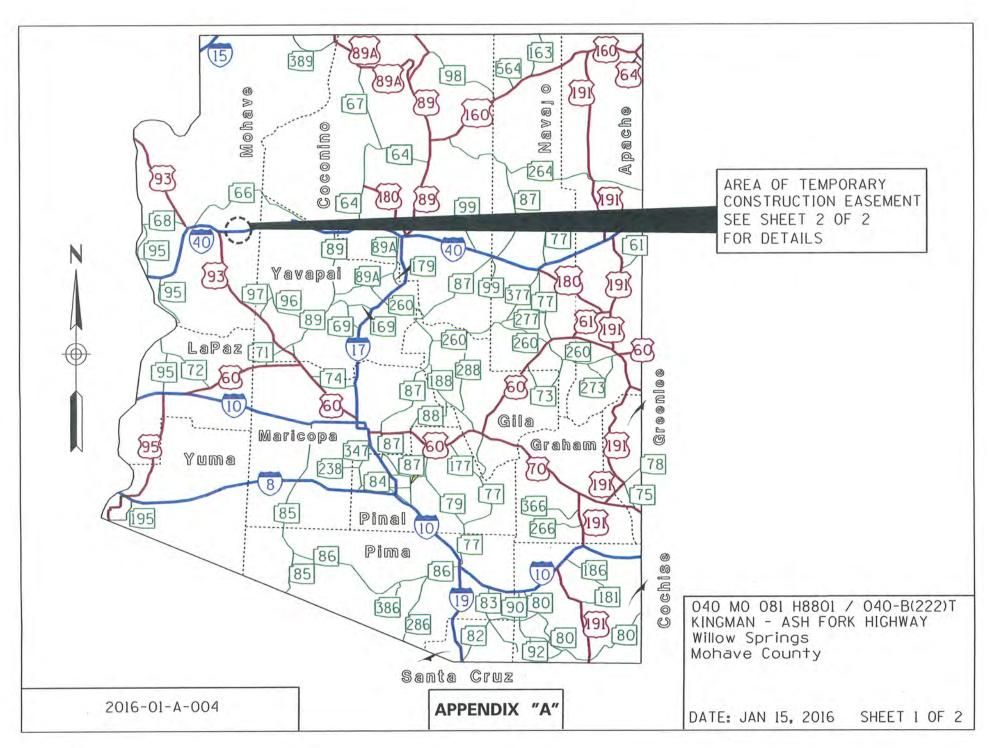
I, JOHN S. HALIKOWSKI, Director of the Arizona Department of Transportation, do hereby certify that the foregoing is a true and correct copy from the minutes of the Arizona State Transportation Board, made in official session on January 15, 2016.

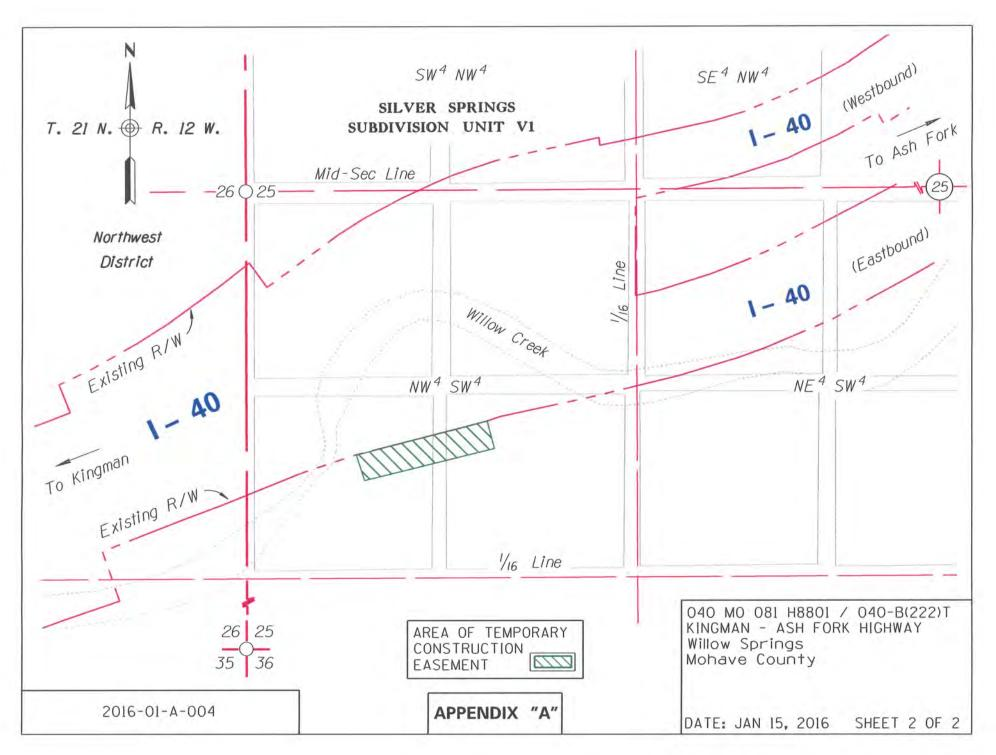
IN WITNESS WHEREOF I have hereunto set my hand and the official seal of the Arizona State Transportation Board on January 15, 2016.

> JOHN S. HALIKOWSKI, Director Arizona Department of Transportation

APPROVED

Assistant Attorney General Attorney for Department of Transportation





RES. NO. 2016-01-A-005 PROJECT: NON F.A. 80

HIGHWAY: KINGMAN - ASH FORK SECTION: Ash Fork Streets ROUTE NO.: State Route 40B

ENG. DIST.: Northwest COUNTY: Yavapai DISPOSAL: D-NW-003

#### REPORT AND RECOMMENDATION

#### TO THE HONORABLE ARIZONA STATE TRANSPORTATION BOARD:

The Intermodal Transportation Division has made a thorough investigation concerning the disposal of a portion of a right of way easement for public highway purposes originally acquired for use within the above referenced project.

The existing alignment was previously established as a state route and state highway, designated U. S. Route 66, by Resolution of the Arizona State Highway Commission, dated September 09, 1927, entered on Page 26 of its Official Minutes. Additional right of way was established as a state highway for the location, relocation, alteration and widening of the Ash Fork Streets Section of said highway by the Commission's Resolution dated March 05, 1953, set forth on Page 53 of its Official Minutes; and subsequently by the Resolution dated July 22, 1954, shown on Page 36 of the Official Minutes; and by the Resolution dated August 20, 1954, shown on Page 39 of the Official Minutes. Thereafter, Arizona State Transportation Board Resolution 84-10-A-64, dated October 26, 1984, renumbered said U. S. Route 66 as State Route 66, with the overlapping designation of State Route Business 40 within the City of Ash Fork, and eliminated the U. S. Route designation throughout Yavapai County. This portion of highway was further designated as an Arizona Historic Route by Resolution 94-12-A-66, dated December 16, 1994.

RES. NO. 2016-01-A-005 PROJECT: NON F.A. 80

HIGHWAY: KINGMAN - ASH FORK SECTION: Ash Fork Streets ROUTE NO.: State Route 40B

ENG. DIST.: Northwest COUNTY: Yavapai DISPOSAL: D-NW-003

Said portion of highway right of way easement is no longer required in the State Transportation System, nor will it be used for public highway purposes. Accordingly, I recommend that said portion of highway right of way easement be removed from the State Transportation System by vacation and extinguishment thereof.

The portion of right of way easement for public highway purposes to be vacated and extinguished was acquired by the State of Arizona, by and through its Highway Department, in that certain Grant of Easement, dated August 12, 1952, recorded April 11, 1953, in Book 14, Page 125 of Official Records, Yavapai County, Arizona. It is delineated on maps and plans on file in the office of the State Engineer, Intermodal Transportation Division, Phoenix, Arizona, entitled: "Arizona Highway Department, KINGMAN - ASH FORK HWY., Ash Fork Streets, Project NON F.A. 80", and is depicted, delineated and described in Appendix "A" attached hereto.

All other rights of way, easements and appurtenances thereto, subject to the provisions of Arizona Revised Statutes Section 28-7210, shall continue as they existed prior to the disposal of the portion of easement right of way depicted in Appendix "A".

RES. NO. 2016-01-A-005 PROJECT: NON F.A. 80

HIGHWAY: KINGMAN - ASH FORK SECTION: Ash Fork Streets ROUTE NO.: State Route 40B

ENG. DIST.: Northwest COUNTY: Yavapai DISPOSAL: D-NW-003

Pursuant to Arizona Revised Statutes Sections 28-7046, 28-7213 and 28-7214, I recommend the adoption of a resolution making this recommendation effective.

Respectfully submitted,

JOHN S. HALIKOWSKI, Director Arizona Department of Transportation ARIZONA DEPARTMENT OF TRANSPORTATION 205 South 17th Avenue R/W Titles Section, MD 612E Phoenix, AZ 85007-3212

January 15, 2016

RES. NO. 2016-01-A-005 PROJECT: NON F.A. 80

HIGHWAY: KINGMAN - ASH FORK SECTION: Ash Fork Streets ROUTE NO.: State Route 40B

ENG. DIST.: Northwest COUNTY: Yavapai DISPOSAL: D-NW-003

#### RESOLUTION OF EXTINGUISHMENT

JOHN S. HALIKOWSKI, Director of the Arizona Department of Transportation, on January 15, 2016, presented and filed with the Arizona State Transportation Board his written report under Arizona Revised Statutes Sections 28-7046, 28-7210 and 28-7214, recommending disposal of a portion of a right of way easement for public highway purposes from the State Transportation System by the vacation and extinguishment thereof.

The portion of right of way easement for public highway purposes to be vacated and extinguished was acquired by the State of Arizona, by and through its Highway Department, in that certain Grant of Easement, dated August 12, 1952, recorded April 11, 1953, in Book 14, Page 125 of Official Records, Yavapai County, Arizona. It is delineated on maps and plans on file in the office of the State Engineer, Intermodal Transportation Division, Phoenix, Arizona, entitled: "Arizona Highway Department, KINGMAN - ASH FORK HWY., Ash Fork Streets, Project NON F.A. 80", and is depicted, delineated and described in Appendix "A" attached hereto.

WHEREAS said portion of highway right of way easement is no longer needed for State transportation purposes, nor will it necessarily be used for public highway purposes; and

WHEREAS a remaining portion of right of way easement for public highway purposes is still needed for State transportation purposes and is to be used for public highway purposes; and

RES. NO. 2016-01-A-005 PROJECT: NON F.A. 80

HIGHWAY: KINGMAN - ASH FORK SECTION: Ash Fork Streets ROUTE NO.: State Route 40B

ENG. DIST.: Northwest COUNTY: Yavapai DISPOSAL: D-NW-003

WHEREAS because of these premises, this Board finds public convenience requires that said portion of highway right of way easement be removed from the State Transportation System by vacation and extinguishment; therefore be it

RESOLVED that the recommendation of the Director is adopted and made a part of this resolution; be it further

RESOLVED that the portion of right of way easement for public highway purposes no longer needed for State transportation purposes, is removed by vacation and extinguishment from the State Transportation System; be it further

RESOLVED that the vacation and extinguishment becomes effective upon recordation in the Office of the County Recorder in accordance with Arizona Revised Statutes Section 28-7213; be it further

RESOLVED that the remaining portion of the right of way easement for public highway purposes not being disposed herein shall remain in the State Transportation System for use as such.

RES. NO. 2016-01-A-005 PROJECT: NON F.A. 80

HIGHWAY: KINGMAN - ASH FORK SECTION: Ash Fork Streets ROUTE NO.: State Route 40B

ENG. DIST.: Northwest COUNTY: Yavapai DISPOSAL: D-NW-003

#### CERTIFICATION

I, JOHN S. HALIKOWSKI, Director of the Arizona Department of Transportation, do hereby certify that the foregoing is a true and correct copy from the minutes of the Arizona State Transportation Board, made in official session on January 15, 2016.

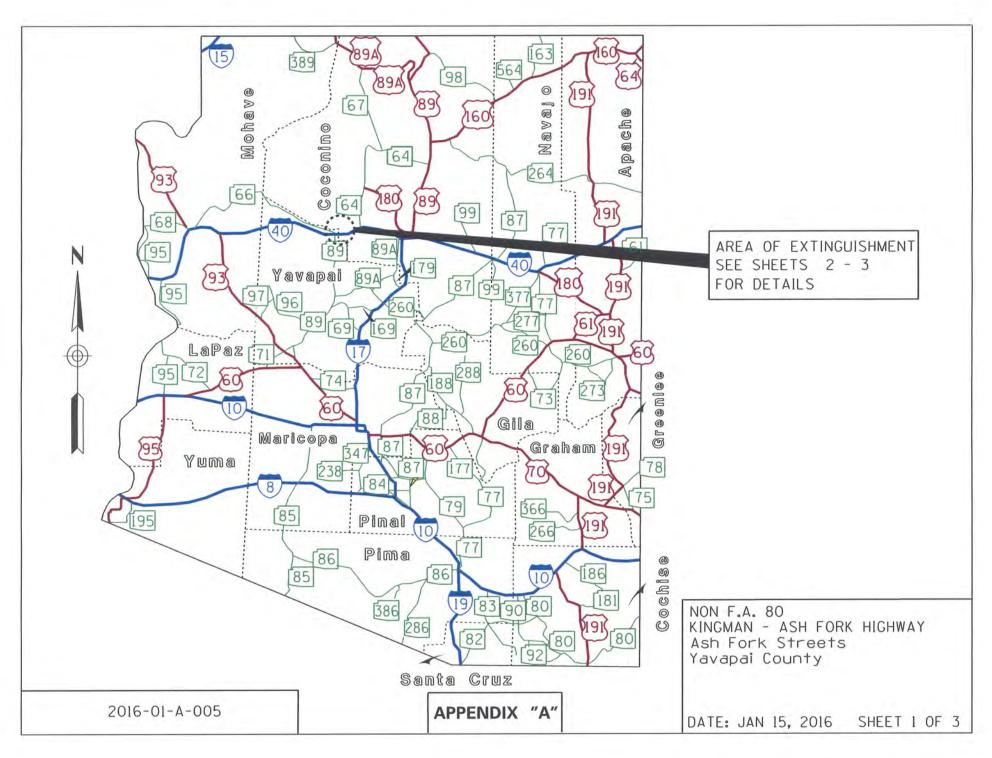
IN WITNESS WHEREOF I have hereunto set my hand and the official seal of the Arizona State Transportation Board on January 15, 2016.

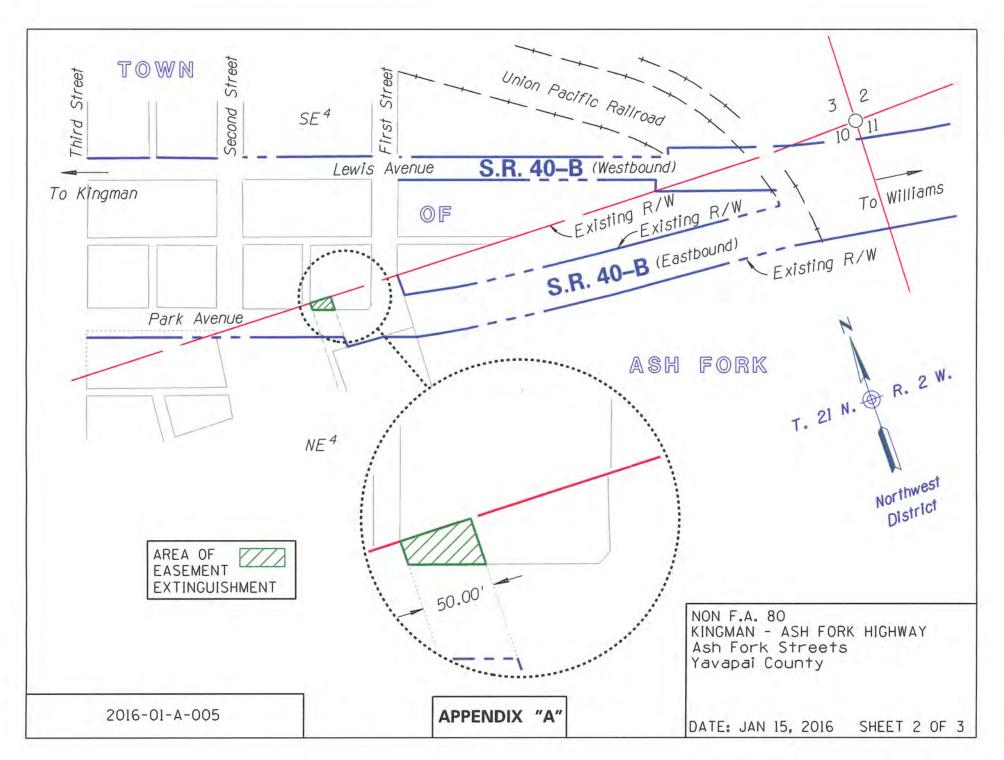
JOHN S. HALIKOWSKI, Director Arizona Department of Transportation

APPROVED

Assistant Attorney General Attorney for Department of Transportation

Date 14/30/2015





# APPENDIX "A" Legal Description

#### Resolution of Extinguishment

That portion of the perpetual easement for public highway that is described in Book 14, page 125, Official Records of Yavapai County, Arizona, located in the Northeast quarter of the Northeast quarter (NE¼NE¼) of Section 10, Township 21 North, Range 2 West, Gila and Salt River Meridian, Yavapai County, Arizona, which lies northerly of the following described line:

Commencing at a 5/8 inch rebar with washer stamped "LS 46473" 0.60 feet below ground marking the Northeast corner of said Section 10, being North 88°57'31" East 2626.63 feet from a 3 inch Yavapai County brass cap flush in concrete marking the North quarter corner of said Section 10;

thence along the North line of said Section 10 South 88°57'31" West 963.27 feet to a chain link fence on the westerly side of 1<sup>st</sup> Street:

thence along said chain link fence South 16°58'08" West 48.53 feet;

thence continuing along said chain link fence South 56°57'44" West 20.66 feet to an angle point in said fence;

thence continuing South  $56^{\circ}57'44''$  West 2.05 feet to the back of sidewalk that is on the northerly side of Park Avenue, the POINT OF BEGINNING of the line description;

thence along said back of sidewalk North 76°27'38" West 71.46 feet;

thence continuing along said back of sidewalk North 75°11'07" West and its westerly projection to the POINT OF ENDING on said North line of Section 10.

1,585 square feet, more or less.

#### SHEET 3 OF 3

# Resolution 2016-01-A-005 -- January 15, 2016 Disposal D-NW-003

RES. NO. 2016-01-A-006 PROJECT: VLT 435-701

HIGHWAY: CLARKDALE - COTTONWOOD

SECTION: Cottonwood Streets
ROUTE NO.: State Route 89A

ENG. DIST.: Northwest COUNTY: Yavapai DISPOSAL: D-NW-002 PARCEL: 13-0467

#### REPORT AND RECOMMENDATION

#### TO THE HONORABLE ARIZONA STATE TRANSPORTATION BOARD:

The Intermodal Transportation Division has made a thorough investigation concerning the disposal of a certain right of way easement for slope purposes originally acquired for use within the above referenced project.

This portion of State Route 89A, previously a county road known as the Bridgeport - Clarkdale Highway, was taken into the State Highway System and designated State Route 279 by Arizona State Highway Commission Resolution 71-90, dated September 17, 1971. Thereafter, State Transportation Board Resolution 77-01-A-03, dated January 07, 1977, redesignated and renumbered this segment as a portion of U. S. Route 89A. Additional right of way for improvements was subsequently acquired and established as a state route and state highway in Resolution 87-05-A-43, dated May 22, 1987. On March 19, 1993, through Resolution 93-02-A-08, the State Transportation Board eliminated the U. S. Route 89A designation, redesignated and renumbered the highway as State Route 89A between Prescott Valley and Flagstaff.

Said slope easement right of way is no longer required in the State Transportation System, nor will it be used for public highway purposes.

RES. NO. 2016-01-A-006 PROJECT: VLT 435-701

HIGHWAY: CLARKDALE - COTTONWOOD

SECTION: Cottonwood Streets
ROUTE NO.: State Route 89A

ENG. DIST.: Northwest COUNTY: Yavapai DISPOSAL: D-NW-002 PARCEL: 13-0467

Accordingly, I recommend that said slope easement right of way be removed from the State Transportation System by vacation and extinguishment thereof, in accordance with Arizona Revised Statute 28-7214.

The right of way easement for slope purposes to be vacated and extinguished was acquired by the instrument dated December 11, 1987, recorded March 08, 1988, in Book 2023, Page 522 of Official Records, Yavapai County, Arizona, and is delineated on maps and plans on file in the office of the State Engineer, Intermodal Transportation Division, Phoenix, Arizona, entitled: "Right of Way Plan of the CLARKDALE - COTTONWOOD HIGHWAY, Cottonwood Streets, Project No. VLT 435-701", and is described and depicted in Appendix "A" attached hereto.

All other rights of way, easements and appurtenances thereto, subject to the provisions of Arizona Revised Statutes Section 28-7210, shall continue as they existed prior to the disposal of the right of way easement for slope purposes depicted in Appendix "A".

RES. NO. 2016-01-A-006 PROJECT: VLT 435-701

HIGHWAY: CLARKDALE - COTTONWOOD SECTION: Cottonwood Streets

ROUTE NO.: Cottonwood Street:

ENG. DIST.: Northwest
COUNTY: Yavapai
DISPOSAL: D-NW-002
PARCEL: 13-0467

Pursuant to Arizona Revised Statutes Sections 28-7046, 28-7213 and 28-7214, I recommend the adoption of a resolution making this recommendation effective.

Respectfully submitted,

JOHN S. HALIKOWSKI, Director Arizona Department of Transportation ARIZONA DEPARTMENT OF TRANSPORTATION 205 South 17th Avenue R/W Titles Section, MD 612E Phoenix, AZ 85007-3212

January 15, 2016

RES. NO. 2016-01-A-006 PROJECT: VLT 435-701

HIGHWAY: CLARKDALE - COTTONWOOD

SECTION: Cottonwood Streets ROUTE NO.: State Route 89A

ENG. DIST.: Northwest COUNTY: Yavapai DISPOSAL: D-NW-002 PARCEL: 13-0467

#### RESOLUTION OF EXTINGUISHMENT

JOHN S. HALIKOWSKI, Director of the Arizona Department of Transportation, on January 15, 2016, presented and filed with the Arizona State Transportation Board his written report under Arizona Revised Statutes Sections 28-7046, 28-7210 and 28-7214, recommending disposal of a certain right of way easement for slope purposes from the State Transportation System by the vacation and extinguishment thereof.

The right of way easement for slope purposes to be vacated and extinguished was acquired by the instrument dated December 11, 1987, recorded March 08, 1988, in Book 2023, Page 522 of Official Records, Yavapai County, Arizona, and is delineated on maps and plans on file in the office of the State Engineer, Intermodal Transportation Division, Phoenix, Arizona, entitled: "Right of Way Plan of the CLARKDALE - COTTONWOOD HIGHWAY, Cottonwood Streets, Project No. VLT 435-701", and is described and depicted in Appendix "A" attached hereto.

WHEREAS said slope easement right of way is no longer needed for State transportation purposes nor will it be used for public highway purposes; and

WHEREAS because of these premises, this Board finds public convenience requires that said slope easement right of way be removed by vacation and extinguishment from the State Transportation System; therefore be it

RES. NO. 2016-01-A-006 PROJECT: VLT 435-701

HIGHWAY: CLARKDALE - COTTONWOOD

SECTION: Cottonwood Streets ROUTE NO.: State Route 89A

ENG. DIST.: Northwest COUNTY: Yavapai DISPOSAL: D-NW-002 PARCEL: 13-0467

RESOLVED that the recommendation of the Director is adopted and made a part of this resolution; be it further

RESOLVED that the vacation and extinguishment becomes effective upon recordation in the Office of the County Recorder in accordance with Arizona Revised Statutes Section 28-7213; be it further

RESOLVED that the right of way easement for slope purposes is removed by vacation and extinguishment from the State Transportation System.

RES. NO. 2016-01-A-006 PROJECT: VLT 435-701

HIGHWAY: CLARKDALE - COTTONWOOD

SECTION: Cottonwood Streets
ROUTE NO.: State Route 89A

ENG. DIST.: Northwest COUNTY: Yavapai DISPOSAL: D-NW-002 PARCEL: 13-0467

## CERTIFICATION

I, JOHN S. HALIKOWSKI, Director of the Arizona Department of Transportation, do hereby certify that the foregoing is a true and correct copy from the minutes of the Arizona State Transportation Board, made in official session on January 15, 2016.

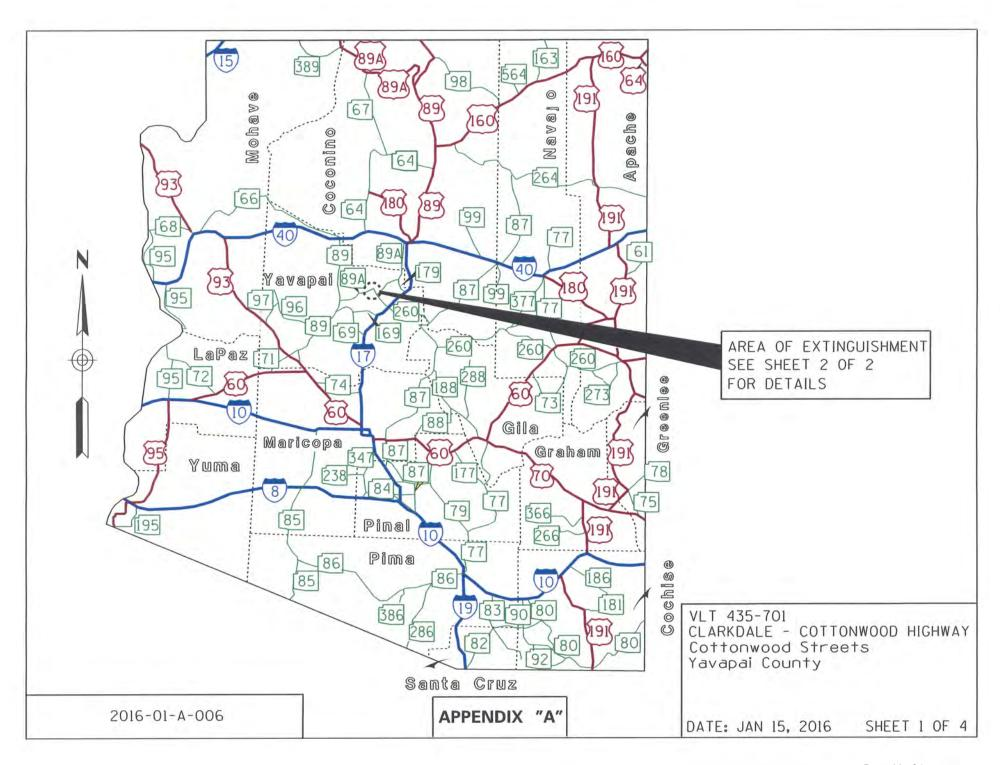
IN WITNESS WHEREOF I have hereunto set my hand and the official seal of the Arizona State Transportation Board on January 15, 2016.

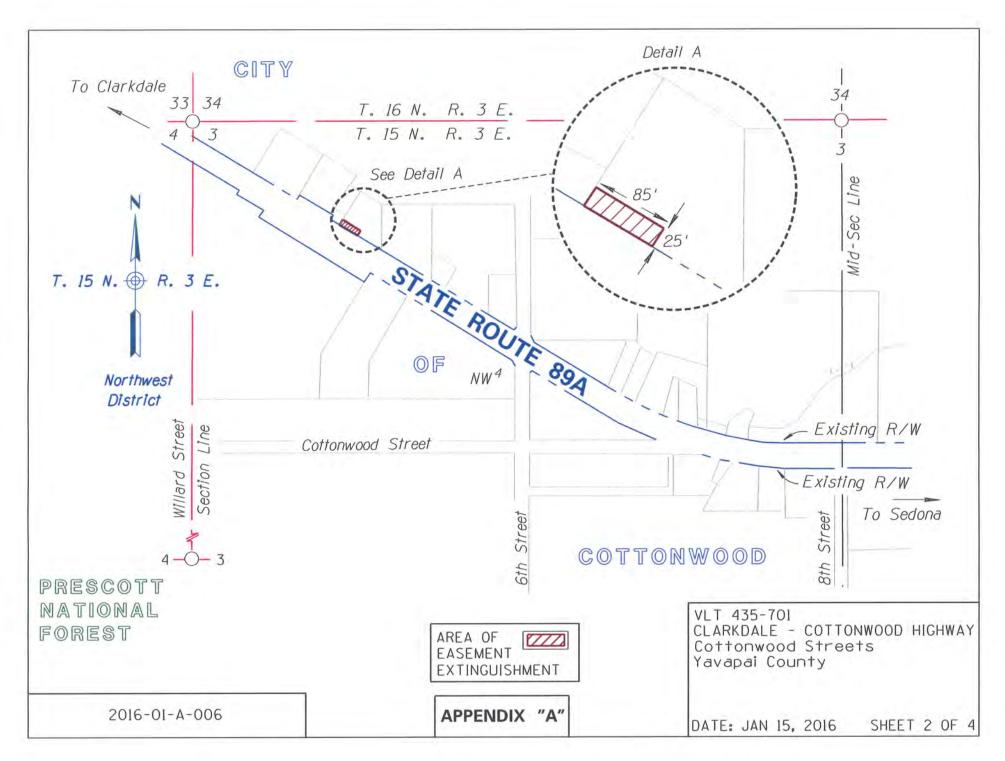
JOHN S. HALIKOWSKI, Director Arizona Department of Transportation

APPROVED

Assistant Attorney General
Attorney for Department
of Transportation

Date 12/30/2015





# APPENDIX "A" Legal Description

#### Resolution of Extinguishment

The existing slope easement for State Route 89A (PRESCOTT - FLAGSTAFF HIGHWAY), that was acquired by easement dated December 11, 1987, and recorded March 8, 1988 in Book 2023, Page 522, official records of the Yavapai County Recorder, Arizona, located in the Northwest quarter (NW4) of Section 3, Township 15 North, Range 3 East, Gila and Salt River Meridian, Yavapai County, Arizona, described as:

That portion of the following described property in the Northwest quarter of the Northwest quarter (NW4NW4) of Section 3, Township 15 North, Range 3 East of the Gila and Salt River Meridian, Yavapai County, Arizona, which lies within the tract of land described below under "Tract Description":

# Property Description:

A tract of land in the Northwest quarter of the Northwest quarter (NW4NW4) of Section 3, Township 15 North, Range 3 East of the Gila and Salt River Meridian, Yavapai County, Arizona, described as follows:

Commencing at a point on the East line of said Northwest quarter of the Northwest quarter (NW4NW4) that lies South 857.64 feet (measured) 864.00 feet (record) from the Northeast corner of said Northwest quarter of the Northwest quarter (NW4NW4) and is on the northerly 50.00-foot right of way line of U.S. 89A (CLARKDALE-COTTONWOOD HIGHWAY); thence North 58°30′32″ West (North 58°30′00″ West, record) 633.30 feet along said right of way line to the point of beginning; thence North 58°30′00″ West, 254.00 feet along said right of way line; thence North 31°30′00″ East, 160.30 feet; thence South 58°30′00″ East 155.80 feet; thence South 188.00 feet to the point of beginning.

EXCEPTING THEREFROM the following described parcel being a portion of the above-described property:

(continued)

### SHEET 3 OF 4

Resolution 2016-01-A-006 -- January 15, 2016 Disposal D-NW-002 Commencing at a point on the East line of said Northwest quarter of the Northwest quarter (NW½NW½) that lies South 857.64 feet (measured) 864.00 feet (record) from the Northeast corner of said Northwest quarter of the Northwest quarter (NW¼NW¼) and is on the northerly 50.00 foot right of way line of said U.S. 89A; thence North 58°30′32″ West (North 58°30′00″ West, record), along said right of way line, a distance of 836.30 feet to the point of beginning; thence continue North 58°30′32″ West, along said right of way line, a distance of 51.00 feet; thence North 31°29′28″ East (North 31°30′00″ East, record), a distance of 160.03 feet; thence South 58°30′32″ East (South 58°30″00″ East, record), a distance of 51.00 feet; thence South 31°29′28″ West, a distance of 160.03 feet to the point of beginning.

# Tract Description:

Commencing at the Northwest corner of said Section 3; thence South 00°18'11" West 117.47 feet along the West line of said Section 3 to the centerline of said U.S. 89A; thence South 58°31'04" East 667.46 feet along said centerline; thence North 31°28′56" East 50.00 feet to the point of beginning on the North right of way line of said U.S. 89A at its intersection with the northwesterly line of the property described above; 31°28′56″ East 25.00 feet continuing North along thence South 58°31'04" East 85.00 feet; northwesterly line; thence South 31°28'56" West 25.00 feet to the North right of way line of said U.S. 89A; thence North 58°31'04" West 85.00 feet along said North right of way line to the point of beginning.

2,125 square feet, more or less

cq 12/14/2015

#### SHEET 4 OF 4

Resolution 2016-01-A-006 -- January 15, 2016 Disposal D-NW-002

RES. NO. 2016-01-A-007

PROJECT: 077 GI 156 H8559 / 077-A(212)T
HIGHWAY: TUCSON - ORACLE JUNCTION - GLOBE
SECTION: MP 156.8 Rockfall Hazard Mitigation

ROUTE NO.: State Route 77

ENG. DIST.: Southeast

COUNTY: Gila

### REPORT AND RECOMMENDATION

#### TO THE HONORABLE ARIZONA STATE TRANSPORTATION BOARD:

The Intermodal Transportation Division has made a thorough investigation concerning the establishment of new right of way as a state highway for the improvement of State Route 77 within the above referenced project.

The existing alignment, previously a county road in Pinal and Gila Counties, was established as a state route by Resolution of the Arizona State Highway Commission, dated May 19, 1938, entered on Page 559 of its Official Minutes. It was subsequently established as a state highway and designated as State Route 77 by the Resolution dated June 20, 1938, shown on Page 620 of said Additional right of way for the location, relocation, Minutes. alteration and widening of the Winkelman - Globe Highway was established as a state highway by the Resolution dated January 21, 1954, as set forth on Page 349 of the Official Minutes. Thereafter, the Arizona State Transportation Board established the highway as an Arizona Scenic Road, designated the Copper Corridor Scenic Road by Resolution 2008-10-C-048, dated October Most recently, Resolution 2014-12-A-049, dated 2008. December 12, 2014, established new right of way as a state route under the above referenced project.

New right of way is now needed to facilitate the imminent construction phase of the MP 156.8 Rockfall Hazard Mitigation Project to reduce and stabilize high rock faces along State Route 77, necessary to enhance convenience and safety for the traveling public.

RES. NO. 2016-01-A-007

PROJECT: 077 GI 156 H8559 / 077-A(212)T
HIGHWAY: TUCSON - ORACLE JUNCTION - GLOBE
SECTION: MP 156.8 Rockfall Hazard Mitigation

ROUTE NO.: State Route 77

ENG. DIST.: Southeast

COUNTY: Gila

Accordingly, it is necessary to establish and acquire the new right of way as a state highway for this improvement project.

The new right of way to be established as a state highway and acquired for necessary improvements is depicted in Appendix "A" and delineated on maps and plans on file in the office of the State Engineer, Intermodal Transportation Division, Phoenix, Arizona, entitled: "Right of Way Plans of the TUCSON - ORACLE JUNCTION - GLOBE HIGHWAY, MP 156.8 Rockfall Hazard Mitigation, Project 077 GI 156 H8559 / 077-A(212)T".

In the interest of public safety, necessity and convenience, I recommend that the new right of way depicted in Appendix "A" be established as a state highway.

I recommend the acquisition of the new right of way, pursuant to Arizona Revised Statutes Sections 28-7092 and 28-7094, an estate in fee, or such other interest as required, to include advance, future and early acquisition, exchanges, donations or such other interest as is required, including material for construction, haul roads and various easements necessary for or incidental to the improvements as delineated on said maps and plans.

I further recommend the immediate establishment of existing county, town and city roadways into the state highway system as a state highway which are necessary for or incidental to the improvement as delineated on said maps and plans, to be effective upon signing of this recommendation. This resolution is considered the conveying document for such existing county, town and city roadways and no further conveyance is legally required.

RES. NO. 2016-01-A-007

077 GI 156 H8559 / 077-A(212)T PROJECT: HIGHWAY: TUCSON - ORACLE JUNCTION - GLOBE SECTION: MP 156.8 Rockfall Hazard Mitigation ROUTE NO.: State Route 77
ENG. DIST.: Southeast

COUNTY: Gila

Pursuant to Arizona Revised Statutes Section 28-7046, I recommend the adoption of a resolution making this recommendation effective.

Respectfully submitted,

JOHN S. HALIKOWSKI, Director Arizona Department of Transportation ARIZONA DEPARTMENT OF TRANSPORTATION 205 South 17th Avenue R/W Titles Section, MD 612E Phoenix, AZ 85007-3212

January 15, 2016

RES. NO. 2016-01-A-007

PROJECT: 077 GI 156 H8559 / 077-A(212)T
HIGHWAY: TUCSON - ORACLE JUNCTION - GLOBE
SECTION: MP 156.8 Rockfall Hazard Mitigation

ROUTE NO.: State Route 77

ENG. DIST.: Southeast

COUNTY: Gila

### RESOLUTION OF ESTABLISHMENT

JOHN S. HALIKOWSKI, Director of the Arizona Department of Transportation, on January 15, 2016, presented and filed with the Arizona State Transportation Board his written report under Arizona Revised Statutes Section 28-7046, recommending the establishment and acquisition of new right of way as a state highway for the improvement of State Route 77, as set forth in the above referenced project.

New right of way is now needed to facilitate the imminent construction phase of the MP 156.8 Rockfall Hazard Mitigation Project to reduce and stabilize high rock faces along State Route 77, necessary to enhance convenience and safety for the traveling public. Accordingly, it is necessary to establish and acquire the new right of way as a state highway for this improvement project.

The new right of way to be established as a state highway and acquired for this improvement is depicted in Appendix "A" and delineated on maps and plans on file in the office of the State Engineer, Intermodal Transportation Division, Phoenix, Arizona, entitled: "Right of Way Plans of the TUCSON - ORACLE JUNCTION - GLOBE HIGHWAY, MP 156.8 Rockfall Hazard Mitigation, Project 077 GI 156 H8559 / 077-A(212)T".

RES. NO. 2016-01-A-007

PROJECT: 077 GI 156 H8559 / 077-A(212)T
HIGHWAY: TUCSON - ORACLE JUNCTION - GLOBE
SECTION: MP 156.8 Rockfall Hazard Mitigation

ROUTE NO.: State Route 77

ENG. DIST.: Southeast

COUNTY: Gila

WHEREAS establishment as a state highway, and acquisition of the new right of way as an estate in fee, or such other interest as required, is necessary for this improvement, with authorization pursuant to Arizona Revised Statutes Sections 28-7092 and 28-7094, to include advance, future and early acquisition, exchanges and donations, including material for construction, haul roads and various easements in any property necessary for or incidental to the improvements as delineated on said maps and plans; and

WHEREAS because of these premises, this Board finds public safety, necessity and convenience require the recommended establishment and acquisition of the new right of way as a state highway needed for this improvement; and

WHEREAS the existing county, town or city roadways as delineated on said maps and plans are hereby established as a state highway by this resolution action and that no further conveying document is required; therefore, be it

RESOLVED that the recommendation of the Director is adopted and made part of this resolution; be it further

RESOLVED that the right of way depicted in Appendix "A" is hereby designated a state highway, to include any existing county, town or city roadways necessary for or incidental to the improvements as delineated on said maps and plans; be it further

RES. NO. 2016-01-A-007

PROJECT: 077 GI 156 H8559 / 077-A(212)T
HIGHWAY: TUCSON - ORACLE JUNCTION - GLOBE
SECTION: MP 156.8 Rockfall Hazard Mitigation

ROUTE NO.: State Route 77

ENG. DIST.: Southeast

COUNTY: Gila

RESOLVED that the Director is hereby authorized to acquire by lawful means, pursuant to Arizona Revised Statutes Sections 28-7092 and 28-7094, an estate in fee, or such other interest as required, to include advance, future and early acquisition, exchanges and donations, including material for construction, haul roads and various easements in any property necessary for or incidental to the improvements as delineated on said maps and plans; be it further

RESOLVED that written notice be provided to the County Board of Supervisors in accordance with Arizona Revised Statute 28-7043, and to the affected governmental jurisdictions for whose local existing roadways are being immediately established as a state highway herein; be it further

RESOLVED that the Director secure an appraisal of the property to be acquired and that necessary parties be compensated - with the exception of any existing county, town or city roadways being immediately established herein as a state highway. Upon failure to acquire said lands by other lawful means, the Director is authorized to initiate condemnation proceedings.

RES. NO. 2016-01-A-007

PROJECT: 077 GI 156 H8559 / 077-A(212)T HIGHWAY: TUCSON - ORACLE JUNCTION - GLOBE MP 156.8 Rockfall Hazard Mitigation SECTION:

ROUTE NO.: State Route 77

ENG. DIST.: Southeast

COUNTY: Gila

#### CERTIFICATION

I, JOHN S. HALIKOWSKI, Director of the Arizona Department of Transportation, do hereby certify that the foregoing is a true and correct copy from the minutes of the Arizona State Transportation Board, made in official session on January 15, 2016.

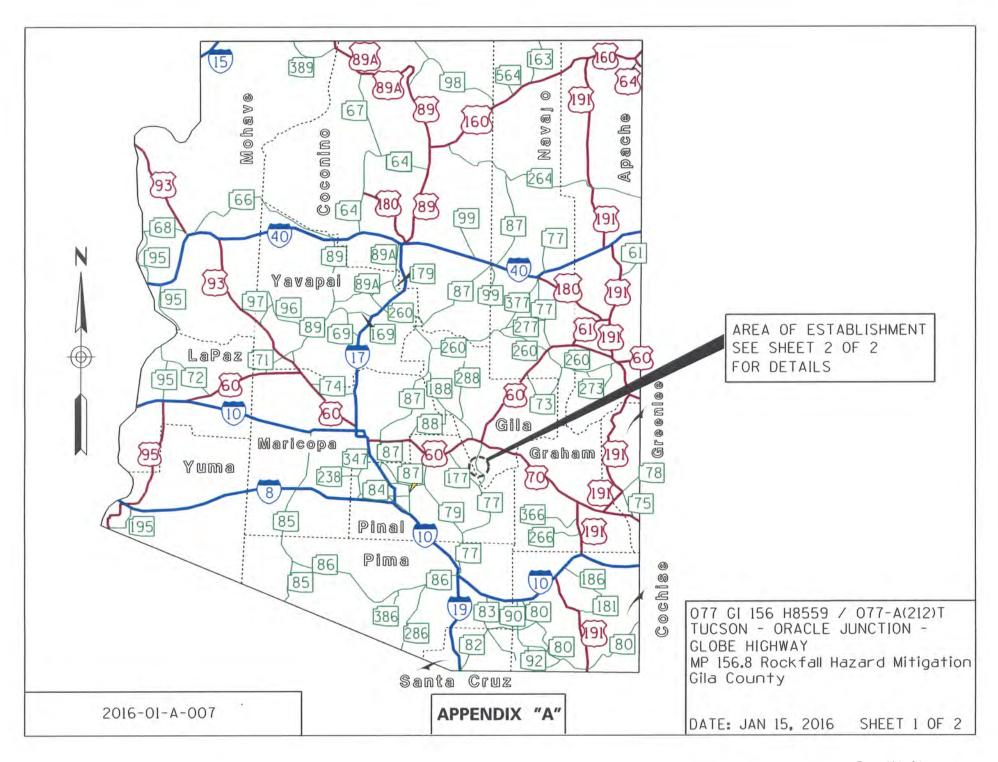
IN WITNESS WHEREOF I have hereunto set my hand and the official seal of the Arizona State Transportation Board on January 15, 2016.

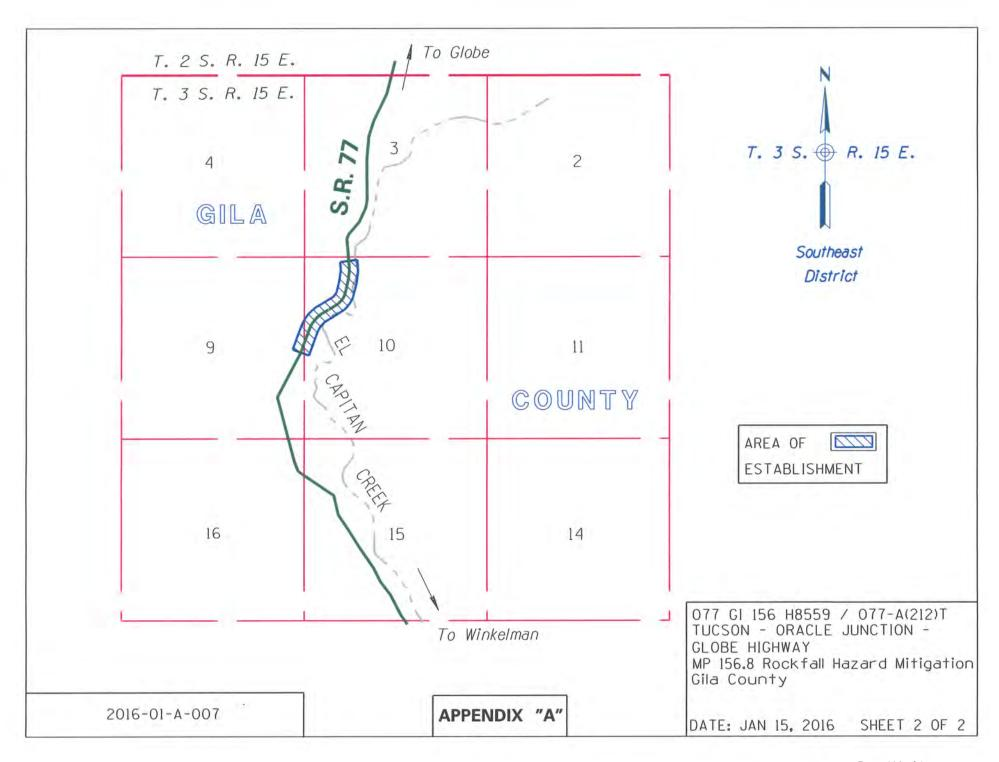
> JOHN S. HALIKOWSKI, Director Arizona Department of Transportation

APPROVED

Assistant Attorney General
Attorney for Department
of Transportation

Date /2/30/2015





RES. NO. 2016-01-A-008

PROJECT: 087 PN 148 H8465 / 087-A(206)T

HIGHWAY: COOLIDGE - CHANDLER

SECTION: Gila River Bridge, Structure #635

ROUTE NO.: State Route 87 ENG. DIST.: Southcentral

COUNTY: Pinal

### REPORT AND RECOMMENDATION

#### TO THE HONORABLE ARIZONA STATE TRANSPORTATION BOARD:

The Intermodal Transportation Division has made a thorough investigation concerning the establishment and improvement of a portion of State Route 87 within the above referenced project.

This portion was previously established as a state highway on February 20, 1956, under Project NON F.A. 97C-B, when the Mesa - Casa Grande Ruins Highway was relocated to its current location by Resolution 56-20 of the Arizona State Highway Commission, thereafter entered in the Commission's Official Minutes of May 12, 1956 on Page 141. Then known as the Coolidge - Mesa Highway, additional right of way for widening improvements under Federal Project F-021-1(1) was established as a state highway through Resolution 59-35, dated October 07, 1958.

This project involves improvement of the existing right of way. A temporary construction easement outside the existing right of way is needed for scour retrofit, railbank protection and other improvements of the Gila River Bridge to enhance convenience and safety for the traveling public. Accordingly, it is now necessary to establish and acquire the temporary construction easement needed.

The area of temporary construction easement required for this improvement is depicted in Appendix "A" and delineated on maps and plans on file in the office of the State Engineer, Intermodal Transportation Division, Phoenix, Arizona, entitled: "60% Design Plans, dated July, 2015, COOLIDGE - CHANDLER HIGHWAY, Gila River Bridge, Structure #635, Project 087 PN 148 H8464 / 087-A(206)T".

RES. NO. 2016-01-A-008

PROJECT: 087 PN 148 H8465 / 087-A(206)T

HIGHWAY: COOLIDGE - CHANDLER

SECTION: Gila River Bridge, Structure #635

ROUTE NO.: State Route 87 ENG. DIST.: Southcentral

COUNTY: Pinal

In the interest of public safety, necessity and convenience, I recommend that the temporary construction easement depicted in Appendix "A" be acquired in order to improve this portion of State Route 87.

I further recommend the acquisition of material for construction, haul roads and various easements necessary for or incidental to the improvement.

Pursuant to Arizona Revised Statutes Section 28-7046, I recommend the adoption of a resolution making this recommendation effective.

Respectfully submitted,

JOHN S. HALIKOWSKI, Director Arizona Department of Transportation ARIZONA DEPARTMENT OF TRANSPORTATION 205 South 17th Avenue R/W Titles Section, MD 612E Phoenix, AZ 85007-3212

January 15, 2016

RES. NO. 2016-01-A-008

PROJECT: 087 PN 148 H8465 / 087-A(206)T

HIGHWAY: COOLIDGE - CHANDLER

SECTION: Gila River Bridge, Structure #635

ROUTE NO.: State Route 87 ENG. DIST.: Southcentral

COUNTY: Pinal

### RESOLUTION OF ESTABLISHMENT

JOHN S. HALIKOWSKI, Director of the Arizona Department of Transportation, on January 15, 2016, presented and filed with the Arizona State Transportation Board his written report under Arizona Revised Statutes Section 28-7046, recommending the establishment of a temporary construction easement necessary for the improvement of State Route 87.

This project involves improvement of the existing right of way. A temporary construction easement outside the existing right of way is needed for scour retrofit, railbank protection and other improvements of the Gila River Bridge to enhance convenience and safety for the traveling public. Accordingly, it is now necessary to establish and acquire the temporary construction easement needed.

The area of temporary construction easement required for this improvement is depicted in Appendix "A" and delineated on maps and plans on file in the office of the State Engineer, Intermodal Transportation Division, Phoenix, Arizona, entitled: "60% Design Plans, dated July, 2015, COOLIDGE - CHANDLER HIGHWAY, Gila River Bridge, Structure #635, Project 087 PN 148 H8464 / 087-A(206)T".

WHEREAS a temporary construction easement is needed beyond the existing right of way for scour retrofit, railbank protection and other improvements of the Gila River Bridge; and

WHEREAS because of these premises, this Board finds that public safety, necessity and convenience require the recommended improvement of said highway; therefore, be it

RES. NO. 2016-01-A-008

PROJECT: 087 PN 148 H8465 / 087-A(206)T

HIGHWAY: COOLIDGE - CHANDLER

SECTION: Gila River Bridge, Structure #635

ROUTE NO.: State Route 87 ENG. DIST.: Southcentral

COUNTY: Pinal

RESOLVED that the recommendation of the Director is adopted and made a part of this resolution; be it further

RESOLVED that the Director is hereby authorized to acquire by lawful means including condemnation authority, in accordance with Arizona Revised Statutes Section 28-7092, temporary construction easements or such other interest as is required, including material for construction, haul roads, and various easements in any property necessary for or incidental to the improvements as delineated on said maps and plans; be it further

RESOLVED that the Director compensate the necessary parties for the temporary construction easement to be acquired. Upon failure to acquire said lands by other lawful means, the Director is authorized to initiate condemnation proceedings.

RES. NO. 2016-01-A-008

PROJECT: 087 PN 148 H8465 / 087-A(206)T

HIGHWAY: COOLIDGE - CHANDLER

SECTION: Gila River Bridge, Structure #635

ROUTE NO.: State Route 87 ENG. DIST.: Southcentral

COUNTY: Pinal

### CERTIFICATION

I, JOHN S. HALIKOWSKI, Director of the Arizona Department of Transportation, do hereby certify that the foregoing is a true and correct copy from the minutes of the Arizona State Transportation Board, made in official session on January 15, 2016.

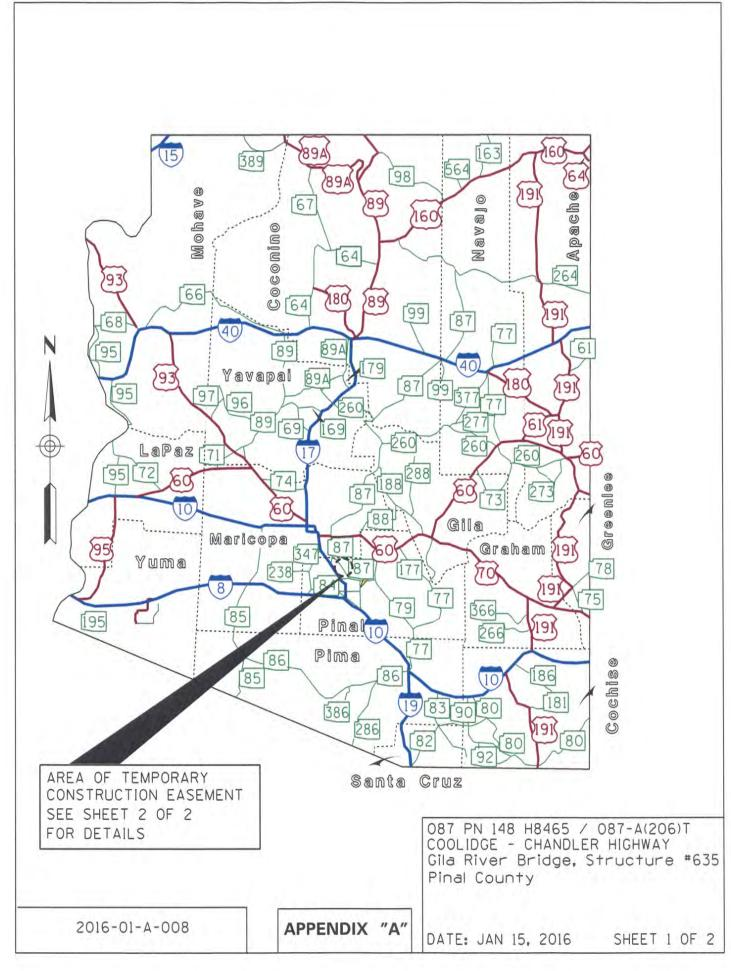
IN WITNESS WHEREOF I have hereunto set my hand and the official seal of the Arizona State Transportation Board on January 15, 2016.

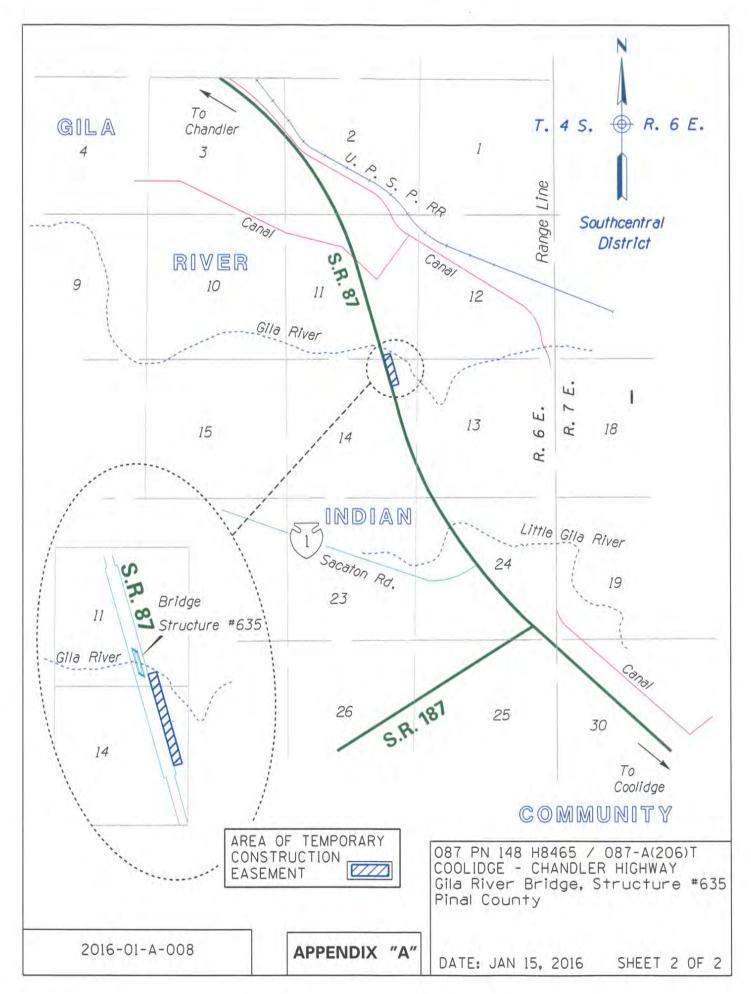
JOHN S. HALIKOWSKI, Director Arizona Department of Transportation

APPROVED

Assistant Attorney General Attorney for Department of Transportation

Date 12/30/2015





RES. NO. 2016-01-A-009

PROJECTS: 303L MA 002 H7139 01R / 303-A(206)N; and

303L MA 104 H8577 / 303-A(216)S

HIGHWAY: BOB STUMP MEMORIAL PARKWAY

SECTION: I-10 Traffic Interchange (Phase II)

ROUTE NO.: State Route 303 Loop

ENG. DIST.: Central COUNTY: Maricopa

#### REPORT AND RECOMMENDATION

#### TO THE HONORABLE ARIZONA STATE TRANSPORTATION BOARD:

The Intermodal Transportation Division has made a thorough investigation concerning the establishment of new right of way as a state route and state highway for the improvement of State Route 303 Loop within the above referenced project.

The existing alignment was previously established as a state route, designated State Route 517 by Arizona State Transportation Board Resolution 85-08-A-58, dated August 16, 1985, which also approved and adopted the preliminary transportation corridor for the Cotton Lane Highway State Route Plan for a future controlled access state highway. The Cotton Lane Highway and the Northwest Outer Loop were combined, renumbered and redesignated as State Route 303 Loop by Resolution 87-11-A-105, dated December 18, Additional right of way for the I-10 Traffic Interchange Project (Phase I) was established as a state route by Resolution 2009-07-A-046, dated July 17, 2009, and was thereafter established as a controlled access state highway by Resolution 2011-10-A-069, dated October 21, 2011. Most recently, Resolution 2015-02-A-009, dated February 20, 2015, established right of way along the State Route 303 Loop as a state route and state highway under Project 303L MA 002 H7139 01R / 303-A(206)N; and additional right of way was established as a state route under the project numbers referenced above by Arizona State Transportation Board Resolution 2015-02-A-010, dated February 20, 2015, the later thereafter revised by Amended Resolution of Establishment 2015-06-A-030, dated June 19, 2015.

RES. NO. 2016-01-A-009

PROJECTS: 303L MA 002 H7139 01R / 303-A(206)N; and

303L MA 104 H8577 / 303-A(216)S

HIGHWAY: BOB STUMP MEMORIAL PARKWAY

SECTION: I-10 Traffic Interchange (Phase II)

ROUTE NO.: State Route 303 Loop

ENG. DIST.: Central COUNTY: Maricopa

New right of way is now needed to accommodate design change and facilitate the imminent construction phase of the I-10 Traffic Interchange Project (Phase II) for ramp construction and the southerly extension of State Route 303 Loop, necessary to enhance convenience and safety for the traveling public. Accordingly, it is necessary to establish and acquire the new right of way as a state route and state highway, and that access be controlled as necessary for this improvement project.

The new right of way to be established as a state route and state highway and acquired for this improvement, to include access control as necessary, is depicted in Appendix "A" and delineated on maps and plans on file in the office of the State Engineer, Intermodal Transportation Division, Phoenix, Arizona, entitled: "Right of Way Plans of the BOB STUMP MEMORIAL PARKWAY, I-10 Traffic Interchange (Phase II), Project 303L MA 002 H7139 01R / 303-A(206)N"; and on maps and plans entitled: "Project Plans, dated August 22, 2015, STATE ROUTE 303L, I-10 / S.R. 303L T.I. (Phase II), Project 303L MA 104 H8577 / 303-A(216)S".

In the interest of public safety, necessity and convenience, I recommend that the new right of way depicted in Appendix "A" be established as a state route and state highway, and that access is controlled.

I recommend the acquisition of the new right of way, pursuant to Arizona Revised Statutes Sections 28-7092 and 28-7094, as an estate in fee, or such other interest as is required, including advance, future and early acquisition, access rights, exchanges or donations, including material for construction, haul roads and various easements necessary for or incidental to the improvements, as delineated on said maps and plans.

RES. NO. 2016-01-A-009

PROJECTS: 303L MA 002 H7139 01R / 303-A(206)N; and

303L MA 104 H8577 / 303-A(216)S

HIGHWAY: BOB STUMP MEMORIAL PARKWAY

SECTION: I-10 Traffic Interchange (Phase II)

ROUTE NO.: State Route 303 Loop

ENG. DIST.: Central COUNTY: Maricopa

I further recommend the immediate establishment of existing county, town and city roadways into the state highway system as a controlled access state route and state highway which are necessary for or incidental to the improvement as delineated on said maps and plans, to be effective upon signing of this recommendation. This resolution is considered the conveying document for such existing county, town and city roadways and no further conveyance is legally required.

Pursuant to Arizona Revised Statutes Section 28-7046, I recommend the adoption of a resolution making this recommendation effective.

Respectfully submitted,

JOHN S. HALIKOWSKI, Director Arizona Department of Transportation ARIZONA DEPARTMENT OF TRANSPORTATION 205 South 17th Avenue R/W Titles Section, MD 612E Phoenix, AZ 85007-3212

January 15, 2016

RES. NO. 2016-01-A-009

PROJECTS: 303L MA 002 H7139 01R / 303-A(206)N; and

303L MA 104 H8577 / 303-A(216)S

HIGHWAY: BOB STUMP MEMORIAL PARKWAY

SECTION: I-10 Traffic Interchange (Phase II)

ROUTE NO.: State Route 303 Loop

ENG. DIST.: Central COUNTY: Maricopa

#### RESOLUTION OF ESTABLISHMENT

JOHN S. HALIKOWSKI, Director of the Arizona Department of Transportation, on January 15, 2016, presented and filed with the Arizona State Transportation Board his written report under Arizona Revised Statutes Section 28-7046, recommending the establishment and acquisition of new right of way as a state route and state highway for the improvement of State Route 303 Loop, as set forth in the above referenced project.

New right of way is now needed to accommodate design change and facilitate the imminent construction phase of the I-10 Traffic Interchange Project (Phase II) for ramp construction and the southerly extension of State Route 303 Loop, necessary to enhance convenience and safety for the traveling public. Accordingly, it is necessary to establish and acquire the new right of way as a state route and state highway, and that access be controlled as necessary for this improvement project.

The new right of way to be established as a state route and state highway and acquired for this improvement, to include access control as necessary, is depicted in Appendix "A" and delineated on maps and plans on file in the office of the State Engineer, Intermodal Transportation Division, Phoenix, Arizona, entitled: "Right of Way Plans of the BOB STUMP MEMORIAL PARKWAY, I-10 Traffic Interchange (Phase II), Project 303L MA 002 H7139 01R / 303-A(206)N"; and on maps and plans entitled: "Project Plans, dated August 22, 2015, STATE ROUTE 303L, I-10 / S.R. 303L T.I. (Phase II), Project 303L MA 104 H8577 / 303-A(216)S".

RES. NO. 2016-01-A-009

PROJECTS: 303L MA 002 H7139 01R / 303-A(206)N; and

303L MA 104 H8577 / 303-A(216)S

HIGHWAY: BOB STUMP MEMORIAL PARKWAY

SECTION: I-10 Traffic Interchange (Phase II)

ROUTE NO.: State Route 303 Loop

ENG. DIST.: Central COUNTY: Maricopa

WHEREAS establishment as a state route and state highway, and acquisition of the new right of way as an estate in fee, or such other interest as required, is necessary for this improvement, with authorization pursuant to Arizona Revised Statutes Sections 28-7092 and 28-7094 to include advance, future and early acquisition, access control, exchanges, donations and material for construction, haul roads and various easements in any property necessary for or incidental to the improvements, as delineated on said maps and plans; and

WHEREAS because of these premises, this Board finds public safety, necessity and convenience require the recommended establishment and acquisition of the new right of way as a state route and state highway needed for this improvement and that access to the highway be controlled as delineated on the maps and plans; and

WHEREAS the existing county, town or city roadways as delineated on said maps and plans are hereby established as a state route and state highway by this resolution action and that no further conveying document is required; therefore, be it

RESOLVED that the recommendation of the Director is adopted and made part of this resolution; be it further

RESOLVED that the right of way depicted in Appendix "A" is hereby designated a state route and state highway, to include any existing county, town or city roadways, and that ingress and egress to and from the highway and to and from abutting, adjacent, or other lands be denied, controlled or regulated as delineated on said maps and plans. Where no access is shown, none will be allowed to exist; be it further

RES. NO. 2016-01-A-009

PROJECTS: 303L MA 002 H7139 01R / 303-A(206)N; and

303L MA 104 H8577 / 303-A(216)S

HIGHWAY: BOB STUMP MEMORIAL PARKWAY

SECTION: I-10 Traffic Interchange (Phase II)

ROUTE NO.: State Route 303 Loop

ENG. DIST.: Central COUNTY: Maricopa

RESOLVED that the Director is hereby authorized to acquire by lawful means, pursuant to Arizona Revised Statutes Sections 28-7092 and 28-7094, an estate in fee, or such other interest as is required, to include advance, future and early acquisition, access rights, exchanges or donations, including material for construction, haul roads, and various easements in any property necessary for or incidental to the improvements, as delineated on said maps and plans; be it further

RESOLVED that written notice be provided to the County Board of Supervisors in accordance with Arizona Revised Statute 28-7043, and to the affected governmental jurisdictions for whose local existing roadways are being immediately established as a state route and state highway herein; be it further

RESOLVED that the Director secure an appraisal of the property to be acquired, including access rights, and that necessary parties be compensated - with the exception of any existing county, town or city roadways being immediately established herein as a state route and state highway. Upon failure to acquire said lands by other lawful means, the Director is authorized to initiate condemnation proceedings.

RES. NO. 2016-01-A-009

PROJECTS: 303L MA 002 H7139 01R / 303-A(206)N; and

303L MA 104 H8577 / 303-A(216)S

HIGHWAY: BOB STUMP MEMORIAL PARKWAY

SECTION: I-10 Traffic Interchange (Phase II)

ROUTE NO.: State Route 303 Loop

ENG. DIST.: Central COUNTY: Maricopa

#### CERTIFICATION

I, JOHN S. HALIKOWSKI, Director of the Arizona Department of Transportation, do hereby certify that the foregoing is a true and correct copy from the minutes of the Arizona State Transportation Board, made in official session on January 15, 2016.

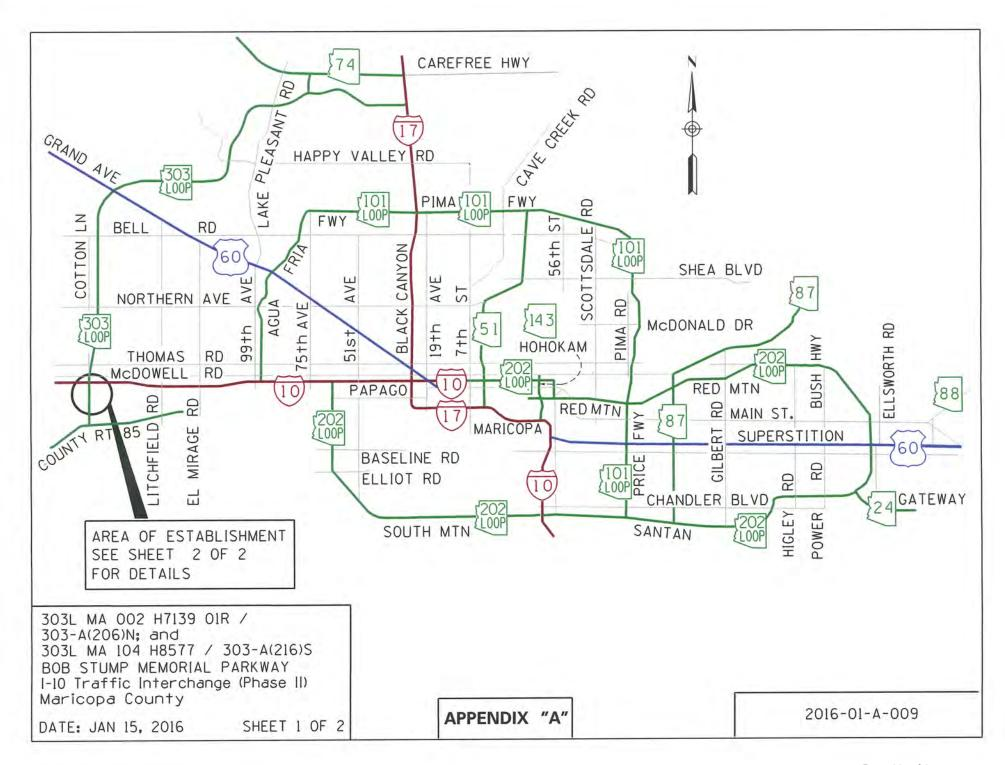
IN WITNESS WHEREOF I have hereunto set my hand and the official seal of the Arizona State Transportation Board on January 15, 2016.

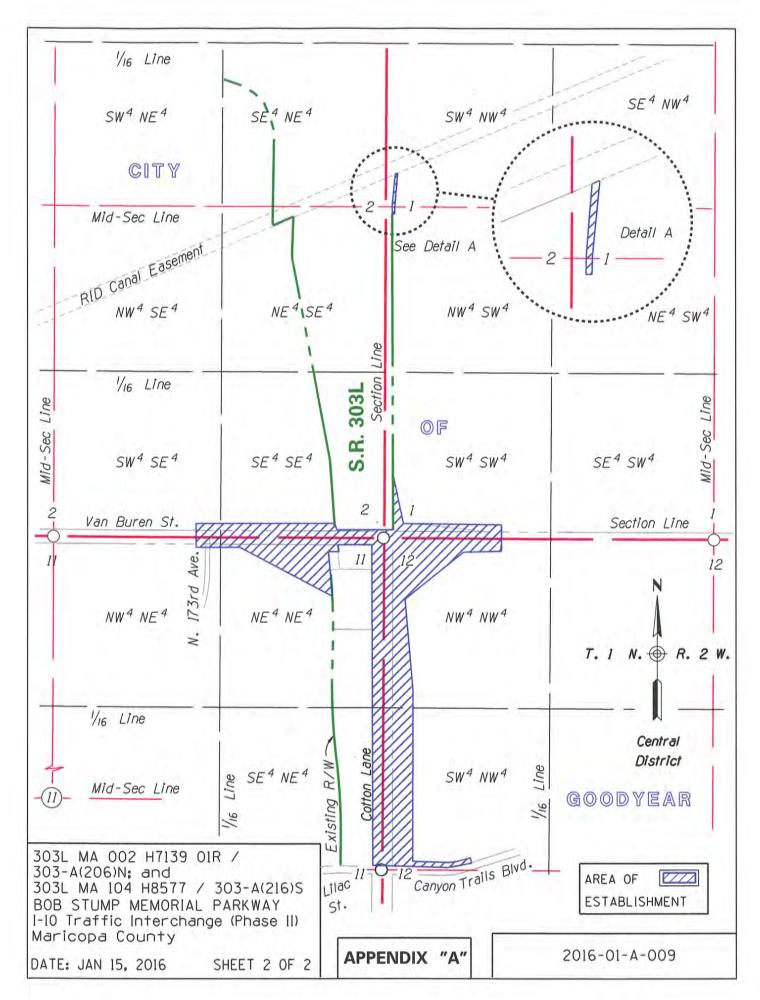
JOHN S. HALIKOWSKI, Director Arizona Department of Transportation

APPROVED

Assistant Attorney General Attorney for Department of Transportation

Date 12/30/2015





#### PRIORITY PLANNING ADVISORY COMMITTEE (PPAC)

**Project Modifications** – \*Items 7a through 7e

New Projects - \*Items 7f through 7i

Airport Projects - \*Items 7j through 7n

\*ITEM 7a. ROUTE NO: SR 88 @ MP 203.4 Page 132

COUNTY: Maricopa
DISTRICT: Central
SCHEDULE: FY 2016

SECTION: Apache Junction - Tortilla Flat

TYPE OF WORK: Pavement Preservation

PROGRAM AMOUNT: \$ 7,985,000
PROJECT MANAGER: Velvet Mathew

PROJECT: H811201C, Item # 13213, ADOT TIP 6689

REQUESTED ACTION: Defer the construction project from FY 2016 to FY

2017 in the Highway Construction Program. Return funds in the amount of \$7,985,000 to the FY 2016 Highway Construction Program. See the funding sources listed below. Identified in the MAG TIP as DOT 16-537 for \$2,185,000 and DOT 16-434 for \$5,800,000. Contingent upon MAG Regional Council approval on January 27, 2016.

FY 2016 Pavement Preservation Fund #72516

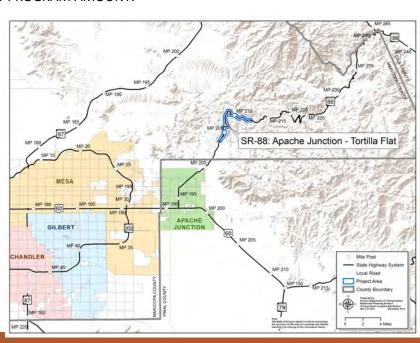
\$ -5,800,000

FY 2016 Modernization of Projects Fund #70116

\$ -2,185,000

#### **NEW PROGRAM AMOUNT:**

\$0



\*ITEM 7b. ROUTE NO: I-17 @ MP 198.0 Page 134

COUNTY: Maricopa
DISTRICT: Central
SCHEDULE: FY 2016

SECTION: 19th Avenue - Arizona Canal Trail

TYPE OF WORK: Pavement Preservation

ADVERTISEMENT DATE: May 6, 2016
PROGRAM AMOUNT: \$ 320,000

PROJECT MANAGER: Bharat Kandel

PROJECT: H878801D, Item # 54514, ADOT TIP 5005

REQUESTED ACTION: Increase the design project by \$523,000 to

\$843,000 in the Highway Construction Program. Funds are available from the FY 2016 Construction Preparation: Technical Engineering Group Fund #70016. Identified in the MAG TIP as DOT 15-406. Contingent upon MAG Regional Council

approval on January 27, 2016.

NEW PROGRAM AMOUNT: \$ 843,000



\*ITEM 7c. ROUTE NO: US 70 @ MP 293.4 Page 136

COUNTY: Graham
DISTRICT: Southeast
SCHEDULE: FY 2016
SECTION: Bylas Area

TYPE OF WORK: Design Pathway, Entry Monument and Intersection Im-

provements

ADVERTISEMENT DATE: March 24, 2016

PROGRAM AMOUNT: \$ 1,977,000
PROJECT MANAGER: Mark Henige

PROJECT: H763701D, Item # 33114, ADOT TIP 3292

REQUESTED ACTION: Increase the design by \$818,000 to \$2,795,00 in

the Highway Construction Program. Funding

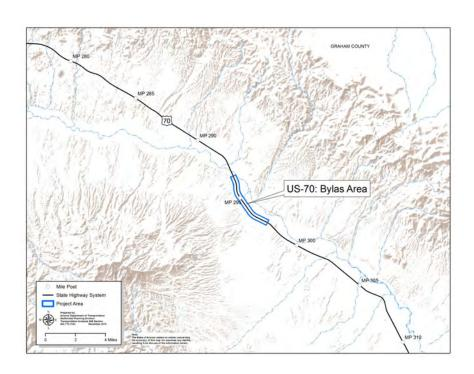
sources are listed below.

FY 2016 Right of Way Acquisition, Appraisal and Plans Fund #71016 \$ 300,000

FY 2016 Utility Location Services and Utility Relocation Fund #70816 \$ 300,000

2016 Construction Preparation: Technical Engineering Group Fund #70016 \$218,000

NEW PROGRAM AMOUNT: \$ 2,795,000



\*ITEM 7d. ROUTE NO: SR 264 @ MP 446.0 Page 138

COUNTY: Apache
DISTRICT: Northeast
SCHEDULE: FY 2016

SECTION: Ganado Wash Bridge Str # 1046

TYPE OF WORK: Construct Bridge Replacement

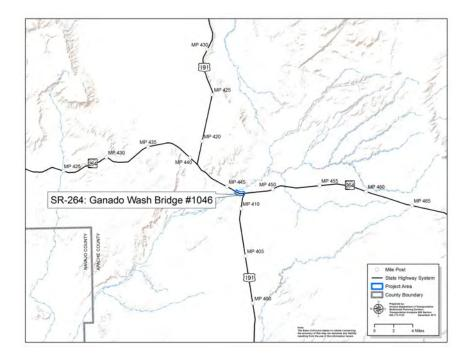
PROGRAM AMOUNT: \$ 5,000,000
PROJECT MANAGER: Tricia Brown

PROJECT: H676801C, Item # 17916, ADOT TIP is 3451

REQUESTED ACTION: Delete the project for \$5,000,000 out of the High-

way Construction Program. **Transfer funds to the FY 2016 Statewide Contingency Fund #72316.** 

NEW PROGRAM AMOUNT: \$ 0



\*ITEM 7e. ROUTE NO: SR 264 @ MP 441.0 Page 139

COUNTY: Apache
DISTRICT: Northeast
SCHEDULE: FY 2016

SECTION: Burnside - Fish Wash

TYPE OF WORK: Shoulder Widening, Cattleguards, Pavement Preservation

ADVERTISEMENT DATE: February 1, 2016

PROGRAM AMOUNT: \$ 16,533,000
PROJECT MANAGER: Tricia Brown

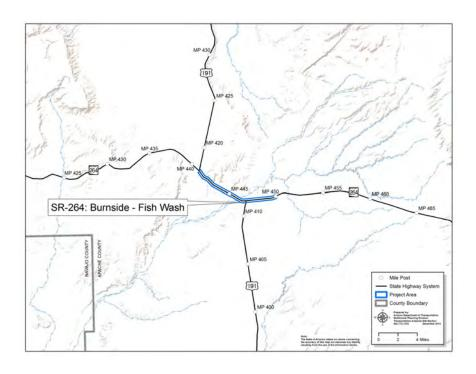
PROJECT: H824601C, ADOT TIP 3447

REQUESTED ACTION: Increase the construction project by \$5,467,000

to \$22,000,000 in the Highway Construction Program. **Funds are available from the FY 2016 Statewide Contingency Fund #72316.** Change the Type of Work to "Widen, RR AC and Replace

Bridge."

NEW PROGRAM AMOUNT: \$ 22,000,000



#### **NEW PROJECTS**

\*ITEM 7f. ROUTE NO: I-10 @ MP 383.0 Page 141

COUNTY: Cochise

DISTRICT: Southeast

SCHEDULE: New Project Request

SECTION: San Simon POE

TYPE OF WORK: Design Fiber Optic Cable and Pavement Reha-

bilitation

PROGRAM AMOUNT: New Project Request

PROJECT MANAGER: Myrna Bondoc

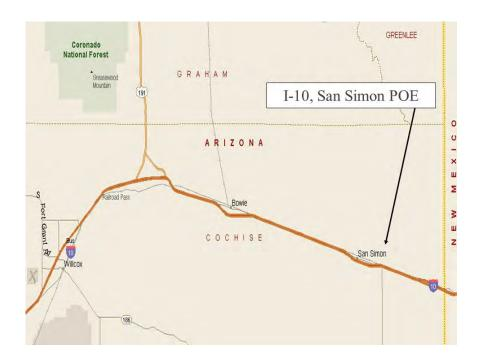
PROJECT: F001401D, ADOT TIP 7755

REQUESTED ACTION: Establish a new design project for \$80,000 in

the Highway Construction Program. Funds are available from the FY 2016 Port of Entry Oper-

ational Support Fund #74316.

NEW PROGRAM AMOUNT: \$80,000



\*ITEM 7g. COUNTY: Pima Page 143

DISTRICT: Statewide SCHEDULE: FY 2016

SECTION: Tohono O'odham Reservation IR 15, 19 and 34

TYPE OF WORK: Sign Replacement, Rumble Strips, and Striping

ADVERTISEMENT DATE: March 15, 2016

PROGRAM AMOUNT: New Project

PROJECT MANAGER: Kaveh Behbahani

PROJECT: SH64201C, ADOT TIP 7724

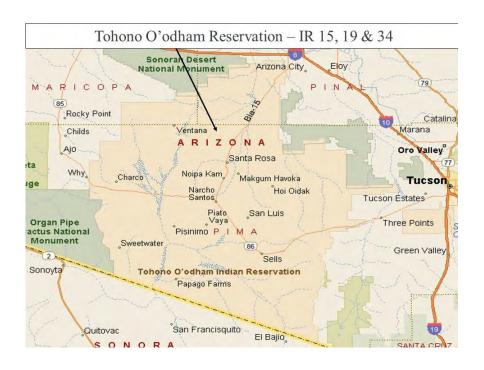
JPA: 15-5226 with the Tohono O'odham Reservation

REQUESTED ACTION: Establish the new construction project for

\$2,520,000 in the Highway Construction Program. Funds are available from the FY 2016 Modernization of Projects Fund #70116.

Identified in the PAG TIP as 17.15.

NEW PROGRAM AMOUNT: \$ 2,520,000



\*ITEM 7h. COUNTY: Statewide Page 145

DISTRICT: Statewide SCHEDULE: FY 2016

SECTION: Statewide HazMat Analysis FY16

TYPE OF WORK: HazMat Remediation

PROGRAM AMOUNT: New Project
PROJECT MANAGER: Ed Green

PROJECT: M589001X, ADOT TIP 7720

REQUESTED ACTION: Establish the new project for \$200,000 in the

Highway Construction Program. Funds are available from the FY 2016 Environmental Sup-

port Fund #77716.

NEW PROGRAM AMOUNT: \$ 200,000

\*ITEM 7i. COUNTY: Maricopa Page 147

DISTRICT: Central SCHEDULE: FY 2016

SECTION: MAG Regionwide, Analyze Travel Time Data

TYPE OF WORK: Develop Diagnostic Software

PROGRAM AMOUNT: New Project PROJECT MANAGER: David Riley

PROJECT: M519201X, ADOT TIP 7741

REQUESTED ACTION: Establish the new project for \$99,000 in the

Highway Construction Program. Funds are available from the FY 2016 MAG Regionwide, Posting Travel Times on Dynamic Message

Signs Fund #41416.

NEW PROGRAM AMOUNT: \$ 99,000

#### **AIRPORT PROJECTS**

\*ITEM 7j AIRPORT NAME: Laughlin/Bullhead International Page 149

SPONSOR: Mohave County Airport Authority

AIRPORT CATEGORY: Commercial Service

SCHEDULE: FY 2016 – 2020

PROJECT #: E6F2Z

PROGRAM AMOUNT: New Project
PROJECT MANAGER: Scott Driver

PROJECT DESCRIPTION: Extend Runway 16/34 Phase II (Site Preparation)

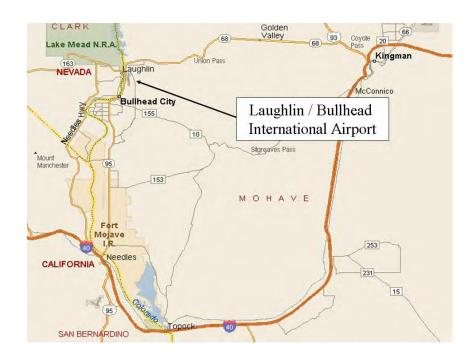
REQUESTED ACTION: Recommend STB approval.

FUNDING SOURCES: FAA \$6,501,164

 Sponsor
 \$319,132

 State
 \$319,133

**Total Program** \$7,139,429



\*ITEM 7k. AIRPORT NAME: Wickenburg Municipal Page 150

SPONSOR: Town of Wickenburg

AIRPORT CATEGORY: Public GA

SCHEDULE: FY 2016 – 2020

PROJECT #: E6F3B

PROGRAM AMOUNT:
PROJECT MANAGER:
PROJECT DESCRIPTION:
New Project
Scott Driver
Construct Apron

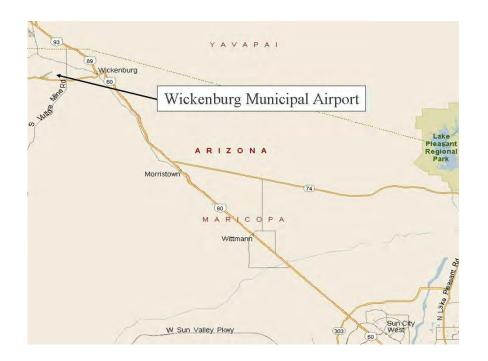
REQUESTED ACTION: Recommend STB approval.

FUNDING SOURCES: FAA \$300,000

**Sponsor** \$14,727

**State** \$14,726

**Total Program** \$329,453



\*ITEM 7I. AIRPORT NAME: Cottonwood Page 151

SPONSOR: City of Cottonwood

AIRPORT CATEGORY: Public GA

SCHEDULE: FY 2016 – 2020

PROJECT #: E6F3C

PROGRAM AMOUNT: New Project

PROJECT MANAGER: Jennifer Grunest

PROJECT DESCRIPTION: Rehabilitate Apron (Design Only)

REQUESTED ACTION: Recommend STB approval.

FUNDING SOURCES: FAA \$104,861

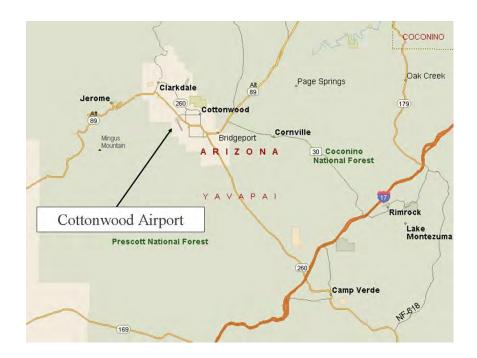
Sponsor

\$5,147

**State** \$5,148

**Total Program** 

\$115,156



\*ITEM 7m. AIRPORT NAME: Nogales International Page 152

SPONSOR: Santa Cruz County

AIRPORT CATEGORY: Public GA

SCHEDULE: FY 2016 – 2020

PROJECT #: E6S3A

PROGRAM AMOUNT: New Project
PROJECT MANAGER: Scott Driver

PROJECT DESCRIPTION: Emergency Repairs to Airfield Lighting Damaged by Light-

ning

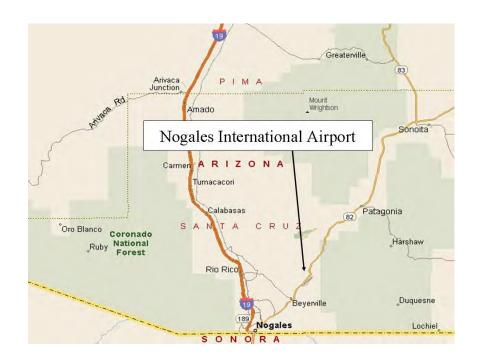
REQUESTED ACTION: Recommend STB approval.

FUNDING SOURCES: FAA \$0

**Sponsor** \$4,555

**State** \$41,000

**Total Program** \$45,555



\*ITEM 7n. AIRPORT NAME: Yuma MCAS/Yuma International Page 153

SPONSOR: Yuma County Airport Authority

AIRPORT CATEGORY: Commercial Service

SCHEDULE: FY 2016 – 2020

PROJECT #: E4S1X

PROGRAM AMOUNT: Changed Project

PROJECT MANAGER: Scott Driver

PROJECT DESCRIPTION: Design/Constr. Rehab. of Partial DCC Apron Section South

of Taxiway F that is 800 ft x 350 ft.

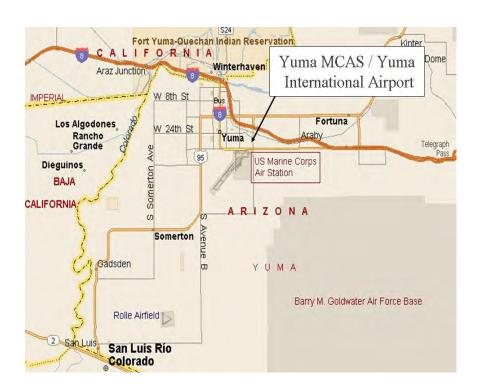
REQUESTED ACTION: Recommend STB approval.

FUNDING SOURCES: FAA \$0

 Sponsor
 \$242,888.89

 State
 \$2,195,000.00

**Total Program** \$2,438,888.89





# ARIZONA DEPARTMENT OF TRANSPORTATION INTERMODAL TRANSPORTATION DIVISION

WEB PRB REQUEST FORM (version 3.0)

At Phone #:

1. PRB MEETING DATE:11/17/2015

2. Phone Teleconference?No

Video Teleconference?No

Click here to view all previous PRB Actions for this project

**GENERAL INFORMATION** 

4. Project Manager / Presenter Information: 3. Form Date:

01/04/2016 Velvet Mathew (602) 712-3062 4984 URBAN PROJECT MANAGEMENT 1611 W Jackson St., EM01 5. Form Created By:

Velvet Mathew

PROJECT INFORMATION

6. Project Location / Name: 7. Type of Work:

APACHE JCT - TORTILLA FLAT MILL 2" & 3" AC & CHIP SEAL

9. District: 11. County: 13. TRACS #: 8. CPS Id: 10. Route: 12. Beg MP: 14. Len (mi.): 15. Fed ID #:

Maricopa RN1K Phoenix 88 203.4 H811201C 9.0 STP

> (Tracs# not in Adv) 088-A(202)A

PROJECT REQUEST SUMMARY

13213 16. Original Program Budget (in \$000): 17. Original Program Item # (Current 5 Yr Program):

18. Current Approved 18a. (+/-) Program Budget 18b. Total Program Budget Request (in \$000): Program Budget (in \$000): After Request (in \$000):

-7.985 7.985

19. Currently Approved Budget Funding List: 19a. New / Budget Change Request Funding List:

Amount (in \$000): 2,185 Fund Item #: 19314 Amount (in \$000): -2,185 Fund Item #: 70116

Comments: **Details:** Comments: Details:

FY:2016-APACHE JCT -FY:2016-MODERNIZATION

**TORTILLA FLAT-Spot safety** FY 2016-Modernization of

improvements Projects

Amount (in \$000): 5,800 Fund Item #: 13213 Amount (in \$000): -5,800 Fund Item #: 72516

Comments: Details: Comments: Details:

FY:2016-APACHE JCT -FY:2016-PRESERVATION-Pre 3

> TORTILLA FLAT-Mill 2" & 3" servation

AC & Chip Seal

20. JPA #s:

3

**CURRENTLY APPROVED SCHEDULE** CHANGE REQUEST / NEW PROJECT SCHEDULE

21. Current Fiscal Year: 21a. Request Fiscal Year to:

22. Current Bid Pkg Ready Date: 02/10/2017 22a. Request Bid Pkg Ready Date to:

23. Current Bid Adv Date: **TBD** 23a. Request Bid Adv Date to:

ADDITIONAL DETAILS

ADDITIONAL DE TAILO	
24a. Scope Changed?",	24c. Work Type Changed?",
24b. Project Name/Location Changed?",	24d. What is the current Stage? Stage III
Have ENVIRONMENTAL Clearance?"	Have MATERIALS Memo?"°
Have U&RR Clearance?"°	Have C&S Approval?"°
Have R/W Clearance?"°	Have CUSTOMIZED Schedule?"°
Scoping Document Completed?"°	

#### 25. DESCRIPTION OF REQUEST:

Defer project to FY17.

#### **26. JUSTIFICATION:**

Project cannot be delivered in FY16. Transfer funding to HSIP Modernization (70116) and Pavement Preservation (72516) for use by other projects that can be delivered in FY16 and need additional funding.

27. CONCERNS OF THE PROJECT TEAM REGARDING THE REQUEST:

#### **28. OTHER ALTERNATIVES:**

#### **REQUESTED ACTIONS:**

Delete Project. Request to be in PPAC Agenda for 12/2/2015.

#### APPROVED/RECOMMENDED ACTIONS:

Item(s) Approved. Subject to PPAC Approval. Contingent on MAG Approval on January 27th, 2016



# PRB Item #: 03

# ARIZONA DEPARTMENT OF TRANSPORTATION INTERMODAL TRANSPORTATION DIVISION

At Phone #:

WEB PRB REQUEST FORM (version 3.0)

1. PRB MEETING DATE:10/20/2015

2. Phone Teleconference?No

Video Teleconference?No Click here to view all previous PRB Actions for this project

**GENERAL INFORMATION** 

4. Project Manager / Presenter Information: 3. Form Date:

11/23/2015 **Bharat Kandel** (602) 712-8736 4984 URBAN PROJECT MANAGEMENT 1611 W Jackson St., EM01

5. Form Created By:

Bharat Kandel

PROJECT INFORMATION

6. Project Location / Name: 7. Type of Work: 19th Avenue - Arizona Canal Trail Pavement Preservation

11. County: 13. TRACS #: 8. CPS Id: 9. District: 10. Route: 12. Beg MP: 14. Len (mi.): 15. Fed ID #:

EQ1N Phoenix I-17 Maricopa 198 H878801D NH

017-A(240)T

PROJECT REQUEST SUMMARY

54514 16. Original Program Budget (in \$000): 17. Original Program Item # (Current 5 Yr Program):

18. Current Approved 18a. (+/-) Program Budget 18b. Total Program Budget Program Budget (in \$000): Request (in \$000): After Request (in \$000):

> 523 843 320

19. Currently Approved Budget Funding List: 19a. New / Budget Change Request Funding List:

Amount (in \$000): 320 Fund Item #: 72314 Amount (in \$000): 523 Fund Item #: 70016

Comments: Details: Comments: Details:

FY:0-.-. FY:2016-ENGINEERING SUPPORT-Construction Preparation: Technical

**Engineering Group** 

20. JPA #s:

**CURRENTLY APPROVED SCHEDULE** CHANGE REQUEST / NEW PROJECT SCHEDULE

21. Current Fiscal Year: 2016 21a. Request Fiscal Year to:

22. Current Bid Pkg Ready Date: 12/01/2015 22a. Request Bid Pkg Ready Date to: 03/11/2016 23. Current Bid Adv Date: 12/31/2015 23a. Request Bid Adv Date to: 05/06/2016

ADDITIONAL DETAILS

24a. Scope Changed? Yes 24c. Work Type Changed? No 24b. Project Name/Location Changed? No 24d. What is the current Stage? Stage II Have ENVIRONMENTAL Clearance?NO **Have MATERIALS Memo?**NO Have U&RR Clearance?NO Have C&S Approval?NO Have CUSTOMIZED Schedule? YES Have R/W Clearance?NO

25. DESCRIPTION OF REQUEST:

Increase Design Budget Increase Scope

Defer the Project Advertisement to Fourth Quarter of FY16

**Scoping Document Completed?**YES

#### **26. JUSTIFICATION:**

Original scope only included ADA improvements within the ADOT Right Of Way. It was determined that additional Right Of Way Parcels are needed to incorporate required ADA Improvements. Thus, Right Of Way costs were grossly underestimated in the original budget.

The original design costs were also underestimated for the ADA improvements.

In the early stages of development of the project, several disciplines within the department met to discuss the merits of adding scope to the project. The request includes Guardrail/End Treatments improvements, Asphaltic Concrete overlay at Grand Ave Bridge, inclusion of I-10/I-17 System T.I., Drainage Improvement at I-17 Median at Durango Curve, PCCP coring, additional signage, structural modification to pedestrian railings and deck joints on existing bridges to comply with ADA Requirements, structural details to modify existing 32" median barrier with glare screen to 44" barrier without glare screen etc. Additional costs are also incurred in Traffic Control and additional ADA details.

Consultant \$265K Staff \$25K Right of Way \$184K ICAP \$49K

Total \$523K

#### 27. CONCERNS OF THE PROJECT TEAM REGARDING THE REQUEST:

#### 28. OTHER ALTERNATIVES:

#### **REQUESTED ACTIONS:**

Update/Establish Schedule. Change in Scope.

Request to be in PPAC Agenda for 12/2/2015.

Change in Budget.

#### APPROVED/RECOMMENDED ACTIONS:

Item(s) Approved. Subject to PPAC Approval. Contingent on approval at MAG Regional Council Meeting on January 27, 2016.



PRB Item #: 06

# ARIZONA DEPARTMENT OF TRANSPORTATION INTERMODAL TRANSPORTATION DIVISION

WEB PRB REQUEST FORM (version 3.0)

1. PRB MEETING DATE:12/15/2015

2. Phone Teleconference?No

At Phone #:

Video Teleconference?No

Click here to view all previous PRB Actions for this project

**GENERAL INFORMATION** 

4. Project Manager / Presenter Information: 3. Form Date:

12/18/2015 Mark Henige (602) 712-7132

5. Form Created By:

4983 STATEWIDE PROJECT MANAGEMENT 205 S 17th Ave, 295, 614E

Mark Henige

PROJECT INFORMATION

6. Project Location / Name: 7. Type of Work:

Bylas Area Design Pathway, Entry Monument and Intersection

Improvements

12. Beg MP: 8. CPS Id: 9. District: 13. TRACS #: 10. Route: **11. County:** 14. Len (mi.): 15. Fed ID #:

GN1J Safford 70 Graham 293.4 H763701D 4.1 070-A(209)A

PROJECT REQUEST SUMMARY

33114 16. Original Program Budget (in \$000): 17. Original Program Item # (Current 5 Yr Program):

18. Current Approved 18a. (+/-) Program Budget 18b. Total Program Budget Program Budget (in \$000): Request (in \$000): After Request (in \$000):

> 818 2.795 1.977

19. Currently Approved Budget Funding List: 19a. New / Budget Change Request Funding List: Amount (in \$000): 584 Fund Item #: FY12 Amount (in \$000): 300 Fund Item #: 71016 Comments: Details: Comments: **Details:** FY:0-.-. FY:2016-R/W ACQUISITION, **APPRAISAL &** PLANS-Right-Of-Way Amount (in \$000): 767 Fund Item #: FY14 Acquisition, Appraisal & Plans Details: Comments: & Titles Preparation FY:0-.-. Amount (in \$000): 300 Fund Item #: 70816 Amount (in \$000): 626 Fund Item #: 72315 Comments: Details: Comments: Details: FY:2016-UTILITY FY:0-.-. **GROUP-Utility Location** Services & Utility Relocation (relocation of utilities with prior rights) 70016 Amount (in \$000): 218 Fund Item #: Comments: Details: FY:2016-ENGINEERING SUPPORT-Construction Preparation: Technical **Engineering Group** 

#### 20. JPA #s:

**CURRENTLY APPROVED SCHEDULE CHANGE REQUEST / NEW PROJECT SCHEDULE** 21. Current Fiscal Year: 16 21a. Request Fiscal Year to: 22. Current Bid Pkg Ready Date: 02/24/2016 22a. Request Bid Pkg Ready Date to: 03/24/2016 23a. Request Bid Adv Date to: 23. Current Bid Adv Date:

#### **ADDITIONAL DETAILS**

24a. Scope Changed?No	24c. Work Type Changed?No
24b. Project Name/Location Changed?No	24d. What is the current Stage? Stage III
Have ENVIRONMENTAL Clearance?NO	Have MATERIALS Memo?NO
Have U&RR Clearance?NO	Have C&S Approval?NO
Have R/W Clearance?NO	Have CUSTOMIZED Schedule? YES
Scoping Document Completed?YES	

#### **25. DESCRIPTION OF REQUEST:**

Increase design budget.

#### **26. JUSTIFICATION:**

Additional funding is needed for the following:

- 1. ROW acquisitions and TCEs with San Carlos Apache Tribe, Bureau of Indian Affairs, & Arizona Eastern Railroad.
- 2. Design coordination combining TEA & HSIP projects lighting plans, specs, & estimate.
- 3. ADA Features Inventory and ADA Compliance & Feasibility Report.
- 4. Additional roadway and drainage design efforts at Navajo Rd & Mt Turnbull.
- 5. Revise Pavement Design Summary & Materials Design Report.
- 6. Additional survey for staking utility relocations and Arizona Eastern Railroad crossings.
- 7. Utility relocations and coordination w/ San Carlos Utility Authority, San Carlos Apache Tribal Utility Inc., Graham County Electric Coop., El Paso Natural Gas & Graham County Utility.
- 8. Additional coordination w/ ROW, Traffic Safety Section, Utilities & RR.
- 9. Additional project administration.

Total ROW = \$300K Consultant - \$53K Staff - \$24K ROW - \$195K

Total Design = \$518K Consultant- \$55K Staff - \$114K Utility Relocation - \$300K

ICAP - \$49K

ICAP - \$28K

#### 27. CONCERNS OF THE PROJECT TEAM REGARDING THE REQUEST:

#### 28. OTHER ALTERNATIVES:

#### **REQUESTED ACTIONS:**

Request to be in PPAC Agenda for 1/4/2016 . Change in Budget.

#### APPROVED/RECOMMENDED ACTIONS:

Item(s) Approved. Subject to PPAC Approval.



PRB Item #: 04

# ARIZONA DEPARTMENT OF TRANSPORTATION INTERMODAL TRANSPORTATION DIVISION

At Phone #:

WEB PRB REQUEST FORM (version 3.0)

1. PRB MEETING DATE:12/22/2015

2. Phone Teleconference?No

Video Teleconference?No

Click here to view all previous PRB Actions for this project

GENERAL INFORMATION

4. Project Manager / Presenter Information: 3. Form Date:

12/22/2015 Tricia Brown (602) 712-7046

205 S 17th Avenue, 614E 5. Form Created By:

Tricia Brown

PROJECT INFORMATION

6. Project Location / Name: 7. Type of Work:

GANADO WASH BRIDGE STR #1046 **BRIDGE REPLACEMENT** 

9. District: 11. County: 15. Fed ID #: 8. CPS Id: 10. Route: 12. Beg MP: 13. TRACS #: 14. Len (mi.):

XX1G Holbrook 264 Apache 446.0 H676801C 1.0 BR

(Tracs# not in Adv) 264-A(212)T

PROJECT REQUEST SUMMARY

17916 16. Original Program Budget (in \$000): 17. Original Program Item # (Current 5 Yr Program):

18. Current Approved 18a. (+/-) Program Budget 18b. Total Program Budget Program Budget (in \$000): Request (in \$000): After Request (in \$000):

-5.000 5.000

19. Currently Approved Budget Funding List: 19a. New / Budget Change Request Funding List:

Amount (in \$000): 5,000 Fund Item #: 17916 Amount (in \$000): -5,000 Fund Item #: 72316

Comments: Details: Comments: Details:

FY:2016-GANADO WASH FY:2016-CONTINGENCY-Pro

BRIDGE STR#1046-Construct gram Cost Adjustments

Bridge Replacement

I certify that I have verified AND received approval for ALL of the new Funding Sources listed above.

20. JPA #s:

**CURRENTLY APPROVED SCHEDULE CHANGE REQUEST / NEW PROJECT SCHEDULE** 

21. Current Fiscal Year: 21a. Request Fiscal Year to:

22. Current Bid Pkg Ready Date: 12/01/2015 22a. Request Bid Pkg Ready Date to:

23a. Request Bid Adv Date to: 23. Current Bid Adv Date: 02/01/2016

**ADDITIONAL DETAILS** 

24a. Scope Changed?No 24c. Work Type Changed?No 24d. What is the current Stage? Post Stage IV 24b. Project Name/Location Changed? No **Have ENVIRONMENTAL Clearance?**NO **Have MATERIALS Memo?**YES Have U&RR Clearance?NO Have C&S Approval?NO Have CUSTOMIZED Schedule?YES Have R/W Clearance?YES

**Scoping Document Completed?**YES

25. DESCRIPTION OF REQUEST:

Delete project.

**26. JUSTIFICATION:** 

Scope and budget of project will be combined with H8246 SR 264 Burnside - Fish Wash. Project limits overlap and construction management will be easier to facilitate as one project.

27. CONCERNS OF THE PROJECT TEAM REGARDING THE REQUEST:

**28. OTHER ALTERNATIVES:** 

**REQUESTED ACTIONS:** 

Request to be in PPAC Agenda for 1/4/2016 .

APPROVED/RECOMMENDED ACTIONS:

Delete Project. Item(s) Approved. Subject to PPAC Approval.

Page 138 of 175

#### PRB Item #: 05



# ARIZONA DEPARTMENT OF TRANSPORTATION INTERMODAL TRANSPORTATION DIVISION WER DRA DECLECT FORM (comics 2.2)

#### WEB PRB REQUEST FORM (version 3.0)

1. PRB MEETING DATE:12/22/2015

2. Phone Teleconference?No

Video Teleconference?No

At Phone #:
Click here to view all previous PRB Actions for this project

**GENERAL INFORMATION** 

3. Form Date: 4. Project Manager / Presenter Information:

12/23/2015 Tricia Brown (602) 712-7046

5. Form Created By:

Burnside - Fish Wash

Tricia Brown

205 S 17th Avenue, 614E

PROJECT INFORMATION

6. Project Location / Name:

7. Type of Work:

Shoulder widening, cattleguards, pavement R&R

 8. CPS Id:
 9. District:
 10. Route:
 11. County:
 12. Beg MP:
 13. TRACS #:
 14. Len (mi.):
 15. Fed ID #:

 HR1L
 Holbrook
 264
 Apache
 441
 H824601C
 9
 264-A(211)T

PROJECT REQUEST SUMMARY

16. Original Program Budget (in \$000): 17. Original Program Item # (Current 5 Yr Program): 3447

5447

 18. Current Approved
 18a. (+/-) Program Budget
 18b. Total Program Budget

 Program Budget (in \$000):
 Request (in \$000):
 After Request (in \$000):

 16.533
 5.467
 22.000

19. Currently Approved Budget Funding List:

19a. New / Budget Change Request Funding List:

Amount (in \$000): 15,733 Fund Item #: 18314 Amount (in \$000): 5,467 Fund Item #: 72316

<u>Comments:</u> <u>Details:</u> <u>Comments:</u> <u>Details:</u>

FY:2016-BURNSIDE - FISH . FY:2016-CONTINGENCY-Pro

WASH-Remove & Replace 2" gram Cost Adjustments

AC & AR-ACFC

Amount (in \$000): 800 Fund Item #: 15315

Comments: Details:

FY:2016-BURNSIDE - FISH

WASH-Fence & Cattle Guards

& Turn Lanes

I certify that I have verified AND received approval for ALL of the new Funding Sources listed above.

20. JPA #s:

CURRENTLY APPROVED SCHEDULE CHANGE REQUEST / NEW PROJECT SCHEDULE

21. Current Fiscal Year: 2016 21a. Request Fiscal Year to:

22. Current Bid Pkg Ready Date: 01/03/2016 22a. Request Bid Pkg Ready Date to:

23. Current Bid Adv Date: 02/01/2016 23a. Request Bid Adv Date to:

ADDITIONAL DETAILS

ADDITIONAL DE TAILO	
24a. Scope Changed? Yes	24c. Work Type Changed? Yes
24b. Project Name/Location Changed?No	24d. What is the current Stage? Post Stage IV
Have ENVIRONMENTAL Clearance?NO	Have MATERIALS Memo? YES
Have U&RR Clearance?NO	Have C&S Approval?NO
Have R/W Clearance?YES	Have CUSTOMIZED Schedule? YES
Scoping Document Completed? YES	

#### **25. DESCRIPTION OF REQUEST:**

Add scope and budget from H676801C.

#### **26. JUSTIFICATION:**

Project H6768, Ganado Wash Bridge, is a bridge project within the limits of this project, H8246. Combining the scope of the two projects will facilitate easier construction management and lower construction costs.

Change type of work to "Widen, RR AC & Replace Bridge"

#### 27. CONCERNS OF THE PROJECT TEAM REGARDING THE REQUEST:

#### **28. OTHER ALTERNATIVES:**

#### **REQUESTED ACTIONS:**

Change in Scope. Change in Work Type. Request to be in PPAC Agenda for 1/4/2016. Change in Budget.

#### APPROVED/RECOMMENDED ACTIONS:

Item(s) Approved. Subject to PPAC Approval.





# ARIZONA DEPARTMENT OF TRANSPORTATION INTERMODAL TRANSPORTATION DIVISION

WEB PRB REQUEST FORM (version 3.0)

1. PRB MEETING DATE:12/23/2015

2. Phone Teleconference?No

At Phone #:

Video Teleconference?No Click here to view all previous PRB Actions for this project

**GENERAL INFORMATION** 

4. Project Manager / Presenter Information: 3. Form Date:

12/28/2015 Myrna Bondoc (602) 712-8716 4983 STATEWIDE PROJECT MANAGEMENT

5. Form Created By:

SAN SIMON POE

Myrna Bondoc

205 S 17th Ave, , 614E

PROJECT INFORMATION

6. Project Location / Name:

7. Type of Work:

DESIGN FIBER OPTIC CABLE AND PAVEMENT REHAB

9. District: 11. County: 13. TRACS #: 8. CPS Id: 10. Route: 12. Beg MP: 14. Len (mi.): 15. Fed ID #:

VN1N Safford 10 Cochise 383.0 F001401D 0.1

(Tracs# not in Adv)

PROJECT REQUEST SUMMARY

16. Original Program Budget (in \$000): 7755 17. Original Program Item # (Current 5 Yr Program):

> 18a. (+/-) Program Budget 18b. Total Program Budget

18. Current Approved Program Budget (in \$000): Request (in \$000): After Request (in \$000):

80

19. Currently Approved Budget Funding List: 19a. New / Budget Change Request Funding List:

Amount (in \$000): Fund Item #: Amount (in \$000): Fund Item #: 74316

Comments: Details: Comments: Details:

FY:2016-PORT OF

**ENTRY-Operational Support /** 

Capital Purchases

20. JPA #s:

**CURRENTLY APPROVED SCHEDULE CHANGE REQUEST / NEW PROJECT SCHEDULE** 

21. Current Fiscal Year: 21a. Request Fiscal Year to: 16

22. Current Bid Pkg Ready Date: 22a. Request Bid Pkg Ready Date to:

23a. Request Bid Adv Date to: 23. Current Bid Adv Date:

**ADDITIONAL DETAILS** 

24a. Scope Changed?No	24c. Work Type Changed?No
24b. Project Name/Location Changed?No	24d. What is the current Stage? Pre Stage II
Have ENVIRONMENTAL Clearance?NO	Have MATERIALS Memo?NO
Have U&RR Clearance?NO	Have C&S Approval?NO
Have R/W Clearance?NO	Have CUSTOMIZED Schedule?NO
Scoping Document Completed?NO	

#### **25. DESCRIPTION OF REQUEST:**

Establish New Project.

#### **26. JUSTIFICATION:**

Data collection is not currently functional due to crushed pull boxes and severed fiber optic cables along the POE ramp and portions of the mainline. Ramps need full depth slab repairs and joint and crack repairs.

Staff \$72K

ICAP \$8k

#### 27. CONCERNS OF THE PROJECT TEAM REGARDING THE REQUEST:

#### 28. OTHER ALTERNATIVES:

### **REQUESTED ACTIONS:**

Establish a New Project.
Request to be in PPAC Agenda for 1/4/2016 .

## APPROVED/RECOMMENDED ACTIONS:

Item(s) Approved. Subject to PPAC Approval.



# PRB Item #: 02

# ARIZONA DEPARTMENT OF TRANSPORTATION INTERMODAL TRANSPORTATION DIVISION

WEB PRB REQUEST FORM (version 3.0)

At Phone #:

1. PRB MEETING DATE:12/08/2015

2. Phone Teleconference?No

Video Teleconference?No

Click here to view all previous PRB Actions for this project

**GENERAL INFORMATION** 

PROJECT INFORMATION 6. Project Location / Name:

3. Form Date: 4. Project Manager / Presenter Information:

12/08/2015 Kaveh Behbahani (602) 712-8895 9620 Traffic Safety Section 1615 W Jackson St,, 065R 5. Form Created By:

Kaveh Behbahani

7. Type of Work:

TOHONO O'ODHAM RESERVATION - IR 15, 19, 34 Sign replacement, Rumble Strips, Striping

10. Route: 8. CPS Id: 9. District: **11. County:** 12. Beg MP: 13. TRACS #: 14. Len (mi.): 15. Fed ID #: SJ1N Tucson 0000 Pima ITO SH64201C IT0-0(207)T

PROJECT REQUEST SUMMARY

16. Original Program Budget (in \$000): 17. Original Program Item # (Current 5 Yr Program):

18. Current Approved 18a. (+/-) Program Budget 18b. Total Program Budget Request (in \$000): After Request (in \$000): Program Budget (in \$000): 2.520 2.520

19. Currently Approved Budget Funding List: 19a. New / Budget Change Request Funding List:

Amount (in \$000): Fund Item #: 70116 Amount (in \$000): 2,520 Fund Item #:

Comments: Details: Comments: Details:

FY:2016-MODERNIZATION HRRRP/HSIP Special funds

FY 2016-Modernization of MS6E

Projects

20. JPA #s: 15-5226

ALL of the JPA(s) been signed? Yes ADOT will advertise this project? Yes

**CURRENTLY APPROVED SCHEDULE CHANGE REQUEST / NEW PROJECT SCHEDULE** 

21. Current Fiscal Year: 21a. Request Fiscal Year to: 16

22. Current Bid Pkg Ready Date: 22a. Request Bid Pkg Ready Date to: 02/15/2016 23. Current Bid Adv Date: 23a. Request Bid Adv Date to: 03/15/2016

**ADDITIONAL DETAILS** 

24a. Scope Changed? No	24c. Work Type Changed?No
24b. Project Name/Location Changed?No	24d. What is the current Stage? Stage IV
Have ENVIRONMENTAL Clearance? YES	Have MATERIALS Memo? YES
Have U&RR Clearance?YES	Have C&S Approval?NO
Have R/W Clearance?YES	Have CUSTOMIZED Schedule? YES
Scoping Document Completed? YES	

#### 25. DESCRIPTION OF REQUEST:

Establish new project.

#### 26. JUSTIFICATION:

**Project Description:** 

Striping, Rumble Strips, and Sign replacement along IRR 15, IRR 19, & IRR34.

Project is currently at 95pct, consultant is working on 100pct plans.

Project has obtained all clearances.

TIP/STIP approval is scheduled for December 2015.

Funds will be from MAP-21 High Risk Rural Roads Special Rule MS6E.

**PAG TIP ID 17.15** 

27. CONCERNS OF THE PROJECT TEAM REGARDING THE REQUEST:

#### **28. OTHER ALTERNATIVES:**

#### **REQUESTED ACTIONS:**

Establish a New Project.
Request to be in PPAC Agenda for 1/4/2016.

### APPROVED/RECOMMENDED ACTIONS:

Item(s) Approved. Subject to PPAC Approval.





# ARIZONA DEPARTMENT OF TRANSPORTATION INTERMODAL TRANSPORTATION DIVISION

WEB PRB REQUEST FORM (version 3.0)

1. PRB MEETING DATE:12/08/2015

2. Phone Teleconference?No

At Phone #: Video Teleconference?No

Click here to view all previous PRB Actions for this project

**GENERAL INFORMATION** 

3. Form Date: 4. Project Manager / Presenter Information:

12/14/2015 Ed Green (602) 920-3882

4977 Environmental Plan Sec Const 1611 W Jackson St., EM02 5. Form Created By:

Ralph Ellis

PROJECT INFORMATION

6. Project Location / Name: 7. Type of Work: Statewide Hazmat Analysis FY16 Hazmat Remediation

12. Beg MP: 9. District: 11. County: 13. TRACS #: 8. CPS Id: 10. Route: 14. Len (mi.): 15. Fed ID #:

UV1N Statewide 0.0 M589001X (Tracs# not in Adv)

PROJECT REQUEST SUMMARY

7720 16. Original Program Budget (in \$000): 17. Original Program Item # (Current 5 Yr Program):

18. Current Approved 18a. (+/-) Program Budget 18b. Total Program Budget Program Budget (in \$000): Request (in \$000): After Request (in \$000):

> 200 200

19. Currently Approved Budget Funding List: 19a. New / Budget Change Request Funding List:

Amount (in \$000): Fund Item #: Amount (in \$000): 200 Fund Item #: 77716

Comments: **Details:** Comments: Details:

FY:2016-ENVIRONMENTAL

SUPPORT

SERVICES-Support Services

I certify that I have verified AND received approval for ALL of the new Funding Sources listed above.

20. JPA #s:

**CURRENTLY APPROVED SCHEDULE CHANGE REQUEST / NEW PROJECT SCHEDULE** 

21. Current Fiscal Year: 21a. Request Fiscal Year to:

22. Current Bid Pkg Ready Date: 22a. Request Bid Pkg Ready Date to:

23a. Request Bid Adv Date to: 23. Current Bid Adv Date:

**ADDITIONAL DETAILS** 

24a. Scope Changed?.	24c. Work Type Changed?.
24b. Project Name/Location Changed?.	24d. What is the current Stage?N/A
Have ENVIRONMENTAL Clearance?.(	Have MATERIALS Memo?.(
Have U&RR Clearance?.(	Have C&S Approval?.(
Have R/W Clearance?.(	Have CUSTOMIZED Schedule?.(
Scoping Document Completed?.(	

### **25. DESCRIPTION OF REQUEST:**

Increase budget.

### **26. JUSTIFICATION:**

A statewide hazmat environmental analysis project has been funded annually and used by the EPG hazardous materials coordinator to assist the ADOT Districts in environmental remediation dealing with removal of hazardous materials statewide in ADOT ROW and on ADOT owned property. It is state funded. The project is used when remediation efforts are not tied to specific projects.

### 27. CONCERNS OF THE PROJECT TEAM REGARDING THE REQUEST:

### 28. OTHER ALTERNATIVES:

### **REQUESTED ACTIONS:**

Request to be in PPAC Agenda for 1/4/2016 . Change in Budget.

## APPROVED/RECOMMENDED ACTIONS:

Item(s) Approved. Subject to PPAC Approval.





# ARIZONA DEPARTMENT OF TRANSPORTATION INTERMODAL TRANSPORTATION DIVISION

WEB PRB REQUEST FORM (version 3.0)

At Phone #:

1. PRB MEETING DATE:12/15/2015

2. Phone Teleconference?No

Video Teleconference?No

Click here to view all previous PRB Actions for this project

**GENERAL INFORMATION** 

4. Project Manager / Presenter Information: 3. Form Date:

David Riley 12/18/2015 (602) 712-6632

4960 TRANS TECH GRPTOC CONST 2302 W Durango St, , PM02 5. Form Created By:

David Riley

PROJECT INFORMATION

6. Project Location / Name: 7. Type of Work:

Analyze Travel Time Data Develop diagnostic software

9. District: 8. CPS Id: 10. Route: **11. County:** 12. Beg MP: 13. TRACS #: 14. Len (mi.): 15. Fed ID #:

VD1N Phoenix 888 Maricopa 000 M519201X (Tracs# not in Adv)

PROJECT REQUEST SUMMARY

16. Original Program Budget (in \$000): 17. Original Program Item # (Current 5 Yr Program): 7741

18. Current Approved 18a. (+/-) Program Budget 18b. Total Program Budget Program Budget (in \$000): Request (in \$000): After Request (in \$000):

19. Currently Approved Budget Funding List: 19a. New / Budget Change Request Funding List:

99

Amount (in \$000): Fund Item #: Amount (in \$000): Fund Item #: 41416

Comments: Details: Details: Comments:

FY:2016-MAG REGIONWIDE-Posting Travel

Times on Dynamic Message

Signs (DMS)

I certify that I have verified AND received approval for ALL of the new Funding Sources listed above.

20. JPA #s:

**CURRENTLY APPROVED SCHEDULE** CHANGE REQUEST / NEW PROJECT SCHEDULE 2016

21. Current Fiscal Year: 21a. Request Fiscal Year to:

22. Current Bid Pkg Ready Date: 22a. Request Bid Pkg Ready Date to: 23a. Request Bid Adv Date to:

23. Current Bid Adv Date:

ADDITIONAL DETAILS

24a. Scope Changed?No 24c. Work Type Changed? No 24b. Project Name/Location Changed? No 24d. What is the current Stage? N/A Have ENVIRONMENTAL Clearance?NA **Have MATERIALS Memo?NA** Have U&RR Clearance?NA Have C&S Approval?NA Have CUSTOMIZED Schedule?NA Have R/W Clearance?NA **Scoping Document Completed?NA** 

25. DESCRIPTION OF REQUEST:

Establish new project.

26. JUSTIFICATION:

Request to develop a software tool that will quality check traffic data used in calculating travel times that are posted on DMS.

Consultant \$94k

Staff \$5k

27. CONCERNS OF THE PROJECT TEAM REGARDING THE REQUEST:

28. OTHER ALTERNATIVES:

### **REQUESTED ACTIONS:**

Establish a New Project.
Request to be in PPAC Agenda for 1/4/2016 .

## APPROVED/RECOMMENDED ACTIONS:

Item(s) Approved. Subject to PPAC Approval.



## **Project Committee Recommendations**

AIRPORT: SPONSOR:		BULLHEAD INTL CUNTY AIRPORT AUTHORITY				✓ New Project		
CATEGORY: PROJECT NUMBER: AIP NUMBER: DATE:	Commercial 6F2Z 3-04-0006-0	nmercial Service					nged F	Project
Current Prog Descriptio		Fiscal Year	State Share	Sponsor Share	FAA Share	Total	Amount	Priority Number
Extend Runway 16/34 (19 Ph. II (Site Preparation)	50' x 1,000')	2016	\$319,133.00	\$319,132.00	\$6,501,164.00	\$7,13	9,429.00	244
Revised Prog Descriptio		Fiscal Year	State Share	Sponsor Share	FAA Share	Total .	Amount	Priority Number
Justification For Rec Federal Match Grant	commendatio	on:						
Source of Funds:	·	2016 - F	ederal Program	s (State Match)				
Original Set-Aside	Amour	t commit	ted to date	Present Ba	alance	Balan	ce if App	proved
\$9,642,871		\$2,009,3	392	\$7,633,4	479	\$	7,314,34	6
Aeronautics Proj								
	J.	[ Ar	pproval [	] Disapproval		Date:	Octob	er 23, 2015
Aeronautics Repres	entative: 🔙	MIS		WK				
<b>Priority Planning</b>	Committee	Recom	mends to Tra	nsportation Bo	ard:			
		[ ] Ap	pproval [	] Disapproval		Date:	Decem	ber 2, 2015
State Transporta	tion Board	Action:						
		[ ] Ap	proval [	] Disapproval		Date:	Decemb	er 18, 2015

## **Project Committee Recommendations**

AIRPORT: WICKENBURG MUNI  SPONSOR: TOWN OF WICKENBURG  New Proj							w Proje	ct	
CATEGORY: PROJECT NUMBER: AIP NUMBER: DATE:	Public GA	23-2015					☐ Cha	anged F	Project
Current Progr Descriptio		Fiscal Year	State Sha	re S	ponsor Share	FAA Share	Tota	l Amount	Priority Number
Construct Apron		2016	\$14,726	00	\$14,727.00	\$300,000.00	\$3	29,453.00	123
Revised Prog Descriptio		Fiscal Year	State Sha	re S	ponsor Share	FAA Share	Tota	l Amount	Priority Number
Justification For Rec Federal Match Grant	commendatio	on:							
Source of Funds:		2016 -	Federal Progr	ams (	State Match)				
Original Set-Aside	Amour	t comm	itted to date		Present Ba	llance	Bala	nce if App	roved
\$9,674,557		\$2,296	,839		\$7,377,7	718		\$7,362,99	2
Aeronautics Proj	ect Develop		Committee F	Recon	Disapproval	PAC:	Date:	Novemb	er 18, 2015
Aeronautics Repres	entative: Ҵ	1817			Clar				
Priority Planning	Committee		nmends to 1 Approval	rans	portation Boat Disapproval	ard:	Date:	Janu	ary 4, 2016
State Transporta	tion Board	Action:							
		[]/	Approval	[ ]	Disapproval		Date:	Janua	ry 15, 2016

## **Project Committee Recommendations**

AIRPORT:

SPONSOR:

CATEGORY:

COTTONWOOD

Public GA

CITY OF COTTONWOOD

	F3C -04-012-016-2015 ecember 2, 2015					
Current Prograr Description	n Fiscal Year	State Share	Sponsor Share	FAA Share	Total Am	Priority ount Number
Rehabilitate Apron (Design	Only) 2016	\$5,148.00	\$5,147.00	\$104,861.00	\$115,15	6.00 155
Revised Prograr Description	n Fiscal Year	State Share	Sponsor Share	FAA Share	Total Amo	Priority ount Number
<b>Justification For Reco</b> l Federal Match Grant	mmendation:					
Source of Funds:	2016 E	adoral Dragram	a (Ctata Matah)			
Original Set-Aside	Amount commit	ederal Program	Present Ba	lanca	Polomos i	f Ammuovod
\$9,674,557	\$2,311,5		\$7,362,9		Balance if Approved \$7,357,844	
Aeronautics Projec	t Development Co		ommends to PF  ] Disapproval	PAC:	Date: De	ecember 2, 2015
Aeronautics Represent			118		paio.	300111501 Z, 2010
Priority Planning Co	ommittee Recomr	nends to Trai	nsportation Boa	ırd:		
	[ ] Ap	proval [	] Disapproval		Date:	January 4, 2016
State Transportatio	n Board Action:					
	[ ] Ap	proval [	] Disapproval		Date: J	anuary 15, 2016

**☑** New Project

☐ Changed Project

## **Project Committee Recommendations**

AIRPORT:	NOGALES II	1-10 -	rv.		<b>~</b>	New Proje	ct
SPONSOR: CATEGORY: PROJECT NUMBER: AIP NUMBER:	Public GA	Z COUN	i T			Changed I	Project
DATE:	November 5	, 2015					
Current Progr Description		Fiscal - Year	State Share	Sponsor Share	FAA Share	Total Amount	Priority Number
Emergency repairs to airf damaged by lightning	ield lighting	2016	\$41,000.00	\$4,555.00	\$0.00	\$45,555.00	221
Revised Prog Description		Fiscal Year	State Share	Sponsor Share	FAA Share	Total Amount	Priority Number
Justification For Rec	commendatio	on:					
Source of Funds:		2016 - Sta	ite/Locai Progra	am (State Match)			
Original Set-Aside	Amoun	t commit	ted to date	Present Ba	lance	Balance if Ap	proved
\$14,472,408		\$10,686,	721	\$3,785,6	887	\$3,744,687	
Aeronautics Proj	ect Develop						
Aeronautics Represe	entative:	at 2	oproval [	] Disapproval	W	Date: Noverr	ber 5, 2015
<b>Priority Planning</b>	Committee	Recom	nends to Tra	nsportation Bo	ard:		
		[ ] Ap	proval [	] Disapproval	Ι	Date: Decem	nber 2, 2015
State Transportat	tion Board						
		[ ] Ap	proval [	] Disapproval	[	Date: Decemb	per 18, 2015

## **Project Committee Recommendations**

AIRPORT: YUMA MCAS/YUMA INTL SPONSOR: YUMA COUNTY AIRPORT AUTHORITY						□ New Project		
SPONSOR: CATEGORY: PROJECT NUMBER: AIP NUMBER:	Commercial Service  R: 4S1X					Chang	ged Project	
DATE:	Decembe	er 1, 2015						
Current Progr Descriptio		Fiscal Year	State Share	Sponsor Share	FAA Share	Total Am	Priority nount Number	
Design/constr. rehab. of papers section south of Tv 800 ft x 350 ft (30,000 sy	vv F that is	2014	\$1,800,000.00	\$200,000.00	\$0.00	\$2,000,0		
Revised Prog Description		Fiscal Year	State Share	Sponsor Share	FAA Share	Total Am	Priority nount Number	
Same		2016	\$2,195,000.00	\$243,888.89	\$0.00	\$2,438,8	88.89 160	
Justification For Rec	commenda	ation:						
Source of Funds:		2016 - Sta	ate/Local Progra	ım (State Match)				
Original Set-Aside	Amo	unt commit	ted to date	Present Ba	lance	Balance	if Approved	
\$14,474,585		\$10,725,	544	\$3,749,0	41	\$3,3	354,041	
Aeronautics Proje	ect Devel	opment Co	ommittee Rec	ommends to PF	PAC:			
		[★] Ar	pproval [	] Disapproval		Date: D	ecember 1, 2015	
Aeronautics Represe	entative:	SMORE		106				
Priority Planning	Committe	ee Recom	mends to Trai	nsportation Boa	ırd:			
		[ ] Ap	pproval [	] Disapproval		Date:	January 5, 2016	
State Transportat	ion Boar	d Action:						
		[ ] An	proval [	1 Disapproval		Date:	January 15, 2016	

## STATE ENGINEER'S REPORT December 2015

The Status of Projects Under Construction report for December 2015 shows 123 projects under construction valued at \$774,981,648.13. The transportation board awarded 15 projects during December valued at approximately \$277.8 million.

During December the Department finalized 12 projects valued at \$8,934,456.15. Projects where the final cost exceeded the contractors bid amount by more than 5% are detailed in your board package.

Year to date we have finalized 77 projects. The total cost of these 77 projects has exceeded the contractors bid amount by 4.6%. Deducting incentive/bonus payments, revisions, omissions and additional work paid for by others, fiscal year to date reduces this percentage to .4%.

## MONTHLY CONSTRUCTION REPORT

# December 2015

PROJECTS UNDER CONSTRUCTION	123
MONETARY VALUE OF CONTRACTS	\$774,981,648.13
PAYMENTS MADE TO DATE	\$591,419,092.13
INTERSTATE	30
PRIMARY	55
LOCAL GOVERNMENT	35
NON-FEDERAL AID	3
OTHER	0
CONTRACTS EXECUTED IN DECEMBER 2015	12
MONETARY AMOUNT OF CONTRACTS EXECUTED	\$238.113.992.50

FIELD REPORTS SECTION

EXT. 7301

# Arizona Department of Transportation Field Reports Section Completed Contracts Fiscal Year 2016

December, 2015

Project Number	Location District	State Estimate	Contractor	Bid Amonnt	Final Cost	Monetary	Percent
S@M-0-(200)T SL64401C	MAIN ST.,SOMERTON AVE. Yuma District						-
Working Days: $63 = 60$ Days Used: $63$	) + 3						
		231,826.00	DPE CONSTRUCTION, INC.	Low Bid = \$2 \$254,653.00	22,827.00 or 9.85% over State Estimate \$258,305.13	\$3,652.13	1.4 %
		231,020.00		,,,,,,,,,,,,,,,,,,,,,,,,,,,,,,,,,,,,,,,			
PPN-0-(205)T SS91901C	HUNT HIGHWAY PHASE 1A						
Working Days: 361 = 3	Phoenix District 300 + 21 + 40			•			
Days Used: 360		6,270,695.00	SKANSKA USA CIVIL WEST ROCKY MOUNTAIN DISTRICT INC.	Low Bid = (\$3 \$5,879,189.53	391,505.47) or 6.24% under State Estimate \$6,269,794.02	\$390,604.49	6.6 %
PAY-0(201)A	TOWN OF PAYSON						
SH54001P	Prescott District				•		
Working Days: 365 Days Used: 276							
			TOWN OF PAYSON	! Low Bid = (\$6	0.00) or 0.00% under State Estimate		
		49,885.15		\$49,885.15	\$51,581.12	\$1,695.97	3.4 %
SCT-0(222)A	CITY OF						
SH55601P	SCOTTSDALE Phoenix District		·				
Working Days: 443 = Days Used: 443	365 + 78		•				
		140,502.68	CITY OF SCOTTSDALE	Low Bid = (\$\)\$140,502.68	0.00) or 0.00% under State Estimate \$131,521.88	(\$8,980.80)	-6.4 %

# Arizona Department of Transportation Field Reports Section Completed Contracts Fiscal Year 2016

December, 2015

Project Number	Location District	State Estimate	Contractor	Bid Amount	Final Cost	Monetary	Percent
CFDA #20.520 GAZ2001P	GRAND CANYON BUS SHELTER Flagstaff District					,	
Working Days: 120 Days Used: 51			e e				
		284,024.52	CONCO CONCRETE SPECIALISTS	Low Bid = \$284,024.52	(\$0.00) or 0.00% under State Estimate \$318,211.16	\$34,186.64	12.0 %
FLA-0(218)T	VARIOUS						
SH59701C	LOCATIONS Flagstaff District					· ·	
Working Days: 160 = Days Used: 136							
		229,657.00	SUNLINE CONTRACTING, LLC	Low Bid = \$247,409.23	\$17,752.23 or 7.73% over State Estimate \$234,017.78	(\$13,391.45)	-5.4 %
SAF-0-(204)T SL68301C	14 AV HIGHLINE CANAL AND GRAVE Safford District						
Working Days: 75 Days Used: 71	•		1 5				
		358,245.00	CKC CONSTRUCTION & MATERIALS LLC	Low Bid = \$367,968.27	\$9,723.27 or 2.71% over State Estimate \$343,192.58	(\$24,775.69)	-6.7 % ·
NH-087B(220)T	SR 87 @ MCDOWELL						•
HX24401C	Phoenix District						
Working Days: 158 = Days Used: 157	120 + 13 + 25						
		296,926.55	C S CONSTRUCTION, INC.	Low Bid = \$242,020.00	(\$54,906.55) or 18.49% under State Estimate \$278,129.91	\$36,109.91	14.9 %

# Arizona Department of Transportation Field Reports Section Completed Contracts Fiscal Year 2016 December, 2015

Project Number	Location District	State Estimate	Contractor	Bid Amount	Final Cost	Monetary	Percent
WBG-0-(201)T SL69001C	1962 HASSAYAMPA RIVER BRIDGE O Prescott District						
Working Days: 150 Days Used: 149							
		370,921.00	AJP ELECTRIC, INC.	Low Bid = \$429,512.80	\$58,591.80 or 15.80% over State Estimate \$399,695.07	(\$29,817.73)	-6.9 %
999-A-(377)T H850901C	I-17 NB AND I-40 EB & WB Flagstaff District		:	:			
Working Days: 60 Days Used: 40							
		939,318.22	PAVEMENT MARKING, INC.	Low Bid = \$394,950.11	(\$544,368.11) or 57.95% under State Estimate \$379,910.08	(\$15,040.03)	-3.8 %
MM0-0-(211)T SH60401C	VARIOUS LOCATIONS						
Working Days: 120 = Days Used: 120							
	:	134,579.50	SUNLINE CONTRACTING, LLC	Low Bid = \$97,958.28	(\$36,621.22) or 27.21% under State Estimate \$91,204.93	(\$6,753.35)	-6.9 %
040-C-(220)T	COUNTY LINE TI UP						
H886901C  Working Days: 30  Days Used: 26	Flagstaff District			,			
20,2 23.2		183,317.00	MEADOW VALLEY CONTRACTORS, INC.	Low Bid = \$190,713.00	\$7,396.00 or 4.03% over State Estimate \$178,892.49	(\$11,820.51)	-6.2 %

## Completed Contracts (Fiscal Year 2016)

## December, 2015

Totals	No. of Contracts	State Estimate	Bid Amount	Final Cost
# of Projects: 12	. 12	\$9,489,897.62	\$8,578,786.57	\$8,934,456.15
•	4	Monetary		Monetary
		(\$911,111.05)		\$355,669.58

### Accumulation to Date (FiscalYear 2016 ONLY)

No. of Contracts	÷	Accumulative State Estimate	Bid Amount	Final Cost	Monetary	: Percent
74	•	\$111,338,804.50	\$108,273,670.70	\$113,226,103.50	\$4,952,432.80	4.6%

Prepared By:

Checked By:

Yvonne Navarro

Field Reports Unit, X6849

Lenyne Hickson, Manager Field Reports Unit, X7301

# FINAL COST VS BID ADJUSTED FISCAL YEAR 2016

-		LESS ADJUSTMENTS FOR							
	CUMULATIVE	REVISIONS/	INCENTIVE/	ADD'L WO	RK PD	<u>CUMULATIVE</u>	CUMULATIVE BID	<u>ADJUSTED</u>	
<u>MONTH</u>	FINAL COST	OMISSIONS #4 & #5	BONUS #7	OTHERS	<u>} #3</u>	<u>ADJ</u>	<u>AMOUNT</u>	<u>FINAL COST</u>	ADJ CUM
									: <u>.</u>
Jul-15	\$ 17,361,297	\$ 244,860	\$ 105,60	3 \$	64,289	\$ 414,752			-3.8%
Aug-15	\$ 69,795,533	\$ 1,678,322	\$ 1,032,09	2 \$	69,503	\$ 3,194,670			3.5%
Sep-15	\$ 89,888,763	\$ 362,260	\$ 430,07	2 \$	-	\$ 3,987,002		\$ 85,901,761	0.7%
Oct-15		\$ 88,169	\$ 1,17	B \$		\$ 4,076,349		\$ 92,667,236	0.6%
Nov-15	\$ 104,291,647	\$ 33,101			5,225	\$ 4,238,295		\$ 100,053,352	0.4%
Dec-15	\$ 113,226,104	\$ 211,682	\$ 41,06	7 \$		\$ 4,491,044	\$ 108,273,671	\$ 108,735,060	0.4%
Jan-16	\$ -	\$ -	\$ -	\$		\$ 4,491,044		\$ (4,491,044)	
Feb-16	\$ -	\$ -	\$ -	\$	_	\$ 4,491,044		\$ (4,491,044)	·
Mar-16	\$ -	\$ -	\$ -	\$	_	\$ 4,491,044		\$ (4,491,044)	
Apr-16	\$ -	\$ -	-	\$	_	\$ 4,491,044	\$	\$ (4,491,044)	***
May-16	\$ -	\$ -	\$ -	\$		\$ 4,491,044	\$ -	\$ (4,491,044)	1.0
Jun-16	\$ -	\$ -	\$ -	\$	<u>-</u>	\$ <u>4,491,044</u>	\$	\$ (4,491,044)	
		<b>.</b>	¢ 4.722.62	O   Φ	120 010	\$ 4,491,044			1
		\$ 2,618,394	\$ 1,733,63	2 \$	139,018	<b>3</b> 4,491,044	:		
		<u> </u>		<u> </u>		<u> </u>	· · · · · · · · · · · · · · · · · · ·		
						į	· · · · · · · · · · · · · · · · · · ·		İ
									<del> </del>
	· ·								
e-mail to	Barb Domke at ye	ar end							
			<u> </u>	EVIANE: 10	)		Cook Cumana	V46 ylay	
G:\ITD\FIELDREPORTS\F REPTS\BOARD REPORT\Board Report FY '16\Final Cost Summary FY 15-16\Final Cost Summary FY16.xlsx									

### **CONTRACTS: (Action As Noted)**

Federal-Aid ("A" "B" "T" "D") projects do not need FHWA concurrence, but must comply with DBE regulations; other projects are subject to FHWA and/or local government concurrence and compliance with DBE regulations.

\*ITEM 9a: **BOARD DISTRICT NO.: 6** Page 169

BIDS OPENED: December 18, 2015

TOWN OF QUARTZSITE **HIGHWAY:** TOWN OF QUARTZSITE

QUARTZSITE ELEM. SCHOOL AND EDUCATION OPTIONS CENTER SECTION:

MOON MOUNTAIN AVENUE, MAIN ST. TO QUAIL TRAIL

COUNTY: LA PAZ

ROUTE NO.: LOCAL

PROJECT : TRACS: QTZ-0-(204)T; 0000 LA QTZ SF01401C

QTZ-0-(205)T; 0000 LA QTZ SZ08101C

FUNDING: 94% FEDS 6% LOCAL

LOW BIDDER: GREY MOUNTAIN CONSTRUCTION, LLC.

LOW BID AMOUNT: \$ 719,248.00

STATE ESTIMATE: \$860,233.65

\$ UNDER ESTIMATE: (\$ 140,985.65)

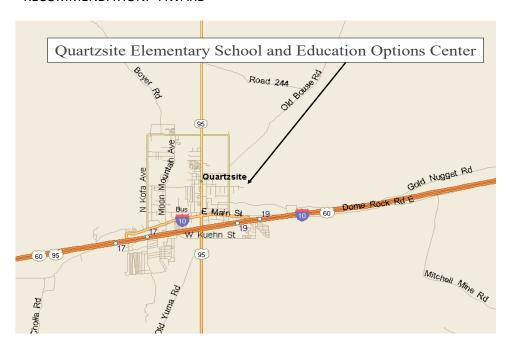
% UNDER ESTIMATE: (16.4%)

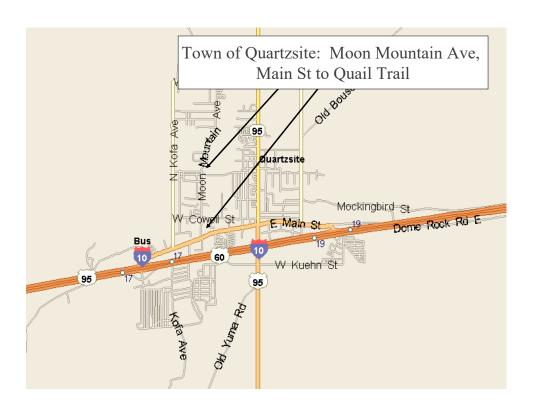
PROJECT DBE GOAL: 7.52%

BIDDER DBE PLEDGE: 35.93%

NO. BIDDERS: 7

RECOMMENDATION: AWARD





\*ITEM 9b: BOARD DISTRICT NO.: 3 Page 173

BIDS OPENED: December 4, 2015

HIGHWAY: SR 19B, NOGALES BUSINESS ROUTE

SECTION: INTERNATIONAL BORDER - MARIPOSA/SR89

COUNTY: SANTA CRUZ

ROUTE NO.: I – 19 BUSINESS

PROJECT: TRACS: B19-A(201)T; 019B SC 000 H839401C

FUNDING: 94% FEDS 6% STATE

LOW BIDDER: GRANITE CONSTRUCTION COMPANY

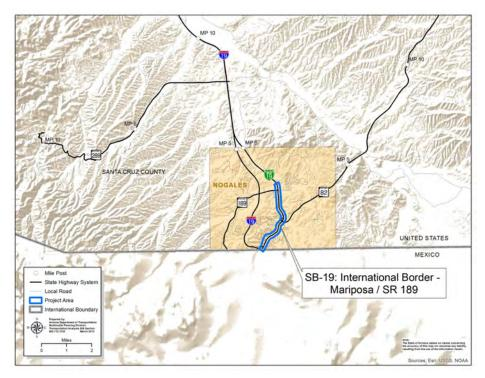
LOW BID AMOUNT: \$ 3,414,143.00 STATE ESTIMATE: \$ 2,840,877.30

\$ OVER ESTIMATE: \$ 573,265.70

% OVER ESTIMATE: 20.2% PROJECT DBE GOAL: 6.80% BIDDER DBE PLEDGE: 6.94%

NO. BIDDERS: 4

RECOMMENDATION: AWARD



Printed: 1/7/2016 Page 1 of 1

# ARIZONA DEPARTMENT OF TRANSPORTATION INTERMODAL TRANSPORTATION DIVISION CONTRACTS AND SPECIFICATIONS SECTION

# **BID RESULTS**

### **Completion Date:**

3

62,273,795.40

450 Calendar Days

The proposed Design-Build project work is located in Maricopa County on US 60 Grand Avenue at Bell Road Intersection. The work includes design and construction for a grade-separated crossing of US 60 with Bell Road elevated over US 60 and the BNSF Railway. The work includes constructing pavement, structures, retaining walls, barrier, drainage, signing, pavement markings, street lighting, traffic signals, ITS, utilities relocation, landscape restoration, and AR-ACFC.

Bid Opening Date: 12/18/2015, Prequalification Required, Engineer Specialist: Shah Rimpal

	Project No.			Highway Termini	Location	Item
060 MA 142 H848501C 060-B-NFA		WICKE	NBURG - PHOENIX HIGHWAY (US 60)	US60/BELL ROAD TI Phoenix District		
Rank	Bid Amount "A+B"	"A" Amou	unt	Contractor Name		
1	49,335,000.00	\$41,96	5,000.00	COFFMAN SPECIALTIES, INC.	9685 VIA EXCELENCIA, SUITE 200 SAN DIEGO, CA 92126	
	50,725,115.00	\$40,82	5,115.00	DEPARTMENT		
2	55,274,070.02	\$46,03	4,070.02	PULICE CONSTRUCTION, INC.	2033 W. MOUNTAIN VIEW RD. PHOENIX, AZ 85021	

Apparent Low Bidder is 2.8% Over Department Estimate (Difference = \$1,139,885.00) (Percentage Based on "A" Amount)

4640 E. COTTON GIN LOOP PHOENIX, AZ 85040

\$52,373,795.40 HAYDON BUILDING CORP

### ARIZONA DEPARTMENT OF TRANSPORTATION

CONTRACTS AND SPECIFICATIONS SECTION

# PUBLIC NOTICE REQUEST FOR STATEMENT OF QUALIFICATIONS

FOR

060-MA 142 H8485 01C 060-B-NFA WICKENBURG – PHOENIX HIGHWAY (US 60) US 60(GRAND AVENUE)/BELL ROAD TI

### **DESIGN AND CONSTRUCT NEW TRAFFIC INTERCHANGE**

The ARIZONA DEPARTMENT OF TRANSPORTATION (ADOT or Department) is soliciting Statements of Qualifications (SOQ) from Design-Build Proposer, under A.R.S. Title 28, Chapter 20, Article 13 relating to Design-Build Contracts, to utilize the Design-Build contracting procedure for the design and construction of a grade-separated crossing of US 60 with Bell Road elevated over US 60 and the BNSF Railway within Maricopa County and the City of Surprise.

Department programmed amount for design and construction of this project is **\$49,000,000**. The location and description of the proposed work are as follows:

The proposed Design-Build project work is located in Maricopa County on US 60 Grand Avenue at Bell Road Intersection. The work includes design and construction for a grade-separated crossing of US 60 with Bell Road elevated over US 60 and the BNSF Railway. The work includes constructing pavement, structures, retaining walls, barrier, drainage, signing, pavement markings, street lighting, traffic signals, ITS, utilities relocation, landscape restoration, and ARACFC.

All format requirements, submittal guidelines, instructions and documentation submission contained in this RFQ Package are for the ADOT Project and Project Number referenced above. Submittals failing to follow the format, submittal guidelines or any other instructions outlined in this RFQ Package will be rejected. ADOT reserves the right to reject any and all submittals, cancel the advertisement, negotiations or contract at any time in the best interest of the State.

The method for determining the lowest Price Proposal for this project is known as "A+B", and will take into account the price offering of the Design-Build Proposer, the Technical Proposal Score, and the time within which the Design-Builder will achieve Substantial Completion of the entire project. Detailed Selection Procedures will be set forth in the RFP Package.

Disadvantaged Business Enterprises will be afforded full opportunity to submit bids in response to this solicitation and will not be discriminated against on the grounds of race, color, sex, or national origin in consideration for an award.

The Request for Qualification (RFQ) Package for this Design-Build Project may be obtained from Contracts and Specifications Section, 1651 West Jackson, Room 121F, Phoenix, AZ (Telephone: (602) 712-7221). These documents should be available for sale to interested parties within one week following the advertisement. The cost is \$12 payable at time of order by cash, check or money order for the RFQ Package. The RFQ Package includes Additional Reports, Studies, and Reference Materials, which are provided on CD. Checks should be made payable to the Arizona Department of Transportation. No refund will be made for any documents returned. The Department cannot guarantee mail delivery.

This project is not eligible for electronic bidding.

Effective the date of Public Advertisement of this project, no further contact is allowed with ADOT Staff and the General Consultant. This restriction is in effect until Price Proposals are opened. The questions of an administrative or contractual nature must be submitted in writing as specified in the RFQ Package to Rimpal Shah (602-712-8377, rshah@azdot.gov).

Statement of Qualifications (SOQ) from firms interested in the project will be received in sealed packages until **2:00 P.M. Arizona Time on March 27, 2015.** See the attached Request for Qualifications package for further details regarding submission of SOQs. No Statements will be accepted after the time and date specified.

SOQs delivered in person, courier or by mail using the U.S. Postal Service shall be submitted to the following address:

Arizona Department of Transportation Intermodal Transportation Division Contracts and Specifications Section 1651 W. Jackson, MD 121F Phoenix, AZ 85007-3212 Proposers are solely responsible for all costs and expenses of any nature associated with responding to this RFQ including providing supplemental information. ADOT will not reimburse such costs in whole or in part in any circumstance.

In order to qualify for selection, interested Design-Build Proposers shall be prequalified through the Department for the performance of the work. If the Design-Build Proposer is a consortium, all members shall be pre-qualified with the Department, as either a contractor or a designer. A member's share of a consortium may not exceed its pre-qualification limit. Design-Build Proposers that are not pre-qualified shall submit the prequalification application a minimum of **five days** prior to the submittal of SOQ. Firms proposing as a joint venture shall submit their joint venture application a minimum of **five days** prior to the SOQ due date to Contracts and Specifications Section.

Contractor Pre-qualification information may be obtained through Contracts and Specifications Section. Designer Pre-qualification information may be obtained through Engineering Consultants Section's website: <a href="http://www.azdot.gov/Highways/ecs/index.asp">http://www.azdot.gov/Highways/ecs/index.asp</a>.

The Department will select at least three (3), but no more than five (5), Design-Build Proposers for further consideration from among those submitting SOQs.

The opening of sealed Price Proposal is tentatively scheduled in October 2015 as specified in Section B Schedule of the RFQ Package. The exact date and time for the opening of sealed Price Proposal will be set forth in the RFP.

Firms submitting SOQs shall have the appropriate licenses in compliance with Arizona Revised Statutes, Title 32, Chapter 1 - Architects, Assayers, Engineers, Geologists, Landscape Architects, and Land Surveyors; and Arizona Revised Statutes, Title 32, Chapter 10 - Contractors. It is the Design-Build Proposer's responsibility to verify that all firms in the SOQ submittal have the proper Arizona Licenses and/or Registrations, and DBE Certification if applicable, for the services to be performed under this contract.

Licensing information is available from:

Registrar of Contractors 3838 N. Central Ave, Suite 400 Phoenix. AZ 85012-1906

Phone: (602) 542-1525 Fax: (602) 542-1599 Board of Technical Registration 1110 W. Washington Street, Suite 240

Phoenix, AZ 85007 Phone: (602) 364-4930 Fax: (602) 364-4931 Printed: 1/7/2016 Page 1 of 2

# ARIZONA DEPARTMENT OF TRANSPORTATION INTERMODAL TRANSPORTATION DIVISION CONTRACTS AND SPECIFICATIONS SECTION

## **BID RESULTS**

### **Completion Date:**

90 Working Days

The proposed work for project 0000 LA QTZ SZ08101C is located in La Paz County on North Moon Mountain Ave, within the Town Limits of Quartzsite, beginning at Main Street and extends approximately 0.71 miles North to Quail Trail Street. The work consists of removing existing asphaltic concrete pavement and replacing with Asphaltic Concrete (Miscellaneous Structural). The work also includes placing aggregate Base, constructing sidewalk, replacing pavement marking, and other related work.

The proposed work for project 0000 LA QTZ SF01401C is located in La Paz County along Kofa Ave and in front of the Ed Options Online Learning Center within the Town Limits of Quartzsite. The work consists of constructing pathway, sidewalk and other related work.

Bid Opening Date: 12/18/2015, Prequalification Required, Engineer Specialist: Jalal Kamal

	Project No.	Highway Termini	Location	Item
0000 LA	A QTZ SF01401C QTZ-0-(204)T	TOWN OF QUARTZSITE	QUARTZSITE ELEM SCH & EDOPTION Yuma District L	LOCAL
0000 LA	A QTZ SZ08101C QTZ-0-(205)T	TOWN OF QUARTZSITE	MOON MTN AVE;MAIN ST-QUAIL TR Yuma District	LOCAL
Rank	Bid Amount	Contractor Name	Address of Contractor	
1	\$719,248.00	GREY MOUNTAIN CONSTRUCTION, LLC	3190 SOUTH GILBERT ROAD SUITE #5 CHANDLER, AZ 85286	
2	\$750,525.00	CEMEX CONSTRUCTION MATERIALS SOUTH, LLC.	2088 East 20TH STREET YUMA, AZ 85365-2507	
	\$860,233.65	DEPARTMENT		
3	\$874,685.88	J. BANICKI CONSTRUCTION, INC.	6423 S. ASH AVENUE TEMPE, AZ 85283	
4	\$877,100.00	FALCONE BROS & ASSOCIATE INC.	15885 N. EQUESTRIAN TRL TUCSON, AZ 85739	
5	\$887,434.90	INTERMOUNTAIN WEST CIVIL CONSTRUCTORS, INC.	1564 N. ALMA SCHOOL RD, SUITE #200 MESA, AZ 85201	

Printed: 1/7/2016 Page 2 of 2

Rank	Bid Amount	Contractor Name	Address of Contractor
6	\$892,900.00	N.G.U CONTRACTING, INC.	2320 E. BASELINE RD, SUITE #148-459 PHOENIX, AZ 85042-6951
7	\$1,084,000.00	FANN CONTRACTING, INC	PO BOX 4356 PRESCOTT, AZ 86302

Apparent Low Bidder is 16.4% Under Department Estimate (Difference = (\$140,985.65))

### ARIZONA DEPARTMENT OF TRANSPORTATION

### ADVERTISEMENT FOR BIDS

BID OPENING: FRIDAY, DECEMBER 18, 2015, AT 11:00 A.M. (M.S.T.)

TRACS NO 0000 LA QTZ SZ081 01C PROJ NO STP-QTZ-0(205)T TERMINI TOWN OF QUARTZSITE

LOCATION N. MOON MOUNTAIN AVE; W. MAIN ST TO W. QUAIL TRAIL ST.

TRACS NO 0000 LA QTZ SF014 01C PROJ NO SRS-QTZ-0(204)T TERMINI TOWN OF QUARTZSITE

LOCATION QUARTZSITE ELEM. SCHOOL AND ED OPTIONS CENTER

ROUTE NO. MILEPOST DISTRICT ITEM NO. N/A YUMA LOCAL

The amount programmed for this contract is \$779,000.00. The location and description of the proposed work and the representative items and approximate quantities are as follows:

The proposed work for project 0000 LA QTZ SZ08101C is located in La Paz County on North Moon Mountain Ave, within the Town Limits of Quartzsite, beginning at Main Street and extends approximately 0.71 miles North to Quail Trail Street. The work consists of removing existing asphaltic concrete pavement and replacing with Asphaltic Concrete (Miscellaneous Structural). The work also includes placing aggregate Base, constructing sidewalk, replacing pavement marking, and other related work.

The proposed work for project 0000 LA QTZ SF01401C is located in La Paz County along Kofa Ave and in front of the Ed Options Online Learning Center within the Town Limits of Quartzsite. The work consists of constructing pathway, sidewalk and other related work.

REPRESENTATIVE ITEMS	UNIT	QUANTITY
Grading Roadway For Pavement	Sq. Yd.	11,000
Aggregate Base, Class 2	Cu. Yd.	1,100
Asphaltic Concrete (Miscellaneous Structural)	Ton	1,500
Pavement Marking (Thermoplastic)	L. Ft.	13,000
Permanent Pavement Marking (Painted)	L. Ft.	9,300
Concrete Curb And Gutter (Varies Types)	L. Ft.	7,000
Concrete Sidewalk (C-05.20) (Varios Thickness)	Sq. Ft.	35,800
Contractor Quality Control	L. Sum	1
Construction Surveying and Layout	L. Sum	1

The time allowed for the completion of the work included in this project will be 90 working days.

The Arizona Department of Transportation, in accordance with the provisions of Title VI of the Civil Rights Act of 1964 (78 Stat. 252.42 U.S.C. §§ 2000d-4) and the Regulations, hereby notifies all bidders that it will affirmatively ensure that any contract entered into pursuant to this advertisement, Disadvantaged Business Enterprises will be afforded full and fair opportunity to submit bids in response to this invitation and will not be discriminated against on the grounds of race, color, or national origin in consideration for an award.

The minimum contract-specified goal for participation by Disadvantaged Business Enterprises in the work, as a percentage of the total amount bid, shall be **7.52**.

Project plans, special provisions, and proposal pamphlets may be purchased from Contracts and Specifications Section, 1651 W. Jackson, Room 121F, Phoenix, AZ 85007-3217, (602) 712-7221. Plans and bidding documents should be available for sale to bidders within one week following the advertisement for bids. The cost is \$27, payable at time of order by cash, check or money order. Please indicate whether a bid proposal package or a subcontractor/supplier set is desired. An additional fee of \$5

will be charged for each set of Special Provisions requested which is not accompanied by the purchase of a related set of project plans. Checks should be made payable to the Arizona Department of Transportation. No refund will be made for plans and specifications returned. We cannot guarantee mail delivery.

This project is eligible for electronic bidding.

Cross sections and/or earthwork quantity sheets, if available, may be ordered from the Control Desk of Roadway Design Section at (602) 712-8667. Orders must be placed at least five days prior to bid opening to insure availability. Documents may be picked up and paid for at Contracts & Specifications Section.

No contracting firm will be issued a proposal pamphlet until it has become prequalified. The Application for Contractor Prequalification shall be filed at least 15 calendar days prior to the bid opening date. The Application may be obtained from Contracts and Specifications Section.

No award will be made to any contractor who is not a duly licensed contractor in accordance with Arizona Revised Statutes 32-1101 through 32-1170.03.

All labor employed on this project shall be paid in accordance with the minimum wage rates shown in the General Wage Decision. These rates have been determined in accordance with the requirements of the law and issued by the Secretary of Labor for this project. The wage scale is on file in Contracts and Specifications Section and copies may be obtained at all reasonable times.

A proposal guaranty in the form of either a certified or a cashier's check made payable to the State Treasurer of Arizona for not less than ten percent of the amount of the bid or in the form of a surety (bid) bond for ten percent of the amount of the bid shall accompany the proposal.

Surety (bid) bonds will be accepted only on the form provided by the Department and only from corporate sureties authorized to do business in Arizona.

Proposal pamphlets shall be submitted only in the envelope provided by the Department to:

Arizona Department of Transportation Intermodal Transportation Division Contracts and Specifications Section 1651 West Jackson Street, Room 121F Phoenix, Arizona 85007-3217

Sealed bids will be received until the hour indicated and then publicly opened and read. No bids will be received after the time specified.

Engineering Specialist: JALAL KAMAL (602) 712-6920 Construction Supervisor: JAIME HERNANDEZ (928) 317-2158

STEVE BEASLEY, Engineer Manager Contracts & Specifications Section

J.K.sz08101c & sf01401c: Advertised on October 15, 2015

Printed: 1/7/2016 Page 1 of 1

# ARIZONA DEPARTMENT OF TRANSPORTATION INTERMODAL TRANSPORTATION DIVISION CONTRACTS AND SPECIFICATIONS SECTION

## **BID RESULTS**

### **Completion Date:**

200 Calendar Days

The proposed pavement rehabilitation work is located in Santa Cruz County on SR 19B near Nogales. This project begins at milepost 0.09 and extends north to mile post 4.29. The work consists of milling 3" of the existing asphalt and replace with 2 ½" of asphalt concrete ¾" mix end product (special mix) with fog coat, reconstruct existing catch basin, upgrading sidewalk ramps to meet ADA standards, retrofitting detectable warning strips, updating traffic signal and railroad crossing, signing, restriping, and other related work.

Bid Opening Date: 12/4/2015, Prequalification Required, Engineer Specialist: Vian Rashid

Project No.	Highway Termini	Location	Item
019B SC 000 H839401C B19-A-(201)T	NOGALES BUSINESS ROUTE, SR 19B	INTBORDER-MARIPOSA/SR 189 Tucson District	23015

Rank	Bid Amount	Contractor Name	Address of Contractor
	\$2,840,877.30	DEPARTMENT	
1	\$3,414,143.00	GRANITE CONSTRUCTION COMPANY	4115 E ILLINOIS ST TUCSON, AZ 85714
2	\$3,735,000.00	K E & G CONSTRUCTION, INC.	5100 S. ALVERNON WAY TUCSON, AZ 85706
3	\$3,835,557.28	FNF CONSTRUCTION, INC.	115 S. 48TH ST TEMPE, AZ 85281
4	\$3,838,241.20	THE ASHTON COMPANY, INC. CONTRACTORS & ENGINEERS	2727 S. COUNTRY CLUB ROAD TUCSON, AZ 85713

**Apparent Low Bidder is 20.2% Over Department Estimate (Difference = \$573,265.70)** 

### ARIZONA DEPARTMENT OF TRANSPORTATION

### ADVERTISEMENT FOR BIDS

BID OPENING: FRIDAY, DECEMBER, 4, 2015, AT 11:00 A.M. (M.S.T.)

TRACS NO 19B SC 000 H8394 01C PROJ NO EB-STP-B19-A(201)T

TERMINI NOGALES BUSINESS ROUTE, SR 19B

LOCATION INTERNATIONAL BORDER – MARIPOSA/SR 189

ROUTE NO. MILEPOST DISTRICT ITEM NO. SR 19B 0.09 to 4.29 TUCSON 23015

The amount programmed for this contract is \$ 3,913,000.00. The location and description of the proposed work and the representative items and approximate quantities are as follows:

The proposed pavement rehabilitation work is located in Santa Cruz County on SR 19B near Nogales. This project begins at milepost 0.09 and extends north to mile post 4.29. The work consists of milling 3" of the existing asphalt and replace with 2 ½" of asphalt concrete 3¼" mix end product (special mix) with fog coat, reconstruct existing catch basin, upgrading sidewalk ramps to meet ADA standards, retrofitting detectable warning strips, updating traffic signal and railroad crossing, signing, restriping, and other related work.

REPRESENTATIVE ITEMS	UNIT	QUANTITY
Removal of Concrete Curb and Gutter	L.FT.	2,313
Removal of Concrete Sidewalks, Driveways and Slabs	SQ.FT	13,851
Remove Bituminous Pavement (Milling) (3")	SQ.YD	114,618
Asphalt binder (PG 70-10)	TON	802
Asphaltic Concrete (3/4" Mix) (EP) (Special Mix)	TON	16,045
Reset Frame and Cover for Manhole	EACH	32
Warning, Marker, or Regulatory Sign Panel	SQ.FT	322
Flagging Services (Civilian)	HOUR	2,560
Pavement Marking Thermoplastic (White & Yellow)	L.FT.	64,048
Permanent Pavement Marking Painted (White & Yellow)	L.FT.	63,626
Pole (Various Type)	EACH	5
Traffic Signal Mounting Assembly (Various Type)	EACH	75
Loop Detector for Traffic Signals (Various)	EACH	31
Concrete Curb & Gutter (C-05.10 Type D)	L.FT.	2,158
Concrete Sidewalk (C-05.20)	SQ.FT	16,863
Concrete Sidewalk Ramp (New & Replacements)	SQ.FT	3,441
Concrete Driveway (Reconstruct & New)(Detail F & I)	SQ.FT	3,574
Force account work (Railroad Flagging Services)	L.SUM	1
Miscellaneous Work ( Detectable Warning Strip)	SQ.FT	1,119
Contractor Quality Control	L.SUM	1
Miscellaneous Work( x-RPS CTC Preemption Circuit)	EACH	6
Construction Surveying and Layout	L.SUM	1

The time allowed for the completion of the work included in this project will be 200 calendar days.

The Arizona Department of Transportation, in accordance with the provisions of Title VI of the Civil Rights Act of 1964 (78 Stat. 252.42 U.S.C. §§ 2000d-4) and the Regulations, hereby notifies all bidders that it will affirmatively ensure that any contract entered into pursuant to this advertisement, Disadvantaged Business Enterprises will be afforded full and fair opportunity to submit bids in response to this invitation and will not be discriminated against on the grounds of race, color, or national origin in consideration for an award.

The minimum contract-specified goal for participation by Disadvantaged Business Enterprises in the work, as a percentage of the total amount bid, shall be 6.8.

Project plans, special provisions, and proposal pamphlets may be purchased from Contracts and Specifications Section, 1651 W. Jackson, Room 121F, Phoenix, AZ 85007-3217, (602) 712-7221. Plans

and bidding documents should be available for sale to bidders within one week following the advertisement for bids. The cost is \$77, payable at time of order by cash, check or money order. Please indicate whether a bid proposal package or a subcontractor/supplier set is desired. An additional fee of \$5 will be charged for each set of Special Provisions requested which is not accompanied by the purchase of a related set of project plans. Checks should be made payable to the Arizona Department of Transportation. No refund will be made for plans and specifications returned. We cannot guarantee mail delivery.

This project is eligible for electronic bidding.

No contracting firm will be issued a proposal pamphlet until it has become prequalified. The Application for Contractor Prequalification shall be filed at least 15 calendar days prior to the bid opening date. The Application may be obtained from Contracts and Specifications Section.

No award will be made to any contractor who is not a duly licensed contractor in accordance with Arizona Revised Statutes 32-1101 through 32-1170.03.

All labor employed on this project shall be paid in accordance with the minimum wage rates shown in the General Wage Decision. These rates have been determined in accordance with the requirements of the law and issued by the Secretary of Labor for this project. The wage scale is on file in Contracts and Specifications Section and copies may be obtained at all reasonable times.

A proposal guaranty in the form of either a certified or a cashier's check made payable to the State Treasurer of Arizona for not less than ten percent of the amount of the bid or in the form of a surety (bid) bond for ten percent of the amount of the bid shall accompany the proposal.

Surety (bid) bonds will be accepted only on the form provided by the Department and only from corporate sureties authorized to do business in Arizona.

Proposal pamphlets shall be submitted only in the envelope provided by the Department to:

Arizona Department of Transportation Intermodal Transportation Division Contracts and Specifications Section 1651 West Jackson Street, Room 121F Phoenix, Arizona 85007-3217

Sealed bids will be received until the hour indicated and then publicly opened and read. No bids will be received after the time specified.

Engineering Specialist: Vian Rashid (602) 712-8260 Construction Supervisor: Elsa Tellez (520) 209 4525

STEVE BEASLEY, Engineer Manager Contracts & Specifications Section

19B SC 000 H8394 01C, 09/25/2015; VR: