ASP/ADOT







Catalina State Park Homolovi State Park Slide Rock State Park

2017–2021Road Improvement Plan Summary







THANK YOU!



Arizona State Parks appreciates the opportunity to share the Road Improvement needs of it's Parks to help ADOT better understand our immediate needs and challenges.







DISTRICT #1 – Maricopa County

- Joseph E. La Rue, Chairman
- Jack Sellers

PARK: Vulture Mountain







DISTRICT #2 – Pima County

Michael S. Hammond

PARK: Catalina State Park







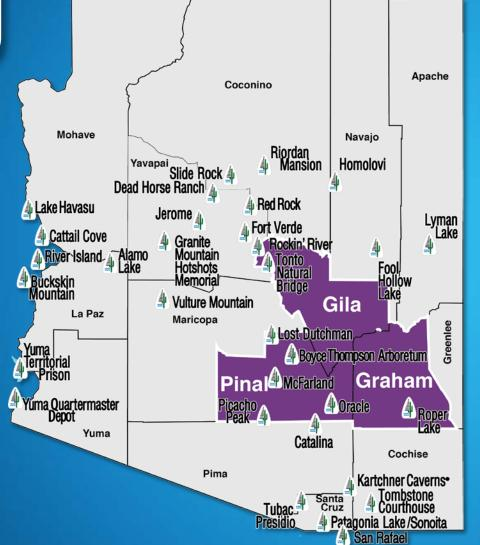
DISTRICT #3 – Cochise, Greenlee, Santa Cruz Counties

William F. Cuthbertson

PARKS: Kartchner Caverns State
Park, Tombstone Courthouse State
Historic Park, Patagonia Lake State
Park, San Rafael State Natural
Area, Sonoita Creek State Natural
Area and Tubac Presidio State
Historic Park







DISTRICT #4 – Pinal, Gila, Graham Counties

Steve Stratton

PARKS: Boyce Thompson
Arboretum State Park, Lost
Dutchman State Park, McFarland
State Historic Park, Oracle State
Park, Picacho Peak State Park,
Tonto Natural Bridge State Park
and Roper Lake State Park







DISTRICT #5 – Apache, Navaho, Coconino Counties

Arlando S. Teller

PARKS: Lyman Lake State Park, Homolovi State Park, Fool Hollow Lake, Riordan Mansion State Historic Park and Slide Rock State Park.







DISTRICT #6 – Yavapai, Yuma, Mohave, La Paz Counties

Deanna L. Beaver, Vice-Chair

PARKS: Fort Verde State Historic Park,
Jerome State Historic Park, Dead Horse Ranch
State Park, Rockin' River State Park, Verde River
Greenway, Red Rock State Park, Yuma
Quartermaster Depot State Historic Park, Yuma
Territorial Prison State Historic Park, Cattail Cove
State Park, Lake Havasu State Park, Alamo Lake
State Park, Buckskin Mountain State Park and
River Island State Park.



Arizona Revised Statute 28-6538



Allows ADOT to provide up to \$5 million annually for the purpose of: "Acquisition, Construction, or Improvement of entry roads or roads in State Parks" from the Arizona Highway User Fund.




Asphalt Roads Analysis


Comprehensive study completed in 2016 to identify the needs & condition of Park roads.

PAVEMENT AGE



Total: 3,430,187 sq. yds.







Park Roads Rating

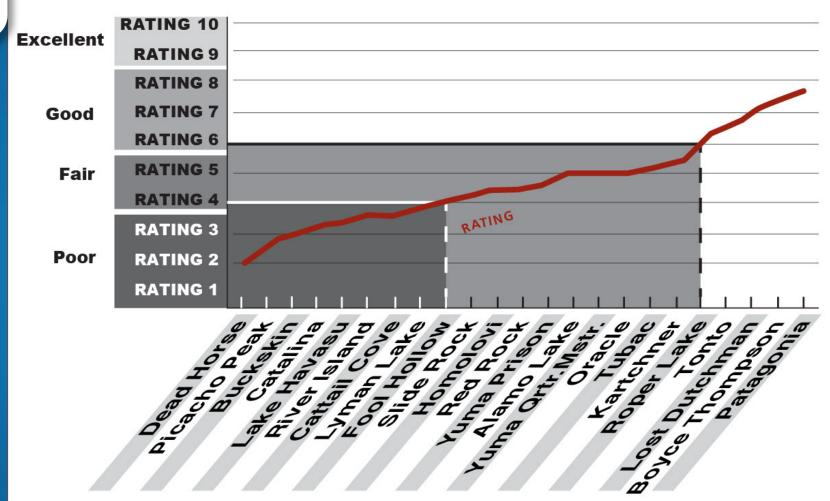


Alamo Lake SP	Dead Horse SP	Boyce Thompson SP	Tonto Bridge SP
Average Rating – 5.0	Average Rating – 2.74	Average Rating – 7.17	Average Rating – 6.67
Buckskin Mountain SP	Fort Verde SHP	Catalina SP	Kartchner Caverns SP
Average Rating – 3.0	Average Rating – 5.25	Average Rating – 3.31	Average Rating – 5.50
Cattail Cove SP	Homolovi SP	Fool Hollow Lake	Patagonia Lake SP
Average Rating – 3.71	Average Rating – 4.40	Average Rating – 4.11	Average Rating – 7.63
Lake Havasu SP	Jerome SHP	Lost Dutchman SP	Picacho Peak SP
Average Rating – 3.40	Average Rating – 5.25	Average Rating – 6.75	Average Rating – 2.97
River Island SP	Red Rock SP	Lyman Lake SP	Roper Lake SP
Average Rating – 3.71	Average Rating – 4.50	Average Rating – 3.90	Average Rating – 6.44
Yuma Qtr. Mstr. SHP	Riordan Mansion SHP	McFarland SHP	Tombstone SHP
Average Rating – 5.0	Average Rating – 3.0	Average Rating – 3.0	Average Rating – 2.5
Yuma Prison SHP	Slide Rock SP	Oracle SP	Tubac Presidio SHP
Average Rating – 4.67	Average Rating – 4.33	Average Rating – 5.0	Average Rating – 5.25



Park Roads Rating







5-Year CIP Project Overview



DISTRICT #1 – Maricopa County

Vulture Mountain - Parking/OHV Access Road

DISTRICT #2 – Pima County

Catalina SP - Pavement Analysis and Pavement Restoration

DISTRICT #3 – Cochise, Greenlee, and Santa Cruz Counties

Tombstone SHP – Pavement Analysis and Pavement Restoration

Dead Horse SP – Pavement Analysis and Pavement Restoration

Tubac Presidio SHP - Pavement Analysis and Reconstruction

Kartchner SP - Pavement Analysis and Reconstruction

DISTRICT #4 - Pinal, Gila, and Graham Counties

Picacho Peak SP - Pavement Analysis and Pavement Restoration

McFarland SHP - Pavement Analysis and Pavement Restoration

Oracle SP - Pavement Analysis and Reconstruction

Lost Dutchman SP - Pavement Analysis and Reconstruction

DISTRICT #5 – Apache, Navajo, Coconino Counties

Riordan SHP – Pavement Analysis and Reconstruction

Lyman Lake SP - Pavement Analysis and Reconstruction

Fool Hollow SP - Pavement Analysis and Reconstruction

Slide Rock SP - Pavement Analysis and Reconstruction

Homolovi SP - Pavement Analysis and Reconstruction

DISTRICT #6 – Yavapai, Yuma, Mohave, and La Paz Counties

Cattail Cove SP – Sand Point Access Road and Internal Roadway Construction

Buckskin Mountain SP – Park Road System Reconstruction


Rockin' River SP – Access Road Construction

River Island SP – Access Road Construction



Park Overview Buckskin Mountain State Park









Park Overview Dead Horse Ranch State Park










Park Overview Lyman Lake State Park










Park Overview Picacho Peak State Park









THE PLAN



45%
Replacement &
Modernization

55%

Preservation & Maintenance

\$5 Million



REPLACEMENT & Modernization



Dead Horse Ranch

Picacho Peak

Catalina

Lake Havasu

River Island

Cattail Cove

Lyman Lake



Lake Havasu

Picacho Peak



PRESERVATION & Maintenance



Fool Hollow Lake

Slide Rock

Homolovi

Red Rock

Yuma Terr. Prison

Alamo Lake

Quartermaster Depot

Oracle

Tubac

Kartchner Caverns





Deferred Maintenance FUNDING REQUEST







THANK YOU!



