# **ARIZONA STATE TRANSPORTATION BOARD**

Douglas A. Ducey, Governor

Deanna Beaver, Chair William Cuthbertson Vice Chair Joseph E. La Rue, Member Jack W. Sellers, Member Michael S. Hammond, Member Steven E. Stratton, Member Jesse Thompson, Member

Welcome to a meeting of the Arizona State Transportation Board. The Transportation Board consists of seven private citizen members appointed by the Governor, representing specific transportation districts. Board members are appointed for terms of six years each, with terms expiring on the third Monday in January of the appropriate year.

# **BOARD AUTHORITY**

Although the administration of the Department of Transportation is the responsibility of the director, the Transportation Board has been granted certain policy powers in addition to serving in an advisory capacity to the director. In the area of highways the Transportation Board is responsible for establishing a system of state routes. It determines which routes are accepted into the state system and which state routes are to be improved. The Board has final authority on establishing the opening, relocating, altering, vacating or abandoning any portion of a state route or a state highway. The Transportation Board awards construction contracts and monitors the status of construction projects. With respect to aeronautics the Transportation Board distributes monies appropriated to the Aeronautics Division from the State Aviation Fund for planning, design, development, land acquisition, construction and improvement of publicly-owned airport facilities. The Board also approves airport construction. The Transportation Board has the exclusive authority to issue revenue bonds for financing needed transportation improvements throughout the state. As part of the planning process the Board determines priority planning with respect to transportation facilities and annually adopts the five year construction program.

# **CITIZEN INPUT**

Citizens may appear before the Transportation Board to be heard on any transportation-related issue. Persons wishing to protest any action taken or contemplated by the Board may appear before this open forum. The Board welcomes citizen involvement, although because of Arizona's open meeting laws, no actions may be taken on items which do not appear on the formal agenda. This does not, however, preclude discussion of other issues.

# MEETINGS

The Transportation Board typically meets on the third Friday of each month. Meetings are held in locations throughout the state. In addition to the regular business meetings held each month, the Board also conducts three public hearings each year to receive input regarding the proposed five-year construction program. Meeting dates are established for the following year at the December organization meeting of the Board.

# **BOARD MEETING PROCEDURE**

Board members receive the agenda and all backup information one week before the meeting is held. They have studied each item on the agenda and have consulted with Department of Transportation staff when necessary. If no additional facts are presented at the meeting, they often act on matters, particularly routine ones, without further discussion. In order to streamline the meetings the Board has adopted the "consent agenda" format, allowing agenda items to be voted on en masse unless discussion is requested by one of the board members or Department of Transportation staff members.

# **BOARD CONTACT**

Transportation Board members encourage citizens to contact them regarding transportation-related issues. Board members may be contacted through the Arizona Department of Transportation, 206 South 17th Avenue, Phoenix, Arizona 85007, Telephone (602) 712-7550.

# NOTICE OF BOARD MEETING OF THE STATE TRANSPORTATION BOARD

Pursuant to A.R.S. Sec. 38-431.02, notice is hereby given to the members of the State Transportation Board and to the general public that the State Transportation Board will hold a meeting open to the public on Friday, November 17, 2017, at 9:00 a.m. at the Wickenburg Town Hall, Council Chambers, 155 North Tegner Street, Suite A, Wickenburg, AZ, 85390. The Board may vote to go into Executive Session to discuss certain matters, which will not be open to the public. Members of the Transportation Board will attend either in person or by telephone conference call. The Board may modify the agenda order, if necessary.

# EXECUTIVE SESSION OF THE STATE TRANSPORTATION BOARD

Pursuant to A.R.S. 38-431.02, notice is hereby given to the members of the Arizona State Transportation Board and to the general public that the Board may meet in Executive Session for discussion or consultation of legal advice with legal counsel at its meeting on Friday, November 17, 2017, relating to any items on the agenda. Pursuant to A.R.S. 38-431.03(A), the Board may, at its discretion, recess and reconvene the Executive Session as needed, relating to any items on the agenda.

# **CIVIL RIGHTS**

Pursuant to Title VI of the Civil Rights Act of 1964, and the Americans with Disabilities Act (ADA), ADOT does not discriminate on the basis of race, color, national origin, age, sex or disability. Persons that require a reasonable accommodation based on language or disability should contact the Civil Rights Office at (602) 712-8946 or email

<u>CivilRightsOffice@azdot.gov</u>. Requests should be made as early as possible to ensure the state has an opportunity to address the accommodation.

De acuerdo con el título VI de la Ley de Derechos Civiles de 1964 y la Ley de Estadounidenses con Discapacidades (ADA por sus siglas en Inglés), el Departamento de Transporte de Arizona (ADOT por sus siglas en Inglés) no discrimina por raza, color, nacionalidad, edad, género o discapacidad. Personas que requieren asistencia (dentro de lo razonable) ya sea por idioma o por discapacidad deben ponerse en contacto con 602.712.8946. Las solicitudes deben hacerse lo más pronto posible para asegurar que el equipo encargado del proyecto tenga la oportunidad de hacer los arreglos necesarios.

# AGENDA

A copy of the agenda for this meeting will be available at the office of the Transportation Board at 206 S. 17th Avenue, Room 135, Phoenix, Arizona at least 24 hours in advance of the meeting.

# ORDER DEFERRAL AND ACCELERATIONS OF AGENDA ITEMS, VOTE WITHOUT DISCUSSION

In the interest of efficiency and economy of time, the Arizona Transportation Board, having already had the opportunity to become conversant with items on its agenda, will likely defer action in relation to certain items until after agenda items requiring discussion have been considered and voted upon by its members. After all such items to discuss have been acted upon, the items remaining on the Board's agenda will be expedited and action may be taken on deferred agenda items without discussion. It will be a decision of the Board itself as to which items will require discussion and which may be deferred for expedited action without discussion.

The Chairman will poll the members of the Board at the commencement of the meeting with regard to which items require discussion. Any agenda item identified by any Board member as one requiring discussion will be accelerated ahead of those items not identified as requiring discussion. All such accelerated agenda items will be individually considered and acted upon ahead of all other agenda items. With respect to all agenda items not accelerated. i.e., those items upon which action has been deferred until later in the meeting, the Chairman will entertain a single motion and a single second to that motion and will call for a single vote of the members without any discussion of any agenda items so grouped together and so singly acted upon. Accordingly, in the event any person desires to have the Board discuss any particular agenda item, such person should contact one of the Board members before the meeting or Linda Priano, at 206 South 17th Avenue, Room 135, Phoenix, Arizona 85007, or by phone (602) 712-7550. Please be prepared to identify the specific agenda item or items of interest.

#### Dated this 9th day of November, 2017

# Arizona Highways, Airports, and Railroads



# **ARIZONA STATE TRANSPORTATION BOARD**

# STATE TRANSPORTATION BOARD MEETING 9:00 a.m., Friday, November 17, 2017 Town of Wickenburg Council Chambers 155 N. Tegner Street, Suite A Wickenburg, Arizona 85390

Pursuant to A.R.S. Sec. 38-431.02, notice is hereby given to the members of the State Transportation Board and to the general public that the State Transportation Board will hold a board meeting open to the public on Friday, November 17, 2017, at 9:00 a.m. at the Town of Wickenburg, Council Chambers, 155 N. Tegner Street, Suite A, Wickenburg, AZ 85390. The Board may vote to go into Executive Session, which will not be open to the public. Members of the Transportation Board will attend either in person or by telephone conference call. The Board may modify the agenda order, if necessary.

# EXECUTIVE SESSION OF THE STATE TRANSPORTATION BOARD

Pursuant to A.R.S. 38-431.03 (A)(3), notice is hereby given to the members of the Arizona State Transportation Board and to the general public that the Board may meet in Executive Session for discussion or consultation for legal advice with legal counsel at its meeting on Friday, November 17, 2017. The Board may, at its discretion, recess and reconvene the Executive Session as needed, relating to any items on the agenda.

# PLEDGE

The Pledge of Allegiance led by Joe La Rue, District 1

ROLL CALL Roll call by Linda Priano

# **OPENING REMARKS**

Opening remarks by Chairwoman Deanna Beaver

# TITLE VI OF THE CIVIL RIGHTS ACT OF 1964, as amended.

Reminder to fill out survey cards by Floyd Roehrich, Jr.

# Call to the Audience (Information and discussion)

An opportunity for citizens to discuss items of interest with the Board. Please fill out a Request for Public Input Form and turn in to the Secretary if you wish to address the Board. A three minute time limit will be imposed.

# ITEM 1: District Engineer's Report

Staff will provide an update and overview of issues of regional significance, including an updates on current and upcoming construction projects, district operations, maintenance activities and any regional transportation studies.

(For information and discussion only — Alvin Stump, Northwest District Engineer)

# ITEM 2: Director's Report

The Director will provide a report on current issues and events affecting ADOT. (For information only — John Halikowski, Director)

# A) Last Minute Items to Report

(For information only. The Transportation Board is not allowed to propose, discuss, deliberate or take action on any matter under "Last Minute Items to Report," unless the specific matter is properly noticed for action.)

# \*ITEM 3: Consent Agenda

Page 8

Consideration by the Board of items included in the Consent Agenda. Any member of the Board may ask that any item on the Consent Agenda be pulled for individual discussion and disposition. (For information and possible action)

# Items on the Consent Agenda generally consist of the following:

- Minutes of previous Board Meeting
- Minutes of Study Session
- Right-of-Way Resolutions
- Construction Contracts that have no bidder protest or State Engineer inquiry and meet the following criteria:
  - Low bidder is no more than 15% under state estimate
  - Low bidder is no more than 10% over state estimate
- Programming changes for items that are a part of the approved scope of the project if they exceed 15% or \$200,000, whichever is lesser.

# ITEM 4: Legislative Report

Staff will provide a report on State and Federal legislative issues. (For information and discussion only — Floyd Roehrich, Jr., Executive Officer)

# ITEM 5: Financial Report

Staff will provide an update on financing issues and summaries on the items listed below: (For information and discussion only — Kristine Ward, Chief Financial Officer)

- Revenue Collections for Highway User Revenues
- Maricopa Transportation Excise Tax Revenues
- Aviation Revenues
- Interest Earnings
- HELP Fund status
- Federal-Aid Highway Program
- HURF and RARF Bonding
- GAN issuances
- Board Funding Obligations
- Contingency Report

# ITEM 6: Road Conditions on Tribal Lands

Board Member Jesse Thompson will provide a presentation on current road conditions on tribal lands.

(For information and discussion only— Board Member Jesse Thompson, District 5)

# \*ITEM 7: Proposed Project Modifications to the FY2018-2022 Five Year Transportation Facilities Construction Program

Staff will present current status of on-going coordination with local governments regarding intergovernmental agreements and cost sharing proposals to add two projects to the FY2018-2022 Five Year Transportation Facilities Construction Program. The projects are the SR 69 widening project in the City of Prescott and the 4th Street bridge replacement project in the City of Flag staff.

(For discussion and possible action – Dallas Hammit, Deputy Director of Transportation/State Engineer)

# \*ITEM 8: Arizona State Transportation Board Policies

The Board shall review and discuss changes to its 2015 Statewide Transportation Policy Statements and adopt the final version for 2017 pursuant to A.R.S. §28-306. (For information and possible action — Floyd Roehrich, Jr., Executive Officer)

# \*ITEM 9: Draft 2018 Board Meetings and Public Hearing Dates and Locations

The 2018 Transportation Board Meetings are scheduled to be held on the third Friday of the month. Study Sessions are scheduled quarterly on an as-needed basis. (For discussion and possible action—Floyd Roehrich, Jr., Executive Officer)

| Date         | <b>Board Locations</b> | Remarks  |
|--------------|------------------------|--|
| January 19   | Sierra Vista           | Board Meeting                                  |
| January 30   | Phoenix-HRDC           | Study Session                                  |
| February 16  | Yuma                   | Board Meeting                                  |
| March 16     | Tucson                 | Board Meeting & Public Hearing                 |
| April 20     | Flagstaff              | Board Meeting & Public Hearing                 |
| May 18       | Phoenix                | Board Meeting & Public Hearing                 |
| June 5       | Phoenix-HRDC           | Study Session                                  |
| June 15      | Globe                  | Board adopts 5-YR Program                      |
| July 20      | Show Low               | Board Meeting                                  |
| August 17    | BREAK                  | Telephonic, if needed                          |
| September 21 | Florence               | Board Meeting                                  |
| October 26   | Lake Havasu            | Board Meeting & Rural Transportation<br>Summit |
| November 6   | Phoenix-HRDC           | Study Session                                  |
| November 16  | Wickenburg             | Board Meeting                                  |
| December 21  | Clifton/Morenci        | Board Meeting                                  |

#### **2018 Transportation Board Meeting Locations**

# **BOARD AGENDA**

# ITEM 10: Multimodal Planning Division Report

Staff will present an update on the current planning activities pursuant to A.R.S. 28-506. (For information and discussion only — Greg Byres, Assistant Director, Multimodal Planning Division )

#### \*ITEM 11: Priority Planning Advisory Committee (PPAC)

Staff will present recommended PPAC actions to the Board including consideration of changes to the FY2018 - 2022 Statewide Transportation Facilities Construction Program. (For discussion and possible action — Greg Byres, Asst. Director, Multimodal Planning Division )

#### ITEM 12: State Engineer's Report

Staff will present a report showing the status of highway projects under construction, including total number and dollar value.

(For information and discussion only — Dallas Hammit, Deputy Director of Transportation/State Engineer)

#### \*ITEM 13: Construction Contracts

Staff will present recommended construction project awards that are not on the Consent Agenda.

(For discussion and possible action — Dallas Hammit, Deputy Director of Transportation/State Engineer)

#### ITEM 14: Rural Transportation Summit 20 Year Anniversary in 2018

Transportation Board Members will discuss with staff the coordination activities they would like to see take place as part of next year's 20 year anniversary of the Rural Transportation Summit. (For information and discussion only – Board Chair Deanna Beaver & Floyd Roehrich, Jr.)

#### ITEM 15: Suggestions

Board Members will have the opportunity to suggest items they would like to have placed on future Board Meeting agendas.

#### Adjournment

\*ITEMS that may require Board Action

#### Page 86

Page 124

#### Items on the Consent Agenda generally consist of the following:

- Minutes of previous Board Meeting
- Minutes of Special Board Meeting
- Right-of-Way Resolutions
- Construction Contracts that have no bidder protest or State Engineer inquiry and meet the following criteria:
  - Low bidder is no more than 15% under state estimate
  - Low bidder is no more than 10% over state estimate
- Programming changes for items that are a part of the approved scope of the project if they exceed 15% or \$200,000, whichever is lesser.

# **RIGHT OF WAY RESOLUTIONS (action as noted)**

ITEM 3a: RES. NO. 2017-11-A-061 **PROJECT:** 089A CN 402 H8399 / A89-B(211)T SOUTH MILTON ROAD, FLAGSTAFF **HIGHWAY**: SECTION: Plaza Way Intersection **ROUTE NO.:** State Route 89A Northcentral ENG. DIST.: COUNTY: Coconino **RECOMMENDATION:** Establish new right of way as a state route and state highway to accommodate design change and facilitate the imminent construction phase of the Plaza Way Intersection Improvement Project necessary to enhance convenience and safety for the traveling public.

| ITEM 3b: | RES. NO.               | 2017–11–A–062  |
|----------|------------------------|--|
|          | PROJECT:               | 202L MA 000 H5400 01R / RAM 600-8-803                                      |
|          | HIGHWAY:               | RED MOUNTAIN FREEWAY   |
|          | SECTION:               | Gilbert Road – Higley Road (Higley Road T. I.)                             |
|          | ROUTE NO.:             | State Route 202 Loop   |
|          | ENG. DIST.:            | Central  |
|          | COUNTY:                | Maricopa   |
|          | DISPOSAL:              | D – C – 026  |
|          | <b>RECOMMENDATION:</b> | Abandon to the City of Mesa right of way that was temporarily acquired for |
|          |                        | construction of the Red Mountain Freeway and is no longer needed for the   |
|          |                        | State Transportation System  |

| ITEM 3c: | RES. NO.        | 2017–11–A–063   |
|----------|-----------------|---|
|          | PROJECT:        | F–028–1(21); and 060 MA 180 H4638 01R / F–022–3–863                           |
|          | HIGHWAY:        | SUPERSTITION FREEWAY  |
|          | SECTION:        | Mesa Drive T. I.  |
|          | ROUTE NO.:      | U. S. Route 60  |
|          | ENG. DIST.:     | Central   |
|          | COUNTY:         | Maricopa  |
|          | DISPOSAL:       | D – C – 036   |
|          | RECOMMENDATION: | Abandon to the City of Mesa right of way that was acquired for improvement of |
|          |                 | the Superstition Freeway and is no longer needed for the State Transportation |
|          |                 | System.   |

| ITEM 3d: | RES. NO.<br>PROJECT: | 2017–11–A–064<br>070 GH 338 H8917 / 070–A(218)T   |
|----------|----------------------|---|
|          | HIGHWAY:             | GLOBE – LORDSBURG HIGHWAY   |
|          | SECTION:             | 20th Avenue – 8th Street  |
|          | ROUTE NO.:           | U. S. Route 70  |
|          | ENG. DIST.:          | Southeast   |
|          | COUNTY:              | Graham  |
|          | RECOMMENDATION:      | Establish as a state route new right of way to be utilized for various improve-<br>ments through the busiest portion of downtown Safford necessary to enhance<br>convenience and safety for the traveling public. |

| ITEM 3e: | RES. NO.               | 2017–11–A–065   |
|----------|------------------------|---|
|          | PROJECTS:              | 202L MA 000 H5401 01R / RAM 600–8–804   |
|          | HIGHWAY:               | RED MOUNTAIN FREEWAY  |
|          | SECTION:               | Higley Road – US 60 (Recker Road T. I.)   |
|          | ROUTE NO.:             | State Route 202 Loop  |
|          | ENG. DIST.:            | Central   |
|          | COUNTY:                | Maricopa  |
|          | DISPOSAL:              | D-C-041   |
|          | <b>RECOMMENDATION:</b> | Abandon to the City of Mesa right of way that was temporarily acquired for con- |
|          |                        | struction of the Red Mountain Freeway and is no longer needed for the State     |
|          |                        | Transportation System.  |

| ITEM 3f: | RES. NO.        | 2017–11–A–066  |
|----------|-----------------|--|
|          | PROJECT:        | 303L MA 020 H6896  |
|          | HIGHWAY:        | BOB STUMP MEMORIAL PARKWAY   |
|          | SECTION:        | MP 020 – Happy Valley Parkway (El Mirage Road T. I.)   |
|          | ROUTE NO.:      | State Route 303 Loop   |
|          | ENG. DIST.:     | Central  |
|          | COUNTY:         | Maricopa   |
|          | Disposal:       | D – C – 049  |
|          | RECOMMENDATION: | Abandon to the County of Maricopa right of way that was temporarily acquired for construction of the Bob Stump Memorial Parkway and is no longer needed for the State Transportation System. |

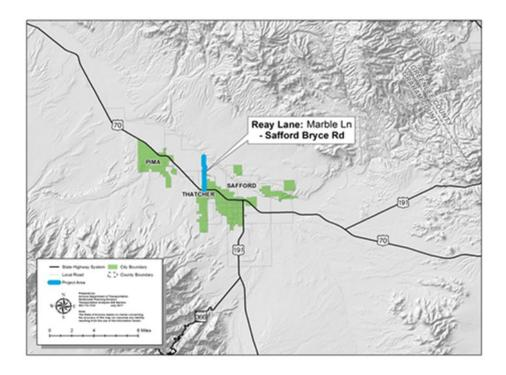
ITEM 3g: RES. NO. 2017-11-A-067 060 GI 238 H8243 01R / 060-D(207)A PROJECT: PHOENIX – GLOBE HIGHWAY **HIGHWAY**: SECTION: Pinto Creek Bridge ROUTE NO.: U.S. Route 60 ENG. DIST.: Southeast COUNTY: Gila **RECOMMENDATION:** Establish new right of way as a state route and state highway for relocation and replacement of the Pinto Creek Bridge, necessary to enhance convenience and safety for the traveling public.

| ITEM 3h: | RES. NO.        | 2017–11–A–068  |
|----------|-----------------|--|
|          | PROJECT:        | 019 PM 061 H8467 / 019–A(220)S   |
|          | HIGHWAY:        | NOGALES – TUCSON HIGHWAY   |
|          | SECTION:        | Ajo Way T. I. (Jct. SR 86)   |
|          | ROUTE NO.:      | Interstate Route 19  |
|          | ENG. DIST.:     | Southcentral   |
|          | COUNTY:         | Pima   |
|          | RECOMMENDATION: | Establish new right of way as a state route and state highway to accommodate design change and facilitate the imminent construction phase of the Ajo Way Traffic Interchange Project entailing realignment and widening improvements necessary to enhance convenience and safety for the traveling public. |

# **CONTRACTS: (Action As Noted)**

Federal-Aid ("A" "B" "T" "D") projects do not need FHWA concurrence, but must comply with DBE regulations; other projects are subject to FHWA and/or local government concurrence and compliance with DBE regulations.

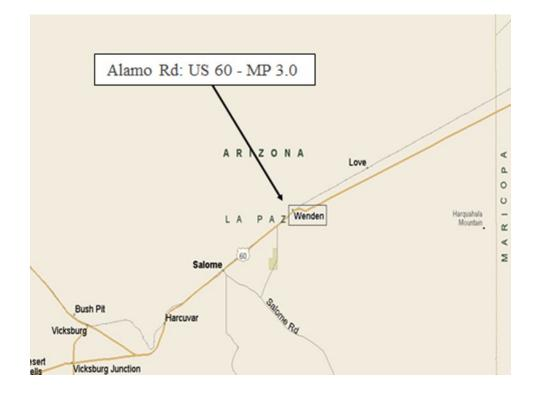
| *ITEM 3i: | BOARD DISTRICT NO.: | 4  |
|-----------|---------------------|--|
|           | BIDS OPENED:        | October 27, 2017                             |
|           | HIGHWAY:            | GRAHAM COUNTY                                |
|           | SECTION:            | REAY LANE: MARBLE LANE TO SAFFORD-BRYCE ROAD |
|           | COUNTY:             | GRAHAM                                       |
|           | ROUTE NO.:          | LOCAL  |
|           | PROJECT : TRACS:    | HRRRP-GGH-0(205)T : 0000 GH GGH SH57101C     |
|           | FUNDING:            | 94% FEDS 6% LOCAL                            |
|           | LOW BIDDER:         | TIFFANY CONSTRUCTION COMPANY                 |
|           | LOW BID AMOUNT:     | \$ 92,863.80                                 |
|           | STATE ESTIMATE:     | \$ 104,563.00                                |
|           | \$ UNDER ESTIMATE:  | (\$ 11,699.20)                               |
|           | % UNDER ESTIMATE:   | (11.1%)                                      |
|           | PROJECT DBE GOAL:   | N/A  |
|           | BIDDER DBE PLEDGE:  | N/A  |
|           | NO. BIDDERS:        | 4  |
|           | RECOMMENDATION:     | AWARD  |



Page 129

\*ITEM 3j: BOARD DISTRICT NO.: 6

| BIDS OPENED:           | October 27, 2017                                     |
|------------------------|--|
| HIGHWAY:               | LA PAZ COUNTY  |
|                        | LA PAZ COUNTY<br>ALAMO ROAD, US 60 – MP 3.0          |
| SECTION:               | PLOMOSA ROAD, SR 72 – PLOMOSA MOUNTAIN PASS & SALOME |
|                        | ROAD, CENTENNIAL WASH TO AVENUE 75E                  |
| COUNTY:                | LA PAZ   |
| ROUTE NO.:             | LOCAL  |
| PROJECT : TRACS:       | ER-LLA-0(206)T : 0000 LA LLA SE58901C                |
|                        | ER-LLA-0(207)T: 0000 LA LLA SE59001C                 |
| FUNDING:               | 94% FEDS 6% STATE                                    |
| LOW BIDDER:            | COMBS CONSTRUCTION COMPANY, INC.                     |
| LOW BID AMOUNT:        | \$ 1,411,354.45                                      |
| STATE ESTIMATE:        | \$ 1,288,682.25                                      |
| \$ OVER ESTIMATE:      | \$ 122,672.20  |
| % OVER ESTIMATE:       | 9.5%   |
| PROJECT DBE GOAL:      | 6.94%  |
| BIDDER DBE PLEDGE:     | 13.58%   |
| NO. BIDDERS:           | 6  |
| <b>RECOMMENDATION:</b> | AWARD  |



Page 132

Page 137

\*ITEM 3k: BOARD DISTRICT NO.: 1

BIDS OPENED: October 27, 2017

HIGHWAY: CITY OF AVONDALE

SECTION: MCDOWELL ROAD, DYSART ROAD TO AVONDALE BOULEVARD

COUNTY: MARICOPA

ROUTE NO.: LOCAL

PROJECT : TRACS: CM-AVN-0(224)T : 0000 MA AVN T003401C

FUNDING: 94% FEDS 6% LOCAL

LOW BIDDER: ROADWAY ELECTRIC, LLC

LOW BID AMOUNT: \$627,168.60

STATE ESTIMATE: \$ 689,240.80

\$ UNDER ESTIMATE: (\$ 62,072.20)

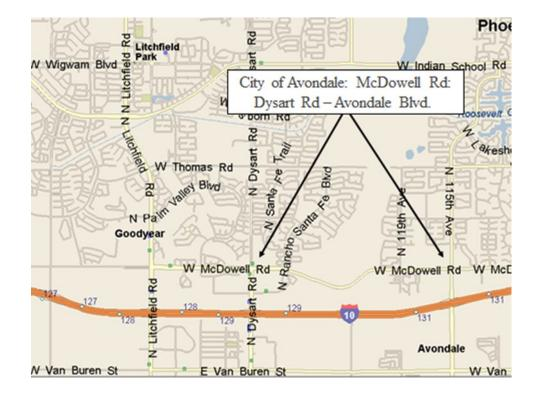
% UNDER ESTIMATE: (9.0%)

PROJECT DBE GOAL: N/A

BIDDER DBE PLEDGE: N/A

NO. BIDDERS: 6

RECOMMENDATION: AWARD



Page 141

**\*ITEM 3I:** BOARD DISTRICT NO.: 6

BIDS OPENED: October 27, 2017

HIGHWAY: YUMA COUNTY

SECTION: COUNTY 12<sup>TH</sup> STREET AT AVENUE D BRIDGE #8368

COUNTY: YUMA

ROUTE NO.: LOCAL-FA

PROJECT : TRACS: STBG-NHPP-YYU-0(208)T : 0000 YU YYU SB45501C

FUNDING: 94% FEDS 6% LOCAL

LOW BIDDER: CS CONSTRUCTION, INC.

LOW BID AMOUNT: \$638,245.00

STATE ESTIMATE: \$720,813.75

\$ UNDER ESTIMATE: (\$ 82,568.75)

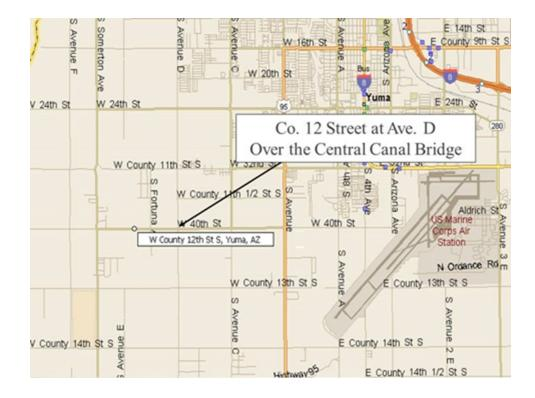
% UNDER ESTIMATE: (11.45%)

PROJECT DBE GOAL: 4.01%

BIDDER DBE PLEDGE: 0.0%

NO. BIDDERS: 7

**RECOMMENDATION: POSTPONE** 



**\*ITEM 3m:** BOARD DISTRICT NO.: 5

BIDS OPENED: October 27, 2017

HIGHWAY: HOLBROOK-SPRINGERVILLE HIGHWAY (US 180)

SECTION: MILKY WASH BRIDGE, STR. #1551

COUNTY: APACHE

ROUTE NO.: US 180

PROJECT : TRACS: STBGP-180-B(207)T : 180 AP 331 H862901C

FUNDING: 94% FEDS 6% STATE

LOW BIDDER: CS CONSTRUCTION, INC.

LOW BID AMOUNT: \$840,157.00

STATE ESTIMATE: \$777,566.84

\$ OVER ESTIMATE: \$ 62,590.16

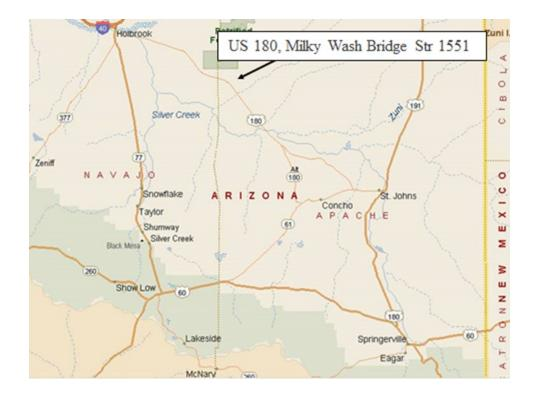
% OVER ESTIMATE: 8.04%

PROJECT DBE GOAL: 5.55%

BIDDER DBE PLEDGE: 0.0%

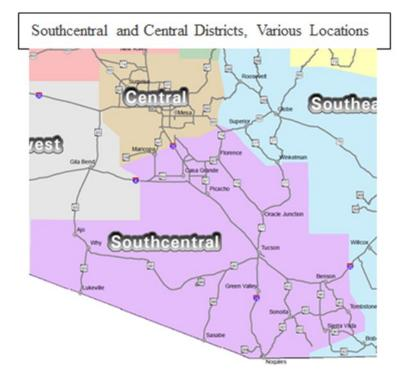
NO. BIDDERS: 6

**RECOMMENDATION: POSTPONE** 



\*ITEM 3n: BOARD DISTRICT NO.: SW Page 151 BIDS OPENED: October 27, 2017 **HIGHWAY: STATEWIDE** SECTION: SOUTHCENTRAL AND CENTRAL DISTRICTS, VARIOUS LOCATIONS COUNTY: MARICOPA, PINAL, PIMA, COCHISE ROUTE NO.: STATEWIDE PROJECT : TRACS: HSIP-999-A(501)T : 999 SW 000 F002001C FUNDING: 94% FEDS 6% STATE LOW BIDDER: SUNLINE CONTRACTING, LLC LOW BID AMOUNT: \$408,587.15 STATE ESTIMATE: \$377,657.00 \$ UNDER ESTIMATE: (\$ 30,930.15) % UNDER ESTIMATE: (8.19%) PROJECT DBE GOAL: N/A BIDDER DBE PLEDGE: N/A NO. BIDDERS: 2

RECOMMENDATION: AWARD



RES. NO. 2017-11-A-061 PROJECT: 089A CN 402 H8399 / A89-B(211)T HIGHWAY: SOUTH MILTON ROAD, FLAGSTAFF SECTION: Plaza Way Intersection ROUTE NO.: State Route 89A ENG. DIST.: Northcentral COUNTY: Coconino

#### REPORT AND RECOMMENDATION

#### TO THE HONORABLE ARIZONA STATE TRANSPORTATION BOARD:

The Infrastructure Delivery and Operations Division has made a thorough investigation concerning the establishment of new right of way as a state route and state highway for the improvement of State Route 89A within the above referenced project.

The existing alignment was previously established as a state route, designated State Route 79, by Resolution of the Arizona State Highway Commission, dated September 09, 1927, entered on Page 26 of its Official Minutes, and depicted on its Official Map of State Routes and State Highways, incorporated by reference therein; and was subsequently designated a state highway by the Resolutions dated May 23, and June 18 of 1934, on Pages 625 and 692, respectively, of the Official Minutes. Alternate U.S. Route 89 was removed from the Federal-Aid Primary System, and placed on the State Federal-Aid Secondary System in the of Resolution dated September 10, 1954, on Page 68 the Commission's Official Minutes. Resolution 64-40, dated April 14, 1964, extended State Route 79 over a portion of U.S. Route 89A running North into the City of Flagstaff; the combined, overlapping right of way was established as a state route and state highway. Thereafter, both the designations of U.S. Route 89A and State Route 79 were eliminated and renumbered; and the highway was redesignated as State Route 89A by Arizona State Transportation Board Resolution 93-02-A-08, dated March 19, 1993. 2017-03-A-013, dated Recently, Resolution March 17, 2017, established new right of way as a state route for the above referenced improvement project.

RES. NO. 2017-11-A-061 PROJECT: 089A CN 402 H8399 / A89-B(211)T HIGHWAY: SOUTH MILTON ROAD, FLAGSTAFF SECTION: Plaza Way Intersection ROUTE NO.: State Route 89A ENG. DIST.: Northcentral COUNTY: Coconino

New right of way is now needed to accommodate design change and facilitate the imminent construction phase of the Plaza Way Intersection Improvement Project to enhance convenience and safety for the traveling public. Accordingly, it is necessary to establish and acquire the new right of way as a state route and state highway for this improvement project.

The new right of way to be established as a state route and state highway and acquired for necessary improvements is depicted in Appendix "A" and delineated on maps and plans on file in the office of the State Engineer, Infrastructure Delivery and Operations Division, Phoenix, Arizona, entitled: "95% Design Plans, dated October 2017, PRESCOTT - FLAGSTAFF HIGHWAY, SR 89A & Plaza Way, Project 089A CN 402 H8399 / A89-B(211)T"; and on those entitled: "Right of Way Plans of the SOUTH MILTON ROAD, FLAGSTAFF HIGHWAY, Plaza Way Intersection, Project 089A CN 402 H8399 / A89-B(211)T".

In the interest of public safety, necessity and convenience, I recommend that the new right of way depicted in Appendix "A" be established as a state route and state highway.

I recommend the acquisition of the new right of way, pursuant to Arizona Revised Statutes Sections 28-7092 and 28-7094, an estate in fee, or such other interest as required, including advance, future and early acquisition, access rights, exchanges or donations, haul roads, material for construction, and various easements in any property necessary for or incidental to the improvements, as delineated on said maps and plans.

RES. NO. 2017-11-A-061 PROJECT: 089A CN 402 H8399 / A89-B(211)T HIGHWAY: SOUTH MILTON ROAD, FLAGSTAFF SECTION: Plaza Way Intersection ROUTE NO.: State Route 89A ENG. DIST.: Northcentral COUNTY: Coconino

I further recommend the immediate establishment of existing county, town and city roadways into the state highway system as a state route and state highway which are necessary for or incidental to the improvement, as delineated on said maps and plans, to be effective upon signing of this recommendation. This resolution is considered the conveying document for such existing county, town and city roadways and no further conveyance is legally required.

Pursuant to Arizona Revised Statutes Section 28-7046, I recommend the adoption of a resolution making this recommendation effective.

Respectfully submitted,

JOHN S. HALIKOWSKI, Director Arizona Department of Transportation ARIZONA DEPARTMENT OF TRANSPORTATION 205 South 17th Avenue R/W Titles Section, MD 612E Phoenix, AZ 85007-3212

November 17, 2017

| RES. NO.    | 2017-11-A-061                   |
|-------------|---------------------------------|
| PROJECT:    | 089A CN 402 H8399 / A89-B(211)T |
| HIGHWAY:    | SOUTH MILTON ROAD, FLAGSTAFF    |
| SECTION:    | Plaza Way Intersection          |
| ROUTE NO.:  | State Route 89A                 |
| ENG. DIST.: | Northcentral                    |
| COUNTY:     | Coconino                        |

#### RESOLUTION OF ESTABLISHMENT

JOHN S. HALIKOWSKI, Director of the Arizona Department of Transportation, on November 17, 2017, presented and filed with the Arizona State Transportation Board his written report under Arizona Revised Statutes Section 28-7046, recommending the establishment and acquisition of new right of way as a state route and state highway for the improvement of State Route 89A, as set forth in the above referenced project.

New right of way is now needed to accommodate design change and facilitate the imminent construction phase of the Plaza Way Intersection Improvement Project to enhance convenience and safety for the traveling public. Accordingly, it is necessary to establish and acquire the new right of way as a state route and state highway for this improvement project.

The new right of way to be established as a state route and state highway and acquired for this improvement is depicted in Appendix "A" and delineated on maps and plans on file in the office of the State Engineer, Infrastructure Delivery and Operations Division, Phoenix, Arizona, entitled: "95% Design Plans, dated October, 2017, PRESCOTT - FLAGSTAFF HIGHWAY, SR 89A & Plaza Way, Project 089A CN 402 H8399 / A89-B(211)T"; and on those entitled: "Right of Way Plans of the SOUTH MILTON ROAD, FLAGSTAFF HIGHWAY, Plaza Way Intersection, Project 089A CN 402 H8399 / A89-B(211)T".

RES. NO. 2017-11-A-061 PROJECT: 089A CN 402 H8399 / A89-B(211)T HIGHWAY: SOUTH MILTON ROAD, FLAGSTAFF SECTION: Plaza Way Intersection ROUTE NO.: State Route 89A ENG. DIST.: Northcentral COUNTY: Coconino

WHEREAS establishment as a state route and state highway, and acquisition of the new right of way as an estate in fee, or such other interest as required, is necessary for this improvement, with authorization pursuant to Arizona Revised Statutes Sections 28-7092 and 28-7094, to include advance, future and early acquisition, access rights, exchanges or donations, haul roads, material for construction, and various easements in any property necessary for or incidental to the improvements, as delineated on said maps and plans; and

WHEREAS because of these premises, this Board finds public safety, necessity and convenience require the recommended establishment and acquisition of the new right of way as a state route and state highway needed for this improvement; and

WHEREAS the existing county, town or city roadways as delineated on said maps and plans are hereby established as a state route and state highway by this resolution action and that no further conveying document is required; therefore, be it

RESOLVED that the recommendation of the Director is adopted and made part of this resolution; be it further

RESOLVED that the right of way depicted in Appendix "A" is hereby designated a state route and state highway, to include any existing county, town or city roadways necessary for or incidental to the improvements, as delineated on said maps and plans; be it further

RES. NO. 2017-11-A-061 PROJECT: 089A CN 402 H8399 / A89-B(211)T HIGHWAY: SOUTH MILTON ROAD, FLAGSTAFF SECTION: Plaza Way Intersection ROUTE NO.: State Route 89A ENG. DIST.: Northcentral COUNTY: Coconino

RESOLVED that the Director is hereby authorized to acquire by lawful means, pursuant to Arizona Revised Statutes Sections 28-7092 and 28-7094, an estate in fee, or such other interest as required, to include advance, future and early acquisition, access rights, exchanges or donations, haul roads, material for construction, and various easements in any property necessary for or incidental to the improvements, as delineated on said maps and plans; be it further

RESOLVED that written notice be provided to the County Board of Supervisors in accordance with Arizona Revised Statute 28-7043, and to the affected governmental jurisdictions for whose local existing roadways are being immediately established as a state route and state highway herein; be it further

RESOLVED that the Director secure an appraisal of the property to be acquired and that necessary parties be compensated - with the exception of any existing county, town or city roadways being immediately established herein as a state route and state highway. Upon failure to acquire said lands by other lawful means, the Director is authorized to initiate condemnation proceedings.

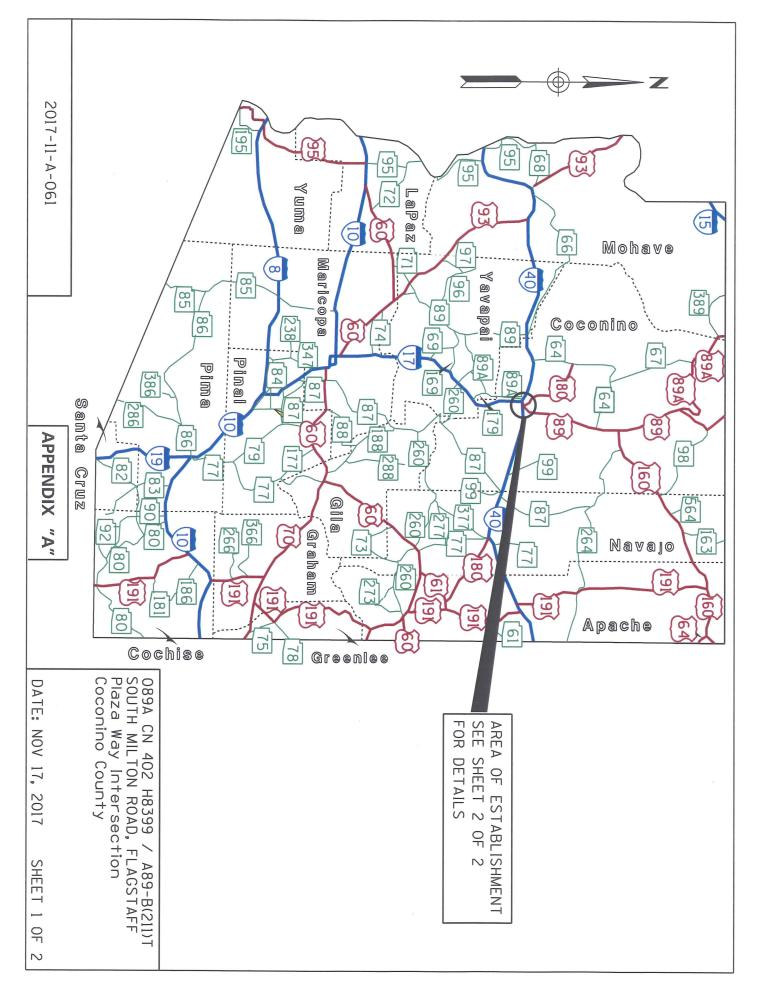
RES. NO. 2017-11-A-061 PROJECT: 089A CN 402 H8399 / A89-B(211)T HIGHWAY: SOUTH MILTON ROAD, FLAGSTAFF SECTION: Plaza Way Intersection ROUTE NO.: State Route 89A ENG. DIST.: Northcentral COUNTY: Coconino

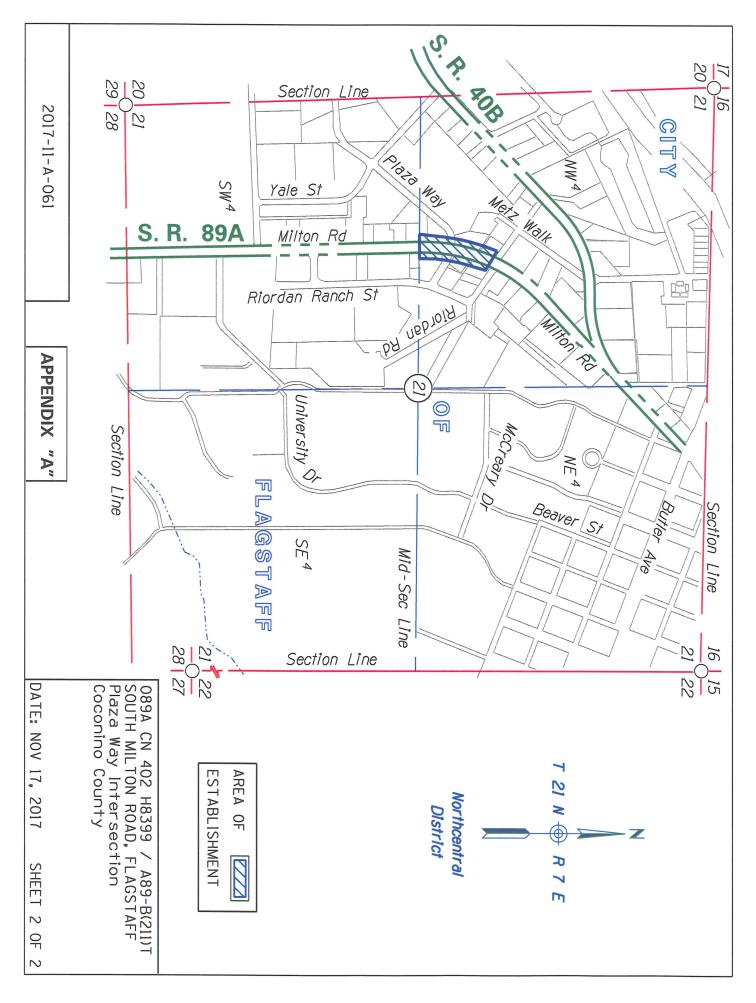
#### CERTIFICATION

I, JOHN S. HALIKOWSKI, Director of the Arizona Department of Transportation, do hereby certify that the foregoing is a true and correct copy from the minutes of the Arizona State Transportation Board, made in official session on November 17, 2017.

IN WITNESS WHEREOF I have hereunto set my hand and the official seal of the Arizona State Transportation Board on November 17, 2017.

JOHN S. HALIKOWSKI, Director Arizona Department of Transportation





| RES. NO.    | 2017-11-A-062                                 |
|-------------|---|
| PROJECT:    | 202L MA 000 H5400 01R / RAM 600-8-803         |
| HIGHWAY:    | RED MOUNTAIN FREEWAY                          |
| SECTION:    | Gilbert Road - Higley Road (Higley Road T.I.) |
| ROUTE NO.:  | State Route 202 Loop                          |
| ENG. DIST.: | Central                                       |
| COUNTY:     | Maricopa                                      |
| DISPOSAL:   | D - C - 026                                   |

# REPORT AND RECOMMENDATION

TO THE HONORABLE ARIZONA STATE TRANSPORTATION BOARD:

The Infrastructure Delivery and Operations Division has made a thorough investigation concerning the abandonment of right of way temporarily acquired for the construction of the Red Mountain Freeway within the above referenced project.

Lying within the Preliminary Transportation Corridor recommended Council of bv the Regional the Maricopa Association of Governments, the right of way to be abandoned was previously adopted and approved as the State Route Plan for the Red Mountain Freeway by Arizona State Transportation Board Resolution 85-04-A-32, dated April 26, 1985, and was therein designated as State Route 216. Resolution 87-08-A-78, dated August 21, 1987, refined the State Route Plan for the Red Mountain Corridor and authorized Thereafter, Resolution 87-11-A-105, dated advance acquisition. December 18, 1987, renumbered and redesignated State Routes 216, 217, and part of State Route 220 as the Red Mountain Freeway portion of the State Route 202 Loop. Resolution 2000-03-A-028, dated March 17, 2000, further refined portions of the corridor of the State Route Plan and due to design change, established additional right of way as a state route. Prior to construction, Resolution 2001-02-A-007, dated February 16, 2001, established the Gilbert Road - Higley Road Section of the Red Mountain Freeway as an access controlled state highway under the above referenced project.

RES. NO. 2017-11-A-062 PROJECT: 202L MA 000 H5400 01R / RAM 600-8-803 HIGHWAY: RED MOUNTAIN FREEWAY SECTION: Gilbert Road - Higley Road (Higley Road T.I.) ROUTE NO.: State Route 202 Loop ENG. DIST.: Central COUNTY: Maricopa D - C - 026DISPOSAL:

The right of way is no longer needed for state transportation purposes. The City of Mesa will accept jurisdiction, ownership and maintenance of the right of way in accordance with that certain 120-Day advance Notice of Abandonment dated July 14, 2017. Accordingly, I recommend that the State's interest in the right of way be abandoned, subject to appurtenant, existing access control, if any, which shall remain intact and under ADOT control, as depicted in Appendix "A".

The right of way to be abandoned is delineated on the maps and plans on file in the office of the State Engineer, Infrastructure Delivery and Operations Division, Phoenix, Arizona, entitled: "Right of Way Plans of the RED MOUNTAIN FREEWAY, Gilbert Road - Higley Road, Project 202L MA 000 H5400 01R / RAM 600-8-803", and lies between the engineering stations shown in Appendix "A" attached hereto. The abandoned right of way is subject to appurtenant, existing access control, if any, which shall remain intact and under ADOT control, as depicted in Appendix "A" and on said maps and plans.

I further recommend that the right of way depicted in Appendix "A" be removed from the State Highway System and abandoned to the City of Mesa, as provided in Arizona Revised Statutes Sections 28-7207 and 28-7209, and subject to appurtenant, existing access control, if any, which shall remain intact and under ADOT control, as depicted in Appendix "A" and on said maps and plans.

All other rights of way, easements and appurtenances thereto, subject to the provisions of Arizona Revised Statutes Section 28-7210, shall continue as they existed prior to the disposal of the right of way depicted in Appendix "A".

RES. NO. 2017-11-A-062 PROJECT: 202L MA 000 H5400 01R / RAM 600-8-803 HIGHWAY: RED MOUNTAIN FREEWAY SECTION: Gilbert Road - Higley Road (Higley Road T.I.) ROUTE NO.: State Route 202 Loop ENG. DIST.: Central COUNTY: Maricopa DISPOSAL: D-C-026

The abandonment becomes effective upon recordation in the Office of the County Recorder in accordance with Arizona Revised Statutes Section 28-7213.

Pursuant to Arizona Revised Statutes Section 28-7046, I recommend that the Arizona State Transportation Board adopt a resolution making this recommendation effective.

Respectfully submitted,

JOHN S. HALIKOWSKI, Director Arizona Department of Transportation ARIZONA DEPARTMENT OF TRANSPORTATION 205 South 17th Avenue R/W Titles Section, MD 612E Phoenix, AZ 85007-3212

November 17, 2017

RES. NO. 2017-11-A-062 PROJECT: 202L MA 000 H5400 01R / RAM 600-8-803 HIGHWAY: RED MOUNTAIN FREEWAY SECTION: Gilbert Road - Higley Road (Higley Road T.I.) ROUTE NO.: State Route 202 Loop ENG. DIST.: Central COUNTY: Maricopa DISPOSAL: D-C-026

#### RESOLUTION OF ABANDONMENT

JOHN S. HALIKOWSKI, Director of the Arizona Department of Transportation, on November 17, 2017, presented and filed with the Arizona State Transportation Board his written report under Arizona Revised Statutes Section 28-7046, recommending the abandonment of portions of right of way along Thomas and Higley Roads to the City of Mesa within the above referenced project.

The right of way is no longer needed for state transportation purposes. The City of Mesa will accept jurisdiction, ownership and maintenance of the right of way in accordance with that certain 120-Day Advance Notice of Abandonment, dated July 14, 2017. Accordingly, it is recommended that the State's interest in the right of way be abandoned, subject to appurtenant, existing access control, if any, which shall remain intact and under ADOT control, as depicted in Appendix "A".

The right of way to be abandoned is delineated on maps and plans on file in the office of the State Engineer, Infrastructure Delivery and Operations Division, Phoenix, Arizona, entitled: "Right of Way Plans of the RED MOUNTAIN FREEWAY, Gilbert Road -Higley Road, Project 202L MA 000 H5400 01R / RAM 600-8-803", and lies between the engineering stations shown in Appendix "A" attached hereto. The abandoned right of way is subject to appurtenant, existing access control, if any, which shall remain intact and under ADOT control, as depicted in Appendix "A" and on said maps and plans.

WHEREAS said right of way is no longer needed for state transportation purposes; and

RES. NO. 2017-11-A-062 PROJECT: 202L MA 000 H5400 01R / RAM 600-8-803 HIGHWAY: RED MOUNTAIN FREEWAY SECTION: Gilbert Road - Higley Road (Higley Road T.I.) ROUTE NO.: State Route 202 Loop ENG. DIST.: Central COUNTY: Maricopa DISPOSAL: D-C-026

WHEREAS the City of Mesa will accept jurisdiction, ownership and maintenance of the right of way in accordance with that certain 120-Day Advance Notice of Abandonment, dated July 14, 2017, subject to appurtenant, existing access control, if any, which shall remain intact and under ADOT control, as depicted in Appendix "A"; and

WHEREAS this Board finds that public safety, necessity and convenience will be served by accepting the Director's report; therefore, be it

RESOLVED that the recommendation of the Director is adopted and made part of this resolution; be it further

RESOLVED that the right of way depicted in Appendix "A" is hereby removed from the State Highway System and abandoned to the City of Mesa, as provided in Arizona Revised Statutes Sections 28-7207, 28-7209 and 28-7210; be it further

RESOLVED that the abandoned right of way is subject to appurtenant, existing access control, if any, which shall remain intact and under ADOT control, as depicted in Appendix "A" and on said maps and plans; be it further

RESOLVED that the abandonment becomes effective upon recordation in the Office of the County Recorder in accordance with Arizona Revised Statutes Section 28-7213; be it further

RESOLVED that the Director provide written notice to the City of Mesa, evidencing the abandonment of the State's interest.

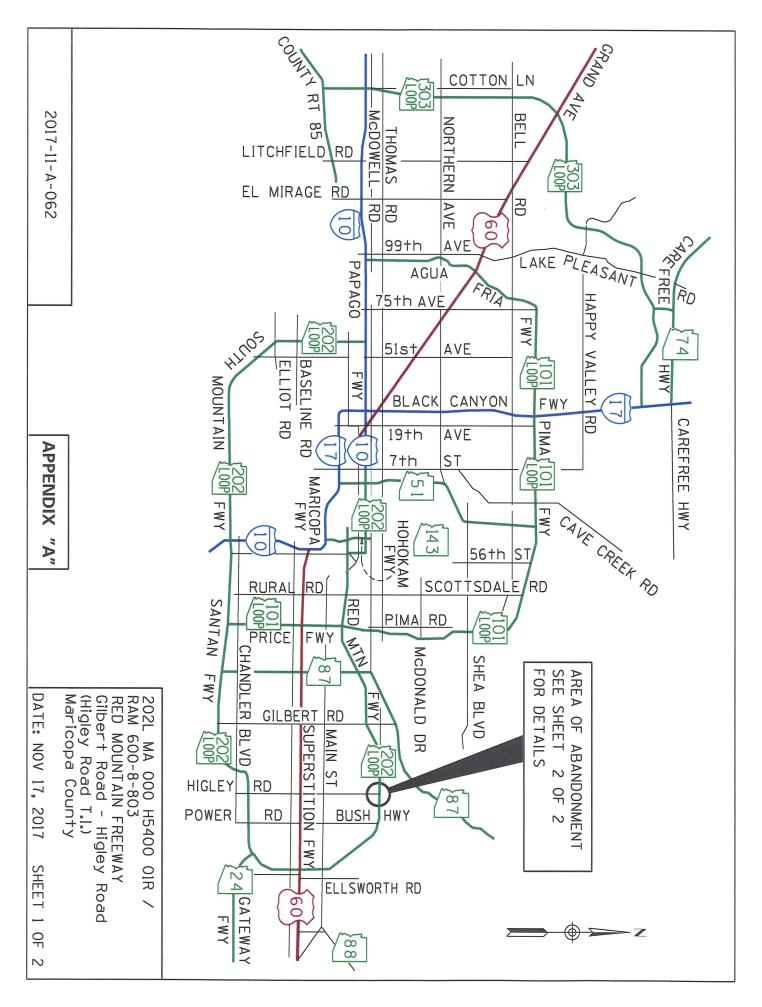
RES. NO. 2017-11-A-062 PROJECT: 202L MA 000 H5400 01R / RAM 600-8-803 HIGHWAY: RED MOUNTAIN FREEWAY SECTION: Gilbert Road - Higley Road (Higley Road T.I.) ROUTE NO.: State Route 202 Loop ENG. DIST.: Central COUNTY: Maricopa DISPOSAL: D-C-026

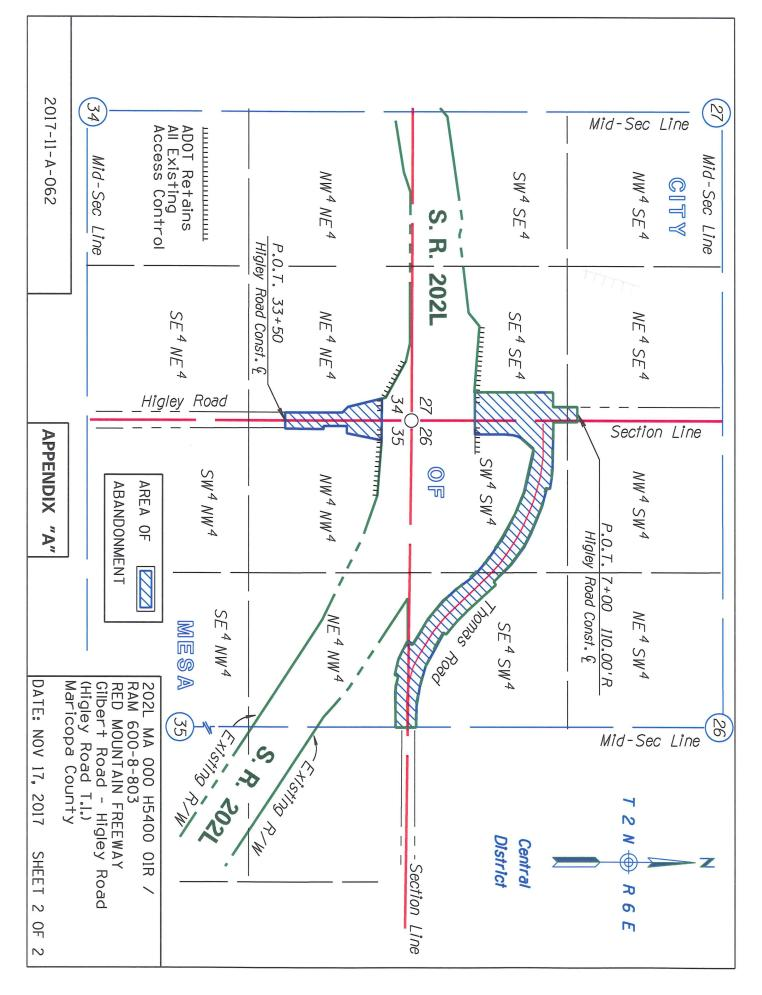
#### CERTIFICATION

I, JOHN S. HALIKOWSKI, Director of the Arizona Department of Transportation, do hereby certify that the foregoing is a true and correct copy from the minutes of the Arizona State Transportation Board, made in official session on November 17, 2017.

IN WITNESS WHEREOF I have hereunto set my hand and the official seal of the Arizona State Transportation Board on November 17, 2017.

JOHN S. HALIKOWSKI, Director Arizona Department of Transportation





| RES. NO.    | 2017-11-A-063                                     |
|-------------|---|
| PROJECTS:   | F-028-1(21); and 060 MA 180 H4638 01R/F-022-3-863 |
| HIGHWAY:    | SUPERSTITION FREEWAY                              |
| SECTION:    | Mesa Drive T.I.                                   |
| ROUTE NO.:  | U.S. Route 60                                     |
| ENG. DIST.: | Central   |
| COUNTY:     | Maricopa  |
| DISPOSAL:   | D - C - 036                                       |

#### REPORT AND RECOMMENDATION

TO THE HONORABLE ARIZONA STATE TRANSPORTATION BOARD:

The Infrastructure Delivery and Operations Division has made a thorough investigation concerning the abandonment of right of way along Mesa Drive acquired for the Superstition Freeway within the above referenced projects.

The right of way to be abandoned was previously established as a state route by Arizona State Highway Commission Resolution 62-97, dated May 24, 1962, and was designated therein as State Route 360. It was established as a state highway by Resolution 63-6, dated January 18, 1963. Thereafter, the alignment of the Superstition Freeway, as set forth in the Superstition Freeway Corridor Concept Report, was adopted and approved by the Arizona State Transportation Board through its action of September 06, 1974 contained in Resolution 74-6-A-16. On December 06, 1974, through Board Resolution 74-12-A-41, the right of way, including portions along Mesa Drive, was established as a controlled access state route and state highway under the above referenced Project F-028-1(21). On September 18, 1992, the State Route 360 designation was eliminated, and the freeway was renumbered and redesignated as U.S. Route 60 by Resolution 92-09-A-60; and also by amendment thereof in Resolution 93-11-A-66, dated November 19, 1993. Under the above referenced Project 060 MA 180 H4638 01R / F-022-3-863, additional rights of way for improvements along this portion of Mesa Drive were established as a controlled access state route and state highway by Resolution 2000-09-A-075, dated September 15, 2000; and subsequently by Amended Resolution 2001-09-A-071, dated September 21, 2001.

RES. NO. 2017-11-A-063 PROJECTS: F-028-1(21); and 060 MA 180 H4638 01R / F-022-3-863 HIGHWAY: SUPERSTITION FREEWAY Mesa Drive T.I. SECTION: ROUTE NO.: U.S. Route 60 ENG. DIST.: Central COUNTY: Maricopa D - C - 036DISPOSAL:

The right of way is no longer needed for state transportation purposes. The City of Mesa will accept jurisdiction, ownership and maintenance of the right of way in accordance with that certain 120-Day Advance Notice of Abandonment, dated June 30, 2017. Accordingly, it is recommended that the State's interest in the right of way be abandoned, subject to appurtenant, existing access control, which shall remain intact and under ADOT control, as depicted in Appendix "A".

The right of way to be abandoned is delineated on the maps and plans on file in the office of the State Engineer, Infrastructure Delivery and Operations Division, Phoenix, Arizona, entitled: "Right of Way Plan of the SUPERSTITION FREEWAY, Jct. S. R. 87 - Gilbert Road - Unit I, Project F-028-1(21)"; and on those entitled: "Right of Way Plans of the SUPERSTITION FREEWAY, Mesa Drive T. I., Project 060 MA 180 H4638 01R / F-022-3-863"; and lies between the engineering stations shown in Appendix "A" attached hereto. The abandoned right of way is subject to appurtenant, existing access control, which shall remain intact and under ADOT control, as depicted in Appendix "A" and on said maps and plans.

I further recommend that the right of way depicted in Appendix "A" be removed from the State Highway System and abandoned to the City of Mesa, as provided in Arizona Revised Statutes Sections 28-7207 and 28-7209, and subject to appurtenant, existing access control, which shall remain intact and under ADOT control, as depicted in Appendix "A" and on said maps and plans.

| RES. NO.    | 2017-11-A-063                                     |
|-------------|---|
| PROJECTS:   | F-028-1(21); and 060 MA 180 H4638 01R/F-022-3-863 |
| HIGHWAY:    | SUPERSTITION FREEWAY                              |
| SECTION:    | Mesa Drive T.I.                                   |
| ROUTE NO.:  | U.S. Route 60                                     |
| ENG. DIST.: | Central   |
| COUNTY:     | Maricopa  |
| DISPOSAL:   | D - C - 036                                       |

All other rights of way, easements and appurtenances thereto, subject to the provisions of Arizona Revised Statutes Section 28-7210, shall continue as they existed prior to the disposal of the right of way depicted in Appendix "A".

The abandonment becomes effective upon recordation in the Office of the County Recorder in accordance with Arizona Revised Statutes Section 28-7213.

Pursuant to Arizona Revised Statutes Section 28-7046, I recommend that the Arizona State Transportation Board adopt a resolution making this recommendation effective.

Respectfully submitted,

JOHN S. HALIKOWSKI, Director Arizona Department of Transportation ARIZONA DEPARTMENT OF TRANSPORTATION 205 South 17th Avenue R/W Titles Section, MD 612E Phoenix, AZ 85007-3212

November 17, 2017

2017-11-A-063 RES. NO. PROJECTS: F-028-1(21); and 060 MA 180 H4638 01R / F-022-3-863 SUPERSTITION FREEWAY HIGHWAY: Mesa Drive T.I. SECTION: ROUTE NO.: U.S. Route 60 ENG. DIST.: Central COUNTY: Maricopa D - C - 036DISPOSAL:

## RESOLUTION OF ABANDONMENT

JOHN S. HALIKOWSKI, Director of the Arizona Department of Transportation, on November 17, 2017, presented and filed with the Arizona State Transportation Board his written report under Arizona Revised Statutes Section 28-7046, recommending the abandonment of right of way along Mesa Drive to the City of Mesa within the above referenced projects.

The right of way is no longer needed for state transportation purposes. The City of Mesa will accept jurisdiction, ownership and maintenance of the right of way in accordance with that certain 120-Day Advance Notice of Abandonment, dated, June 30, 2017. Accordingly, it is recommended that the State's interest in the right of way be abandoned, subject to appurtenant, existing access control, which shall remain intact and under ADOT control, as depicted in Appendix "A".

The right of way to be abandoned is delineated on maps and plans on file in the office of the State Engineer, Infrastructure Delivery and Operations Division, Phoenix, Arizona, entitled: "Right of Way Plan of the SUPERSTITION FREEWAY, Jct. S. R. 87 -Gilbert Road - Unit I, Project F-028-1(21)"; and on those entitled: "Right of Way Plans of the SUPERSTITION FREEWAY, Mesa Drive T. I., Project 060 MA 180 H4638 01R / F-022-3-863"; and lies between the engineering stations shown in Appendix "A" attached hereto. The abandoned right of way is subject to appurtenant, existing access control, which shall remain intact and under ADOT control, as depicted in Appendix "A" and on said maps and plans.

| RES. NO.    | 2017-11-A-063                                     |
|-------------|---|
| PROJECTS:   | F-028-1(21); and 060 MA 180 H4638 01R/F-022-3-863 |
| HIGHWAY:    | SUPERSTITION FREEWAY                              |
| SECTION:    | Mesa Drive T.I.                                   |
| ROUTE NO.:  | U.S. Route 60                                     |
| ENG. DIST.: | Central   |
| COUNTY:     | Maricopa  |
| DISPOSAL:   | D - C - 036                                       |

WHEREAS said right of way is no longer needed for state transportation purposes; and

WHEREAS the City of Mesa will accept jurisdiction, ownership and maintenance of the right of way in accordance with that certain 120-Day Advance Notice of Abandonment, dated June 30, 2017, subject to appurtenant, existing access control, which shall remain intact and under ADOT control, as depicted in Appendix "A"; and

WHEREAS this Board finds that public safety, necessity and convenience will be served by accepting the Director's report; therefore, be it

RESOLVED that the recommendation of the Director is adopted and made part of this resolution; be it further

RESOLVED that the right of way depicted in Appendix "A" is hereby removed from the State Highway System and abandoned to the City of Mesa, as provided in Arizona Revised Statutes Sections 28-7207, 28-7209 and 28-7210; be it further

RESOLVED that the abandoned right of way is subject to appurtenant, existing access control, which shall remain intact and under ADOT control, as depicted in Appendix "A" and on said maps and plans; be it further

RESOLVED that the abandonment becomes effective upon recordation in the Office of the County Recorder in accordance with Arizona Revised Statutes Section 28-7213; be it further

RES. NO. 2017-11-A-063 F-028-1(21); and 060 MA 180 H4638 01R / F-022-3-863 PROJECTS: HIGHWAY: SUPERSTITION FREEWAY SECTION: Mesa Drive T.I. U.S. Route 60 ROUTE NO.: ENG. DIST.: Central Maricopa COUNTY: D - C - 036 DISPOSAL:

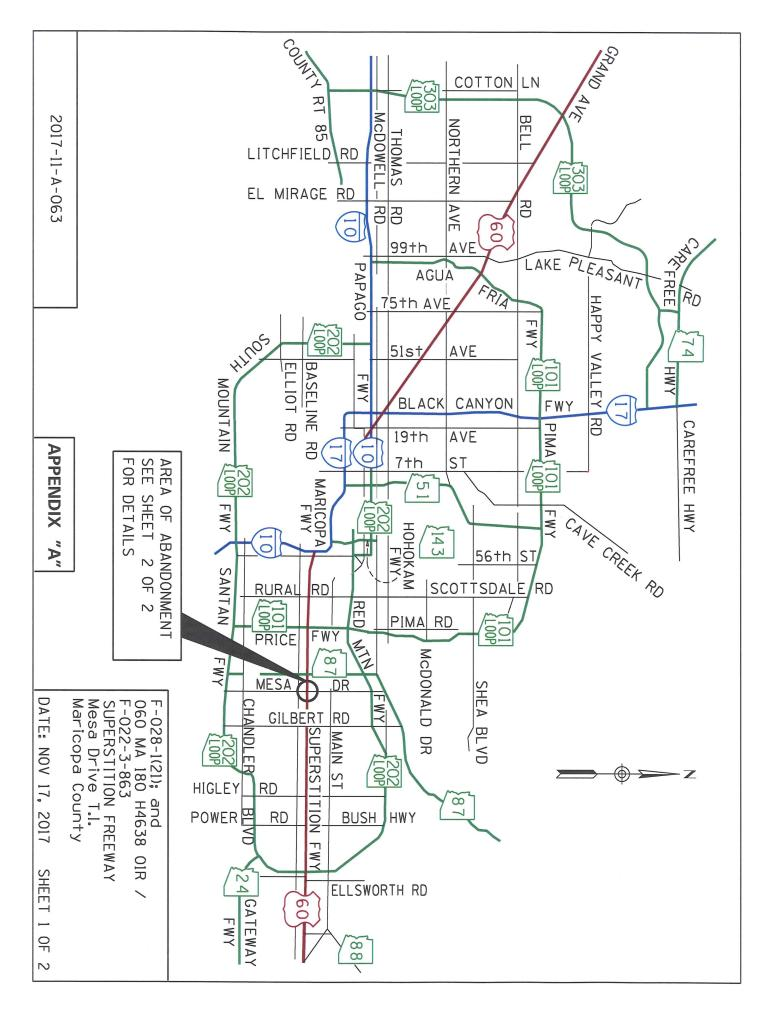
RESOLVED that the Director provide written notice to the City of Mesa, evidencing the abandonment of the State's interest.

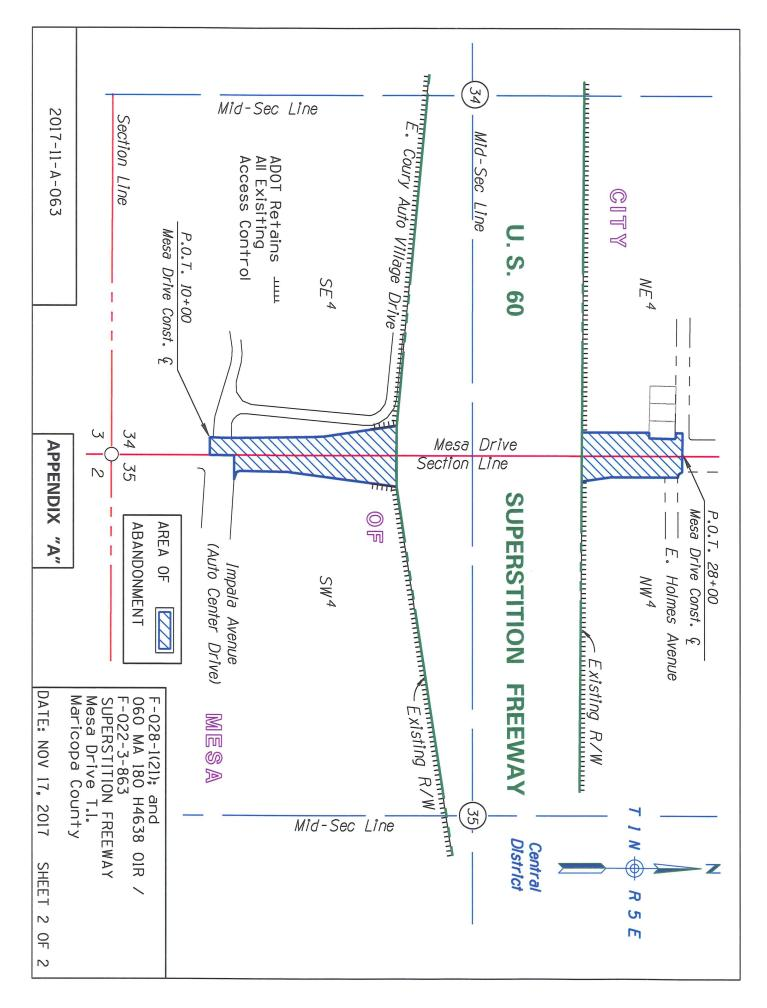
| RES. NO.    | 2017-11-A-063                                     |
|-------------|---|
| PROJECTS:   | F-028-1(21); and 060 MA 180 H4638 01R/F-022-3-863 |
| HIGHWAY:    | SUPERSTITION FREEWAY                              |
| SECTION:    | Mesa Drive T.I.                                   |
| ROUTE NO.:  | U.S. Route 60                                     |
| ENG. DIST.: | Central   |
| COUNTY:     | Maricopa  |
| DISPOSAL:   | D - C - 036                                       |

## CERTIFICATION

I, JOHN S. HALIKOWSKI, Director of the Arizona Department of Transportation, do hereby certify that the foregoing is a true and correct copy from the minutes of the Arizona State Transportation Board, made in official session on November 17, 2017.

IN WITNESS WHEREOF I have hereunto set my hand and the official seal of the Arizona State Transportation Board on November 17, 2017.





| RES. NO.    | 2017-11-A-064                  |
|-------------|--------------------------------|
| PROJECT:    | 070 GH 338 H8917 / 070-A(218)T |
| HIGHWAY:    | GLOBE – LORDSBURG              |
| SECTION:    | 20th Avenue - 8th Street       |
| ROUTE NO.:  | U.S. Route 70                  |
| ENG. DIST.: | Southeast                      |
| COUNTY:     | Graham                         |

## REPORT AND RECOMMENDATION

### TO THE HONORABLE ARIZONA STATE TRANSPORTATION BOARD:

The Infrastructure Delivery and Operations Division has made a thorough investigation concerning the establishment and improvement of U.S.Route 70 within the above referenced project.

This portion was previously established as a state route and state highway, designated U.S. Route 180, by Resolution of the Arizona State Highway Commission, dated September 09, 1927, entered on Page 26 of its Official Minutes, and depicted on its Official Map of State Routes and State Highways, incorporated by reference therein. The Resolution dated June 17, 1935, shown on Page 300 eliminated the U.S. Route 180 designation along this segment, therein renumbering and redesignating the highway as U.S. Route 70, to be in compliance with route numbering of the American Association of State Highway Officials. The highway was included in the supplemental designation of Interstate Routes in the Highway Commission Resolution dated July 10, 1945, shown on Page 157 of the Official Minutes. The Resolution dated October 11, 1946, shown on Page 32 of the Official Minutes established new right of way for the location, relocation and alteration of the Globe - Safford Highway through the Town of Pima to San Jose Junction. The Resolution dated September 02, 1947, on Page 218 of the Official Minutes provided for the inclusion of this alignment in the national system of Interstate Highways. On May 10, 1960, Resolution 60-100 established additional right of way as a state highway for safety improvements. Transportation Board Resolution 92-01-A-03, dated January 16, 1992, established additional right of way as a state route and state highway for intersection improvements along this segment of the highway.

RES. NO. 2017-11-A-064 PROJECT: 070 GH 338 H8917 / 070-A(218)T HIGHWAY: GLOBE - LORDSBURG SECTION: 20th Avenue - 8th Street ROUTE NO.: U.S. Route 70 ENG. DIST.: Southeast COUNTY: Graham

New right of way is now needed to be utilized for various improvements through the busiest portion of downtown Safford to enhance convenience and safety for the traveling public. Accordingly, it is necessary to establish and acquire the new right of way as a state route and that access be controlled as necessary for this improvement project.

The new right of way to be established as a state route and acquired for this improvement, including access control as necessary, is depicted in Appendix "A" and delineated on maps and plans on file in the office of the State Engineer, Infrastructure Delivery and Operations Division, Phoenix, Arizona, entitled: "60% Design Plans, GLOBE - LORDSBURG HWY, US 70 Safford 20th Avenue - 8th Street, Project 070 GH 337 H8917 / 070-A(218)T"; and in those entitled: "Right of Way Plans of the GLOBE - LORDSBURG HIGHWAY, 20th Avenue - 8th Street, Project 070 GH 338 H8917 / 070-A(218)T".

In the interest of public safety, necessity and convenience, I recommend that the new right of way depicted in Appendix "A" be established and improved as a state route and that access be controlled, and that the new right of way shall be established as a state highway prior to construction.

I further recommend the acquisition of the new right of way pursuant to Arizona Revised Statutes Sections 28-7092 and 28-7094, an estate in fee, or such other interest as required, including advance, future and early acquisition, access rights, exchanges or donations, haul roads, material for construction, and various easements in any property necessary for or incidental to the improvements, as delineated on said maps and plans.

| RES. NO.    | 2017-11-A-064                  |
|-------------|--------------------------------|
| PROJECT:    | 070 GH 338 H8917 / 070-A(218)T |
| HIGHWAY:    | GLOBE – LORDSBURG              |
| SECTION:    | 20th Avenue - 8th Street       |
| ROUTE NO.:  | U.S. Route 70                  |
| ENG. DIST.: | Southeast                      |
| COUNTY:     | Graham                         |

Pursuant to Arizona Revised Statutes Section 28-7046, I recommend the adoption of a resolution making this recommendation effective.

Respectfully submitted,

ARIZONA DEPARTMENT OF TRANSPORTATION 205 South 17th Avenue R/W Titles Section, MD 612E Phoenix, AZ 85007-3212

November 17, 2017

| RES. NO.    | 2017-11-A-064                  |
|-------------|--------------------------------|
| PROJECT:    | 070 GH 338 H8917 / 070-A(218)T |
| HIGHWAY:    | GLOBE – LORDSBURG              |
| SECTION:    | 20th Avenue - 8th Street       |
| ROUTE NO.:  | U.S. Route 70                  |
| ENG. DIST.: | Southeast                      |
| COUNTY:     | Graham                         |

## RESOLUTION OF ESTABLISHMENT

JOHN S. HALIKOWSKI, Director of the Arizona Department of Transportation, on November 17, 2017, presented and filed with the Arizona State Transportation Board his written report under Arizona Revised Statutes Section 28-7046, recommending the establishment and acquisition of new right of way for the improvement of U.S. Route 70, as set forth in the above referenced project.

New right of way is now needed to be utilized for various improvements through the busiest portion of downtown Safford to enhance convenience and safety for the traveling public. Accordingly, it is necessary to establish and acquire the new right of way as a state route and that access be controlled as necessary for this improvement project.

The new right of way to be established as a state route and acquired for this improvement, to include access control as necessary, is depicted in Appendix "A" and delineated on maps and plans on file in the office of the State Engineer, Infrastructure Delivery and Operations Division, Phoenix, Arizona, entitled: "60% Design Plans, GLOBE - LORDSBURG HWY, US 70 Safford 20th Avenue - 8th Street, Project 070 GH 337 H8917 / 070-A(218)T"; and in those entitled: "Right of Way Plans of the GLOBE - LORDSBURG HIGHWAY, 20th Avenue - 8th Street, Project 070 GH 338 H8917 / 070-A(218)T".

RES. NO. 2017-11-A-064 PROJECT: 070 GH 338 H8917 / 070-A(218)T HIGHWAY: GLOBE - LORDSBURG SECTION: 20th Avenue - 8th Street ROUTE NO.: U.S. Route 70 ENG. DIST.: Southeast COUNTY: Graham

WHEREAS establishment as a state route, and acquisition of the new right of way as an estate in fee, or such other interest as required, is necessary for this improvement, with authorization pursuant to Arizona Revised Statutes Sections 28-7092 and 28-7094 to include advance, future and early acquisition, access rights, exchanges or donations, haul roads, material for construction, and various easements in any property necessary for or incidental to the improvements, as delineated on said maps and plans; and

WHEREAS because of these premises, this Board finds public safety, necessity and convenience require the recommended establishment and acquisition of the new right of way needed for this improvement and that access to the highway be controlled as delineated on the maps and plans; therefore, be it

RESOLVED that the recommendation of the Director is adopted and made part of this resolution; be it further

RESOLVED that the new right of way as depicted in Appendix "A" is hereby designated a controlled access state route, and that the new right of way shall be established as a state highway prior to construction, and that ingress and egress to and from the highway and to and from abutting, adjacent, or other lands be denied, controlled or regulated as indicated by the maps and plans. Where no access is shown, none will be allowed to exist; be it further

| RES. NO.    | 2017-11-A-064                  |
|-------------|--------------------------------|
| PROJECT:    | 070 GH 338 H8917 / 070-A(218)T |
| HIGHWAY:    | GLOBE – LORDSBURG              |
| SECTION:    | 20th Avenue - 8th Street       |
| ROUTE NO.:  | U.S. Route 70                  |
| ENG. DIST.: | Southeast                      |
| COUNTY:     | Graham                         |

RESOLVED that the Director is hereby authorized to acquire by lawful means pursuant to Arizona Revised Statutes Sections 28-7092 and 28-7094, an estate in fee, or such other interest as required, to include advance, future and early acquisition, access rights, exchanges or donations, haul roads, material for construction, and various easements in any property necessary for or incidental to the improvements, as delineated on said maps and plans; be it further

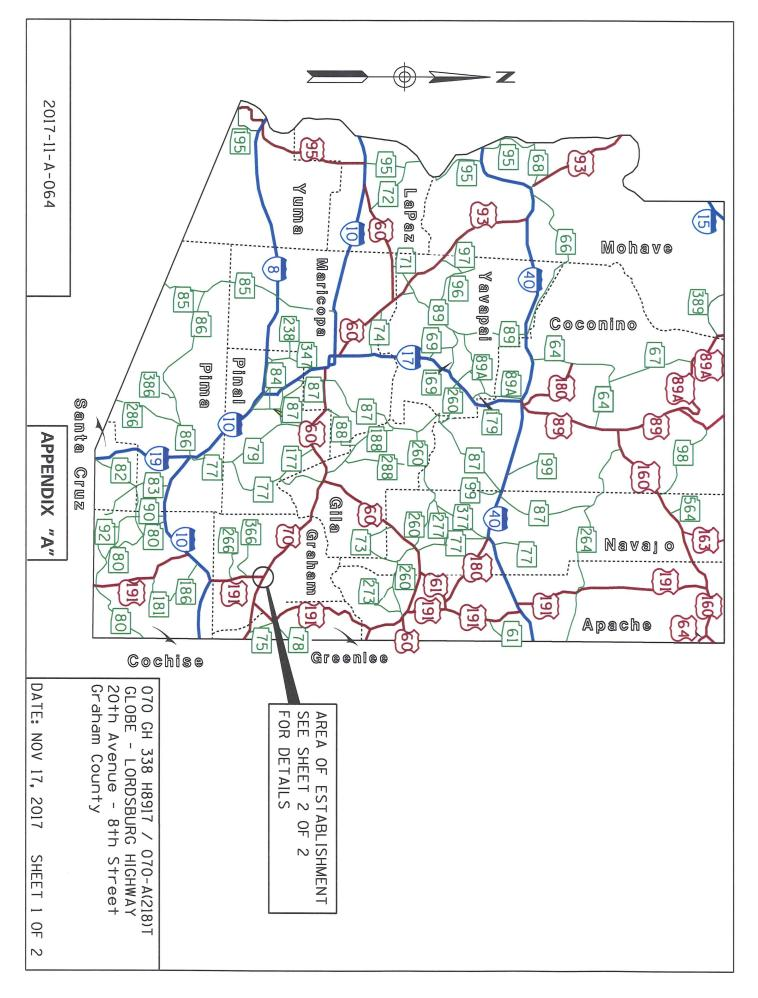
RESOLVED that the Director secure an appraisal of the property to be acquired and that necessary parties be compensated. Upon failure to acquire said lands by other lawful means, the Director is authorized to initiate condemnation proceedings.

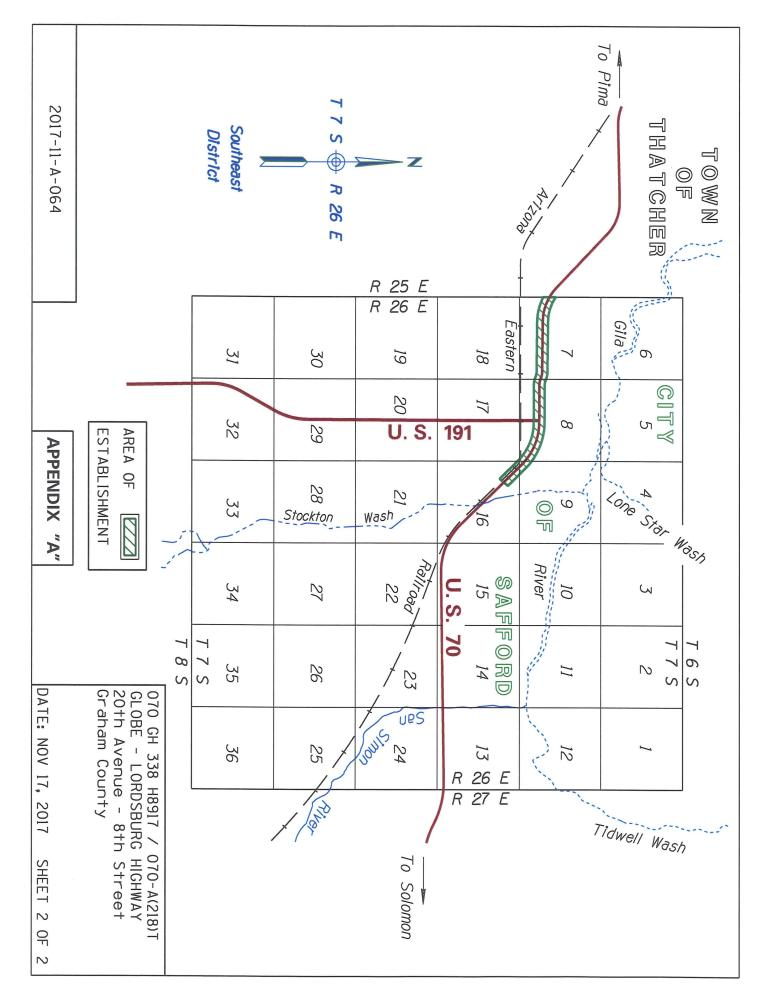
RES. NO. 2017-11-A-064 PROJECT: 070 GH 338 H8917 / 070-A(218)T HIGHWAY: GLOBE - LORDSBURG SECTION: 20th Avenue - 8th Street ROUTE NO.: U.S. Route 70 ENG. DIST.: Southeast COUNTY: Graham

### CERTIFICATION

I, JOHN S. HALIKOWSKI, Director of the Arizona Department of Transportation, do hereby certify that the foregoing is a true and correct copy from the minutes of the Arizona State Transportation Board, made in official session on November 17, 2017.

IN WITNESS WHEREOF I have hereunto set my hand and the official seal of the Arizona State Transportation Board on November 17, 2017.





| RES. NO.    | 2017-11-A-065                          |
|-------------|--|
| PROJECTS:   | 202L MA 000 H5401 01R / RAM 600-8-804  |
| HIGHWAY:    | RED MOUNTAIN FREEWAY                   |
| SECTION:    | Higley Road - US 60 (Recker Road T.I.) |
| ROUTE NO.:  | State Route 202 Loop                   |
| ENG. DIST.: | Central                                |
| COUNTY:     | Maricopa                               |
| DISPOSAL:   | D-C-041                                |

# REPORT AND RECOMMENDATION

TO THE HONORABLE ARIZONA STATE TRANSPORTATION BOARD:

The Infrastructure Delivery and Operations Division has made a thorough investigation concerning the abandonment of right of way acquired for the Red Mountain Freeway within the above referenced project.

Lying within the Preliminary Transportation Corridor recommended bv the Regional Council of the Maricopa Association of Governments, the right of way to be abandoned was previously adopted and approved as the State Route Plan for the Red Mountain Freeway by Arizona State Transportation Board Resolution 85-04-A-32, dated April 26, 1985, and was therein designated as State Route 216. Resolution 87-08-A-78, dated August 21, 1987, refined the State Route Plan for the Red Mountain Corridor and authorized advance acquisition. Thereafter, Resolution 87-11-A-105, dated December 18, 1987, renumbered and redesignated State Routes 216, 217, and part of State Route 220 as the Red Mountain Freeway portion of the State Route 202 Loop. Resolution 2000-03-A-028, dated March 17, 2000, further refined portions of the corridor of the State Route Plan and due to design change, established additional right of way as a state route. Prior to construction, Resolution 2003-05-A-025, dated May 09, 2003, established the Higley Road - US 60 Section of the Red Mountain Freeway as an access controlled state highway under the above referenced The latter was subsequently amended by Resolution 2003project. 12-A-076, dated December 19, 2003, which established additional right of way necessary due to design change as an access controlled state route and state highway.

RES. NO. 2017-11-A-065 PROJECTS: 202L MA 000 H5401 01R / RAM 600-8-804 HIGHWAY: RED MOUNTAIN FREEWAY Higley Road - US 60 (Recker Road T.I.) SECTION: ROUTE NO.: State Route 202 Loop ENG. DIST.: Central COUNTY: Maricopa D-C-041 DISPOSAL:

The right of way is no longer needed for state transportation purposes. The City of Mesa will accept jurisdiction, ownership and maintenance of the right of way in accordance with that certain 120-Day Advance Notice of Abandonment, dated, July 03, 2017. Accordingly, it is recommended that the State's interest in the right of way be abandoned, subject to appurtenant, existing access control, which shall remain intact and under ADOT control, as depicted in Appendix "A".

The right of way to be abandoned is delineated on the maps and plans on file in the office of the State Engineer, Infrastructure Delivery and Operations Division, Phoenix, Arizona, entitled: "Right of Way Plans of the RED MOUNTAIN FREEWAY, Higley Road - US 60, Project 202L MA 000 H5401 01R / RAM 600-8-804"; and lies between the engineering stations shown in Appendix "A" attached hereto. The abandoned right of way is subject to appurtenant, existing access control, which shall remain intact and under ADOT control, as depicted in Appendix "A" and on said maps and plans.

I further recommend that the right of way depicted in Appendix "A" be removed from the State Highway System and abandoned to the City of Mesa, as provided in Arizona Revised Statutes Sections 28-7207 and 28-7209, and subject to appurtenant, existing access control, which shall remain intact and under ADOT control, as depicted in Appendix "A" and on said maps and plans.

All other rights of way, easements and appurtenances thereto, subject to the provisions of Arizona Revised Statutes Section 28-7210, shall continue as they existed prior to the disposal of the right of way depicted in Appendix "A".

| RES. NO.    | 2017-11-A-065                          |
|-------------|--|
| PROJECTS:   | 202L MA 000 H5401 01R / RAM 600-8-804  |
| HIGHWAY:    | RED MOUNTAIN FREEWAY                   |
| SECTION:    | Higley Road - US 60 (Recker Road T.I.) |
| ROUTE NO.:  | State Route 202 Loop                   |
| ENG. DIST.: | Central                                |
| COUNTY:     | Maricopa                               |
| DISPOSAL:   | D - C - 041                            |

The abandonment becomes effective upon recordation in the Office of the County Recorder in accordance with Arizona Revised Statutes Section 28-7213.

Pursuant to Arizona Revised Statutes Section 28-7046, I recommend that the Arizona State Transportation Board adopt a resolution making this recommendation effective.

Respectfully submitted,

ARIZONA DEPARTMENT OF TRANSPORTATION 205 South 17th Avenue R/W Titles Section, MD 612E Phoenix, AZ 85007-3212

November 17, 2017

| RES. NO.    | 2017-11-A-065                          |
|-------------|--|
| PROJECTS:   | 202L MA 000 H5401 01R / RAM 600-8-804  |
| HIGHWAY:    | RED MOUNTAIN FREEWAY                   |
| SECTION:    | Higley Road - US 60 (Recker Road T.I.) |
| ROUTE NO.:  | State Route 202 Loop                   |
| ENG. DIST.: | Central                                |
| COUNTY:     | Maricopa                               |
| DISPOSAL:   | D-C-041                                |
|             |  |

## RESOLUTION OF ABANDONMENT

JOHN S. HALIKOWSKI, Director of the Arizona Department of Transportation, on November 17, 2017, presented and filed with the Arizona State Transportation Board his written report under Arizona Revised Statutes Section 28-7046, recommending the abandonment of right of way along Recker Road to the City of Mesa within the above referenced project.

The right of way is no longer needed for state transportation purposes. The City of Mesa will accept jurisdiction, ownership and maintenance of the right of way in accordance with that certain 120-Day Advance Notice of Abandonment, dated, July 03, 2017. Accordingly, it is recommended that the State's interest in the right of way be abandoned, subject to appurtenant, existing access control, which shall remain intact and under ADOT control, as depicted in Appendix "A".

The right of way to be abandoned is delineated on maps and plans on file in the office of the State Engineer, Infrastructure Delivery and Operations Division, Phoenix, Arizona, entitled: "Right of Way Plans of the RED MOUNTAIN FREEWAY, Higley Road - US 60, Project 202L MA 000 H5401 01R / RAM 600-8-804"; and lies between the engineering stations shown in Appendix "A" attached hereto. The abandoned right of way is subject to appurtenant, existing access control, which shall remain intact and under ADOT control, as depicted in Appendix "A" and on said maps and plans.

WHEREAS said right of way is no longer needed for state transportation purposes; and

RES. NO. 2017-11-A-065 PROJECTS: 202L MA 000 H5401 01R / RAM 600-8-804 HIGHWAY: RED MOUNTAIN FREEWAY Higley Road - US 60 (Recker Road T.I.) SECTION: ROUTE NO.: State Route 202 Loop ENG. DIST.: Central COUNTY: Maricopa D-C-041 DISPOSAL:

WHEREAS the City of Mesa will accept jurisdiction, ownership and maintenance of the right of way in accordance with that certain 120-Day Advance Notice of Abandonment, dated July 03, 2017, subject to appurtenant, existing access control, which shall remain intact and under ADOT control, as depicted in Appendix "A"; and

WHEREAS this Board finds that public safety, necessity and convenience will be served by accepting the Director's report; therefore, be it

RESOLVED that the recommendation of the Director is adopted and made part of this resolution; be it further

RESOLVED that the right of way depicted in Appendix "A" is hereby removed from the State Highway System and abandoned to the City of Mesa, as provided in Arizona Revised Statutes Sections 28-7207, 28-7209 and 28-7210; be it further

RESOLVED that the abandoned right of way is subject to appurtenant, existing access control, which shall remain intact and under ADOT control, as depicted in Appendix "A" and on said maps and plans; be it further

RESOLVED that the abandonment becomes effective upon recordation in the Office of the County Recorder in accordance with Arizona Revised Statutes Section 28-7213; be it further

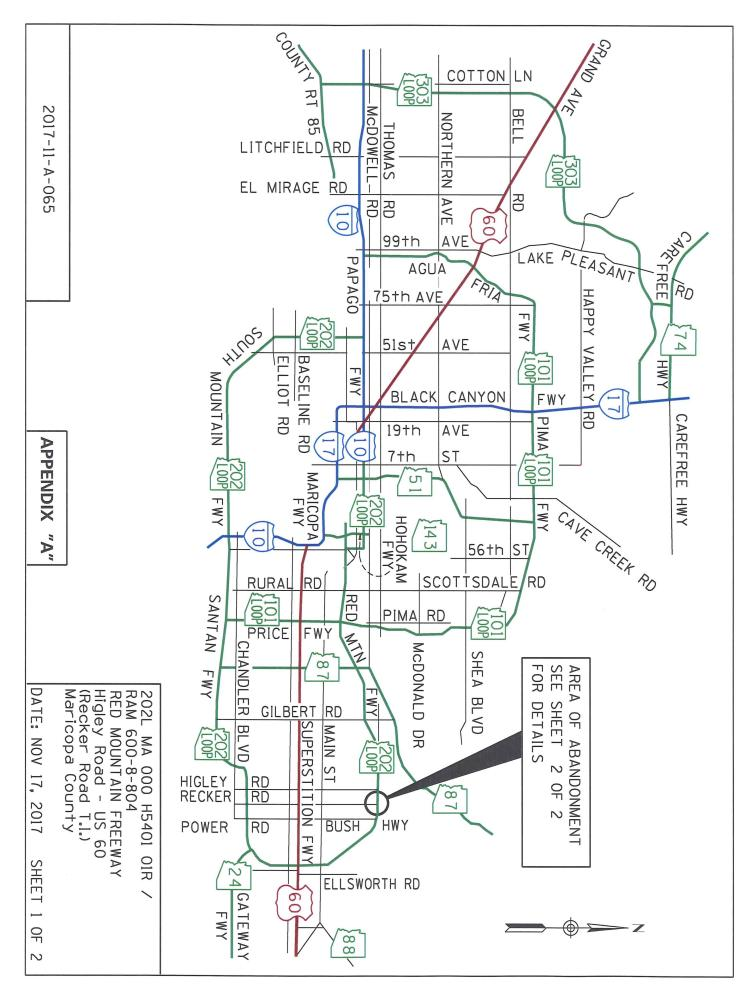
RESOLVED that the Director provide written notice to City of Mesa, evidencing the abandonment of the State's interest.

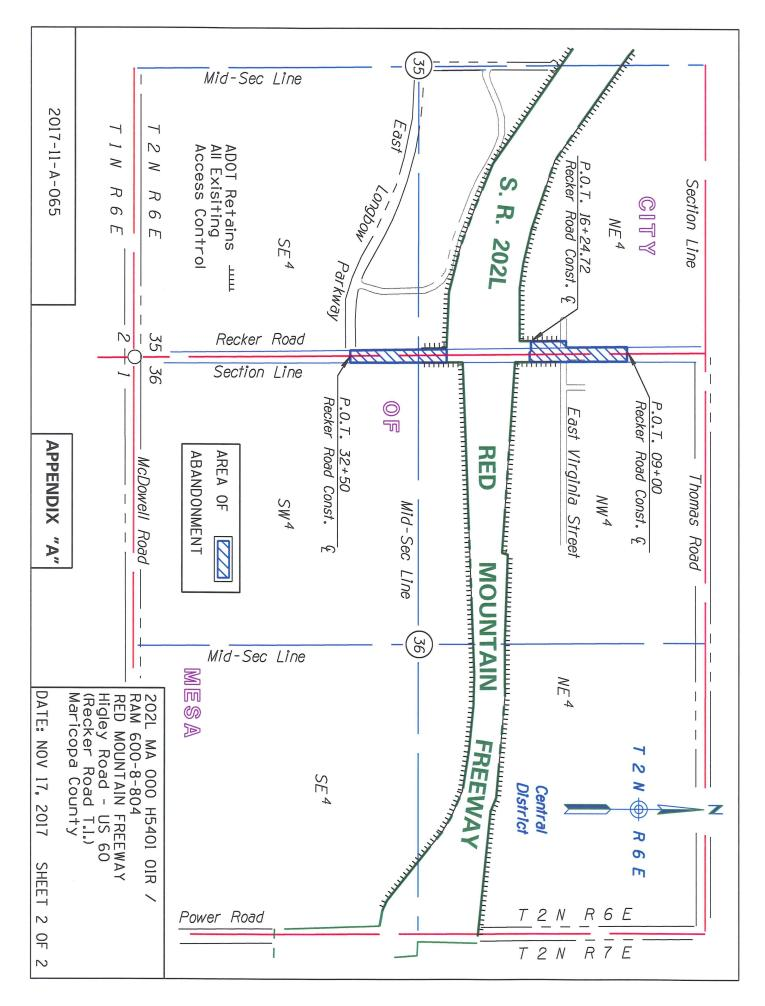
| RES. NO.    | 2017-11-A-065                          |
|-------------|--|
| PROJECTS:   | 202L MA 000 H5401 01R / RAM 600-8-804  |
| HIGHWAY:    | RED MOUNTAIN FREEWAY                   |
| SECTION:    | Higley Road - US 60 (Recker Road T.I.) |
| ROUTE NO.:  | State Route 202 Loop                   |
| ENG. DIST.: | Central                                |
| COUNTY:     | Maricopa                               |
| DISPOSAL:   | D-C-041                                |

### CERTIFICATION

I, JOHN S. HALIKOWSKI, Director of the Arizona Department of Transportation, do hereby certify that the foregoing is a true and correct copy from the minutes of the Arizona State Transportation Board, made in official session on November 17, 2017.

IN WITNESS WHEREOF I have hereunto set my hand and the official seal of the Arizona State Transportation Board on November 17, 2017.





| RES. NO.    | 2017-11-A-066                                       |
|-------------|---|
| PROJECT:    | 303L MA 020 H6896                                   |
| HIGHWAY:    | BOB STUMP MEMORIAL PARKWAY                          |
| SECTION:    | MP 020 - Happy Valley Parkway (El Mirage Road T.I.) |
| ROUTE NO.:  | State Route 303 Loop                                |
| ENG. DIST.: | Central   |
| COUNTY:     | Maricopa  |
| Disposal:   | D - C - 049   |

# REPORT AND RECOMMENDATION

TO THE HONORABLE ARIZONA STATE TRANSPORTATION BOARD:

The Infrastructure Delivery and Operations Division has made a thorough investigation concerning the abandonment of right of way acquired for the Bob Stump Memorial Parkway within the above referenced project.

Lying within the Preliminary Transportation Corridor recommended Regional Council of bv the the Maricopa Association of Governments, the right of way to be abandoned was previously adopted and approved as the State Route Plan for the Cotton Lane Highway and the Northwest Loop by Arizona State Transportation Board Resolutions 85-08-A-58 and 85-08-A-59, respectively, dated August 16, 1985, and was therein designated as State Route 517. Resolution 87-11-A-105, dated December 18, 1987, redesignated and renumbered State Route 517 as State Route 303 Loop. Thereafter, Resolution 2006-06-A-025, dated June 23, 2006, incorporated right of way from a Maricopa County construction project as newly refined portions of State Route Plan Corridor, the and established it as a controlled access state route and state highway, designated as the Estrella Freeway portion of the State Route 303 Loop. In 2008, an administrative action by the Arizona Department of Transportation finalized the redesignation of the Cotton Lane Highway, the Northwest Loop Highway, and the Estrella Freeway as the Bob Stump Memorial Parkway.

RES. NO. 2017-11-A-066 PROJECT: 303L MA 020 H6896 HIGHWAY: BOB STUMP MEMORIAL PARKWAY SECTION: MP 020 - Happy Valley Parkway (El Mirage Road T.I.) ROUTE NO.: State Route 303 Loop ENG. DIST.: Central COUNTY: Maricopa D - C - 049Disposal:

The right of way is no longer needed for state transportation purposes. The County of Maricopa will accept jurisdiction, ownership and maintenance of the right of way in accordance with that certain 120-Day Advance Notice of Abandonment, dated, July 14, 2017. Accordingly, it is recommended that the State's interest in the right of way be abandoned, subject to appurtenant, existing access control, which shall remain intact and under ADOT control, as depicted in Appendix "A".

The right of way to be abandoned is delineated on the maps and plans on file in the office of the State Engineer, Infrastructure Delivery and Operations Division, Phoenix, Arizona, entitled: "Right of Way Plans of the BOB STUMP MEMORIAL PARKWAY, MP 020 -Happy Valley Parkway, Project 303L MA 020 H6896", and lies between the engineering stations shown in Appendix "A" attached hereto. The abandoned right of way is subject to appurtenant, existing access control, which shall remain intact and under ADOT control, as depicted in Appendix "A" and on said maps and plans.

I further recommend that the right of way depicted in Appendix "A" be removed from the State Highway System and abandoned to the County of Maricopa, as provided in Arizona Revised Statutes Sections 28-7207 and 28-7209, and subject to appurtenant, existing access control, which shall remain intact and under ADOT control, as depicted in Appendix "A" and on said maps and plans.

All other rights of way, easements and appurtenances thereto, subject to the provisions of Arizona Revised Statutes Section 28-7210, shall continue as they existed prior to the disposal of the right of way depicted in Appendix "A".

RES. NO. 2017-11-A-066 303L MA 020 H6896 PROJECT: HIGHWAY: BOB STUMP MEMORIAL PARKWAY SECTION: MP 020 - Happy Valley Parkway (El Mirage Road T. I.) ROUTE NO.: State Route 303 Loop ENG. DIST.: Central COUNTY: Maricopa D - C - 049 Disposal:

The abandonment becomes effective upon recordation in the Office of the County Recorder in accordance with Arizona Revised Statutes Section 28-7213.

Pursuant to Arizona Revised Statutes Section 28-7046, I recommend that the Arizona State Transportation Board adopt a resolution making this recommendation effective.

Respectfully submitted,

ARIZONA DEPARTMENT OF TRANSPORTATION 205 South 17th Avenue R/W Titles Section, MD 612E Phoenix, AZ 85007-3212

November 17, 2017

| RES. NO.    | 2017-11-A-066                                       |
|-------------|---|
| PROJECT:    | 303L MA 020 H6896 01R                               |
| HIGHWAY:    | BOB STUMP MEMORIAL PARKWAY                          |
| SECTION:    | MP 020 - Happy Valley Parkway (El Mirage Road T.I.) |
| ROUTE NO.:  | State Route 303 Loop                                |
| ENG. DIST.: | Central   |
| COUNTY:     | Maricopa  |
| Disposal:   | D - C - 049   |

#### RESOLUTION OF ABANDONMENT

JOHN S. HALIKOWSKI, Director of the Arizona Department of Transportation, on November 17, 2017, presented and filed with the Arizona State Transportation Board his written report under Arizona Revised Statutes Section 28-7046, recommending the abandonment of right of way along El Mirage Road to the County of Maricopa within the above referenced project.

The right of way is no longer needed for state transportation purposes. The County of Maricopa will accept jurisdiction, ownership and maintenance of the right of way in accordance with that certain 120-Day Advance Notice of Abandonment, dated July 14, 2017. Accordingly, it is recommended that the State's interest in the right of way be abandoned, subject to appurtenant, existing access control, which shall remain intact and under ADOT control, as depicted in Appendix "A".

The right of way to be abandoned is delineated on maps and plans on file in the office of the State Engineer, Infrastructure Delivery and Operations Division, Phoenix, Arizona, entitled: "Right of Way Plans of the BOB STUMP MEMORIAL PARKWAY, MP 020 -Happy Valley Parkway, Project 303L MA 020 H6896"; and lies between the engineering stations shown in Appendix "A" attached hereto. The abandoned right of way is subject to appurtenant, existing access control, which shall remain intact and under ADOT control, as depicted in Appendix "A" and on said maps and plans.

WHEREAS said right of way is no longer needed for state transportation purposes; and

RES. NO. 2017-11-A-066 PROJECT: 303L MA 020 H6896 BOB STUMP MEMORIAL PARKWAY HIGHWAY: MP 020 - Happy Valley Parkway (El Mirage Road T.I.) SECTION: ROUTE NO.: State Route 303 Loop ENG. DIST.: Central COUNTY: Maricopa D - C - 049 Disposal:

WHEREAS the County of Maricopa will accept jurisdiction, ownership and maintenance of the right of way in accordance with that certain 120-day Advance Notice of Abandonment, dated July 14, 2017, subject to appurtenant, existing access control, which shall remain intact and under ADOT control, as depicted in Appendix "A"; and

WHEREAS this Board finds that public safety, necessity and convenience will be served by accepting the Director's report; therefore, be it

RESOLVED that the recommendation of the Director is adopted and made part of this resolution; be it further

RESOLVED that the right of way depicted in Appendix "A" is hereby removed from the State Highway System and abandoned to the County of Maricopa, as provided in Arizona Revised Statutes Sections 28-7207, 28-7209 and 28-7210; be it further

RESOLVED that the abandoned right of way is subject to appurtenant, existing access control, which shall remain intact and under ADOT control, as depicted in Appendix "A" and on said maps and plans; be it further

RESOLVED that the abandonment becomes effective upon recordation in the Office of the County Recorder in accordance with Arizona Revised Statutes Section 28-7213; be it further

RESOLVED that the Director provide written notice to the County of Maricopa, evidencing the abandonment of the State's interest.

RES. NO. 2017-11-A-066 PROJECT: 303L MA 020 H6896 HIGHWAY: BOB STUMP MEMORIAL PARKWAY MP 020 - Happy Valley Parkway (El Mirage Road T. I.) SECTION: State Route 303 Loop ROUTE NO.: ENG. DIST.: Central COUNTY: Maricopa D - C - 049 Disposal: '

#### CERTIFICATION

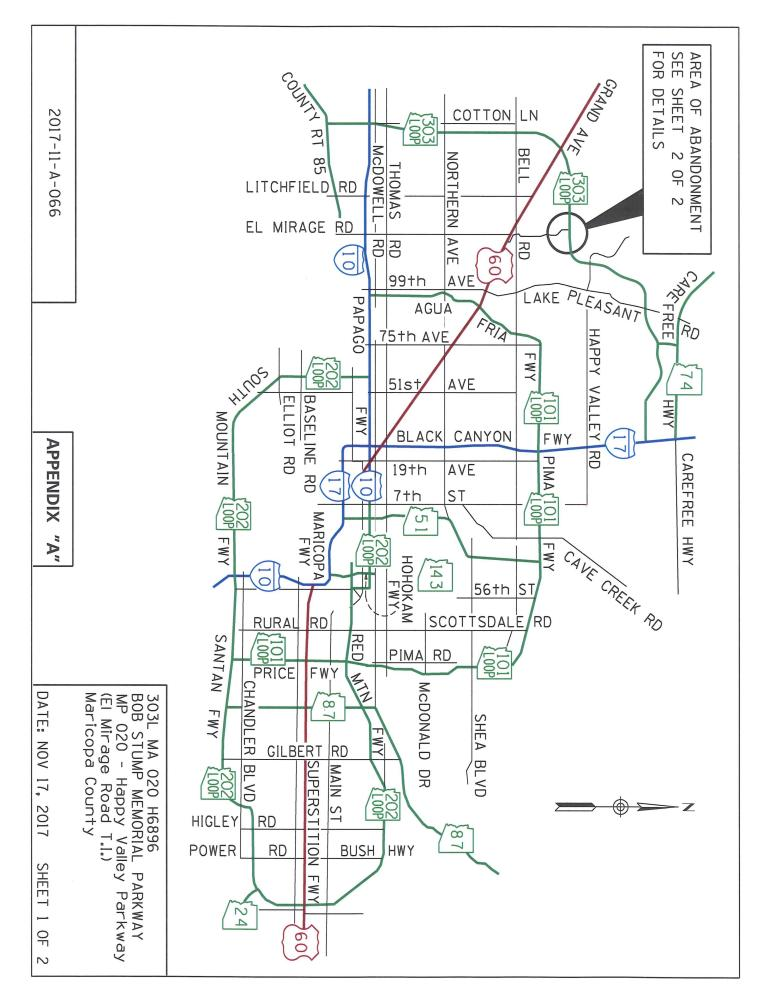
I, JOHN S. HALIKOWSKI, Director of the Arizona Department of Transportation, do hereby certify that the foregoing is a true and correct copy from the minutes of the Arizona State Transportation Board, made in official session on November 17, 2017.

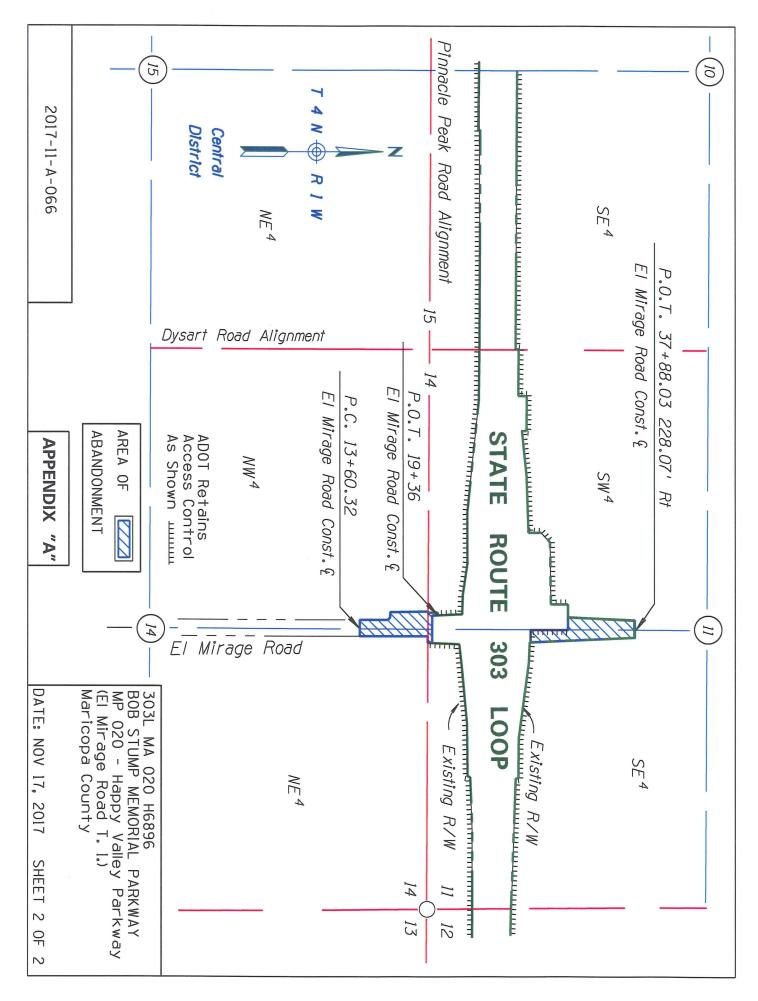
IN WITNESS WHEREOF I have hereunto set my hand and the official seal of the Arizona State Transportation Board on November 17, 2017.

**APPROVED** 

Assistant Attorney General Attorney for Department of Transportation

Date





| RES. NO.    | 2017-11-A-067                  |
|-------------|--------------------------------|
| PROJECT:    | 060 GI 238 H8243 / 060-D(207)A |
| HIGHWAY:    | PHOENIX – GLOBE                |
| SECTION:    | Pinto Creek Bridge             |
| ROUTE NO.:  | U.S. Route 60                  |
| ENG. DIST.: | Southeast                      |
| COUNTY:     | Gila                           |

## REPORT AND RECOMMENDATION

### TO THE HONORABLE ARIZONA STATE TRANSPORTATION BOARD:

The Infrastructure Delivery and Operations Division has made a thorough investigation concerning the establishment of new right of way as a state route and state highway for the improvement of U.S. Route 60 within the above referenced project.

The existing alignment was previously established as a state route and state highway, designated U.S. Route 180, by Resolution of the Arizona State Highway Commission, dated September 09, 1927, on Page 26 of its Official Minutes, and depicted on its Official Map of State Routes and State Highways, incorporated by reference. It was redesignated U.S. Route 60 by request, dated October 29, 1930, on Page 36 of the Official Minutes, and by administrative redesignation by the American Association of State Highway Officials. The Route 180 designation was eliminated by Resolutions dated June 17, 1935, Right of way for location, relocation on Pages 300 and 301. and alteration of the road was established as a state highway by the Commission's Resolution dated August 10, 1945, shown on Page 176 of the Official Minutes. Arizona State Transportation Board Resolution 86-05-A-38, dated May 16, 1986 established additional right of way for drainage improvements as a state route and state highway; and Resolution 86-06-C-44, dated June 20, 1986, designated the Phoenix-Globe Highway as an Arizona Scenic Road. Resolution 91-03-A-21 of March 15, 1991, provided for its documented location through national forest lands, and also established other rights of way. Resolution 2008-06-A-030 of June 20, 2008, established additional right of way as a state route and state highway for further improvement of the highway.

RES. NO. 2017-11-A-067 PROJECT: 060 GI 238 H8243 / 060-D(207)A HIGHWAY: PHOENIX - GLOBE SECTION: Pinto Creek Bridge ROUTE NO.: U.S. Route 60 ENG. DIST.: Southeast COUNTY: Gila

New right of way is now needed for relocation and replacement of the Pinto Creek Bridge to enhance convenience and safety for the traveling public. Accordingly, it is necessary to establish and acquire the new right of way as a state route and state highway for this improvement project.

The new right of way to be established as a state route and state highway and acquired for necessary improvements is depicted in Appendix "A" and delineated on maps and plans on file in the office of the State Engineer, Infrastructure Delivery and Operations Division, Phoenix, Arizona, entitled: "60% Design Plans, dated July 2017, PHOENIX - GLOBE HWY, Pinto Creek Bridge, STR #20077, Project 060 GI 237 H8243 / 060-D(207)S"; and on those entitled: "Right of Way Plans of the PHOENIX - GLOBE HIGHWAY, Pinto Creek Bridge, Project 060 GI 238 H8243 / 060-D(207)A".

In the interest of public safety, necessity and convenience, I recommend that the new right of way depicted in Appendix "A" be established as a state route and state highway.

I recommend the acquisition of the new right of way, pursuant to Arizona Revised Statutes Sections 28-7092 and 28-7094, an estate in fee, or such other interest as required, including advance, future and early acquisition, access rights, exchanges or donations, haul roads, material for construction, and various easements in any property necessary for or incidental to the improvements, as delineated on said maps and plans.

RES. NO. 2017-11-A-067 PROJECT: 060 GI 238 H8243 / 060-D(207)A HIGHWAY: PHOENIX - GLOBE SECTION: Pinto Creek Bridge ROUTE NO.: U.S. Route 60 ENG. DIST.: Southeast COUNTY: Gila

I further recommend the immediate establishment of existing county, town and city roadways into the state highway system as a state route and state highway which are necessary for or incidental to the improvement as delineated on said maps and plans, to be effective upon signing of this recommendation. This resolution is considered the conveying document for such existing county, town and city roadways and no further conveyance is legally required.

Pursuant to Arizona Revised Statutes Section 28-7046, I recommend the adoption of a resolution making this recommendation effective.

Respectfully submitted,

ARIZONA DEPARTMENT OF TRANSPORTATION 205 South 17th Avenue R/W Titles Section, MD 612E Phoenix, AZ 85007-3212

November 17, 2017

| RES. NO.    | 2017-11-A-067                  |
|-------------|--------------------------------|
| PROJECT:    | 060 GI 238 H8243 / 060-D(207)A |
| HIGHWAY:    | PHOENIX - GLOBE                |
| SECTION:    | Pinto Creek Bridge             |
| ROUTE NO.:  | U.S. Route 60                  |
| ENG. DIST.: | Southeast                      |
| COUNTY:     | Gila                           |

## RESOLUTION OF ESTABLISHMENT

JOHN S. HALIKOWSKI, Director of the Arizona Department of Transportation, on November 17, 2017, presented and filed with the Arizona State Transportation Board his written report under Arizona Revised Statutes Section 28-7046, recommending the establishment and acquisition of new right of way as a state route and state highway for the improvement of U.S. Route 60, as set forth in the above referenced project.

New right of way is now needed for relocation and replacement of the Pinto Creek Bridge to enhance convenience and safety for the traveling public. Accordingly, it is necessary to establish and acquire the new right of way as a state route and state highway for this improvement project.

The new right of way to be established as a state route and state highway and acquired for necessary improvements is depicted in Appendix "A" and delineated on maps and plans on file in the office of the State Engineer, Infrastructure Delivery and Operations Division, Phoenix, Arizona, entitled: "60% Design Plans, dated July 2017, PHOENIX - GLOBE HWY, Pinto Creek Bridge, STR #20077, Project 060 GI 237 H8243 / 060-D(207)S"; and on those entitled: "Right of Way Plans of the PHOENIX - GLOBE HIGHWAY, Pinto Creek Bridge, Project 060 GI 238 H8243 / 060-D(207)A".

RES. NO. 2017-11-A-067 PROJECT: 060 GI 238 H8243 / 060-D(207)A HIGHWAY: PHOENIX - GLOBE SECTION: Pinto Creek Bridge ROUTE NO.: U.S. Route 60 ENG. DIST.: Southeast COUNTY: Gila

WHEREAS establishment as a state route and state highway, and acquisition of the new right of way as an estate in fee, or such other interest as required, is necessary for this improvement, with authorization pursuant to Arizona Revised Statutes Sections 28-7092 and 28-7094, to include advance, future and early acquisition, access rights, exchanges or donations, haul roads, material for construction, and various easements in any property necessary for or incidental to the improvements, as delineated on said maps and plans; and

WHEREAS because of these premises, this Board finds public safety, necessity and convenience require the recommended establishment and acquisition of the new right of way as a state route and state highway needed for this improvement; and

WHEREAS the existing county, town or city roadways as delineated on said maps and plans are hereby established as a state route and state highway by this resolution action and that no further conveying document is required; therefore, be it

RESOLVED that the recommendation of the Director is adopted and made part of this resolution; be it further

RESOLVED that the right of way depicted in Appendix "A" is hereby designated a state route and state highway, to include any existing county, town or city roadways necessary for or incidental to the improvements as delineated on said maps and plans; be it further

RES. NO. 2017-11-A-067 PROJECT: 060 GI 238 H8243 / 060-D(207)A HIGHWAY: PHOENIX - GLOBE SECTION: Pinto Creek Bridge ROUTE NO.: U.S. Route 60 ENG. DIST.: Southeast COUNTY: Gila

RESOLVED that the Director is hereby authorized to acquire by lawful means, pursuant to Arizona Revised Statutes Sections 28-7092 and 28-7094, an estate in fee, or such other interest as required, to include advance, future and early acquisition, access rights, exchanges or donations, haul roads, material for construction, and various easements in any property necessary for or incidental to the improvements, as delineated on said maps and plans; be it further

RESOLVED that written notice be provided to the County Board of Supervisors in accordance with Arizona Revised Statute 28-7043, and to the affected governmental jurisdictions for whose local existing roadways are being immediately established as a state route and state highway herein; be it further

RESOLVED that the Director secure an appraisal of the property to be acquired and that necessary parties be compensated - with the exception of any existing county, town or city roadways being immediately established herein as a state route and state highway.

RES. NO. 2017-11-A-067 PROJECT: 060 GI 238 H8243 / 060-D(207)A HIGHWAY: PHOENIX - GLOBE SECTION: Pinto Creek Bridge U.S. Route 60 ROUTE NO.: ENG. DIST.: Southeast COUNTY: Gila

#### CERTIFICATION

I, JOHN S. HALIKOWSKI, Director of the Arizona Department of Transportation, do hereby certify that the foregoing is a true and correct copy from the minutes of the Arizona State Transportation Board, made in official session on November 17, 2017.

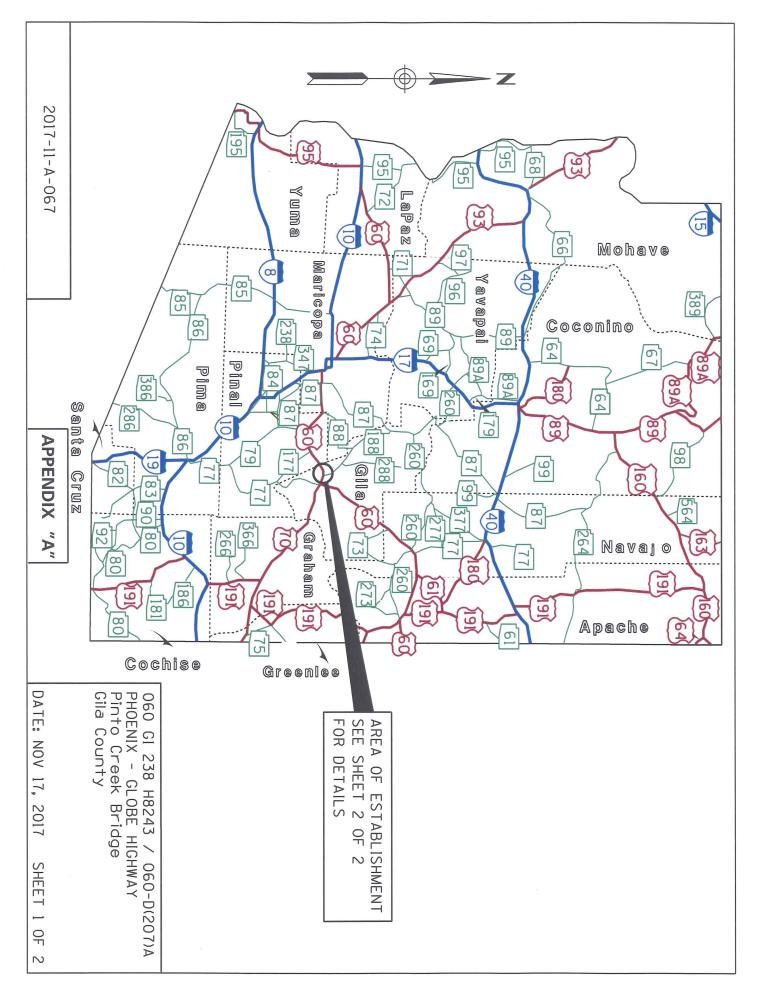
IN WITNESS WHEREOF I have hereunto set my hand and the official seal of the Arizona State Transportation Board on November 17, 2017.

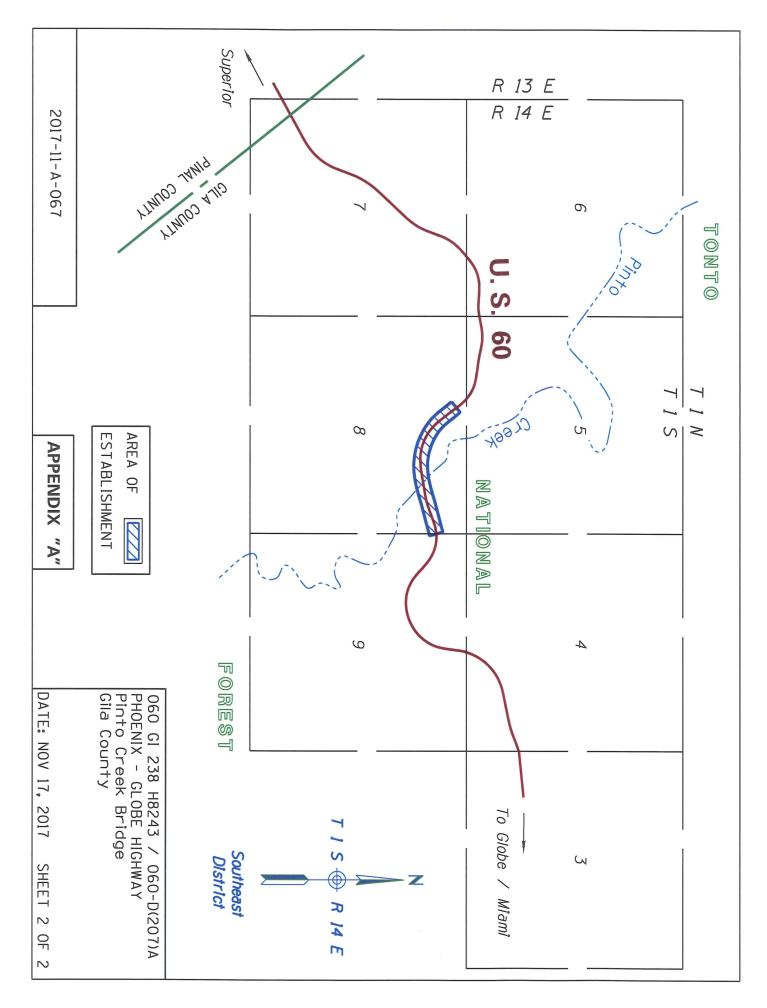
> JOHN S. HALIKOWSKI, Director Arizona Department of Transportation

APPROVED Assistant Attorney General Attorney for Department

of Transportation

Date //





RES. NO. 2017-11-A-068 PROJECT: 019 PM 061 H8467 / 019-A(220)S HIGHWAY: NOGALES - TUCSON SECTION: Ajo Way T. I. (Jct. SR 86) ROUTE NO.: Interstate Route 19 ENG. DIST.: Southcentral COUNTY: Pima

#### REPORT AND RECOMMENDATION

#### TO THE HONORABLE ARIZONA STATE TRANSPORTATION BOARD:

The Infrastructure Delivery and Operations Division has made a thorough investigation concerning the establishment of new right of way as a state route and state highway for the improvement of Interstate Route 19 within the above referenced project.

The existing alignment was previously established as a state route and state highway, designated U.S. Route 89, by Resolution the State Highway Commission, dated September 09, 1927, of entered on Page 26 of its Official Minutes, and depicted on its Official Map of State Routes and State Highways, incorporated by reference therein. It was recommended for inclusion in the National System of Interstate Highways by the Resolution of June 08, 1945 on Page 70 of the Minutes. Additional right of way for improvements was established as an access controlled state highway by Resolution 61-54 of October 11, 1960; and Resolution 64-89 of December 18, 1964. State Transportation Board Resolution 83-02-A-04 of February 04, 1983; Resolution 83-05-A-20, dated April 15, 1983; and Resolution 83-11-A-41, dated July 15, 1983, established as a state route and state highway additional right of way for improvement of the Irvington Road Traffic Interchange. Resolution 90-12-A-89, dated December 21,1990, established a State Route Plan Corridor for the future highway; Resolution 2000-09-A-076, dated September 15,2000, established it as a Resolution 2012-08-A-033, dated August 17, 2012, state highway. established additional right of way as a controlled access state route for the above referenced project; which was established as a state highway by Resolution 2015-07-A-032, dated July 17, 2015; and by Resolution 2017-07-A-041, dated July 21, 2017.

RES. NO. 2017-11-A-068 PROJECT: 019 PM 061 H8467 / 019-A(220)S HIGHWAY: NOGALES - TUCSON SECTION: Ajo Way T. I. (Jct. SR 86) ROUTE NO.: Interstate Route 19 ENG. DIST.: Southcentral COUNTY: Pima

New right of way is now needed to accommodate design change and facilitate the imminent construction phase of the Ajo Way Traffic Interchange Project entailing realignment and widening improvements to enhance convenience and safety for the traveling public. Accordingly, it is necessary to establish and acquire the new right of way as a state route and state highway, and that access be controlled as necessary for this improvement project.

The new right of way to be established as a state route and state highway and acquired for this improvement, to include access control as necessary, is depicted in Appendix "A" and delineated on maps and plans on file in the office of the State Engineer, Infrastructure Delivery and Operations Division, Phoenix, Arizona, entitled: "Right of Way Plans of the NOGALES - TUCSON HIGHWAY, Ajo Way T.I. (Jct. SR 86), Project 019 PM 061 H8467 / 019-A(220)S".

In the interest of public safety, necessity and convenience, I recommend that the new right of way depicted in Appendix "A" be established as a state route and state highway, and that access is controlled.

I recommend the acquisition of the new right of way, pursuant to Arizona Revised Statutes Sections 28-7092 and 28-7094, as an estate in fee, or such other interest as is required, including advance, future and early acquisition, access rights, exchanges or donations, haul roads, material for construction, and various easements in any property necessary for or incidental to the improvements, as delineated on said maps and plans.

| RES. NO.    | 2017-11-A-068                  |
|-------------|--------------------------------|
| PROJECT:    | 019 PM 061 H8467 / 019-A(220)S |
| HIGHWAY:    | NOGALES - TUCSON               |
| SECTION:    | Ajo Way T.I. (Jct. SR 86)      |
| ROUTE NO.:  | Interstate Route 19            |
| ENG. DIST.: | Southcentral                   |
| COUNTY:     | Pima                           |

I further recommend the immediate establishment of existing county, town and city roadways into the state highway system as a controlled access state route and state highway which are necessary for or incidental to the improvement as delineated on said maps and plans, to be effective upon signing of this recommendation. This resolution is considered the conveying document for such existing county, town and city roadways and no further conveyance is legally required.

Pursuant to Arizona Revised Statutes Section 28-7046, I recommend the adoption of a resolution making this recommendation effective.

Respectfully submitted,

JOHN S. HALIKOWSKI, Director Arizona Department of Transportation ARIZONA DEPARTMENT OF TRANSPORTATION 205 South 17th Avenue R/W Titles Section, MD 612E Phoenix, AZ 85007-3212

November 17, 2017

RES. NO. 2017-11-A-068 PROJECT: 019 PM 061 H8467 / 019-A(220)S HIGHWAY: NOGALES - TUCSON SECTION: Ajo Way T. I. (Jct. SR 86) ROUTE NO.: Interstate Route 19 ENG. DIST.: Southcentral COUNTY: Pima

#### RESOLUTION OF ESTABLISHMENT

JOHN S. HALIKOWSKI, Director of the Arizona Department of Transportation, on November 17, 2017, presented and filed with the Arizona State Transportation Board his written report under Arizona Revised Statutes Section 28-7046, recommending the establishment and acquisition of new right of way as a state route and state highway for the improvement of Interstate Route 19, as set forth in the above referenced project.

New right of way is now needed to accommodate design change and facilitate the imminent construction phase of the Ajo Way Traffic Interchange Project entailing realignment and widening improvements to enhance convenience and safety for the traveling public. Accordingly, it is necessary to establish and acquire the new right of way as a state route and state highway, and that access be controlled as necessary for this improvement project.

The new right of way to be established as a state route and state highway and acquired for this improvement, to include access control as necessary, is depicted in Appendix "A" and delineated on maps and plans on file in the office of the State Engineer, Infrastructure Delivery and Operations Division, Phoenix, Arizona, entitled: "Right of Way Plans of the NOGALES - TUCSON HIGHWAY, Ajo Way T.I. (Jct. SR 86), Project 019 PM 061 H8467 / 019-A(220)S".

RES. NO. 2017-11-A-068 PROJECT: 019 PM 061 H8467 / 019-A(220)S HIGHWAY: NOGALES - TUCSON SECTION: Ajo Way T. I. (Jct. SR 86) ROUTE NO.: Interstate Route 19 ENG. DIST.: Southcentral COUNTY: Pima

WHEREAS establishment as a state route and state highway, and acquisition of the new right of way as an estate in fee, or such other interest as required, is necessary for this improvement, with authorization pursuant to Arizona Revised Statutes Sections 28-7092 and 28-7094 to include advance, future and early acquisition, access rights, exchanges or donations, haul roads, material for construction, and various easements in any property necessary for or incidental to the improvements, as delineated on said maps and plans; and

WHEREAS because of these premises, this Board finds public safety, necessity and convenience require the recommended establishment and acquisition of the new right of way as a state route and state highway needed for this improvement and that access to the highway be controlled as delineated on the maps and plans; and

WHEREAS the existing county, town or city roadways as delineated on said maps and plans are hereby established as a state route and state highway by this resolution action and that no further conveying document is required; therefore, be it

RESOLVED that the recommendation of the Director is adopted and made part of this resolution; be it further

RESOLVED that the right of way depicted in Appendix "A" is hereby designated a state route and state highway, to include any existing county, town or city roadways, and that ingress and egress to and from the highway and to and from abutting, adjacent, or other lands be denied, controlled or regulated as delineated on said maps and plans. Where no access is shown, none will be allowed to exist; be it further

RES. NO. 2017-11-A-068 PROJECT: 019 PM 061 H8467 / 019-A(220)S HIGHWAY: NOGALES - TUCSON SECTION: Ajo Way T. I. (Jct. SR 86) ROUTE NO.: Interstate Route 19 ENG. DIST.: Southcentral COUNTY: Pima

RESOLVED that the Director is hereby authorized to acquire by lawful means, pursuant to Arizona Revised Statutes Sections 28-7092 and 28-7094, an estate in fee, or such other interest as is required, to include advance, future and early acquisition, access rights, exchanges or donations, haul roads, material for construction, and various easements in any property necessary for or incidental to the improvements, as delineated on said maps and plans; be it further

RESOLVED that written notice be provided to the County Board of Supervisors in accordance with Arizona Revised Statute 28-7043, and to the affected governmental jurisdictions for whose local existing roadways are being immediately established as a state route and state highway herein; be it further

RESOLVED that the Director secure an appraisal of the property to be acquired, including access rights, and that necessary parties be compensated - with the exception of any existing county, town or city roadways being immediately established herein as a state route and state highway. Upon failure to acquire said lands by other lawful means, the Director is authorized to initiate condemnation proceedings.

RES. NO. 2017-11-A-068 PROJECT: 019 PM 061 H8467 / 019-A(220)S HIGHWAY: NOGALES - TUCSON SECTION: Ajo Way T. I. (Jct. SR 86) ROUTE NO.: Interstate Route 19 ENG. DIST.: Southcentral COUNTY: Pima

#### CERTIFICATION

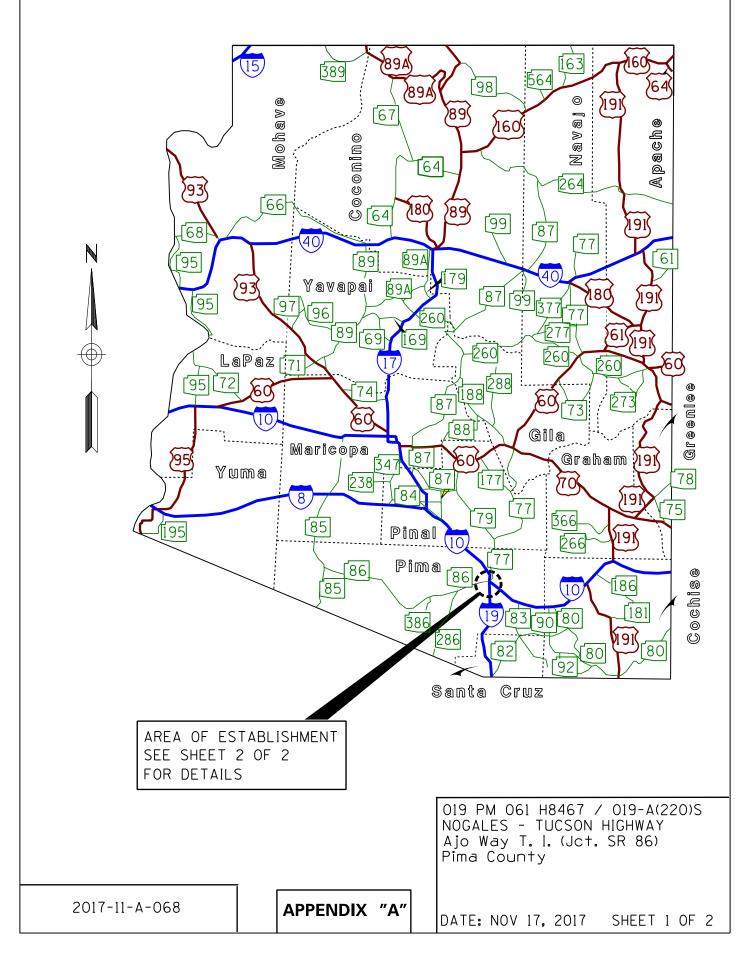
I, JOHN S. HALIKOWSKI, Director of the Arizona Department of Transportation, do hereby certify that the foregoing is a true and correct copy from the minutes of the Arizona State Transportation Board, made in official session on November 17, 2017.

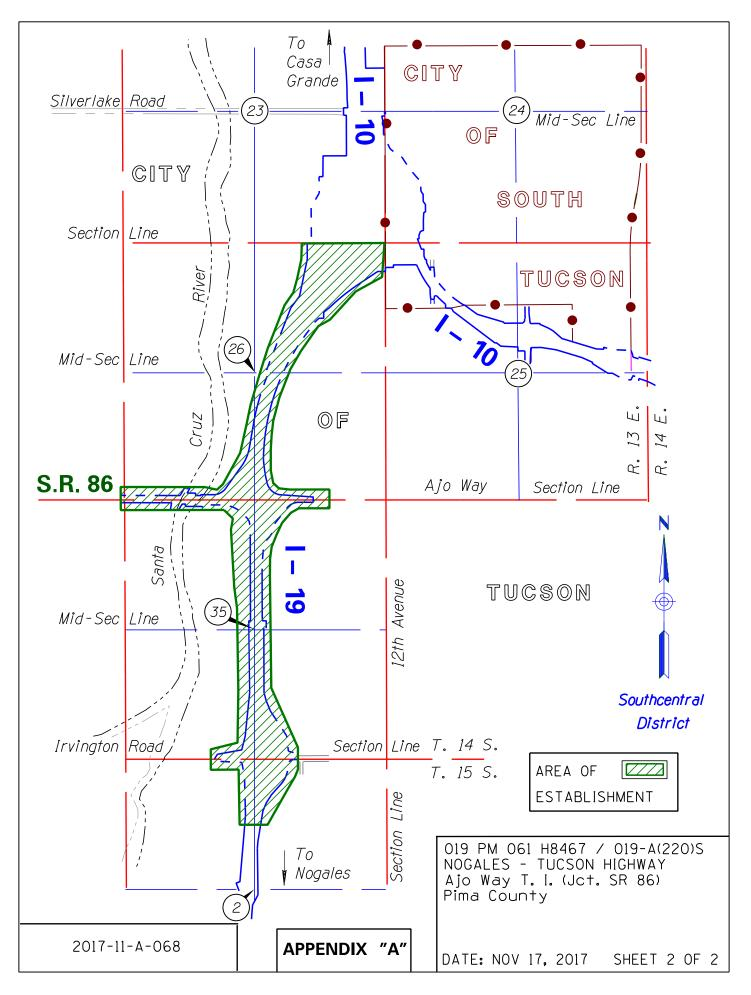
IN WITNESS WHEREOF I have hereunto set my hand and the official seal of the Arizona State Transportation Board on November 17, 2017.

JOHN S. HALIKOWSKI, Director Arizona Department of Transportation

**APPROVED** Assistant Attorney General Attorney for Department of Transportation

11/1/17





# PRIORITY PLANNING ADVISORY COMMITTEE (PPAC)

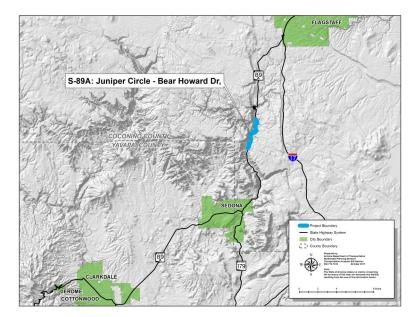
# Project Modifications – \*Items 11a through 11h

\*ITEM 11a:

| ROUTE NO:           | SR 89A @ MP 382.6   | Page | 99     |
|---------------------|---|------|--------|
| COUNTY:             | Coconino  |      |        |
| DISTRICT:           | Northcentral  |      |        |
| SCHEDULE:           | FY 2018   |      |        |
| SECTION:            | Juniper Circle - Bear Howard Dr.  |      |        |
| TYPE OF WORK:       | Design Pavement Preservation  |      |        |
| PROGRAM AMOUNT:     | \$ 109,000  |      |        |
| PROJECT MANAGER:    | Craig Regulski  |      |        |
| PROJECT:            | F004701D, ADOT TIP 8170   |      |        |
| REQUESTED ACTION:   | Increase the design project by \$164,000 to<br>\$273,000 in the Highway Construction Program.<br>Funds are available from the FY 2018 Minor<br>and Preventative Pavement Preservation Fund<br>#74818. Change the Beginning Milepost to<br>375.7. Change the project length to 10.9 miles.<br>Change the project name to "Sedona City Limits<br>- Bear Howard Dr." |      |        |
| NEW PROGRAM AMOUNT: |   | \$ 2 | 73.000 |

#### NEW PROGRAM AMOUNT:

\$ 273,000



# \*ITEM 11b:

| ROUTE NO:           | SR 303L @ MP 103.9   | Page   | 101 |
|---------------------|--|--------|-----|
| COUNTY:             | Maricopa   |        |     |
| DISTRICT:           | Central  |        |     |
| SCHEDULE:           | FY 2018  |        |     |
| SECTION:            | I-10 - Northern Ave  |        |     |
| TYPE OF WORK:       | Construct FMS  |        |     |
| ADVERTISEMENT DATE: | 12/15/2017   |        |     |
| PROGRAM AMOUNT:     | \$4,160,000  |        |     |
| PROJECT MANAGER:    | Mohammad Zaid  |        |     |
| PROJECT:            | H881301C, ADOT TIP 5306  |        |     |
| REQUESTED ACTION:   | Increase the construction by \$368,000 to<br>\$4,528,000 in the Highway Construction Pro-<br>gram. Funds are available from the FY 2018<br>MAG Regionwide Federal Aid Contingency<br>Fund #49818. Contingent upon approval at the<br>MAG Regional Council Management Committee<br>or the MAG Regional Council Meeting. |        |     |
|                     |  | ć 4 Er |     |

NEW PROGRAM AMOUNT:

\$ 4,528,000



PPAC

| *ITEM | 11c: |
|-------|------|
|-------|------|

| ROUTE NO:         | SR 303L @ MP 105.0   | Page | 102 |
|-------------------|--|------|-----|
| COUNTY:           | Maricopa   |      |     |
| DISTRICT:         | Central  |      |     |
| SCHEDULE:         | FY 2018  |      |     |
| SECTION:          | MC 85- Van Buren St  |      |     |
| TYPE OF WORK:     | Scoping (Public Involvement)   |      |     |
| PROGRAM AMOUNT:   | \$ 7,443,000   |      |     |
| PROJECT MANAGER:  | Tricia Brown   |      |     |
| PROJECT:          | H687001L, ADOT TIP 7804  |      |     |
| REQUESTED ACTION: | Increase the scoping by \$151,000 to \$7,594,000<br>in the Highway Construction Program. Funds<br>are available from the FY 2018 MAG Region-<br>wide - Preliminary Engineering (Management<br>Consultant, 30% Plans Design) Fund #42218.<br>Contingent upon approval at the MAG Regional<br>Council Management Committee or the MAG<br>Regional Council Meeting. |      |     |
|                   | Regional council meeting.  | Ċフロ  |     |

NEW PROGRAM AMOUNT:

\$ 7,594,000



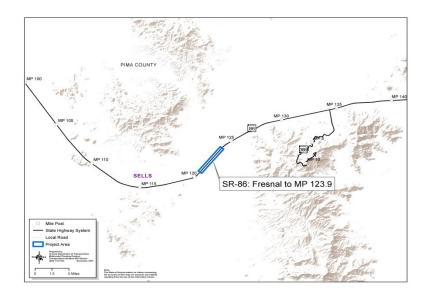
| *ITEM 1 | .1d: |
|---------|------|
|---------|------|

| 11d:               | ROUTE NO:         | SR 86 @ MP 120.2   | Page       | 104 |
|--------------------|-------------------|--|------------|-----|
|                    | COUNTY:           | Pima   |            |     |
|                    | DISTRICT:         | Southcentral   |            |     |
|                    | SCHEDULE:         | FY 2018  |            |     |
|                    | SECTION:          | Fresnal – MP 123.9   |            |     |
|                    | TYPE OF WORK:     | Widen Shoulders and Culvert Extensions   |            |     |
| PRO                | OGRAM AMOUNT:     | \$ 10,000,000  |            |     |
| PR                 | OJECT MANAGER:    | Bharat Kandel  |            |     |
|                    | PROJECT:          | H846901C, Item #20514, ADOT TIP 3473   |            |     |
| RE                 | QUESTED ACTION:   | Defer the project from FY 2018 to FY 2019 in<br>the Highway Construction Program. <b>Transfer</b><br><b>funds in the amount of \$10,000,000 to the fol-</b><br><b>lowing funding sources listed below.</b> Project<br>will be re-programmed in FY 2019. PAG TIP is<br>#47.06 |            |     |
| Transfer to the FY | 2018 PAG 2.6% Fu  | nd   | \$ -9,300, | 000 |
| Transfer to the FY | 2018 Statewide Co | ontingency Fund #72318.  | \$ -700,   | 000 |
|                    |                   |  | \$0        |     |

\_ \_ \_ . . . . . . .

# **NEW PROGRAM AMOUNT:**

\$0



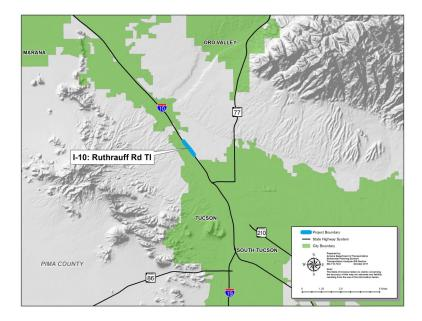
# \*ITEM 11e:

| 11e:          | ROUTE NO:               | I-19 @ MP 58.7  | Page              | 105  |
|---------------|-------------------------|---|-------------------|------|
|               | COUNTY:                 | Pinal   |                   |      |
|               | DISTRICT:               | Southcentral  |                   |      |
|               | SCHEDULE:               | FY 2018   |                   |      |
|               | SECTION:                | Ajo Way TI (Jct SR 86), Phase 2   |                   |      |
|               | TYPE OF WORK:           | Reconstruct TI  |                   |      |
|               | PROGRAM AMOUNT:         | \$ 30,000,000   |                   |      |
| BID           | ADVERTISEMENT DATE      | February 12, 2018   |                   |      |
|               | PROJECT MANAGER:        | Adrian Leon   |                   |      |
|               | PROJECT:                | F013201C, Item #10218, ADOT TIP 3758  |                   |      |
|               | REQUESTED ACTION:       | Increase the construction project by \$5,873,000 to \$35,873,000 in the Highway Construction Program. See the funding sources listed be-<br>low. PAG TIP is #47.06. | 0                 |      |
| Transfer from | m F013201C to the FY 20 | 018 STP Funds   | \$ -8,000,        | 000  |
| Replace with  | n FY 2019 STP Funds     |   | \$ 8,000,         | 000  |
| FY 2018 PAG   | 6 2.6% Funds            |   | \$ 5 <i>,</i> 873 | ,000 |
| NEV           | V PROGRAM AMOUNT:       |   | \$ 35,873,0       | 000  |



# \*ITEM 11f:

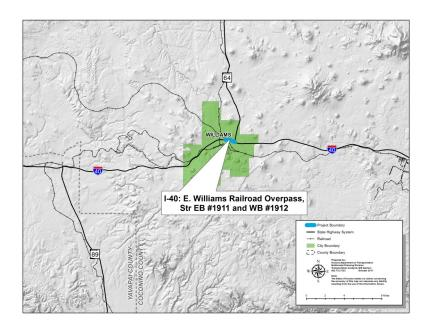
| 11f:          | ROUTE NO:             | I-10 @ MP 252.0  | Page        | 107    |
|---------------|-----------------------|--|-------------|--------|
|               | COUNTY:               | Pima   |             |        |
|               | DISTRICT:             | Southcentral   |             |        |
|               | SCHEDULE:             | FY 2018  |             |        |
|               | SECTION:              | Ruthrauff Rd TI  |             |        |
|               | TYPE OF WORK:         | Right of Way Acquisition   |             |        |
|               | PROGRAM AMOUNT:       | \$ 9,941,000   |             |        |
|               | PROJECT MANAGER:      | Adrian Leon  |             |        |
|               | PROJECT:              | H848002R, Item #11417, ADOT TIP 3462   |             |        |
|               | REQUESTED ACTION:     | Increase the right of way sub-phase by<br>\$15,450,00 to \$25,391,000 in the Highway Con-<br>struction Program. <b>Funds are available from</b><br><b>the following sources.</b> |             |        |
| FY 2018 State | wide Contingency Fund | #72318   | \$ 14,950,0 | 000    |
| FY 2018 PAG   | 2.6% Fund             |  | \$ 500,0    | 000    |
| NEW           | PROGRAM AMOUNT:       |  | \$ 25,39    | 91,000 |



| *ITEM | 11g: |
|-------|------|
|-------|------|

| ROUTE NO:         | I-40 @ MP 165.0   | Page | 109 |
|-------------------|---|------|-----|
| COUNTY:           | Coconino  | 0    |     |
| DISTRICT:         | Northcentral  |      |     |
| SCHEDULE:         | FY 2018   |      |     |
| SECTION:          | E. Williams Railroad Overpass, Str EB #1911 and WB #1912  |      |     |
| TYPE OF WORK:     | Construct Bridge Deck Rehabilitation  |      |     |
| PROGRAM AMOUNT:   | \$ 1,500,000  |      |     |
| PROJECT MANAGER:  | Tricia Brown  |      |     |
| PROJECT:          | H872701C, Item #24815, ADOT TIP 7050  |      |     |
| REQUESTED ACTION: | Delete the project for \$1,500,000 from the<br>Highway Construction Program. Transfer<br>funds to the FY 2018 Statewide Contingency<br>Fund #72318. |      |     |
|                   |   |      | ćΟ  |

**NEW PROGRAM AMOUNT:** 



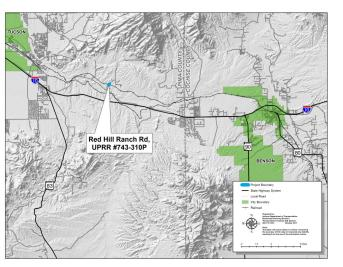
# \*ITEM 11h:

| 11h: ROUTE NO                     | I-40 @ MP 162.3   | Page       | 110    |
|-----------------------------------|---|------------|--------|
| COUNTY                            | Coconino  |            |        |
| DISTRICT                          | Northcentral  |            |        |
| SCHEDULE                          | FY 2018   |            |        |
| SECTION                           | Cataract Lake Road - Parks TI   |            |        |
| TYPE OF WORK                      | RR AC, Bridge Deck Rehabilitation   |            |        |
| PROGRAM AMOUNT                    | \$ 31,300,000   |            |        |
| PROJECT MANAGER                   | Tricia Brown  |            |        |
| PROJECT                           | H869401C, Item #20915, ADOT TIP 7049  |            |        |
| REQUESTED ACTION                  | Increase the construction project by<br>\$17,500,000 to \$48,800,000 in the Highway<br>Construction Program. See funding sources are<br>listed below. |            |        |
| FY 2018 Statewide Contingency Fur | d #72318  | \$ 16,000, | 000    |
| FY 2018 Statewide Contingency Fur | d #72318 (from H872701C)  | \$ 1,500,0 | 000    |
| NEW PROGRAM AMOUNT                |   | \$ 48,80   | 00,000 |



# New Projects - \*Items 11i through 11m

| *ITEM 11i: | COUNTY:             | Statewide   | Page | 111    |
|------------|---------------------|---|------|--------|
|            | DISTRICT:           | Statewide   |      |        |
|            | SCHEDULE:           | New Project Request   |      |        |
|            | SECTION:            | Statewide Road Safety Assessment, FY 2018   |      |        |
|            | TYPE OF WORK:       | Safety Assessment   |      |        |
|            | PROGRAM AMOUNT:     | New Project   |      |        |
|            | PROJECT MANAGER:    | Bahram Dariush  |      |        |
|            | PROJECT:            | F017801X, ADOT TIP 9301   |      |        |
|            | REQUESTED ACTION:   | Establish the project for \$370,000 in the High-<br>way Construction Program. Funds are available<br>from the FY 2018 Modernization of Projects<br>Fund #70118. |      |        |
|            | NEW PROGRAM AMOUNT: |   | \$ 3 | 70,000 |
|            |                     |   | _    |        |
| *ITEM 11j: |                     | Pima  | Page | 113    |
|            | DISTRICT:           | Southcentral  |      |        |
|            | SCHEDULE:           | New Project Request   |      |        |
|            | SECTION:            | Red Hill Ranch Rd, UPRR #741-310P   |      |        |
|            | TYPE OF WORK:       | Railroad Signal Upgrade   |      |        |
|            | PROGRAM AMOUNT:     | New Project   |      |        |
|            | PROJECT MANAGER:    | Jorge Vasquez   |      |        |
|            | PROJECT:            | T004701D, ADOT TIP 5078   |      |        |
|            | REQUESTED ACTION:   | Establish the project for \$35,000 in the Highway<br>Construction Program. Funds are available<br>from the FY 2018 Railway Highway Crossing<br>Fund #72618.     |      |        |
|            | NEW PROGRAM AMOUNT: |   | \$ 3 | 35,000 |
|            |                     |   |      |        |

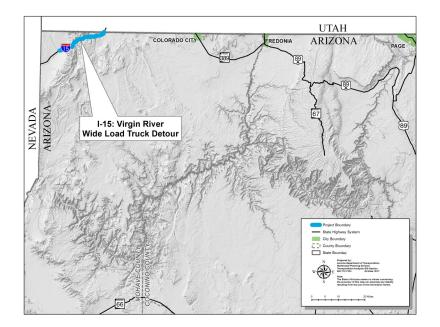


# \*ITEM 11k:

| ROUTE NO:         | I-15 @ MP 9.0   | Page | 114    |
|-------------------|---|------|--------|
| COUNTY:           | Mohave  |      |        |
| DISTRICT:         | Northcentral  |      |        |
| SCHEDULE:         | New Project Request   |      |        |
| SECTION:          | Virgin River Wide Load Truck Detour   |      |        |
| TYPE OF WORK:     | CE for Wide Load Detour Sign Installation   |      |        |
| PROGRAM AMOUNT:   | New Project   |      |        |
| PROJECT MANAGER:  | Vivian Li   |      |        |
| PROJECT:          | H887501D, ADOT TIP 9028   |      |        |
| REQUESTED ACTION: | Establish the project for \$37,000 in the Highway<br>Construction Program. Funds are available<br>from the FY 2018 Environmental Support Ser-<br>vices Fund #77718. |      |        |
|                   |   | ć    | 27 000 |

# NEW PROGRAM AMOUNT:

\$ 37,000



# \*ITEM 111:.

| COUNTY:           | Mohave   | Page | 115    |
|-------------------|--|------|--------|
| DISTRICT:         | Northwest  |      |        |
| SCHEDULE:         | New Project Request  |      |        |
| SECTION:          | Lake Havasu State Park Main Road   |      |        |
| TYPE OF WORK:     | Reconstruction   |      |        |
| PROGRAM AMOUNT:   | New Project  |      |        |
| PROJECT MANAGER:  | Adrian Leon  |      |        |
| PROJECT:          | M693601C, ADOT TIP 9086  |      |        |
| JPA:              | 16-06009 with the Arizona State Parks  |      |        |
| REQUESTED ACTION: | Establish the construction project for \$946,000<br>in the Highway Construction Program. Funds<br>are available from the FY 2018 State Parks<br>Fund #78418. |      |        |
|                   |  | ¢α   | 46 000 |

#### NEW PROGRAM AMOUNT:

\$ 946,000



#### \*ITEM 11m:

| COUNTY:           | Mohave   | Page | 116    |
|-------------------|--|------|--------|
| DISTRICT:         | Northwest  |      |        |
| SCHEDULE:         | New Project Request  |      |        |
| SECTION:          | Lake Havasu State Park Entrance Road   |      |        |
| TYPE OF WORK:     | Construct Roadway  |      |        |
| PROGRAM AMOUNT:   | New Project  |      |        |
| PROJECT MANAGER:  | Adrian Leon  |      |        |
| PROJECT:          | M694801C, ADOT TIP 9292  |      |        |
| JPA:              | 16-06009 with the Arizona State Parks  |      |        |
| REQUESTED ACTION: | Establish the construction project for \$126,000<br>in the Highway Construction Program. Funds<br>are available from the FY 2018 State Parks<br>Fund #74818. |      |        |
|                   |  | \$1  | 26.000 |

# **NEW PROGRAM AMOUNT:**

\$ 126,000



#### \*ITEM 11n:

| ROUTE NO:           | I-10 @ MP 269.0  | Page     | 117    |
|---------------------|--|----------|--------|
|                     | -  | rage     | 11/    |
| COUNTY:             | Pima   |          |        |
| DISTRICT:           | Southcentral   |          |        |
| SCHEDULE:           | New Project Request  |          |        |
| SECTION:            | Wilmot Rd, Kolb Rd, Rita Rd, and Vail Rd TI  |          |        |
| TYPE OF WORK:       | TI Signals   |          |        |
| PROGRAM AMOUNT:     | New Project  |          |        |
| PROJECT MANAGER:    | Thomas O'Reilly  |          |        |
| PROJECT:            | H8896021U, ADOT TIP 5688   |          |        |
| REQUESTED ACTION:   | Establish the utility sub-phase for \$77,000 in<br>the Highway Construction Program. Funds are<br>available from the FY 2018 Statewide Contin-<br>gency Fund #72318. |          |        |
| DDOCDANA ANAOLINIT. |  | <u>ب</u> | 77 000 |

#### NEW PROGRAM AMOUNT:

\$ 77,000



| PRB Item #:  | 03                   | I<br>2. Phone Tel            | IZONA DEPA<br>NTERMODAL<br>WEB PRB R<br>1. PRB ME<br>econference?N<br>econference?N | EQUES  | SPORTA<br>T FORM<br>ATE:10/0<br>At Phone | ATION DIV<br>I (version<br>3/2017<br>#:       | <b>VISION</b><br>3.0) | us PRB Actions for  | this project                               |
|--|----------------------|------------------------------|---|--|--|---|-----------------------|---|--|
| GENERAL INI  |                      |                              |   |  |  |   |                       |   |  |
| <u>3. Form Date:</u><br>10/06/2017<br><u>5. Form Created</u><br>Craig Regulski | C                    | raig Regulski                | ger / Presenter  <br>DE PROJECT M   |  |  | 205 S.  | , ,                   | 769-5585<br>ue, MD 614E   |  |
| PROJECT INF<br><u>6. Project Locati</u><br>JUNIPER CIRCL                       | on / Name:           |                              |   |  |  | e of Work:<br>N PAVEME                        | NT PRESE              | RVATION   |  |
|  | District:<br>agstaff | <u>10. Route:</u><br>89A     | <u>11. County:</u><br>Coconino  | <u>12. Be</u><br>382.6                         | <u>q MP:</u>                             | <u>13. TRAC:</u><br>F004701D<br>(Tracs# not i | )                     | <u>14. Len (mi.):</u><br>4.00   | <u><b>15. Fed ID #:</b></u><br>A89-B(221)T |
| 18. Current Appr<br>Program Budget<br>10                                       | t (in \$000):        |                              |   | <b>) Progra</b> r<br>t (in <b>\$000</b><br>164 |  | -   |                       | 18b. Total Program<br>After Request (in \$<br>273   | <u>\$000):</u>                             |
| 19. Ci   | urrently App         |                              | Funding List:   | 164  |  |   | -                     | hange Request Fur   | nding List:                                |
| <u>Amount (in \$000</u><br><u>Comments:</u>                                    | <u>)):</u> 109       | Fund Ite<br>Details:<br>FY:0 | <u>m #:</u> 74816   |  | <u>Commer</u>                            | ( <u>in \$000):</u><br>n <u>ts:</u>           | 164                   | Fund Item #:<br>Details:<br>FY:2018-MINOF<br>PREVENTATIVI<br>PRESERVATIO<br>Preventative Pa<br>Preservation | E PAVEMENT<br>N-Minor &                    |
| 21. Current Fis  | cal Year:            | APPROVED                     | SCHEDULE  |  |  | quest Fiscal                                  | Year to:              | / NEW PROJECT S   | CHEDULE                                    |
| 22. Current Bio<br>23. Current Bio   |                      | Date:                        |   |  |  | quest Bid P<br>quest Bid A                    |                       |   |  |
| ADDITIONAL D   |                      |                              |   |  |  |   |                       | <u>.</u>  |  |
|  | -                    | la. Scope Cha                | nged?Yes  |  |  | <u>2</u> 4c. W                                | ork Type (            | Changed?No  |  |
|  | oject Name           | Location Cha                 | nged?Yes  |  |  |   |                       | nt Stage?N/A  |  |
| Have   |                      | MENTAL Clear                 | ance?NO   |  |  |   |                       | S Memo?NO   |  |
|  |                      | e U&RR Clear                 |   |  |  |   |                       | Approval?NO   |  |
|  |                      | ave R/W Clear                |   |  |  | Have CUST                                     | OMIZED S              | chedule?NO  |  |
|  | Scoping Do           | cument Comp                  | leted?NO  |  |  |   |                       |   |  |

# 25. DESCRIPTION OF REQUEST:

Change Scope Increase Budget Change Project Name 26. JUSTIFICATION:

#### 26. JUSTIFICATION:

Project was established as a pavement preservation project.

A field review with ADOT Pavement Management and the Northcentral District determined that the beginning milepost should be adjusted from 382.6 to 375.70, extending the project length to 10.9 miles. State Route 89A north of Sedona has experienced rapid degradation due to significant winter weather in recent years. This project will now be designed as a pavement rehabilitation project instead of as a spot repair project. Request project name be changed to "Sedona City Limits - Bear Howard Dr." Construction will be funded from the FY19 Minor & Preventative Pavement Preservation Program.

Staff - \$147K ICAP - \$17K <u>27. CONCERNS OF THE PROJECT TEAM REGARDING THE REQUEST:</u>

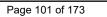
#### 28. OTHER ALTERNATIVES:

# REQUESTED ACTIONS: APPROVED/RECOMMENDED ACTIONS: Change in Project Name/Location. Item(s) Approved. Subject to PPAC Approval.

Change in Project Name/Location. Change in Scope. Request to be in PPAC Agenda for 11/1/2017 . Change in Budget.

| INTERMO<br>WEB PF  | DAL TRANS<br>RB REQUES<br>B MEETING D<br>ce?No | IT OF TRANSPO<br>SPORTATION DI<br>ST FORM (versio<br>ATE:10/03/2017<br>At Phone #:<br><u>Click here to view</u> | IVISION<br>on 3.0)            | RB Actions for                              | <u>this project</u>                          |
|--|--|---|-------------------------------|---|--|
| GENERAL INFORMATION  |  |   |                               |   |  |
| 3. Form Date:<br>10/06/20174. Project Manager / Prese10/06/2017Mohammad Zaid5. Form Created By:<br>Mohammad Zaid4984 URBAN PROJECT MARK  |  |   | (602) 712-<br>W Jackson St, , | 8467  |  |
| PROJECT INFORMATION<br>6. Project Location / Name:<br>I-10 - Northern Ave  |  | <u>7. Type of Work:</u><br>CONSTRUCT FM   | IS                            |   |  |
| 8. CPS Id:9. District:10. Route:11. CounGH1NPhoenix303LMaricopa  |  | g MP: 13. TRA<br>H88130 <sup>-</sup><br>(Tracs# no  | 1C 6                          | <b>4. Len (mi.):</b><br>.3                  | <u>15. Fed ID #:</u><br>CMAQ-303-A(22<br>2)T |
| PROJECT REQUEST SUMMARY  |  |   |                               |   |  |
| 16. Original Program Budget (in \$000):  | <u>17. Ori</u>                                 | ginal Program Item  | # (Current 5 Yr               | Program):                                   | 5306   |
|  | n. (+/-) Program<br>Anguest (in \$000<br>368   | <u>):</u>   |                               | Total Program<br>r Request (in \$<br>4,528  | 6000):                                       |
| 19. Currently Approved Budget Funding L  | .ist:  | 19a. New  | / Budget Chang                |   |  |
| ······································   |  |   |                               |   |  |
| Amount (in \$000):         4,160         Fund Item #:         409           Comments:         Details:         FY:2018-I-10 - NOR  | THERN  | Amount (in \$000):<br>Comments:   | D                             | <mark>und Item #:</mark><br>Details:<br>Y:0 | 49818  |
| AVE-Construct FMS<br>I certify that I have verified AND rec<br>20. JPA #s:   |  | val for ALL of the  | new Funding S                 | Sources listed                              | d above.                                     |
| CURRENTLY APPROVED SCHEDULE  | E  |   | EREQUEST / NE                 | W PROJECT S                                 | CHEDULE                                      |
| 21. Current Fiscal Year:1822. Current Bid Pkg Ready Date:11/27/2017  |  | 21a. Request Fisc   |                               |   |  |
| 22. Current Bid Pkg Ready Date:         11/27/2017           23. Current Bid Adv Date:         12/15/2017  |  | 22a. Request Bid<br>23a. Request Bid  |                               | <u>to:</u>                                  |  |
|  |  |   | Bate to.                      |   |  |
| ADDITIONAL DETAILS<br>24a. Scope Changed?Yes   |  | 240   | Nork Type Chan                | aed?No                                      |  |
| 24b. Project Name/Location Changed?No  |  |   | is the current St             |   |  |
| Have ENVIRONMENTAL Clearance?NO  |  |   | MATERIALS Me                  |   |  |
| Have U&RR Clearance?NO   |  |   | Have C&S Appro                |   |  |
| Have R/W Clearance?NO  |  | Have CUS  | TOMIZED Sched                 | lule?NO                                     |  |
| Scoping Document Completed?NO<br>25. DESCRIPTION OF REQUEST:<br>Increase Scope<br>Increase Budget<br>26. JUSTIFICATION:<br>The proposed scope will replace the existing traffic sign<br>thermal cameras. The new detection system will be in<br>detection system will enable ADOT to collect data reg<br>notification to the ADOT Traffic Operation Center of a<br>ICAP is included in this request. | nstalled on AD<br>arding wrong-                | OT owned and oper<br>way drivers on this s  | rated traffic signa           | ls. The new sig                             |  |
| REQUESTED ACTIONS:   | APPROVE  | D/RECOMMEN  | DED ACTIONS                   |   |  |
| Change in Scope.<br>Request to be in PPAC Agenda for 11/1/2017 .   | Item(s) Appr                                   | oved. Subject to PF   | PAC Approval.                 | PRB   | APPROVED                                     |

Change in Scope. Request to be in PPAC Agenda for 11/1/2017 . Change in Budget.



| PRB Item #: 03   |   | INTE<br>WE<br>2. Phone Telecon<br>Video Telecon                      | RMODAL<br>B PRB R<br>1. PRB ME<br>ference?N | EQUEST FO  | hone #:   | VISION<br>n 3.0)  | N<br>Dus PRB Actions for   | <u>this project</u>                   |
|--|---|--|---|--|---|-------------------|--|---------------------------------------|
| GENERAL INFO<br><u>3. Form Date:</u><br>10/25/2017<br><u>5. Form Created By</u><br>Tricia Brown                                  | <u>4. P</u><br>Tric                         | <b>N<br/>roject Manager /</b><br>ia Brown                            | Presenter .                                 | Information:   | 205 S   | (602<br>17th Ave, | 2) 712-7046<br>, 614E  |                                       |
| PROJECT INFO         6. Project Location         MC 85 - VAN BURE         8. CPS Id:       9. Di         MZ1H       Phoe         | <u>/ Name:</u><br>N ST<br><u>strict:</u>    | 10. Route: <u>11.</u>  | <u>County:</u><br>ricopa                    |  | Type of Work:<br>oping (Public In<br><u>13. TRAC</u><br>H687001 | :S #:             | )<br><u>14. Len (mi.):</u><br>4.0  | <u>15. Fed ID #:</u><br>NH 303-A(ASO) |
| PROJECT REQL<br><u>16. Original Progra</u><br><u>18. Current Approv</u><br><u>Program Budget (in</u><br>7,443<br><b>19. Curr</b> | m Budget (<br><u>ed</u><br><u>1 \$000):</u> |  | <u>Reques</u>                               | <u>17. Original</u><br><u>) Program But</u><br><u>t (in \$000):</u><br>151 | dget_   |                   | t 5 Yr Program):<br><u>18b. Total Program</u><br><u>After Request (in 9</u><br>7,594<br>Change Request Fur | 5 <b>000):</b><br>4                   |
| Amount (in \$000):<br>Comments:<br>Amount (in \$000):<br>Comments:   | 3,913<br>1,794                              | Fund Item #:<br>Details:<br>FY:0<br>Fund Item #:<br>Details:         | 42208                                       |  | ount (in \$000):<br>Iments:                                     | 151               | Fund Item #:<br>Details:<br>FY:2018-MAG<br>REGIONWIDE-<br>Engineering (Ma<br>Consultants, 30               | 42218<br>Preliminary<br>anagement     |
| Amount (in \$000):<br>Comments:  | 445   | FY:0<br>Fund Item #:<br>Details:<br>FY:0                             | 42215                                       |  |   |                   | Design)  | /0110013                              |
| Amount (in \$000):<br>Comments:<br>Amount (in \$000):<br>Comments:   | 387<br>904                                  | Fund Item #:<br>Details:<br>FY:0<br>Fund Item #:<br>Details:<br>FY:0 | 42216<br>49917                              |  |   |                   |  |                                       |

#### 20. JPA #s:

| CURRENTLY APPROVED SCHEDULE           | <b>CHANGE REQUEST / NEW PROJECT SCHEDULE</b> |
|---------------------------------------|--|
| 21. Current Fiscal Year:              | 21a. Request Fiscal Year to:                 |
| 22. Current Bid Pkg Ready Date:       | 22a. Request Bid Pkg Ready Date to:          |
| 23. Current Bid Adv Date:             | 23a. Request Bid Adv Date to:                |
| ADDITIONAL DETAILS                    |  |
| 24a. Scope Changed?No                 | 24c. Work Type Changed?No                    |
| 24b. Project Name/Location Changed?No | 24d. What is the current Stage? Pre Stage II |

| b. Project Name/Location Changed?No |
|-------------------------------------|
| Have ENVIRONMENTAL Clearance?NO     |
| Have U&RR Clearance?NO              |
| Have R/W Clearance?NO               |
| Scoping Document Completed?NO       |

24d. What is the current Stage? Pre Stage II Have MATERIALS Memo?NO Have C&S Approval?NO

Have CUSTOMIZED Schedule? YES

#### **25. DESCRIPTION OF REQUEST:**

Increase budget.

#### **26. JUSTIFICATION:**

There have been previous public information meetings to explain the project and to gather public comments for development of build alternatives. Three build alternatives have been developed and evaluated. These build alternatives will be shared at a public information meeting and additional public comments will be collected. Next a public hearing will be held to share the recommended alternative and collect public comments. Additions to scope are to provide an on-call consultant to update and maintain the project website, coordinate one public information meeting and one public hearing. The funding source is identified in the MAG TIP as DOT18-414.

Consultant: \$125K Staff: \$12K ICAP: \$ 14K 27. CONCERNS OF THE PROJECT TEAM REGARDING THE REQUEST:

#### 28. OTHER ALTERNATIVES:

| REQUESTED ACTIONS:  | APPROVED/RECOMMENDED ACTIONS:               |              |
|---|---|--------------|
| Request to be in PPAC Agenda for 11/1/2017 .<br>Change in Budget. | Item(s) Approved. Subject to PPAC Approval. | PRB APPROVED |

| GENERAL INFORMATION   |
|---|
| 3. Form Date:4. Project Manager / Presenter Information:11/03/2017Bharat Kandel(602) 712-8736   |
| 5. Form Created By:4984 URBAN PROJECT MANAGEMENT205 S 17th Ave, , EM01Bharat Kandel   |
| PROJECT INFORMATION         6. Project Location / Name:         FRESNAL - MP 123.9         The second s |
| 8. CPS Id:<br>GX1M         9. District:<br>Tucson         10. Route:<br>86         11. County:<br>Pima         12. Beg MP:<br>120.2         13. TRACS #:<br>H846901C         14. Len (mi.):<br>3.3         15. Fed ID #:<br>086-A(217)T   |
| PROJECT REQUEST SUMMARY   |
| 16. Original Program Budget (in \$000):       17. Original Program Item # (Current 5 Yr Program):       20514   |
| 18. Current Approved18a. (+/-) Program Budget18b. Total Program BudgetProgram Budget (in \$000):Request (in \$000):After Request (in \$000):10,000-10,0000  |
| 19. Currently Approved Budget Funding List: 19a. New / Budget Change Request Funding List:  |
| Amount (in \$000):9,300Fund Item #:20514Amount (in \$000):-9,300Fund Item #:OTHR18Details:Details:FY:2018-FRESNAL - MPPAG 2.6EY:0EY:0EY:0NURBAN CORRIDOR<br>RECONSTRUCTIONFY:2018-FRESNAL - MPPAG 2.6EY:0EY:0EY:0123.9-Widen Shoulders &<br>Culvert ExtensionsCulvert ExtensionsAmount (in \$000):-700Fund Item #:72318Amount (in \$000):700Fund Item #:10418STPEY:2018-CONTINGENCY-Progr<br>am Cost Adjustments  |
| URBAN CORRIDORFY:2018-FRESNAL - MPRECONSTRUCTION123.9-Widen Shoulders &   |
| Culvert Extensions  |
| CURRENTLY APPROVED SCHEDULECHANGE REQUEST / NEW PROJECT SCHEDULE21. Current Fiscal Year:1821a. Request Fiscal Year to:1922. Current Bid Pkg Ready Date:12/12/201722a. Request Bid Pkg Ready Date to:1923. Current Bid Adv Date:01/12/201823a. Request Bid Adv Date to:19  |
| ADDITIONAL DETAILS  |
| 24a. Scope Changed?No         24c. Work Type Changed?No           24b. Project Name/Location Changed?No         24d. What is the current Stage?Post Stage IV  |
| Have ENVIRONMENTAL Clearance?         YES         Have MATERIALS Memo?         YES           Have U&RR Clearance?         Have C&S Approval?         NO   |
| Have R/W Clearance?NO Have CUSTOMIZED Schedule?YES  |
| Scoping Document Completed? <sup>YES</sup> 25. DESCRIPTION OF REQUEST:         Defer the construction project to FY19         26. JUSTIFICATION:         The Pima Association of Governments (PAG) has deferred the project to FY19 in the September Rebalancing.         PAG TIP is 47.06  |
| REQUESTED ACTIONS: APPROVED/RECOMMENDED ACTIONS:  |
| Delete Project.<br>Request to be in PPAC Agenda for 11/6/2017 .   |

Page 104 of 173

| PRB Item #: 02  | INTERMODAL TRANSPORTATION DIVISION WEB PRB REQUEST FORM (version 3.0) 1. PRB MEETING DATE:11/02/2017 2. Phone Teleconference?No At Phone #: Video Teleconference?No Click here to view all previous PRB Actions for this project |  |   |  |
|---|--|--|---|--|
| GENERAL INFORMA   |  |  |   |  |
| <u>3. Form Date:</u><br>11/03/2017<br><u>5. Form Created By:</u><br>Adrian Leon                           | 4. Project Manager / Presenter<br>Adrian Leon<br>4983 STATEWIDE PROJECT N  |  | (602) 712-4642<br>17th Ave, 295, 614E                             |  |
| PROJECT INFORMA<br><u>6. Project Location / Nam</u><br>AJO WAY TI (JCT SR 86)                             | ne:  | <u>7. Type of Work:</u><br>RECONSTRUCT   | ТІ  |  |
| 8. CPS Id: 9. District:<br>SU1M Tucson  | 10. Route: <u>11. County:</u><br>19 Pima   | 12. Beg MP:         13. TRAC           58.7         F013201           (Tracs# no | C 3.6   | <u>15. Fed ID #:</u><br>STP<br>019-A(220)S |
| PROJECT REQUEST   | SUMMARY  |  |   |  |
| 16. Original Program Bug  | <u>dget (in \$000):</u>  | 17. Original Program Item  | # (Current 5 Yr Program):   | 10218                                      |
| <u>18. Current Approved</u><br>Program Budget (in \$000<br>30,000   |  | /-) Program Budget<br>st (in \$000):<br>5,873                                    | <u>18b. Total Progra</u><br><u>After Request (in</u><br>35,8      | <u>\$000):</u>                             |
| 19. Currently   | Approved Budget Funding List:  | 19a. New   | / Budget Change Request Fu  | nding List:                                |
| <u>Amount (in \$000):</u> 10,0<br><u>Comments:</u><br>STP FUNDING, FY18<br><u>Amount (in \$000):</u> 20,0 | Details:<br>FY:0   | Comments:<br>STP FUNDS, FY18   | -8,000 Fund Item #:<br>Details:<br>FY:2018-CONT<br>am Cost Adjust | 72318<br>INGENCY-Progr<br>ments            |
| Comments:<br>STP FUNDING, FY19  | Details:<br>FY:0   | Amount (in \$000):<br>Comments:<br>PAG 2.6 FUNDS                                 | 5,873 Fund Item #:<br>Details:<br>FY:0                            | OTHR18                                     |
|   |  | Amount (in \$000):<br>Comments:<br>STP FUNDS FY19                                | 8,000 Fund Item #:<br>Details:<br>FY:0                            | 10218.                                     |
|   |  |  |   |  |

# 20. JPA #s:

| CURRENTLY APPROVED SCHEDULE                 | CHANGE REQUEST / NEW PROJECT SCHEDULE         |
|---|---|
| 21. Current Fiscal Year: 18                 | 21a. Request Fiscal Year to:                  |
| 22. Current Bid Pkg Ready Date: 01/08/2018  | 22a. Request Bid Pkg Ready Date to:           |
| <b>23. Current Bid Adv Date:</b> 02/12/2018 | 23a. Request Bid Adv Date to:                 |
| ADDITIONAL DETAILS                          |   |
| ADDITIONAL DETAILS                          |   |
| 24a. Scope Changed?No                       | 24c. Work Type Changed?No                     |
| 24b. Project Name/Location Changed?No       | 24d. What is the current Stage? Post Stage IV |
| Have ENVIRONMENTAL Clearance?NO             | Have MATERIALS Memo?NO                        |
| Have U&RR Clearance?NO                      | Have C&S Approval?NO                          |
| Have R/W Clearance?NO                       | Have CUSTOMIZED Schedule?YES                  |
| Scoping Document Completed?NO               |   |
|   |   |

25. DESCRIPTION OF REQUEST: Increase Budget.

#### 26. JUSTIFICATION:

PAG took the following actions on this project in September to rebalance it's program:

FY18: Reduced STP Funds by \$8,000K and added \$5,873K in PAG 2.6 Funds. FY19: Added \$8,000K in STP Funds.

## PAG TIP is 41.01

#### 27. CONCERNS OF THE PROJECT TEAM REGARDING THE REQUEST:

#### 28. OTHER ALTERNATIVES:

| REQUESTED ACTIONS:  | APPROVED/RECOMMENDED ACTIONS:               |              |  |
|---|---|--------------|--|
| Request to be in PPAC Agenda for 11/6/2017 .<br>Change in Budget. | Item(s) Approved. Subject to PPAC Approval. | PRB APPROVED |  |

|   | WE   | B PRB REQUE         | NSPORTATION DIV<br>EST FORM (versior<br>DATE:10/17/2017                      |                      |   |   |
|---|--|---------------------|--|----------------------|---|---|
|   | 2. Phone Telecon   | ference?No          | At Phone #:  |                      |   |   |
| ADOT  | Video Teleconference?No         Click here to view all previous PRB Actions for this |                     |  | this project         |   |   |
| GENERAL INFORMA   | TION   |                     |  |                      |   |   |
| <b>3. Form Date:</b><br>11/01/2017<br><b>5. Form Created By:</b><br>Adrian Leon   | 4. Project Manager / F<br>Adrian Leon<br>4983 STATEWIDE PR                           |                     |  | (602)<br>V Jackson S | 712-4642<br>St, , EM01  |   |
| PROJECT INFORMAT  | -  |                     | <u>7. Type of Work:</u><br>ROW ACQUISITIC                                    | DN                   |   |   |
| 8. CPS Id: 9. District:<br>VH1L Tucson  | <u>10. Route:</u> <u>11</u><br>10 Pim  |                     | Beg MP:         13. TRAC           0         H848002I           (Tracs# not) | R                    | <b>14. Len (mi.):</b><br>1.1  | <u>15. Fed ID #:</u><br>NH<br>010-D(213)A |
| PROJECT REQUEST   |  |                     |  |                      |   |   |
| 16. Original Program Budget (in \$000):         17. Ori           18. Current Approved         18a. (+/-) Program           Program Budget (in \$000):         Request (in \$000)           9,941         15,4: |  | ram Budget_<br>00): | ): After Request (in \$000):   |                      | <u>m Budget_</u><br>\$000):   |   |
| 19. Currently A   | opproved Budget Func   | ling List:          | 19a. New /   | Budget Cl            | hange Request Fu  | nding List:                               |
| Amount (in \$000): 4,009<br>Comments:<br>PAG 2.6pct   | 9 <u>Fund Item #:</u><br><u>Details:</u><br>FY:0                                     | 11418               | Amount (in \$000):<br>Comments:<br>PAG 2.6pct                                | 500                  | <mark>Fund Item #:</mark><br>Details:<br>FY:0                           | OTHR18                                    |
| Amount (in \$000): 5,93;<br>Comments:<br>STP FUNDS.   | 2 Fund Item #:<br>Details:<br>FY:0   | 11417.              | Amount (in \$000):<br>Comments:  | 14,950               | <mark>Fund Item #:</mark><br>Details:<br>FY:2018-CONT<br>am Cost Adjust | 72318<br>INGENCY-Progr                    |

| CURRENTLY APPROVED SCHEDULE           | CHANGE REQUEST / NEW PROJECT SCHEDULE    |
|---------------------------------------|--|
| 21. Current Fiscal Year:              | 21a. Request Fiscal Year to:             |
| 22. Current Bid Pkg Ready Date:       | 22a. Request Bid Pkg Ready Date to:      |
| 23. Current Bid Adv Date:             | 23a. Request Bid Adv Date to:            |
| ADDITIONAL DETAILS                    |  |
| 24a. Scope Changed?No                 | 24c. Work Type Changed?No                |
| 24b. Project Name/Location Changed?No | 24d. What is the current Stage? Stage II |
| Have ENVIRONMENTAL Clearance? YES     | Have MATERIALS Memo?YES                  |
| Have U&RR Clearance?NO                | Have C&S Approval?NO                     |
| Have R/W Clearance?NO                 | Have CUSTOMIZED Schedule?NO              |
| Scoping Document Completed?YES        |  |

# **25. DESCRIPTION OF REQUEST:** Establish ROW acquisition project.

#### 26. JUSTIFICATION:

This funds the anticipated Right Of Way acquisitions in FY18.

Acquisition \$22,816K ICAP \$2,575K

PAG TIP #2018.010 Approved 9-28-17 TIP ID 5.12 STIP Amendment #42

#### ADOT TIP is 3462. 27. CONCERNS OF THE PROJECT TEAM REGARDING THE REQUEST:

#### 28. OTHER ALTERNATIVES:

| REQUESTED ACTIONS:   | APPROVED/RECOMMENDED ACTIONS:               |              |  |
|--|---|--------------|--|
| Establish a New Project.<br>Request to be in PPAC Agenda for 11/1/2017 . | Item(s) Approved. Subject to PPAC Approval. | PRB APPROVED |  |

|  |                         | -                    |  | -          | CANSPURIATIO          | N                     |                      |
|--|-------------------------|----------------------|--|------------|-----------------------|-----------------------|----------------------|
|  | IN                      | ITERMO               | DAL TRAN                               | SPORTA     | TION DIVISION         |                       |                      |
|  |                         | WEB PR               | B REQUES                               | ST FORM    | l (version 3.0)       |                       |                      |
|  |                         | 1. PRB               | MEETING D                              | ATE:10/2   | 4/2017                |                       |                      |
|  | 2. Phone Tele           | econferenc           | e?No                                   | At Phone   | #:                    |                       |                      |
| ΛΟΟΤ   | Video Tele              | econferenc           | e?No                                   | Click h    | ere to view all previ | ous PRB Actions for   | this project         |
| GENERAL INFORMA                              | TION                    |                      |  |            |                       |                       |                      |
|  |                         |                      |  |            |                       |                       |                      |
| 3. Form Date:                                | 4. Project Manag        | er / Presen          | iter Informati                         | ion:       | (00)                  |                       |                      |
| 10/25/2017                                   | Tricia Brown            |                      |  |            | •                     | 2) 712-7046           |                      |
| 5. Form Created By:                          |                         |                      |  |            | 205 S 17th Ave,       | , 614E                |                      |
| Tricia Brown                                 |                         |                      |  |            |                       |                       |                      |
|  |                         |                      |  |            |                       |                       |                      |
| PROJECT INFORMA<br>6. Project Location / Nam |                         |                      |  | 7 Type     | of Work:              |                       |                      |
| E WILLIAMS RR OVERPA                         |                         | 1 & WB #1            | 912                                    |            |                       | CK REHABILITAION      |                      |
|  |                         |                      | 0.12                                   | 001101     |                       |                       |                      |
| 8. CPS Id: 9. District:                      | 10. Route:              | 11. Count            | <u>y: 12. Be</u>                       | a MP:      | <u>13. TRACS #:</u>   | <u>14. Len (mi.):</u> | <u>15. Fed ID #:</u> |
| YR1M Flagstaff                               | 40                      | Coconino             | 165.0                                  | <u> </u>   | H872701C              | 1.0                   | 040-C(215)T          |
| 6  |                         |                      |  |            | (Tracs# not in Adv)   |                       | ( )                  |
|  |                         |                      |  |            |                       |                       |                      |
| PROJECT REQUEST                              | SUMMARY                 |                      |  |            |                       |                       |                      |
| 16. Original Program Buc                     | <u>lget (in \$000):</u> |                      | <u>17. Ori</u>                         | ginal Pro  | gram Item # (Curren   | t 5 Yr Program):      | 72318                |
| 19 Current Approved                          |                         | 190                  |  | m Budgat   |                       | 19h Total Dragram     | n Budget             |
| 18. Current Approved                         | <b>.</b>                |                      | <u>(+/-) Prograu</u><br>uest (in \$000 |            |                       | 18b. Total Program    |                      |
| Program Budget (in \$000<br>1,500            | <u>).</u>               | Req                  | -1,50                                  |            |                       | After Request (in s   | <del>\$000).</del>   |
|  |                         |                      |  | 0          |                       |                       |                      |
| 19. Currently A                              | Approved Budget         | Funding Li           | st:                                    |            | 19a. New / Budget     | Change Request Fu     | nding List:          |
|  |                         |                      |  |            |                       |                       |                      |
| Amount (in \$000): 1,50                      | 0 Fund Item             | n#: 248 <sup>-</sup> | 15                                     | Amount     | (in \$000): -1,500    | Fund Item #:          | 72318                |
| Comments:                                    | Details:                |                      |  | Commen     | ts:                   | Details:              |                      |
|  | FY:2018-F               |                      | S RR                                   |            |                       | FY:2018-CONT          | INGENCY-Progr        |
|  | OVERPA                  | SS, STR E            | 3 #1911 &                              |            |                       | am Cost Adjusti       | ments                |
|  | WB #1912                | 2-Construct          | Bridge                                 |            |                       |                       |                      |
|  | Rehabilita              | ition                |  |            |                       |                       |                      |
| I certify that                               | at I have verified      | AND rece             | eived appro                            | val for Al | L of the new Fun      | ding Sources liste    | d above.             |
| 20. JPA #s:                                  |                         |                      |  |            |                       |                       |                      |
| <u>20. 01 A #0.</u>                          |                         |                      |  |            |                       |                       |                      |
| CURREN                                       | TLY APPROVED S          | CHEDULE              |  |            | <b>CHANGE REQUES</b>  | T / NEW PROJECT S     | CHEDULE              |
| 21. Current Fiscal Year:                     | 18                      |                      |  | 21a. Rec   | uest Fiscal Year to:  | :                     |                      |
| 22. Current Bid Pkg Rea                      | ady Date: 12/0          | 01/2017              |  | 22a. Rec   | uest Bid Pkg Ready    | / Date to:            |                      |
| 23. Current Bid Adv Dat                      | . <u>e:</u> 12/2        | 29/2017              |  | 23a. Rec   | uest Bid Adv Date t   | to:                   |                      |
| ADDITIONAL DETAILS                           |                         |                      |  |            |                       |                       |                      |
| ADDITIONAL DETAILS                           | 24a. Scope Chan         | aed2No               |  |            | 24c. Work Type        | Changed 2No           |                      |
| 24b Project Nar                              | me/Location Chan        |                      |  | 2          |                       | rent Stage?Post Stag  | ie IV                |
|  | ONMENTAL Cleara         |                      |  | -          |                       | LS Memo?YES           | ,• • •               |
|  | lave U&RR Cleara        |                      |  |            |                       | Approval?YES          |                      |
|  | Have R/W Cleara         |                      |  |            | Have CUSTOMIZED       |                       |                      |
| Scoping                                      | Document Comple         |                      |  |            |                       |                       |                      |
|  |                         |                      |  |            |                       |                       |                      |
| 25. DESCRIPTION OF R                         | EQUEST:                 |                      |  |            |                       |                       |                      |
| Delete project.                              |                         |                      |  |            |                       |                       |                      |
| 26. JUSTIFICATION:                           |                         |                      |  |            |                       |                       |                      |
| This bridge deck rehabili                    |                         |                      |  | pavement   | preservation project  | H8694. The scope w    | ill be               |
| added to TRACS No. H8                        | 694, Cataract Lake      | e Road - Pa          | arks TI.                               |            |                       |                       |                      |
|  |                         |                      |  |            |                       |                       |                      |
| REQUESTED ACTIO                              | NS:                     |                      | APPROVE                                | D/RECO     | DMMENDED ACT          | IONS:                 |                      |
| Delete Project.                              |                         |                      | Item(s) Appr                           | oved. Sul  | pject to PPAC Appro   | val. 🛛 👫              | APPROVED             |
| Request to be in PPAC Ag                     | genda for 11/1/201      | 7.                   |  |            | •••                   |                       |                      |

**ARIZONA DEPARTMENT OF TRANSPORTATION** 

PRB Item #: 02

| PRB | Item | <b>#:</b> | 03 |
|-----|------|-----------|----|
|     |      |           |    |

Request to be in PPAC Agenda for 11/1/2017.

Change in Budget.

## **ARIZONA DEPARTMENT OF TRANSPORTATION**

INTERMODAL TRANSPORTATION DIVISION

WEB PRB REQUEST FORM (version 3.0)

1. PRB MEETING DATE:10/24/2017 iference?No At Phone #:

2. Phone Teleconference?No Video Teleconference?No

Click here to view all previous PRB Actions for this project

| GENERAL INFORMATION   |   |   |  |
|---|---|---|--|
| 3. Form Date:4. Project10/25/2017Tricia Brown5. Form Created By:Tricia Brown  | e <u>t Manager / Presenter Informa</u><br>own   |   | ) 712-7046<br>, 614E   |
| PROJECT INFORMATION<br>6. Project Location / Name:<br>CATARACT LAKE ROAD - PARKS  | ТІ  | <u>7. Type of Work:</u><br>RR AC, Bridge Deck Rehab   |  |
| 8. CPS Id:9. District:10. RoTH1MFlagstaff40   | oute: <u>11. County:</u> <u>12. Be</u><br>Coconino 162.3  | eg MP: <u>13. TRACS #:</u><br>H869401C<br>(Tracs# not in Adv)   | 14. Len (mi.):15. Fed ID #:17.0040-C(213)T   |
| PROJECT REQUEST SUMMA   | RY  |   |  |
| 16. Original Program Budget (in \$0   | <u>.00): 17. O</u>  | iginal Program Item # (Current  | <b>5 Yr Program):</b> 20915  |
| <u>18. Current Approved</u><br>Program Budget (in \$000):<br>31,300   | <u>18a. (+/-) Progra</u><br><u>Request (in \$00</u><br>17,5   | 0):   | <u>18b. Total Program Budget</u><br><u>After Request (in \$000):</u><br>48,800   |
| 19. Currently Approved  | Budget Funding List:  | 19a. New / Budget C   | Change Request Funding List:   |
| Comments: D<br>F<br>R<br>T  | und Item #: 20915<br>Details:<br>Y:2018-CATARACT LAKE<br>COAD - PARKS<br>I-RR(5"TL,3"PL), Bridge Deck<br>Rehabilitation | Amount (in \$000): 16,000<br>Comments:<br>Amount (in \$000): 1,500<br>Comments:<br>E WILLIAMS RR OVERPASS,<br>STR EB #1911 & WB #1912 | Fund Item #:72318Details:FY:2018-CONTINGENCY-Progr<br>am Cost AdjustmentsFund Item #:72318Details:FY:2018-CONTINGENCY-Progr<br>am Cost Adjustments |
| CURRENTLY APPR  | OVED SCHEDULE   | CHANGE REQUEST  | / NEW PROJECT SCHEDULE   |
| 21. Current Fiscal Year:<br>22. Current Bid Pkg Ready Date:<br>23. Current Bid Adv Date:  | 18<br>12/01/2017<br>12/29/2017  | 21a. Request Fiscal Year to:<br>22a. Request Bid Pkg Ready<br>23a. Request Bid Ady Date to  |  |
| ADDITIONAL DETAILS  |   |   |  |
|   | pe Changed?Yes  | 24c. Work Type (<br>24d. What is the curre  | Changed?No<br>ent Stage?Post Stage IV  |
| Have ENVIRONMENTA   |   | Have MATERIAL   |  |
|   | R Clearance?YES   |   | Approval?YES   |
| Have R/V<br>Scoping Document  | V Clearance?YES   | Have CUSTOMIZED S   | Schedule?YES   |
| 25. DESCRIPTION OF REQUEST:<br>Add scope. Increase budget.<br>26. JUSTIFICATION:<br>Project H8727, E Williams RR Over<br>Combining the scope of the two pro<br>needed to reconstruct approximated<br>damaged pavement in both the mai | rpass, STR EB #1911 & WB #19<br>ojects will facilitate easier constru<br>ly 6 miles of I-40 due to severe v             | uction management and lower co  | onstruction costs. Funding is  |
| REQUESTED ACTIONS:<br>Change in Scope.  |   | VED/RECOMMENDED AC  | TIONS: PRB APPROVED  |

|   | SPORTATION DIVISION<br>ST FORM (version 3.0)<br>ATE:10/17/2017<br>At Phone #:                                      |
|---|--|
| GENERAL INFORMATION   |  |
| 3. Form Date:4. Project Manager / Presenter Information10/24/2017Bahram Dariush5. Form Created By:Bahram Dariush                        | on:<br>(602) 712-2332<br>1615 W Jackson St, 065R   |
| PROJECT INFORMATION<br>6. Project Location / Name:<br>Statewide Road Safety Assessment FY18   | 7. Type of Work:<br>Safety Assessment  |
| 8. CPS Id:9. District:10. Route:11. County:12. Be999Statewide   | g MP: <u>13. TRACS #:</u> <u>14. Len (mi.):</u> <u>15. Fed ID #:</u><br>F017801X<br>(Tracs# not in Adv)            |
| PROJECT REQUEST SUMMARY   |  |
| 16. Original Program Budget (in \$000): 17. Ori   | ginal Program Item # (Current 5 Yr Program): 9301  |
| 18. Current Approved         18a. (+/-) Program           Program Budget (in \$000):         Request (in \$000)           0         370 | After Request (in \$000):  |
| 19. Currently Approved Budget Funding List:   | 19a. New / Budget Change Request Funding List:   |
| Amount (in \$000):Fund Item #:Comments:Details:   | Amount (in \$000):370Fund Item #:70118Comments:Details:<br>FY:2018-MODERNIZATION FY<br>2018-Modernization Projects |
| CURRENTLY APPROVED SCHEDULE   | CHANGE REQUEST / NEW PROJECT SCHEDULE  |
| 21. Current Fiscal Year:  | 21a. Request Fiscal Year to:   |
| 22. Current Bid Pkg Ready Date:<br>23. Current Bid Ady Date:  | 22a. Request Bid Pkg Ready Date to:<br>23a. Request Bid Ady Date to:   |
| ADDITIONAL DETAILS  |  |
| 24a. Scope Changed?No   | 24c. Work Type Changed?No  |
| 24b. Project Name/Location Changed?No   | 24d. What is the current Stage?N/A   |
| Have ENVIRONMENTAL Clearance?NO   | Have MATERIALS Memo?NO   |
| Have U&RR Clearance?NO<br>Have R/W Clearance?NO   | Have C&S Approval?NO<br>Have CUSTOMIZED Schedule?NO  |
| Scoping Document Completed?NO   |  |

**ARIZONA DEPARTMENT OF TRANSPORTATION** 

25. DESCRIPTION OF REQUEST:

Establish a new project.

PRB Item #: 01

## 26. JUSTIFICATION:

Road Safety Assessment (RSA) Program was identified in Arizona's Strategic Highway Safety Plan as a means to identify ways to reduce the number of fatal crashes and serious injury lane departure and intersection crashes. An RSA is a formal examination of user safety of an existing or planned road or intersection by an independent, multi-disciplinary team. The characteristics of RSAs include analysis of crash data, day and night field reviews, and identification of existing and potential safety concerns. The RSA Program Manager along with a multi-disciplinary team of various sizes and compositions will be conducting 10 RSAs throughout the state of Arizona. There is no presumption that identified RSAs will become projects.

## Planned RSA Locations:

| Navajo County       | SR 87 & BIA 15                             |
|---------------------|--|
| Navajo County       | BIA RT N7 (US 191 Int. to NPS Turnoff)     |
| ADOT SE Dist        | US 60 (MP 247.5 to MP 248.6)               |
| Coconino County     | Stardust Trail (Silver Saddle to McGee Rd) |
| ADOT Traffic Safety | SR 80/US 191 (MP 365.5 to MP 366.1)        |
| GRIC                | SR 87 at SR 187 (MP 146)                   |
| GRIC                | SR 87 at Gilbert Rd (MP 156)               |
| ADOT Traffic Ops.   | SR 347 at Riggs Rd. (MP 185.3)             |
| ADOT Traffic Ops.   | SR 95 at Hancock Rd. (MP 244.37)           |
| ADOT Traffic Ops.   | SR 95 at Araby Rd. (MP 29)                 |
|                     |  |

Consultant \$300K Staff \$35K ICAP \$35K 27. CONCERNS OF THE PROJECT TEAM REGARDING THE REQUEST:

## 28. OTHER ALTERNATIVES:

| REQUESTED ACTIONS:                           | APPROVED/RECOMMENDED ACTIONS:               |              |
|--|---|--------------|
| Establish a New Project.                     | Item(s) Approved. Subject to PPAC Approval. | PRB APPROVED |
| Request to be in PPAC Agenda for 11/1/2017 . |   |              |

| PRB Item #: 02   | INTERMODAL<br>WEB PRB R<br>1. PRB ME<br>2. Phone Teleconference?No<br>Video Teleconference?No   | TRANSPORT                            |   |   | <u>this project</u>                 |
|--|---|--------------------------------------|---|---|-------------------------------------|
| GENERAL INFORMA <u>3. Form Date:</u> 10/23/2017 <u>5. Form Created By:</u> Jorge Vasquez | ATION<br><u>4. Project Manager / Presenter I</u><br>Jorge Vasquez<br>4313 VALUE AND QUALITY ASS |                                      | (602<br>206 S 17th Ave,                         | 2) 712-6616<br><i>188, 173A</i>   |                                     |
| PROJECT INFORMA<br>6. Project Location / Nar<br>RED HILL RANCH RD U                      | <u>ne:</u>  |                                      | <u>e of Work:</u><br>OAD SIGNAL UPGRA           | ADE   |                                     |
| 8. CPS Id: 9. District<br>WC1N Tucson  | <u>10. Route:</u> <u>11. County:</u><br>0000 Pima   | <u>12. Beg MP:</u><br>0.0            | 13. TRACS #:<br>T004701D<br>(Tracs# not in Adv) | <u>14. Len (mi.):</u><br>0.0  | <u>15. Fed ID #:</u><br>PPM-0(225)T |
| PROJECT REQUEST<br>16. Original Program Bu   |   | 17. Original Pro                     | gram Item # (Curren                             | t 5 Yr Program):  | 5078                                |
| 18. Current Approved<br>Program Budget (in \$00<br>0                                     |   | ) Program Budge<br>(in \$000):<br>35 | <u>L</u>  | 18b. Total Program<br>After Request (in \$<br>35                                |                                     |
| 19. Currently<br><u>Amount (in \$000):</u><br><u>Comments:</u>                           | Approved Budget Funding List:<br><u>Fund Item #:</u><br><u>Details:</u>                         | Comme                                | <u>(in \$000):</u> 35                           | Change Request Fur<br>Fund Item #:<br>Details:<br>FY:2018-RAILW<br>CROSSING-Saf | 72618<br>/AY HIGHWAY                |
| 20. JPA #s:  |   |                                      |   |   |                                     |

| CURRENTLY APPROVED SCHEDULE     | CHANGE REQUEST / NEW PROJECT SCHEDULE |
|---------------------------------|---------------------------------------|
| 21. Current Fiscal Year:        | 21a. Request Fiscal Year to:          |
| 22. Current Bid Pkg Ready Date: | 22a. Request Bid Pkg Ready Date to:   |
| 23. Current Bid Adv Date:       | 23a. Request Bid Adv Date to:         |
| zo. ourient bla Adv bate.       | Zou. Request Bla Aut Bate to.         |

ADDITIONAL DETAILS

| 24a. Scope Changed?No                 | 24c. Work Type Changed?No          |
|---------------------------------------|------------------------------------|
| 24b. Project Name/Location Changed?No | 24d. What is the current Stage?N/A |
| Have ENVIRONMENTAL Clearance?NO       | Have MATERIALS Memo?NO             |
| Have U&RR Clearance?NO                | Have C&S Approval?NO               |
| Have R/W Clearance?NO                 | Have CUSTOMIZED Schedule?NO        |
| Scoping Document Completed?NO         |                                    |

## 25. DESCRIPTION OF REQUEST:

Establish new project

## 26. JUSTIFICATION:

Project will upgrade existing crossing with new flashers and gates. ADOT will conduct the project coordination and develop the environmental clearance. UPRR will develop the design plans and will do the work.

Staff \$15K UPRR \$20K

## REQUESTED ACTIONS:

Establish a New Project. Request to be in PPAC Agenda for 11/1/2017 .

## APPROVED/RECOMMENDED ACTIONS:



| PRB Item #: 09                      | ARIZONA DEPARTMEN                                     | IT OF TRANSPORTATION   |                               |
|-------------------------------------|---|--|-------------------------------|
|                                     | INTERMODAL TRAN                                       | SPORTATION DIVISION  |                               |
|                                     |   | ST FORM (version 3.0)  |                               |
|                                     | 1. PRB MEETING D                                      |  |                               |
|                                     | 2. Phone Teleconference?No                            | At Phone #:  |                               |
|                                     | Video Teleconference?No                               | Click here to view all previous PRB Act  | ions for this project         |
| GENERAL INFORMA                     | TION  |  |                               |
| 3. Form Date:                       | 4. Project Manager / Presenter Informat               | ion:   |                               |
| 10/25/2017                          | Pei-jung Li   | (602) 712-8708   |                               |
| 5. Form Created By:                 | 4983 STATEWIDE PROJECT MANAGEN                        | IENT 205 S 17th Ave, , 605E  |                               |
| Pei-jung Li                         |   |  |                               |
| PROJECT INFORMA                     | TION  |  |                               |
| 6. Project Location / Nam           |   | 7. Type of Work:   |                               |
| Virgin River Wide Load Tr           | uck Detour  | CE for Wide Load Detour Sign Installation  | 1                             |
| 9 CBS Idu 9 Districtu               | 10 Poutor 11 Country 12 Po                            |  | (mi.): 15. Fed ID #:          |
| 8. CPS Id:9. District:XK1NFlagstaff | <u>10. Route: 11. County: 12. Be</u><br>1 15 Mohave 9 | <u>g MP:</u> <u>13. TRACS #:</u> <u>14. Len</u><br>H887501D 29.4                         | 015-0(214)T                   |
| , at the second second              |   | (Tracs# not in Adv)  |                               |
| PROJECT REQUEST                     |   |  |                               |
|                                     |   |  | <b>m):</b> 9028               |
| 16. Original Program Buc            |   | iginal Program Item # (Current 5 Yr Progra   | <u></u>                       |
| 18. Current Approved                | <u>18a. (+/-) Progra</u>                              |  | Program Budget                |
| Program Budget (in \$000<br>0       | <u>):</u> <u>Request (in \$000</u><br>37              |  | <u>iest (in \$000):</u><br>37 |
|                                     |   |  |                               |
| 19. Currently A                     | Approved Budget Funding List:                         | 19a. New / Budget Change Req   | uest Funding List:            |
|                                     |   |  |                               |
| Amount (in \$000):                  | Fund Item #:  | Amount (in \$000): 37 Fund Ite   |                               |
| <u>Comments:</u>                    | <u>Details:</u>                                       | Comments: Details:   | 3-ENVIRONMENTAL               |
|                                     |   |  | RT SERVICES-Support           |
|                                     |   | Service  |                               |
| CURRENT                             | LY APPROVED SCHEDULE                                  | CHANGE REQUEST / NEW PRO   | JECT SCHEDULE                 |
| 21. Current Fiscal Year:            |   | 21a. Request Fiscal Year to:   |                               |
| 22. Current Bid Pkg Rea             |   | 22a. Request Bid Pkg Ready Date to:  |                               |
| 23. Current Bid Adv Date            | <u>e:</u>   | 23a. Request Bid Adv Date to:  |                               |
| ADDITIONAL DETAILS                  |   |  |                               |
| 0.4h Dusis of Nov                   | 24a. Scope Changed?No                                 | 24c. Work Type Changed?No  |                               |
|                                     | ne/Location Changed?No<br>NMENTAL Clearance?NO        | 24d. What is the current Stage?<br>Have MATERIALS Memo?N                                 | -                             |
|                                     | ave U&RR Clearance?NA                                 | Have C&S Approval?N  |                               |
|                                     | Have R/W Clearance?NA                                 | Have CUSTOMIZED Schedule?  | 4                             |
| Scoping I                           | Document Completed?NA                                 |  |                               |
| 25. DESCRIPTION OF RI               | EQUEST:   |  |                               |
| Establish a new project             |   |  |                               |
| 26. JUSTIFICATION:                  | is to propare a Stand Alana Environmental             | Clearance (CE) for Virgin Diver Bridge Wide  | load Dotour Sign              |
| · · ·                               |   | Clearance (CE) for Virgin River Bridge Wide<br>oject (FY19) and Bridge Replacement Proje | -                             |
| FHWA requirement.                   |   |  |                               |
|                                     |   |  |                               |

This Categorical Exclusion includes a biological pre-construction survey (Threatened Utah Prairie Dog), Preliminary Initial Site Assessment (PISA) update and Communication and coordination of traffic control with Mohave County and out of state DOTs

(Nevada and Utah).

**REQUESTED ACTIONS:** 

Request to be in PPAC Agenda for 11/1/2017.

Establish a New Project.

Consultant-\$23K Staff-\$10K ICAP-\$

## APPROVED/RECOMMENDED ACTIONS:



| INTERMO<br>WEB PF   | DAL TRANS<br>RB REQUES<br>B MEETING DA<br>ce?No            | T OF TRANSPO<br>PORTATION E<br>T FORM (version<br>ATE:10/17/2017<br>At Phone #: | OIVISION<br>on 3.0)  |  | this project                        |
|---|--|---|----------------------|--|-------------------------------------|
|   | Ce ?NO   | Click here to vie   | ew all previou       | us PRB Actions for   | this project                        |
| 3. Form Date:<br>10/25/20174. Project Manager / Prese<br>Adrian Leon5. Form Created By:<br>Adrian Leon4983 STATEWIDE PROJECT  |  |   | (602)<br>1 W Jackson | 712-4642<br>St, , EM01   |                                     |
| PROJECT INFORMATION<br><u>6. Project Location / Name:</u><br>LAKE HAVASU STATE PARK MAIN ROAD   |  | <u>7. Type of Work</u><br>RECONSTRUCT   |                      |  |                                     |
| 8. CPS Id:9. District:10. Route:11. CounIS1OKingman999Mohave  | <u>tty:</u><br>0.0   | M69360  |                      | <u>14. Len (mi.):</u><br>0.0   | <u>15. Fed ID #:</u><br>999-M(535)T |
| PROJECT REQUEST SUMMARY   |  |   |                      |  |                                     |
| <u>16. Original Program Budget (in \$000):</u>  |  | ginal Program Iter  | m # (Current         |  | 9086                                |
|   | <b>a. (+/-) Progran</b><br>quest (in <b>\$000</b> )<br>946 | <u>:</u>  |                      | 18b. Total Program<br>After Request (in 9<br>946                                 | <u>\$000):</u>                      |
| 19. Currently Approved Budget Funding L<br><u>Amount (in \$000):</u><br><u>Comments:</u><br><u>Details:</u>   |  | 19a. Nev<br><u>Amount (in \$000)</u><br>Comments:                               | -                    | hange Request Fund<br>Fund Item #:<br>Details:<br>FY:2018-STATE<br>Parks Program | 78418                               |
| I certify that I have verified AND rec<br>20. JPA #s: 16-0006009<br>ALL of the JPA(a) been signed?  | eived approv   |   |                      | ing Sources liste  | d above.                            |
| ALL of the JPA(s) been signed? Yes<br>CURRENTLY APPROVED SCHEDULE   | E  | ADOT will advert<br>CHANG   |                      | / NEW PROJECT S  | CHEDULE                             |
| 21. Current Fiscal Year:  |  | 21a. Request Fis  |                      |  |                                     |
| 22. Current Bid Pkg Ready Date:<br>23. Current Bid Adv Date:  |  | 22a. Request Bid<br>23a. Request Bid  |                      |  |                                     |
| ADDITIONAL DETAILS  |  |   |                      |  |                                     |
| 24a. Scope Changed?No   |  |   | Work Type C          |  |                                     |
| 24b. Project Name/Location Changed?No<br>Have ENVIRONMENTAL Clearance?NA  |  |   |                      | nt Stage?N/A<br>.S Memo?NA   |                                     |
| Have U&RR Clearance?NA  |  |   | Have C&S A           | Approval?NA  |                                     |
| Have R/W Clearance?NA<br>Scoping Document Completed?NA  |  | Have CU   | STOMIZED S           | Schedule?NA  |                                     |
| 25. DESCRIPTION OF REQUEST:<br>Establish new project<br>26. JUSTIFICATION:<br>State Parks has requested funding for the reconstruct<br>27. CONCERNS OF THE PROJECT TEAM REGARD<br>28. OTHER ALTERNATIVES: |  |   | lain Street.         |  |                                     |
| <b>REQUESTED ACTIONS:</b><br>Establish a New Project.<br>Request to be in PPAC Agenda for 11/1/2017 .   |  | D/RECOMMEN  |                      | ons:<br>al. PRB  | APPROVED                            |

| <b>ADOT</b>   | l<br>2. Phone Tel<br>Video Tel   | NTERMODAL<br>WEB PRB R  | L TRANSP<br>REQUEST I<br>EETING DATI                | OF TRANSPORT<br>ORTATION DIVIS<br>FORM (version 3<br>E:10/17/2017<br>Phone #:<br>Click here to view all   | SION<br>.0)  | ctions for  | <u>this project</u>  |
|---|--|---|---|---|--|---|----------------------|
| GENERAL INFORMATIO  |  | ger / Presenter   | Information:  |   |  |   |                      |
| 10/23/2017 Adr  | ian Leon   | DE PROJECT M  |   |   | (602) 712-4642<br>ackson St, , EM0   |   |                      |
| PROJECT INFORMATION   | N  |   |   |   |  |   |                      |
| <u>5. Project Location / Name:</u><br>_ake Havasu State Park Entrar   | nce Road   |   |   | <u>. Type of Work:</u><br>Construct Roadway   |  |   |                      |
|   | <u>10. Route:</u><br>999   | <u>11. County:</u><br>Mohave  | <u>12. Beg M</u><br>000                             | P: <u>13. TRACS #</u><br>M694801C<br>(Tracs# not in #   |  | <u>en (mi.):</u>  | <u>15. Fed ID #:</u> |
| PROJECT REQUEST SU  | MMARY  |   |   |   |  |   |                      |
| 16. Original Program Budget   | <u>(in \$000):</u>   |   | <u> 17. Origin</u>                                  | al Program Item # (0  | Current 5 Yr Proc  | <u>gram):</u>   | 9292                 |
| I <mark>8. Current Approved</mark><br>Program Budget (in \$000):<br>0   |  |   | - <u>) Program B</u><br><u>t (in \$000):</u><br>126 | <u>udget</u>  |  | al Progran<br>quest (in \$<br>126   |                      |
| Amount (in \$000):  | Fund Ite   | ш.  |   |   |  |   |                      |
| Comments:   | <u>Details:</u>  |   | <u>Co</u>   | omments:  | <b>Detai</b><br>FY:20<br>Parks   | )18-STATE<br>Program  | 78418<br>PARKS-State |
| Comments:   | Details:<br>nave verified  |   | <u>Co</u>   |   | <b>Detai</b><br>FY:20<br>Parks   | <mark>ls:</mark><br>)18-STATE<br>Program  | PARKS-State          |
| Comments:<br>I certify that I h<br>20. JPA #s: 16-  | Details:<br>nave verified<br>0006009   | d AND receive   | co<br>d approval                                    | omments:  | Detai<br>FY:20<br>Parks<br>v Funding Sour  | <mark>ls:</mark><br>)18-STATE<br>Program  | PARKS-State          |
| Comments:   | Details:<br>nave verified<br>0006009<br>ned? Ye  | d AND receive   | co<br>d approval                                    | for ALL of the new  | Detai<br>FY:20<br>Parks<br>v Funding Sour  | Is:<br>018-STATE<br>Program<br>rces listed  | PARKS-State          |
| I certify that I h         20. JPA #s:       16-0         ALL of the JPA(s) been sign         CURRENTLY A         21. Current Fiscal Year:  | Details:<br>nave verified<br>0006009<br>ned? Ye<br>APPROVED S  | d AND receive   | d approval<br><u>AI</u>                             | for ALL of the new<br>DOT will advertise th<br>CHANGE RE<br>a. Request Fiscal Y   | Detai<br>FY:20<br>Parks<br>v Funding Sour<br>his project?<br>QUEST / NEW Pl<br>ear to:   | Is:<br>018-STATE<br>Program<br>rces listed  | PARKS-State          |
| Comments:<br>I certify that I h<br>20. JPA #s:<br>ALL of the JPA(s) been sign<br>CURRENTLY A<br>21. Current Fiscal Year:<br>22. Current Bid Pkg Ready D   | Details:<br>nave verified<br>0006009<br>ned? Ye<br>APPROVED S  | d AND receive   | co<br>d approval<br><u>AI</u><br>2 <u>2</u>         | for ALL of the new<br>DOT will advertise th<br>CHANGE RE<br>a. Request Fiscal Y<br>ca. Request Bid Pkg  | Detai<br>FY:20<br>Parks<br>v Funding Sour<br>his project?<br>QUEST / NEW Pl<br>ear to:<br>Ready Date to:   | Is:<br>018-STATE<br>Program<br>rces listed  | PARKS-State          |
| I certify that I h         20. JPA #s:       16-0         ALL of the JPA(s) been sign         CURRENTLY A         21. Current Fiscal Year:         22. Current Bid Pkg Ready D         23. Current Bid Adv Date:  | Details:<br>nave verified<br>0006009<br>ned? Ye<br>APPROVED S  | d AND receive   | co<br>d approval<br><u>AI</u><br>2 <u>2</u>         | for ALL of the new<br>DOT will advertise th<br>CHANGE RE<br>a. Request Fiscal Y   | Detai<br>FY:20<br>Parks<br>v Funding Sour<br>his project?<br>QUEST / NEW Pl<br>ear to:<br>Ready Date to:   | Is:<br>018-STATE<br>Program<br>rces listed  | PARKS-State          |
| Comments:<br>I certify that I h<br>20. JPA #s:<br>ALL of the JPA(s) been sign<br>CURRENTLY A<br>21. Current Fiscal Year:<br>22. Current Bid Pkg Ready D<br>23. Current Bid Adv Date:<br>ADDITIONAL DETAILS  | Details:<br>nave verified<br>0006009<br>ned? Ye<br>APPROVED S  | d AND receive<br>s<br>SCHEDULE  | co<br>d approval<br><u>AI</u><br>2 <u>2</u>         | for ALL of the new<br>DOT will advertise th<br>CHANGE RE<br>a. Request Fiscal Y<br>ta. Request Bid Pkg  | Detai<br>FY:20<br>Parks<br>v Funding Sour<br>his project?<br>QUEST / NEW Pl<br>ear to:<br>Ready Date to:   | Is:<br>018-STATE<br>Program<br>rces listed<br>No<br>ROJECT S                                | PARKS-State          |
| Comments:<br>I certify that I h<br>20. JPA #s:<br>ALL of the JPA(s) been sign<br>CURRENTLY A<br>21. Current Fiscal Year:<br>22. Current Bid Pkg Ready D<br>23. Current Bid Adv Date:<br>ADDITIONAL DETAILS<br>24a<br>24b. Project Name/L  | Details:<br>nave verified<br>0006009<br>ned? Ye<br>APPROVED S<br>Date:<br>. Scope Chan<br>ocation Chan   | d AND receive<br>s<br>SCHEDULE<br>nged?No<br>nged?No  | co<br>d approval<br><u>AI</u><br>2 <u>2</u>         | for ALL of the new<br>DOT will advertise th<br>CHANGE RE<br>a. Request Fiscal Y<br>ta. Request Bid Pkg<br>ta. Request Bid Adv<br>24c. Worl<br>24d. What is th   | Detai<br>FY:20<br>Parks<br>v Funding Sour<br>his project?<br>QUEST / NEW Pl<br>ear to:<br>Ready Date to:<br>Date to:<br>Date to:   | Is:<br>018-STATE<br>Program<br>rces listed<br>No<br>ROJECT S<br><u>?</u> No<br><u>?</u> N/A | PARKS-State          |
| Comments:<br>I certify that I h<br>20. JPA #s:<br>ALL of the JPA(s) been sign<br>CURRENTLY A<br>21. Current Fiscal Year:<br>22. Current Bid Pkg Ready D<br>23. Current Bid Adv Date:<br>ADDITIONAL DETAILS<br>24a<br>24b. Project Name/L<br>Have ENVIRONME  | Details:<br>nave verified<br>0006009<br>ned? Ye<br>APPROVED S<br>Date:<br>Date:<br>. Scope Chan<br>ocation Chan<br>ENTAL Clear   | d AND receive<br>s<br>SCHEDULE<br>nged?No<br>nged?No<br>ance?NA                                   | co<br>d approval<br><u>AI</u><br>2 <u>2</u>         | for ALL of the new<br>DOT will advertise th<br>CHANGE RE<br>a. Request Fiscal Y<br>a. Request Bid Pkg<br>a. Request Bid Adv<br>24c. Worl<br>24d. What is th<br>Have MA                                      | Detai<br>FY:20<br>Parks<br>v Funding Sour<br>his project?<br>QUEST / NEW Pl<br>ear to:<br>Ready Date to:<br>Date to:<br>Date to:<br>CType Changed<br>TERIALS Memo  | Is:<br>018-STATE<br>Program<br>rces listed<br>No<br>ROJECT S<br>2N0<br>2N/A<br>2NA          | PARKS-State          |
| Comments:<br>I certify that I h<br>20. JPA #s:<br>ALL of the JPA(s) been sign<br>CURRENTLY A<br>21. Current Fiscal Year:<br>22. Current Bid Pkg Ready D<br>23. Current Bid Adv Date:<br>ADDITIONAL DETAILS<br>24a<br>24b. Project Name/LI<br>Have ENVIRONME<br>Have   | Details:<br>ave verified<br>0006009<br>aed? Ye<br>APPROVED<br>Date:<br>Date:<br>. Scope Chan<br>ocation Chan<br>ENTAL Clear<br>U&RR Clear  | d AND receive<br>s<br>SCHEDULE<br>nged?No<br>nged?No<br>ance?NA<br>ance?NA                        | co<br>d approval<br><u>AI</u><br>2 <u>2</u>         | omments:<br>for ALL of the new<br>DOT will advertise th<br>CHANGE RE<br>a. Request Fiscal Y<br>ca. Request Bid Pkg<br>ca. Request Bid Adv<br>24c. Worl<br>24d. What is th<br>Have MA<br>Hav                 | Detai<br>FY:20<br>Parks<br>v Funding Sour<br>his project?<br>QUEST / NEW Pl<br>ear to:<br>Ready Date to:<br>Date to:<br>Cate to: | Is:<br>018-STATE<br>Program<br>rces listed<br>No<br>ROJECT S<br>2NA<br>2NA<br>2NA           | PARKS-State          |
| Comments:         I certify that I h         20. JPA #s:       16-0         ALL of the JPA(s) been sign         CURRENTLY /         21. Current Fiscal Year:         22. Current Bid Pkg Ready D         23. Current Bid Adv Date:         ADDITIONAL DETAILS         24a         24b. Project Name/L         Have  | Details:<br>ave verified<br>0006009<br>aed? Ye<br>APPROVED 3<br>Date:<br>. Scope Char<br>ocation Char<br>ENTAL Clear<br>U&RR Clear<br>ve R/W Clear   | d AND receive<br>s<br>SCHEDULE<br>nged?No<br>nged?No<br>ance?NA<br>ance?NA<br>ance?NA<br>ance?NA  | co<br>d approval<br><u>AI</u><br>2 <u>2</u>         | omments:<br>for ALL of the new<br>DOT will advertise th<br>CHANGE RE<br>a. Request Fiscal Y<br>ca. Request Bid Pkg<br>ca. Request Bid Adv<br>24c. Worl<br>24d. What is th<br>Have MA<br>Hav                 | Detai<br>FY:20<br>Parks<br>v Funding Sour<br>his project?<br>QUEST / NEW Pl<br>ear to:<br>Ready Date to:<br>Date to:<br>Date to:<br>CType Changed<br>TERIALS Memo  | Is:<br>018-STATE<br>Program<br>rces listed<br>No<br>ROJECT S<br>2NA<br>2NA<br>2NA           | PARKS-State          |
| Comments:<br>I certify that I h<br>20. JPA #s:<br>ALL of the JPA(s) been sign<br>CURRENTLY A<br>21. Current Fiscal Year:<br>22. Current Bid Pkg Ready D<br>23. Current Bid Adv Date:<br>ADDITIONAL DETAILS<br>24a<br>24b. Project Name/L<br>Have ENVIRONME<br>Have<br>Have  | Details:<br>nave verified<br>0006009<br>ned? Ye<br>APPROVED 3<br>Date:<br>. Scope Char<br>ocation Char<br>ocation Char<br>U&RR Clear<br>U&RR Clear<br>uwent Comp<br>EST:<br>nding for the                                      | d AND receive<br>s<br>SCHEDULE<br>nged?No<br>nged?No<br>ance?NA<br>ance?NA<br>ance?NA<br>leted?NA | ed approval   | omments:<br>for ALL of the new<br>DOT will advertise th<br>CHANGE RE<br>a. Request Fiscal Y<br>ta. Request Bid Pkg<br>ta. Request Bid Adv<br>24c. Worl<br>24d. What is th<br>Have MA<br>Have<br>Have CUSTON | Detai<br>FY:20<br>Parks<br>v Funding Sour<br>his project?<br>QUEST / NEW Pl<br>ear to:<br>Ready Date to:<br>Date to:<br>Cate to: | Is:<br>018-STATE<br>Program<br>rces listed<br>No<br>ROJECT S<br>2NA<br>2NA<br>2NA           | PARKS-State          |
| Comments:         I certify that I h         20. JPA #s:       16-0         ALL of the JPA(s) been sign         CURRENTLY A         21. Current Fiscal Year:         22. Current Bid Pkg Ready D         23. Current Bid Adv Date:         ADDITIONAL DETAILS         24a         24b. Project Name/L         Have ENVIRONME         Have         Scoping Docu         25. DESCRIPTION OF REQU         Establish new project         26. JUSTIFICATION:         State Parks has requested fur | Details:<br>nave verified<br>0006009<br>ned? Ye<br>APPROVED 3<br>Date:<br>Date:<br>. Scope Chan<br>ocation Chan<br>ent Clear<br>U&RR Clear<br>U&RR Clear<br>ve R/W Clear<br>iment Compl<br>EST:<br>nding for the<br>DJECT TEAM | d AND receive<br>s<br>SCHEDULE<br>nged?No<br>nged?No<br>ance?NA<br>ance?NA<br>ance?NA<br>leted?NA | d approval  | for ALL of the new<br>DOT will advertise th<br>CHANGE RE<br>a. Request Fiscal Y<br>ta. Request Bid Pkg<br>ta. Request Bid Adv<br>24c. Worl<br>24d. What is th<br>Have MA<br>Have<br>Have CUSTON             | Detai<br>FY:20<br>Parks<br>v Funding Sour<br>his project?<br>QUEST / NEW Pl<br>ear to:<br>Ready Date to:<br>Date to:<br>Cate to: | Is:<br>018-STATE<br>Program<br>rces listed<br>No<br>ROJECT S<br>2NA<br>2NA<br>2NA           | PARKS-State          |

| PRB Item #: 05   | INTERMOD<br>WEB PRI   | DAL TRANSPOR<br>B REQUEST FO<br>MEETING DATE:1<br>9?No At Ph | TRANSPORTATIO<br>TATION DIVISION<br>RM (version 3.0)<br>0/24/2017<br>one #:<br>k here to view all previ |  | <u>r this project</u>               |
|--|---|--|---|--|-------------------------------------|
| GENERAL INFORM   | ATION   |  |   |  |                                     |
| <u>3. Form Date:</u><br>10/25/2017<br><u>5. Form Created By:</u><br>Thomas Oreilly | <u>4. Project Manager / Presen</u><br>Thomas Oreilly<br>4983 STATEWIDE PROJEC   |  | (60<br>1611 W Jackso  | 2) 712-2587<br>n St, , EM01  |                                     |
| <b>PROJECT INFORM</b><br><u>6. Project Location / Na</u><br>WILMOT ROAD, KOLB      |   |  | <b>ype of Work:</b><br>IGNALS   |  |                                     |
| 8. CPS Id: 9. Distric<br>NG1N Tucson   | <u>t: 10. Route: 11. County</u><br>10 Pima  | <u>/: <b>12. Beg MP:</b></u><br>269.0                        | <u>13. TRACS #:</u><br>H889601U<br>(Tracs# not in Adv)  | <u>14. Len (mi.):</u><br>10.0  | <u>15. Fed ID #:</u><br>010-E(222)T |
| PROJECT REQUES   | T SUMMARY   |  |   |  |                                     |
| 16. Original Program B   | <u>udget (in \$000):</u>  | <u>17. Original I</u>  | Program Item # (Currer  | <u>nt 5 Yr Program):</u>   | 5688                                |
| <u>18. Current Approved</u><br>Program Budget (in \$00<br>0                        |   | <u>(+/-) Program Bud</u><br>uest (in \$000):<br>77           | get_  | <u>18b. Total Progra</u><br><u>After Request (in</u><br>77                     | \$000):                             |
| 19. Currently  | Approved Budget Funding Lis   | st:  | 19a. New / Budget   | Change Request Fu  | nding List:                         |
| <u>Amount (in \$000):</u><br>Comments:   | <u>Fund Item #:</u><br><u>Details:</u>  |  | unt (in \$000): 77<br>nents:  | <mark>Fund Item #:</mark><br><u>Details:</u><br>FY:2018-CONT<br>am Cost Adjust | 72318<br>TINGENCY-Progr<br>ments    |
| CURRE<br>21. Current Fiscal Yea<br>22. Current Bid Pkg R<br>23. Current Bid Adv D  | eady Date:  | 22a.   | CHANGE REQUES<br>Request Fiscal Year to<br>Request Bid Pkg Read<br>Request Bid Adv Date                 | y Date to:   | SCHEDULE                            |
| ADDITIONAL DETAILS   | 3   |  |   |  |                                     |
| Have ENVIF   | 24a. Scope Changed?No<br>ame/Location Changed?No<br>CONMENTAL Clearance?NO<br>Have U&RR Clearance?NO<br>Have R/W Clearance?NO |  | 24c. Work Type<br>24d. What is the cur<br><u>Have MATERIA</u><br><u>Have C&amp;S</u><br>Have CUSTOMIZED | rent Stage?Stage III<br>ALS Memo?NO<br>Approval?NO                             |                                     |
| Scoping<br>25. DESCRIPTION OF<br>Establish Utility Sub-ph                          | I Document Completed?YES<br>REQUEST:  |  |   |  |                                     |

### 25. DESCRIPTION OF REQUEST: Establish Utility Sub-phase.

26. JUSTIFICATION:

An agreement will be executed with the utility company to extend lines to the project locations to provide power service for the Wilmot, Kolb, and Rita TIs. This work was originally included in the construction sub-phase. However, this agreement must be in place during the development phase of the project.

Request: Service Agreements = \$70K ICAP = \$7K 27. CONCERNS OF THE PROJECT TEAM REGARDING THE REQUEST:

## REQUESTED ACTIONS:

## APPROVED/RECOMMENDED ACTIONS:

Establish a New Project. Request to be in PPAC Agenda for 11/1/2017 .



## STATE ENGINEER'S REPORT October 2017

The Status of Projects Under Construction report for October 2017 shows 116 projects under construction valued at \$1,556,458,067.97 The transportation board awarded 7 projects during October valued at approximately \$13 million.

During October the Department finalized 1 projects valued at \$4,970,575.96. Projects where the final cost exceeded the contractors bid amount by more than 5% are detailed in your board package.

Year to date we have finalized 44 projects. The total cost of these 44 projects has exceeded the contractors bid amount by 5.7%. Deducting incentive/bonus payments, revisions, omissions and additional work paid for by others, fiscal year to date reduces this percentage to 3.8%.

## MONTHLY CONSTRUCTION REPORT

## October 2017

| PROJECTS UNDER CONSTRUCTION           | 116                |
|---------------------------------------|--------------------|
| MONETARY VALUE OF CONTRACTS           | \$1,556,458,067.97 |
| PAYMENTS MADE TO DATE                 | \$693,212,520.75   |
| STATE PROJECTS                        | 79                 |
| LOCAL GOVERNMENT                      | 37                 |
| OTHER                                 | 0                  |
| CONTRACTS EXECUTED IN OCTOBER 2017    | 6                  |
| MONETARY AMOUNT OF CONTRACTS EXECUTED | \$13,076,273.96    |

FIELD REPORTS SECTION

EXT. 7301

Arizona Department of Transportation Field Reports Section Completed Contracts Fiscal Year 2018 October, 2017

| Project Number                     | Location<br>District | State Estimate | Contractor               | Bid Amount             | Final Cost   | Monetary Percent    | Percent |
|------------------------------------|----------------------|----------------|--------------------------|------------------------|--|---------------------|---------|
| 077-B-(210)T                       | JCT US 60 TO MP 352  |                |                          |                        |  |                     |         |
| H868101C                           | NorthEast District   |                |                          |                        |  |                     |         |
| Working Days: 100<br>Days Used: 90 |                      |                |                          |                        |  |                     |         |
|                                    |                      |                | SUNLAND, INC. ASPIJALT & | Low Bid = $(\$374,07)$ | Low Bid = (\$374,072.00) or 8.12% under State Estimate |                     |         |
|                                    | -                    | 4,606,072.00   | SEAL COATING             | \$4,232,000.00         | \$4,970,575.96   | \$738,575.96 17.5 % | 17.5 %  |

Completed Contracts (FiscalYear 2018)

## October, 2017

| Final Cost<br>\$4,970,575.96      | <u>Monetary</u><br>\$738,575.96   |
|-----------------------------------|-----------------------------------|
| Bid Amount<br>\$4,232,000.00      |                                   |
| State Estimate<br>\$4,606,072.00  | <u>Monetary</u><br>(\$374,072.00) |
| No. of Contracts<br>1             |                                   |
| <u>Totals</u><br># of Projects: 1 |                                   |

Accumulation to Date (FiscalYear 2018 ONLY)

|              | Percent          | 5.7%             |
|--------------|------------------|------------------|
|              | Monetary         | \$9,853,773.91   |
|              | Final Cost       | \$183,848,856.91 |
|              | Bid Amount       | \$173,995,083.00 |
| Accumulative | State Estimate   | \$180,530,313.06 |
|              | No. of Contracts | 40               |

Prepared By:

Checked By:

Field Reports Unit, X6849 **Yvonne** Navarro

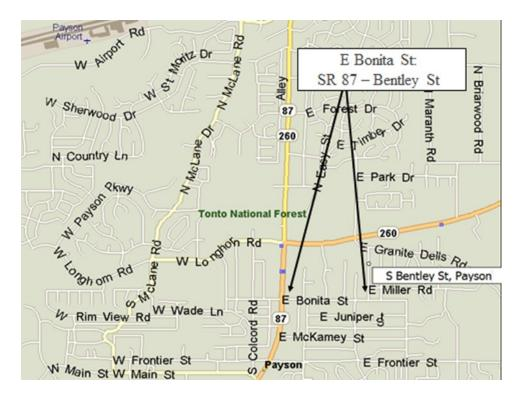
Charlen Veich beywertietson, Manager Field Reports Unit, X7301

| FINAL COST VS BID ADJUSTED<br>FISCAL YEAR 2018 | I ESS AD ILISTMENTS FOR | REVISIONS/ INCE           | 0     \$     225,211     \$     134,779     \$     -     \$     359,989     \$     20,619,888       3     \$     226,211     \$     134,779     \$     -     \$     359,989     \$     20,619,888       3     \$     \$     762,316     \$     46,174     \$     1,288,971     \$     54,450,799       1     \$     762,702     \$     1,141,393     \$     2,077     \$     3,195,143     \$     169,763,083 | \$         -         \$         3,195,143         \$         173,995,083         \$         180,653,714           \$         3,195,143         \$         3,195,143         \$         (3,195,143) | 3,195,143 \$     | \$ 3,195,143       \$ (3,195,143)         \$ 3,195,143       \$ (3,195,143)         \$ 3,195,143       \$ (3,195,143)         \$ 3,195,143       \$ (3,195,143) | 3,195,143 | \$       1,108,404       \$       2,038,488       \$       48,251       \$       3,195,143 |                                  |
|--|-------------------------|---------------------------|---|--|------------------|---|-----------|--|----------------------------------|
|  |                         | REVISIONS<br>OMISSIONS #4 |   |  |                  |   |           |  | end                              |
|  |                         | CUMULATIVE<br>FINAL COST  | 19,927,610<br>54,265,733<br>178,878,281   | 183,848,857  |                  |   |           |  | e-mail to Barb Domke at year end |
|  |                         | HTNOM                     | Jul-17 \$<br>Aug-17 \$<br>Sep-17 \$   | Oct-17 \$<br>Nov-17  | Dec-17<br>Jan-18 | тер-18<br>Маг-18<br>Мауст   | Jun-18    |  | e-mail to Ba                     |

## **CONTRACTS: (Action As Noted)**

Federal-Aid ("A" "B" "T" "D") projects do not need FHWA concurrence, but must comply with DBE regulations; other projects are subject to FHWA and/or local government concurrence and compliance with DBE regulations.

\*ITEM 13a: BOARD DISTRICT NO.: 4 BIDS OPENED: August 11, 2017 HIGHWAY: TOWN OF PAYSON SECTION: E BONITA STREET: SR 87 TO BENTLEY STREET COUNTY: GILA ROUTE NO.: LOCAL-FA PROJECT : TRACS: STP-PAY-0(203)T : 0000 GI PAY SZ06801C FUNDING: 94% FEDS 6% LOCAL LOW BIDDER: INTERMOUNTAN WEST CIVIL CONSTRUCTORS, INC. LOW BID AMOUNT: \$1,297,667.97 STATE ESTIMATE: \$1,010,000.00 \$ OVER ESTIMATE: \$ 287,667.97 % OVER ESTIMATE: 28.5% PROJECT DBE GOAL: 10.76% BIDDER DBE PLEDGE: 10.78% NO. BIDDERS: 3 **RECOMMENDATION: AWARD** 



Page 155

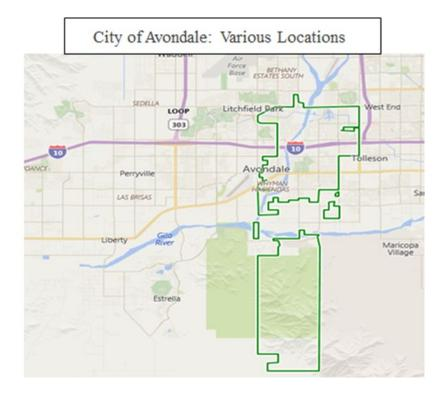
Page 159

ITEM 13b: BOARD DISTRICT NO.: 1

- BIDS OPENED: October 6, 2017
- HIGHWAY: CITY OF AVONDALE
  - SECTION: VARIOUS LOCATIONS
- COUNTY: MARICOPA
- ROUTE NO.: LOCAL-FA

PROJECT : TRACS: HSIP-AVN-0(223)T : 0000 MA AVN T000901C

- FUNDING: 100% FEDS
- LOW BIDDER: STORMWATER PLANS LLC, DBA SWP CONTRACTING & PAVING
- LOW BID AMOUNT: \$199,725.60
- STATE ESTIMATE: \$ 284,615.70
- \$ UNDER ESTIMATE: (\$ 84,890.10)
- % UNDER ESTIMATE: (29.80%)
- PROJECT DBE GOAL: N/A
- BIDDER DBE PLEDGE: N/A
  - NO. BIDDERS: 3
- RECOMMENDATION: AWARD



Page 162

\*ITEM 13c : BOARD DISTRICT NO.: 4

BIDS OPENED: October 20, 2017

HIGHWAY: CASA GRANDE-TUCSON HIGHWAY (I-10)

SECTION: SR 87 TO TOWN OF PICACHO

COUNTY: PINAL

ROUTE NO.: 110

PROJECT : TRACS: NHPP-HSIP-010-D(205)S : 010 PN 209 H769601C

FUNDING: 94% FEDS 6% STATE

LOW BIDDER: COFFMAN SPECIALTIES , INC.

LOW BID AMOUNT: \$58,465,000.00

STATE ESTIMATE: \$74,237,017.59

\$ UNDER ESTIMATE: (\$ 15,772,017.59)

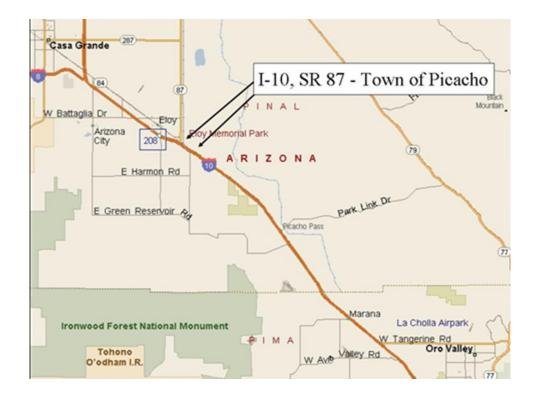
% UNDER ESTIMATE: (21.2%)

PROJECT DBE GOAL: 9.79%

BIDDER DBE PLEDGE: 9.79%

NO. BIDDERS: 5

RECOMMENDATION: AWARD



\*ITEM 13d: BOARD DISTRICT NO.: 5

BIDS OPENED: October 6, 2017

HIGHWAY: ASH FORK-FLAGSTAFF HIGHWAY (I-40)

- SECTION: I-17/I-40 INTERCHANGE STR #1261 1264
- COUNTY: COCONINO

ROUTE NO.: 140

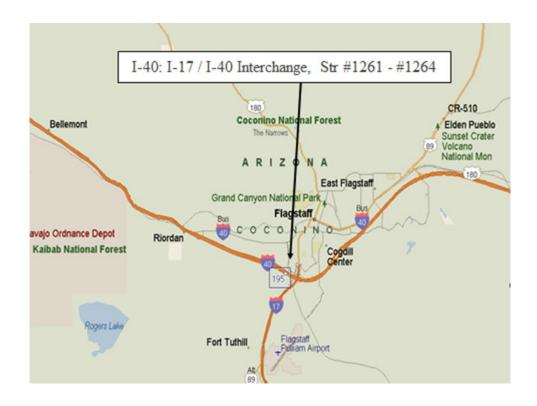
PROJECT : TRACS: NHPP-040-C(216)T: 040 CN 195 H877501C FUNDING: 94% FEDS 6% STATE

- LOW BIDDER: FNF CONSTRUCTION, INC.
- LOW BID AMOUNT: \$10,128,666.08
- STATE ESTIMATE: \$7,555,158.83
- \$ OVER ESTIMATE: \$ 2,573,507.225

% OVER ESTIMATE: 34.1%

- PROJECT DBE GOAL: 9.12%
- BIDDER DBE PLEDGE: 11.03%
  - NO. BIDDERS: 3

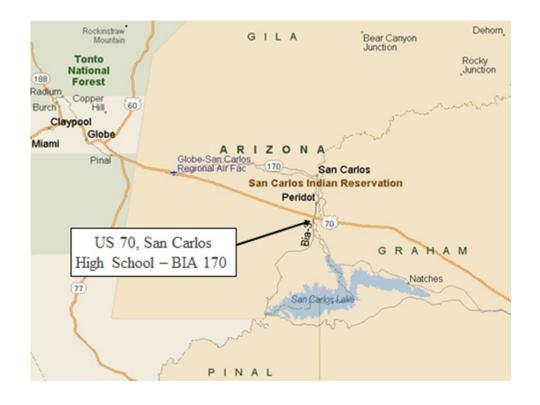
**RECOMMENDATION: AWARD** 



\*ITEM 13e: BOARD DISTRICT NO.: 4

BIDS OPENED: August 11, 2017

- HIGHWAY: GLOBE LORDSBURG HWY (US 70)
  - SECTION: SAN CARLOS HIGH SCHOOL BIA 6
- COUNTY: GILA
- ROUTE NO.: US 70
- PROJECT : TRACS: STP-070-A(218)T : 070 GI 270 H885901C
  - FUNDING: 94% FEDS 6% STATE
  - LOW BIDDER: FNF CONSTRUCTION, INC.
- LOW BID AMOUNT: \$856,168.15
- STATE ESTIMATE: \$598,364.15
- \$ OVER ESTIMATE: \$ 257,804.00
- % OVER ESTIMATE: 43.1%
- PROJECT DBE GOAL: 7.52%
- BIDDER DBE PLEDGE: 15.95%
  - NO. BIDDERS: 3
- **RECOMMENDATION: AWARD**



Page 1 of 1

## ARIZONA DEPARTMENT OF TRANSPORTATION INFRASTRUCTURE DELIVERY AND OPERATIONS DIVISION CONTRACTS AND SPECIFICATIONS SECTION

## **BID RESULTS**

**Completion Date:** 

20 Working Days

The proposed project is located within the unincorporated limits of Graham County along the west side of Reay lane. The work consists of the widening of the Southbound shoulder for about 1200-ft north of Marble Lane. The work also includes, signing and other related items.

Engineer Specialist : Kamal Jalal Prequalification Required, Bid Opening Date : 10/27/2017,

|         | Project No.                       | Highway Termini                                       | Location  |
|---------|-----------------------------------|---|---|
| 0000 GI | 0000 GH GGH SH57101C GGH-0-(205)T | GRAHAM COUNTY   | REAY LANE MARBLE LANE TO SAFFO SouthEast District LOCAL |
| Rank    | Bid Amount                        | Contractor Name                                       | Address of Contractor                                   |
| -       | \$92,863.80                       | TIFFANY CONSTRUCTION COMPANY                          | 2800 N. 24TH STREET PHOENIX, AZ 85008                   |
| 2       | \$103,159.60                      | FNF CONSTRUCTION, INC.                                | 115 S. 48TH STREET TEMPE, AZ 85281                      |
| ო       | \$103,652.20                      | STORMWATER PLANS, LLC dba SWP<br>CONTRACTING & PAVING | 5624 N. 54TH AVENUE GLENDALE, AZ 85301                  |
|         | \$104,563.00                      | DEPARTMENT  |   |
| 4       | \$121,590.00                      | CKC CONSTRUCTION & MATERIALS LLC                      | 1234 E. AIRPORT ROAD SAFFORD, AZ 85546                  |

Apparent Low Bidder is 11.2% Under Department Estimate (Difference = (\$11,699.20))

## **ARIZONA DEPARTMENT OF TRANSPORTATION**

## **ADVERTISEMENT FOR BIDS**

### BID OPENING: FRIDAY, OCTOBER 27, 2017, AT 11:00 A.M. (M.S.T.)

| TRACS NO<br>PROJ NO | 0000 GH GGH SH57101C<br>HRRRP-GGH-0(205)T    |
|---------------------|--|
| TERMINI             | GRAHAM COUNTY                                |
| LOCATION            | REAY LANE; MARBLE LANE TO SAFFORD-BRYCE ROAD |
|                     |  |

| ROUTE NO. | MILEPOST | DISTRICT  | ITEM NO. |
|-----------|----------|-----------|----------|
| N/A       | N/A      | SOUTHEAST | LOCAL    |

The amount programmed for this contract is \$125,000.00. The location and description of the proposed work and the representative items and approximate quantities are as follows:

The proposed project is located within the unincorporated limits of Graham County along the west side of Reay lane. The work consists of the widening of the Southbound shoulder for about 1200-ft north of Marble Lane. The work also includes, signing and other related items.

| REPRESENTATIVE ITEMS              | UNIT    | QUANTITY |
|-----------------------------------|---------|----------|
| Roadway Excavation                | Cu. Yd. | 76       |
| Borrow (In Place)                 | Cu. Yd. | 1,080    |
| Aggregate Base, Class 2           | Cu. Yd. | 165      |
| Erosion Control (Rock Mulch)      | Cu. Yd. | 27       |
| Construction Surveying and Layout | Ĺ. Sum  | 1        |

The time allowed for the completion of the work included in this project will be 20 working days.

The Arizona Department of Transportation, in accordance with the provisions of Title VI of the Civil Rights Act of 1964 (78 Stat. 252.42 U.S.C. §§ 2000d-4) and the Regulations, hereby notifies all bidders that it will affirmatively ensure that any contract entered into pursuant to this advertisement, Disadvantaged Business Enterprises will be afforded full and fair opportunity to submit bids in response to this invitation and will not be discriminated against on the grounds of race, color, or national origin in consideration for an award.

Project plans, special provisions, and proposal pamphlets may be purchased in paper format from Contracts and Specifications Section, 1651 W. Jackson, Room 121F, Phoenix, AZ 85007-3217, (602) 712-7221. The cost is \$100, payable at time of order by cash, check, or money order. Please indicate whether a bid proposal package or a subcontractor/supplier set is desired. An additional fee of \$50 will be charged for each set of Special Provisions requested which is not accompanied by the purchase of a related set of project plans. Checks should be made payable to the Arizona Department of Transportation. We cannot guarantee mail delivery. No refund will be made for plans or specifications returned.

Contract documents and other project documents are available as electronic files, at no charge, from the Contracts and Specifications website, pursuant to Subsection 102.02 of the specifications. The Contracts and Specifications Current Advertisements website is located at: <a href="http://www.azdot.gov/business/ContractsandSpecifications/CurrentAdvertisements">http://www.azdot.gov/business/ContractsandSpecifications/CurrentAdvertisements</a>.

Documents should be available within one week following the advertisement for bids.

This project is eligible for electronic bidding.

Cross sections, earthwork quantity sheets, and other files and reports, if applicable, will be available on the Contracts and Specifications website.

To submit a valid bid, the bidder must (1) have prequalification from the Department as necessary for the project, and (2) be included on the project Plansholder List as a Prime. The Application for Contractor Prequalification may be obtained from the Contracts and Specifications website.

This contract is subject to the provisions of Arizona Revised Statutes Section 42-5075 -- Prime contracting classification; exemptions; definitions.

No award will be made to any contractor who is not a duly licensed contractor in accordance with Arizona Revised Statutes 32-1101 through 32-1170.03.

All labor employed on this project shall be paid in accordance with the minimum wage rates shown in the General Wage Decision. These rates have been determined in accordance with the requirements of the law and issued by the Secretary of Labor for this project. The wage scale is on file in Contracts and Specifications Section and copies may be obtained at all reasonable times.

A proposal guaranty in the form of either a certified or a cashier's check made payable to the State Treasurer of Arizona for not less than 10 percent of the amount of the bid or in the form of a surety (bid) bond for 10 percent of the amount of the bid shall accompany the proposal.

Surety (bid) bonds will be accepted only on the form provided by the Department and only from corporate sureties authorized to do business in Arizona.

Proposal pamphlets in paper format shall be submitted only in the envelope provided by the Department to:

Arizona Department of Transportation Infrastructure Delivery and Operations Division Contracts and Specifications Section 1651 West Jackson Street, Room 121F Phoenix, Arizona 85007-3217

Sealed bids will be received until the hour indicated and then publicly opened and read. No bids will be received after the time specified.

Questions and comments concerning the bid package for this project shall be directed to the individuals noted below:

| Engineering Specialist:  | JALAL KAMAL | Jkamal@azdot.gov |
|--------------------------|-------------|------------------|
| Construction Supervisor: | TOM ENGEL   | TEngel@azdot.gov |

STEVE BEASLEY, Manager Contracts & Specifications

0000 GH GGH SH57101C HRRP-GGH-0(205)T Project Advertised on: 9-14-2017 Page 1 of 2

ARIZONA DEPARTMENT OF TRANSPORTATION INFRASTRUCTURE DELIVERY AND OPERATIONS DIVISION CONTRACTS AND SPECIFICATIONS SECTION

# **BID RESULTS**

**Completion Date:** 

305 Working Days

The proposed work is located in La Paz County, in the City of Wenden on Alamo Road, between US 60 (milepost 0.00) and milepost 3.00. The work consists of repairing roadway shoulders using cement modified soil, constructing concrete ford walls, replacing existing asphaltic concrete, placing pavement markings, and other related work.

LOCAL LOCAL Item 1564 N. ALMA SCHOOL RD, SUITE #200 MESA, AZ 85201 PLOMOSA AND SALOME ROAD SouthWest District ALAMO ROAD US 60 - MP3.0 NorthWest District Address of Contractor Engineer Specialist : Patton Samuel James P.O. BOX 10789 GLENDALE, AZ 85318 Location P.O. BOX 63035 PHOENIX, AZ 85082 PO BOX 4356 PRESCOTT, AZ 86302 INTERMOUNTAIN WEST CIVIL CONSTRUCTORS, INC. Prequalification Required, COMBS CONSTRUCTION COMPANY, INC. Highway Termini Contractor Name D B A CONSTRUCTION INC. FANN CONTRACTING, INC Bid Opening Date : 10/27/2017, LA PAZ COUNTY LA PAZ COUNTY DEPARTMENT 0000 LA LLA SE59001C LLA-0-(207)T 0000 LA LLA SE58901C LLA-0-(206)T \$1,288,682.25 \$1,411,354.45 \$1,456,909.15 \$1,469,184.42 \$1,484,230.40 **Bid Amount** Project No. Rank N e

3820 W. Happy Valley Road, Ste. 141 #496 Giendale, AZ 85310

N.G.U CONTRACTING, INC.

\$1,535,555.00

ŝ

Printed: 10/30/2017

| 2    |
|------|
| of   |
| 2    |
| Page |
|      |

| Address of Contractor | 4720 E. Cotton Gin Loop, Suite 240 Phoenix, AZ 85040 |
|-----------------------|--|
| Contractor Name       | J. BANICKI CONSTRUCTION, INC.                        |
| Bid Amount            | \$1,732,210.00                                       |
| Rank                  | 9  |

Apparent Low Bidder is 9.5% Over Department Estimate (Difference = \$122,672.20)

## **ARIZONA DEPARTMENT OF TRANSPORTATION**

## SECOND ADVERTISEMENT FOR BIDS

BID OPENING: FRIDAY, OCTOBER 27, 2017, AT 11:00 A.M. (M.S.T.)

| TRACS NO      | 0000 LA LLA SE5890              | 1C                   |             |
|---------------|---------------------------------|----------------------|-------------|
| PROJ NO       | ER-LLA-0(206)T                  |                      |             |
| TERMINI       | LA PAZ COUNTY                   |                      |             |
| LOCATION      | ALAMO ROAD, US60                | – MP 3.0             |             |
| TRACS NO      | 0000 LA LLA SE5900 <sup>4</sup> | tC                   |             |
| PROJ NO       | ER-LLA-0(207)T                  |                      |             |
| TERMINI       | LA PAZ COUNTY                   |                      |             |
| LOCATION      | PLOMOSA ROAD, SR                | 72 – PLOMOSA MNT. PA | SS & SALOME |
|               | ROAD, CENTENNIAL                |                      |             |
| ROUTE NO.     | MILEPOST                        | DISTRICT             | ITEM NO.    |
| Alamo Road    | 0.00 to 3.00                    | SouthWest            | Local       |
| Plomosa Road  | 10.11 to 19.52                  |                      |             |
| Salome Road   | 2.72 to 16.05                   |                      |             |
| Galorito Rodu | 2.72 10 10.00                   |                      |             |

These projects are being re-advertised. Firms that already purchased or downloaded contract documents are instructed to destroy them as the contract documents have been revised. All bidders and subcontractors, previous or new, may download the project documents from the Contracts and Specifications Section's Website, or pick up the package from the Contracts and Specifications Section front desk for a fee. Contractors that previously registered online for the project are advised to register for the re-advertised project.

The amount programmed for this contract is \$1,789,000. The location and description of the proposed work and the representative items and approximate quantities are as follows:

The proposed work is located in La Paz County, in the City of Wenden on Alamo Road, between US 60 (milepost 0.00) and milepost 3.00. The work consists of repairing roadway shoulders using cement modified soil, constructing concrete ford walls, replacing existing asphaltic concrete, placing pavement markings, and other related work.

The proposed work is located in La Paz County on Plomosa Road, between milepost 10.11 and milepost 19.52, and on Salome Road, between milepost 2.72 and milepost 16.05. The work consists of repairing roadway shoulders using cement modified soil, and constructing concrete ford walls. Additional work involves removal of existing Asphaltic Concrete (AC) and replacing it with new AC, placing pavement markings, and other related work.

| REPRESENTATIVE ITEMS         | UNIT   | QUANTITY |
|------------------------------|--------|----------|
| Grading Roadway for Pavement | SQ.YD. | 3624     |
| Aggregate Base, Class 2      | CU.YD. | · 289    |

| Asphaltic Concrete Miscellaneous Structural | TON    | 865  |
|---|--------|------|
| Permanent Pavement Marking                  | L.FT.  | 3183 |
| Seeding Class II                            | ACRE   | 3    |
| Concrete Ford Wall (4' Depth)               | L.FT.  | 2034 |
| Concrete Ford Wall (6' Depth)               | L.FT.  | 84   |
| In-Situ Cement Modified Soil                | CY.YD. | 3151 |
| Construction Survey                         | L. SUM | 1    |

The time allowed for the completion of the work included in this project will be 305 working days.

The Arizona Department of Transportation, in accordance with the provisions of Title VI of the Civil Rights Act of 1964 (78 Stat. 252.42 U.S.C. §§ 2000d-4) and the Regulations, hereby notifies all bidders that it will affirmatively ensure that any contract entered into pursuant to this advertisement, Disadvantaged Business Enterprises will be afforded full and fair opportunity to submit bids in response to this invitation and will not be discriminated against on the grounds of race, color, or national origin in consideration for an award.

The minimum contract-specified goal for participation by Disadvantaged Business Enterprises in the work, as a percentage of the total amount bid, shall be 6.94.

Project plans, special provisions, and proposal pamphlets may be purchased in paper format from Contracts and Specifications Section, 1651 W. Jackson, Room 121F, Phoenix, AZ 85007-3217, (602) 712-7221. The cost is \$153, payable at time of order by cash, check, or money order. Please indicate whether a bid proposal package or a subcontractor/supplier set is desired. An additional fee of \$56 will be charged for each set of Special Provisions requested which is not accompanied by the purchase of a related set of project plans. Checks should be made payable to the Arizona Department of Transportation. We cannot guarantee mail delivery. No refund will be made for plans or specifications returned.

Contract documents and other project documents are available as electronic files, at no charge, from the Contracts and Specifications website, pursuant to Subsection 102.02 of the specifications. The Contracts and Specifications Current Advertisements website is located at:

http://www.azdot.gov/business/ContractsandSpecifications/CurrentAdvertisements.

Documents should be available within one week following the advertisement for bids.

This project is eligible for electronic bidding.

To submit a valid bid, the bidder must (1) have prequalification from the Department as necessary for the project, and (2) be included on the project Plansholder List as a Prime. The Application for Contractor Prequalification may be obtained from the Contracts and Specifications website.

This contract is subject to the provisions of Arizona Revised Statutes Section 42-5075 --Prime contracting classification; exemptions; definitions. No award will be made to any contractor who is not a duly licensed contractor in accordance with Arizona Revised Statutes 32-1101 through 32-1170.03.

All labor employed on this project shall be paid in accordance with the minimum wage rates shown in the General Wage Decision. These rates have been determined in accordance with the requirements of the law and issued by the Secretary of Labor for this project. The wage scale is on file in Contracts and Specifications Section and copies may be obtained at all reasonable times.

A proposal guaranty in the form of either a certified or a cashier's check made payable to the State Treasurer of Arizona for not less than 10 percent of the amount of the bid or in the form of a surety (bid) bond for 10 percent of the amount of the bid shall accompany the proposal.

Surety (bid) bonds will be accepted only on the form provided by the Department and only from corporate sureties authorized to do business in Arizona.

Proposal pamphlets in paper format shall be submitted only in the envelope provided by the Department to:

Arizona Department of Transportation Infrastructure Delivery and Operations Division Contracts and Specifications Section 1651 West Jackson Street, Room 121F Phoenix, Arizona 85007-3217

Sealed bids will be received until the hour indicated and then publicly opened and read. No bids will be received after the time specified.

Questions and comments concerning the bid package for this project shall be directed to the individuals noted below:

Engineering Specialist: Construction Supervisor: Sam Patton Jaime Hernandez spatton@azdot.gov jhernandez@azdot.gov

NY

STEVE BEASLEY, Manager Contracts & Specifications

LA LLA SE589001C / LA LLA SE59001C ER-LLA-0(206)T / ER-LLA-0(207)T PROJECT ADVERTISED ON: September 22, 2017

## ARIZONA DEPARTMENT OF TRANSPORTATION INFRASTRUCTURE DELIVERY AND OPERATIONS DIVISION CONTRACTS AND SPECIFICATIONS SECTION

# **BID RESULTS**

Completion Date:

200 Working Days

The proposed project is located in Maricopa County within the City of Avondale along McDowell Road from Dysart Road to Avondale Boulevard. The work includes the installation of conduit, pull boxes, fiber optic cabling, CCTV cameras, attaching conduit to the bridge crossing the Agua Fria River, and providing fiber optic connections to two traffic signal cabinets.

|         | Project No.                       | Highway Termini         | Location  |
|---------|-----------------------------------|-------------------------|---|
| 7W 0000 | 0000 MA AVN T003401C AVN-0-(224)T | CITY OF AVONDALE        | MCDOWELL RD - DYSART TO AVONDA Central District LOCAL |
| Rank    | Bid Amount                        | Contractor Name         | Address of Contractor                                 |
| -       | \$627,168.60                      | ROADWAY ELECTRIC, LLC   | 2035 W. MOUNTAIN VIEW ROAD PHOENIX, AZ 85021          |
| \$      | \$661,707.29                      | B & F CONTRACTING, INC. | 11011 N 23RD AVE PHOENIX, AZ 85029                    |
|         | \$689,240.80                      | DEPARTMENT              |   |
| ო       | \$852,765.55                      | MP NEXLEVEL, LLC        | 500 CO RD 37 E MAPLE LAKE, MN 55358                   |
| 4       | \$866,485.30                      | AJP ELECTRIC, INC.      | 11250 N. CAVE CREEK RD. PHOENIX, AZ 85020             |
| ŝ       | \$869,422.00                      | C S CONSTRUCTION, INC.  | 22023 N 20TH AVE SUITE A PHOENIX, AZ 85027            |

Bid Opening Date : 10/27/2017, Prequalification Required, Engineer Specialist : Mowery-Racz Thomas

Printed: 10/30/2017

| 2 |
|---|
| ď |
| 2 |
| ø |
| g |
| ۵ |
|   |

| Address of Contractor | 1830 W. BROADWAY RD. MESA, AZ 85202-1125 | nce = (\$62,072.20))   |
|-----------------------|--|--|
| Contractor Name       | CONTRACTORS WEST, INC. 1830 W. BROAD     | Apparent Low Bidder is 9.0% Under Department Estimate (Difference = (\$62,072.20)) |
| Bid Amount            | \$1,314,725.60                           | Api  |
| Rank                  | 9  |  |

## **ARIZONA DEPARTMENT OF TRANSPORTATION**

## ADVERTISEMENT FOR BIDS

BID OPENING: Friday, October 27, 2017, at 11:00 A.M. (M.S.T.)

| TRACS No:   | 0000 MA AVN T0034 01C                      |
|-------------|--|
| Project No: | CM-AVN-0(224)T                             |
| Termini:    | City of Avondale                           |
| Location:   | McDowell Rd., Dysart Rd. to Avondale Blvd. |

| ROUTE No. | MILEPOST | DISTRICT | ITEM No. |
|-----------|----------|----------|----------|
| N/A       | N/A      | CENTRAL  | LOCAL    |

The amount programmed for this contract is **\$881,500**. The location and description of the proposed work and the representative items and approximate quantities are as follows:

The proposed project is located in Maricopa County within the City of Avondale along McDowell Road from Dysart Road to Avondale Boulevard. The work includes the installation of conduit, pull boxes, fiber optic cabling, CCTV cameras, attaching conduit to the bridge crossing the Agua Fria River, and providing fiber optic connections to two traffic signal cabinets.

| REPRESENTATIVE ITEMS  | UNIT   | QUANTITY |
|---|--------|----------|
| Electrical Conduit; various sizes, configurations, & materials        | L. Ft. | 11,400   |
| Single Mode Fiber Optic Cable, 12 and 96 Fibers                       | L. Ft. | 11,500   |
| Installation of Department-Furnished Ethernet Switches                | EACH   | 2        |
| Installation of Department-Furnished CCTV Cameras                     | EACH   | 2        |
| Installation of Department-Furnished Jumper Cables/Termination Panels | EACH   | 2        |
| Construction Surveying and Layout                                     | L.SUM  | 1        |

The time allowed for the completion of the work included in this project will be 200 working days.

The Arizona Department of Transportation, in accordance with the provisions of Title VI of the Civil Rights Act of 1964 (78 Stat. 252.42 U.S.C. §§ 2000d-4) and the Regulations, hereby notifies all bidders that it will affirmatively ensure that any contract entered into pursuant to this advertisement, Disadvantaged Business Enterprises will be afforded full and fair opportunity to submit bids in response to this invitation and will not be discriminated against on the grounds of race, color, or national origin in consideration for an award.

Project plans, special provisions, and proposal pamphlets may be purchased in paper format from Contracts and Specifications Section, 1651 W. Jackson, Room 121F, Phoenix, AZ 85007-3217, (602) 712-7221. The cost is **\$100**, payable at time of order by cash, check, or money order. Please indicate whether a bid proposal package or a subcontractor/supplier set is desired. An additional fee of **\$50** will be charged for each set of Special Provisions requested which is not accompanied by the purchase of a related set of project plans. Checks should be made payable to the Arizona Department of Transportation. We cannot guarantee mail delivery. No refund will be made for plans or specifications returned.

Contract documents and other project documents are available as electronic files, at no charge, from the Contracts and Specifications website, pursuant to Subsection 102.02 of the specifications. The Contracts and Specifications Current Advertisements website is located at: http://www.azdot.gov/business/ContractsandSpecifications/CurrentAdvertisements.

Documents should be available within one week following the advertisement for bids.

This project is eligible for electronic bidding.

To submit a valid bid, the bidder must (1) have prequalification from the Department as necessary for the project, and (2) be included on the project Plansholder List as a Prime. The Application for Contractor Prequalification may be obtained from the Contracts and Specifications website.

This contract is subject to the provisions of Arizona Revised Statutes Section 42-5075 -- Prime contracting classification; exemptions; definitions.

No award will be made to any contractor who is not a duly licensed contractor in accordance with Arizona Revised Statutes 32-1101 through 32-1170.03.

All labor employed on this project shall be paid in accordance with the minimum wage rates shown in the General Wage Decision. These rates have been determined in accordance with the requirements of the law and issued by the Secretary of Labor for this project. The wage scale is on file in Contracts and Specifications Section and copies may be obtained at all reasonable times.

A proposal guaranty in the form of either a certified or a cashier's check made payable to the State Treasurer of Arizona for not less than 10 percent of the amount of the bid or in the form of a surety (bid) bond for 10 percent of the amount of the bid shall accompany the proposal.

Surety (bid) bonds will be accepted only on the form provided by the Department and only from corporate sureties authorized to do business in Arizona.

Proposal pamphlets in paper format shall be submitted only in the envelope provided by the Department to:

Arizona Department of Transportation Infrastructure Delivery and Operations Division Contracts and Specifications Section 1651 West Jackson Street, Room 121F Phoenix, Arizona 85007-3217

Sealed bids will be received until the hour indicated and then publicly opened and read. No bids will be received after the time specified.

Questions and comments concerning the bid package for this project shall be directed to the individuals noted below:

Engineering Specialist: Construction Supervisor: Thomas Mowery-Racz Girgis Girgis

tmowery-racz@azdot.gov ggirgis@azdot.gov

STEVE BEASLEY, Manager Contracts & Specifications

0000 MA AVN T0034 01C CM-AVN-0(224)T PROJECT ADVERTISED ON: September 15, 2017 Page 1 of 2

## ARIZONA DEPARTMENT OF TRANSPORTATION INFRASTRUCTURE DELIVERY AND OPERATIONS DIVISION CONTRACTS AND SPECIFICATIONS SECTION

# **BID RESULTS**

**Completion Date:** 

100 Working Days

The proposed work is located in Yuma County, on County 12th Street west of Avenue D. The work consists of bridge replacement. The work includes removal of the existing bridge and replacement with a 12' x 6' box culvert approximately 75 feet west of the existing structure, new AC pavement, pavement markings and other related work.

Bid Opening Date : 10/27/2017, Prequalification Required, Engineer Specialist : Vian Rashid

|      | Project No.                       | Highway Termini   | Location  | tern  |
|------|-----------------------------------|---|---|-------|
| ¥    | 0000 YU YYU SB45501C YYU-0-(208)T | YUMA COUNTY   | CO. 12TH ST AT AVE D BR# 8368 SouthWest District LOCAL-FA | AL-FA |
| Rank | Bid Amount                        | Contractor Name   | Address of Contractor                                     |       |
|      | \$638,245.00                      | C S CONSTRUCTION, INC.  | 22023 N 20TH AVE SUITE A PHOENIX, AZ 85027                | ]     |
|      | \$668,981.50                      | CEMEX CONSTRUCTION MATERIALS SOUTH, LLC. 2088 East 20th Street YUMA, AZ 85365 | 2088 East 20th Street YUMA, AZ 85365                      |       |
|      | \$720,813.75                      | DEPARTMENT  |   |       |
|      | \$739,739.00                      | J. BANICKI CONSTRUCTION, INC.   | 4720 E. Cotton Gin Loop, Suite 240 Phoenix, AZ 85040      |       |
|      | \$1,014,000.00                    | TECHNOLOGY CONSTRUCTION, INC.   | 5430 SIDE ROAD PRESCOTT, AZ 86301                         |       |
|      | \$1,107,480.65                    | HAYDON BUILDING CORP  | 4640 E. COTTON GIN LOOP PHOENIX, AZ 85040                 |       |
|      | \$1,195,737.30                    | PULICE CONSTRUCTION, INC.   | 2033 W. MOUNTAIN VIEW RD. PHOENIX, AZ 85021               |       |
|      |                                   |   |   |       |

Printed: 10/30/2017

.

| 2          |
|------------|
| ď          |
| 2          |
| <u>9</u> 6 |
|            |
| <u>6</u>   |
|            |

| Address of Contractor | 20430 N. 19TH AVENUE, SUITE B-100 PHOENIX, AZ 85027 |
|-----------------------|---|
| Contractor Name       | SOUTHWEST CONCRETE PAVING CO.                       |
| Bid Amount            | \$1,216,474.00                                      |
| Rank                  | 7   |

Apparent Low Bidder is 11.5% Under Department Estimate (Difference = (\$82,568.75))

## **ARIZONA DEPARTMENT OF TRANSPORTATION**

## **ADVERTISEMENT FOR BIDS**

## BID OPENING: FRIDAY, OCTOBER 27, 2017, AT 11:00 A.M. (M.S.T.)

| TRACS NO  | 0000 YU YYU SB455 0 | 10                   |          |
|-----------|---------------------|----------------------|----------|
| PROJ NO   | STBG-NHPP-YYU-0(20  | 78)T                 |          |
| TERMINI   | YUMA COUNTY         |                      |          |
| LOCATION  | COUNTY 12TH STREE   | ET AT AVENUE D BRIDG | E # 8368 |
| ROUTE NO. | MILEPOST            | DISTRICT             | ITEM NO. |
| N/A       | N/A ·               | SOUTHWEST            | LOCAL-FA |

The amount programmed for this contract is \$840,400.00. The location and description of the proposed work and the representative items and approximate quantities are as follows:

The proposed work is located in Yuma County, on County 12th Street west of Avenue D. The work consists of bridge replacement. The work includes removal of the existing bridge and replacement with a 12' x 6' box culvert approximately 75 feet west of the existing structure, new AC pavement, pavement markings and other related work.

| REPRESENTATIVE ITEMS                          | UNIT    | QUANTITY |
|---|---------|----------|
| Remove Bridge                                 | L.SUM   | 1        |
| Removal of Asphaltic Concrete Pavement        | SQ.YD   | 790      |
| Roadway Excavation                            | CU.YD   | 337      |
| Drainage Excavation                           | CU.YD   | 1,078    |
| Structural Excavation                         | CU,YD   | 1,030    |
| Structure Backfill                            | CU.YD   | 700      |
| Borrow (In Place)                             | CU.YD   | 1,057    |
| Aggregate Base, Class 2                       | CU.YD 👒 | 323      |
| Asphaltic Concrete (Miscellaneous Structural) | TON     | 180      |
| Structural Concrete (Class S) (F'C = 4,000)   | CU.YD   | 287      |
| Reinforcing Steel                             | LB      | 31,350   |
| Permanent Pavement Marking (Painted) (W&Y)    | L.FT    | 2,416    |
| Erosion Control (Rock Mulch)(Gradation C)     | CU.YD   | 178      |
| Concrete Channel Lining (4")                  | SQ.YD   | 1,360    |
| Force Account Work (On-Site Biologist)        | L.SUM   | 1        |
| Force Account Work (Bat Survey and Exclusion) | L.SUM   | 1        |
| Force Account Work (Burrowing Owl Relocation) | L.SUM   | 1        |
| Force Account Work (Dewatering)               | L.SUM   | 1        |
| Miscellaneous Work (Maintain Canal Flow)      | L.SUM   | 1        |
| Construction Survey and Layout                | L.SUM   | 1        |

The time allowed for the completion of the work included in this project will be 100 working days.

The Arizona Department of Transportation, in accordance with the provisions of Title VI of the Civil Rights Act of 1964 (78 Stat. 252.42 U.S.C. §§ 2000d-4) and the Regulations, hereby notifies all bidders that it will affirmatively ensure that any contract entered into

pursuant to this advertisement, Disadvantaged Business Enterprises will be afforded full and fair opportunity to submit bids in response to this invitation and will not be discriminated against on the grounds of race, color, or national origin in consideration for an award.

The minimum contract-specified goal for participation by Disadvantaged Business Enterprises in the work, as a percentage of the total amount bid, shall be 4.01.

Project plans, special provisions, and proposal pamphlets may be purchased in paper format from Contracts and Specifications Section, 1651 W. Jackson, Room 121F, Phoenix, AZ 85007-3217, (602) 712-7221. The cost is \$100, payable at time of order by cash, check, or money order. Please indicate whether a bid proposal package or a subcontractor/supplier set is desired. An additional fee of \$50 will be charged for each set of Special Provisions requested which is not accompanied by the purchase of a related set of project plans. Checks should be made payable to the Arizona Department of Transportation. We cannot guarantee mail delivery. No refund will be made for plans or specifications returned.

Contract documents and other project documents are available as electronic files, at no charge, from the Contracts and Specifications website, pursuant to Subsection 102.02 of the specifications. The Contracts and Specifications Current Advertisements website is located at:

http://www.azdot.gov/business/ContractsandSpecifications/CurrentAdvertisements.

Documents should be available within one week following the advertisement for bids.

This project is eligible for electronic bidding.

Cross sections, earthwork quantity sheets, and other files and reports, if applicable, will be available on the Contracts and Specifications website.

To submit a valid bid, the bidder must (1) have prequalification from the Department as necessary for the project, and (2) be included on the project Plansholder List as a Prime. The Application for Contractor Prequalification may be obtained from the Contracts and Specifications website.

This contract is subject to the provisions of Arizona Revised Statutes Section 42-5075 --Prime contracting classification; exemptions; definitions.

No award will be made to any contractor who is not a duly licensed contractor in accordance with Arizona Revised Statutes 32-1101 through 32-1170.03.

All labor employed on this project shall be paid in accordance with the minimum wage rates shown in the General Wage Decision. These rates have been determined in accordance with the requirements of the law and issued by the Secretary of Labor for this project. The wage scale is on file in Contracts and Specifications Section and copies may be obtained at all reasonable times.

A proposal guaranty in the form of either a certified or a cashier's check made payable to the State Treasurer of Arizona for not less than 10 percent of the amount of the bid or

in the form of a surety (bid) bond for 10 percent of the amount of the bid shall accompany the proposal.

Surety (bid) bonds will be accepted only on the form provided by the Department and only from corporate sureties authorized to do business in Arizona.

Proposal pamphlets in paper format shall be submitted only in the envelope provided by the Department to:

Arizona Department of Transportation Infrastructure Delivery and Operations Division Contracts and Specifications Section 1651 West Jackson Street, Room 121F Phoenix, Arizona 85007-3217

Sealed bids will be received until the hour indicated and then publicly opened and read. No bids will be received after the time specified.

Questions and comments concerning the bid package for this project shall be directed to the individuals noted below:

Engineering Specialist: Construction Supervisor: Vian Rashid Jaime Hernandez (VRashid@azdot.gov) (JHernandez@azdot.gov)

 $\infty$ 

STEVE BEASLEY, Manager Contracts & Specifications

0000 YU YYU SB455 01C STBG-YYU-0(208)T PROJECT ADVERTISED ON: 09/21/2017 Page 1 of 2

### ARIZONA DEPARTMENT OF TRANSPORTATION INFRASTRUCTURE DELIVERY AND OPERATIONS DIVISION CONTRACTS AND SPECIFICATIONS SECTION

# **BID RESULTS**

**Completion Date:** 

110 Working Days

The proposed scour retrofit project is located on US 180 in Apache County, southeast of the Town of Holbrook between MP 331.40 and MP 331.51. The scour retrofit and deck rehabilitation work will be performed on the Milky Wash Bridge. The work includes constructing concrete floor underneath the existing bridge Milky Wash Bridge (Str. # 1551), deck surface repair, guard rail, shotcrete and other related work.

|        | Project No.                      | Highway Termini                         | Location  |
|--------|----------------------------------|---|---|
| 180 AP | 180 AP 331 H862901C 180-B-(207)T | HOLBROOK-SPRINGERVILLE HIGHWAY (US 180) | MILKY WASH BRIDGE (STR # 1551) NorthEast District 19916     |
| Rank   | Bid Amount                       | Contractor Name                         | Address of Contractor                                       |
|        | \$777,566.84                     | DEPARTMENT                              |   |
| -      | \$840,157.00                     | C S CONSTRUCTION, INC.                  | 22023 N 20TH AVE SUITE A PHOENIX, AZ 85027                  |
| 0      | \$894,870.10                     | SHOW LOW CONSTRUCTION, INC.             | 1801 WEST DEUCE OF CLUBS, SUITE 300 SHOW LOW, AZ 85901      |
| ო      | \$909,725.15                     | N.G.U CONTRACTING, INC.                 | 3820 W. Happy Valley Road, Ste. 141 #496 Giendale, AZ 85310 |
| 4      | \$996,208.47                     | J. BANICKI CONSTRUCTION, INC.           | 4720 E. Cotton Gin Loop, Suite 240 Phoenix, AZ 85040        |
| ŝ      | 00.777,796\$                     | VASTCO, INC.                            | 425 INDUSTRIAL DRIVE CHINO VALLEY, AZ 86323                 |

Engineer Specialist : Ghorbani Mahmood Prequalification Required, Bid Opening Date : 10/27/2017,

Printed: 10/30/2017

| 2    |
|------|
| ď    |
| 2    |
| Page |

| Rank | Bid Amount     | Contractor Name               | Address of Contractor                               |
|------|----------------|-------------------------------|---|
| 9    | \$1,147,568.00 | SOUTHWEST CONCRETE PAVING CO. | 20430 N. 19TH AVENUE, SUITE B-100 PHOENIX, AZ 85027 |

# Apparent Low Bidder is 8.0% Over Department Estimate (Difference = \$62,590.16)

### ADVERTISEMENT FOR BIDS

BID OPENING: FRIDAY, OCTOBER 27, 2017, AT 11:00 A.M. (M.S.T.)

| TRACS NO | 180 AP 331 H862901C                     |
|----------|---|
| PROJ NO  | STBGP-180-B(207)T                       |
| TERMINI  | HOLBROOK-SPRINGERVILLE HIGHWAY (US 180) |
| LOCATION | MILKY WASH BRIDGE, STR. # 1551          |

| ROUTE NO. | MILEPOST         | DISTRICT  | ITEM NO. |
|-----------|------------------|-----------|----------|
| US 180    | 331.40 to 331.51 | NORTHEAST | 19916    |

The amount programmed for this contract is \$700,000. The location and description of the proposed work and the representative items and approximate quantities are as follows:

The proposed scour retrofit project is located on US 180 in Apache County, southeast of the Town of Holbrook between MP 331.40 and MP 331.51. The scour retrofit and deck rehabilitation work will be performed on the Milky Wash Bridge. The work includes constructing concrete floor underneath the existing bridge Milky Wash Bridge (Str. # 1551), deck surface repair, guard rail, shotcrete and other related work.

| REPRESENTATIVE ITEMS<br>Remove Bridge Railing        | UNIT<br>L. Ft. | QUANTITY<br>238 |
|--|----------------|-----------------|
| Remove Bridge Deck Surface( Mechanical Milling)      | Sq. Yd.        | 718             |
| Structural Excavation                                | Cu.Yd.         | 917             |
| F-Shape Bridge Concrete Barrier and Transition (34") | L. Ft.         | 323             |
| Bridge Repair ( Polyester Concrete Overlay)          | Sq. Yd.        | 718             |
| Thrie-Beam Guard Rail                                | Each           | 4               |
| Structure Concrete(Class S)(f'c= 3000)               | Cu.Yd.         | 120             |
| Reinforcing Steel                                    | Lb.            | 10,000          |
| Place Dowels   | Each           | 808             |
| Riprap (Dumped D <sub>50</sub> = 6")                 | Cu. Yd.        | 100             |
| Shotcrete 4"   | Sq. Yd.        | 440             |
| Permanent Pavement Marking (Painted W & Y)           | L. Ft.         | 4,200           |
| Dual Component Pavement Marking (W & Y Epoxy)        | L. Ft.         | 6,300           |
| Seeding (Class II)                                   | Acre           | 2               |
| Construction Surveying & Layout                      | L.Sum          | 1               |

The time allowed for the completion of the work included in this project will be 110 working days.

The Arizona Department of Transportation, in accordance with the provisions of Title VI of the Civil Rights Act of 1964 (78 Stat. 252.42 U.S.C. §§ 2000d-4) and the Regulations, hereby notifies all bidders that it will affirmatively ensure that any contract entered into pursuant to this advertisement, Disadvantaged Business Enterprises will be afforded full

and fair opportunity to submit bids in response to this invitation and will not be discriminated against on the grounds of race, color, or national origin in consideration for an award.

The minimum contract-specified goal for participation by Disadvantaged Business Enterprises in the work, as a percentage of the total amount bid, shall be 5.55.

Project plans, special provisions, and proposal pamphlets may be purchased in paper format from Contracts and Specifications Section, 1651 W. Jackson, Room 121F, Phoenix, AZ 85007-3217, (602) 712-7221. The cost is \$100, payable at time of order by cash, check, or money order. Please indicate whether a bid proposal package or a subcontractor/supplier set is desired. An additional fee of \$65 will be charged for each set of Special Provisions requested which is not accompanied by the purchase of a related set of project plans. Checks should be made payable to the Arizona Department of Transportation. We cannot guarantee mail delivery. No refund will be made for plans or specifications returned.

Contract documents and other project documents are available as electronic files, at no charge, from the Contracts and Specifications website, pursuant to Subsection 102.02 of the specifications. The Contracts and Specifications Current Advertisements website is located at:

http://www.azdot.gov/business/ContractsandSpecifications/CurrentAdvertisements.

Documents should be available within one week following the advertisement for bids.

This project is eligible for electronic bidding.

To submit a valid bid, the bidder must (1) have prequalification from the Department as necessary for the project, and (2) be included on the project Plansholder List as a Prime. The Application for Contractor Prequalification may be obtained from the Contracts and Specifications website.

This contract is subject to the provisions of Arizona Revised Statutes Section 42-5075 ---Prime contracting classification; exemptions; definitions.

No award will be made to any contractor who is not a duly licensed contractor in accordance with Arizona Revised Statutes 32-1101 through 32-1170.03.

All labor employed on this project shall be paid in accordance with the minimum wage rates shown in the General Wage Decision. These rates have been determined in accordance with the requirements of the law and issued by the Secretary of Labor for this project. The wage scale is on file in Contracts and Specifications Section and copies may be obtained at all reasonable times.

A proposal guaranty in the form of either a certified or a cashier's check made payable to the State Treasurer of Arizona for not less than 10 percent of the amount of the bid or in the form of a surety (bid) bond for 10 percent of the amount of the bid shall accompany the proposal.

Surety (bid) bonds will be accepted only on the form provided by the Department and only from corporate sureties authorized to do business in Arizona.

Proposal pamphlets shall be submitted only in the envelope provided by the Department to:

Arizona Department of Transportation Intermodal Transportation Division Contracts and Specifications Section 1651 West Jackson Street, Room 121F Phoenix, Arizona 85007-3217

Sealed bids will be received until the hour indicated and then publicly opened and read. No bids will be received after the time specified.

Questions and comments concerning the bid package shall be directed to the individuals noted below:

Engineering Specialist: Construction Supervisor: Mahmood Ghorbani Elaine Leavens MGhorbani@azdot.gov ELeavens@azdot.gov

(XU80

STEVE BEASLEY, Engineer-Manager Contracts & Specifications Section

180 AP 331 H862901C STBGP-180-B(207)T Project Advertised on: 09/20/2017 M. G

### ARIZONA DEPARTMENT OF TRANSPORTATION INFRASTRUCTURE DELIVERY AND OPERATIONS DIVISION CONTRACTS AND SPECIFICATIONS SECTION

### **BID RESULTS**

Completion Date:

140 Calendar Days

The proposed work for project is located on eight state routes within Maricopa County SR 238, SR 84, SR 87, Pima County SR 86, SR 82, SR 83, Pinal County SR 77, and Cochise County SR 80. The work consists of installing pavement marking, rumble strips, applying a fog coat, and restriping the areas where the rumble strips were installed with permanent paint and thermoplastic and other related work.

Engineer Specialist : Ghorbani Mahmood Prequalification Required, Bid Opening Date : 10/27/2017,

|          | Project No.                  | Highway Termini              | Location   | ltern |
|----------|------------------------------|------------------------------|--|-------|
| UN 999 F | UN 999 F002001C 999-A-(501)T | STATEWIDE                    | SC & CENT. DIST V. LOCATIONS SouthCent District 70 | 70117 |
| Rank     | Biđ Amount                   | Contractor Name              | Address of Contractor                              |       |
|          | \$377,657.00                 | DEPARTMENT                   |  |       |
| -        | \$408,587.15                 | SUNLINE CONTRACTING, LLC 820 | 820 N 17TH AVENUE PHOENIX, AZ 85007                |       |
| 0        | \$443,157.18                 | PAVEMENT MARKING, INC.       | 8949 SOUTH BECK AVE TEMPE, AZ 85284                |       |
|          |                              |                              |  |       |

Apparent Low Bidder is 8.2% Over Department Estimate (Difference = \$30,930.15)

### ADVERTISEMENT FOR BIDS

BID OPENING: FRIDAY, OCTOBER 27, 2017, AT 11:00 A.M. (M.S.T.)

| TRACS NO | 999 SW 000 F002001C                         |
|----------|---|
| PROJ NO  | HSIP-999-A(501)T                            |
| TERMINI  | STATEWIDE                                   |
| LOCATION | SOUTHCENTRAL AND CENTRAL DISTRICTS, VARIOUS |

| ROUTE NO. | MILEPOST          | DISTRICT     | ITEM NO. |
|-----------|-------------------|--------------|----------|
| STATEWIDE | VARIOUS LOCATIONS | CENTRAL &    | 70118    |
|           |                   | SOUTHCENTRAL |          |

The amount programmed for this contract is \$481,883. The location and description of the proposed work and the representative items and approximate quantities are as follows:

The proposed work for project is located on eight state routes within Maricopa County SR 238, SR 84, SR 87, Pima County SR 86, SR 82, SR 83, Pinal County SR 77, and Cochise County SR 80. The work consists of installing pavement marking, rumble strips, applying a fog coat, and restriping the areas where the rumble strips were installed with permanent paint and thermoplastic and other related work.

| REPRESENTATIVE ITEMS                                    | UNIT   | QUANTITY |
|---|--------|----------|
| Fog Coat  | Ton    | 20       |
| Blotter Material  | Ton    | 59       |
| Pavement Marking (White Sprayed Thermoplastic 0.090")   | L. Ft. | 114,919  |
| Pavement Marking (Yellow Extruded Thermoplastic 0.090") | L. Ft. | 185,100  |
| Permanent Pavement Marking (Painted W & Y)              | L. Ft. | 200,014  |
| Ground-in-Rumble(6 & 8 Inch)                            | L. Ft. | 281,429  |
| Construction Surveying & Layout                         | L.Sum  | 1        |

The time allowed for the completion of the work included in this project will be 140 calendar days.

The Arizona Department of Transportation, in accordance with the provisions of Title VI of the Civil Rights Act of 1964 (78 Stat. 252.42 U.S.C. §§ 2000d-4) and the Regulations, hereby notifies all bidders that it will affirmatively ensure that any contract entered into pursuant to this advertisement, Disadvantaged Business Enterprises will be afforded full and fair opportunity to submit bids in response to this invitation and will not be discriminated against on the grounds of race, color, or national origin in consideration for an award.

Project plans, special provisions, and proposal pamphlets may be purchased from Contracts and Specifications Section, 1651 W. Jackson, Room 121F, Phoenix, AZ 85007-3217, (602) 712-7221. Plans and bidding documents should be available for sale to bidders within one week following the advertisement for bids. The cost is \$100.00

payable at time of order by cash, check or money order. Please indicate whether a bid proposal package or a subcontractor/supplier set is desired. An additional fee of \$50.00 will be charged for each set of Special Provisions requested which is not accompanied by the purchase of a related set of project plans. Checks should be made payable to the Arizona Department of Transportation. We cannot guarantee mail delivery. No refund will be made for plans and specifications returned.

Contract documents and other project documents are available as electronic files, at no charge, from the Contracts and Specifications website, pursuant to Subsection 102.02 of the specifications. The Contracts and Specifications Current Advertisements website is located at:

http://www.azdot.gov/business/ContractsandSpecifications/CurrentAdvertisements.

Documents should be available within one week following the advertisement for bids.

This project is eligible for electronic bidding.

To submit a valid bid, the bidder must (1) have prequalification from the Department as necessary for the project, and (2) be included on the project Plansholder List as a Prime. The Application for Contractor Prequalification may be obtained from the Contracts and Specifications website.

This contract is subject to the provisions of Arizona Revised Statutes Section 42-5075 --Prime contracting classification; exemptions; definitions.

No award will be made to any contractor who is not a duly licensed contractor in accordance with Arizona Revised Statutes 32-1101 through 32-1170.03.

All labor employed on this project shall be paid in accordance with the minimum wage rates shown in the General Wage Decision. These rates have been determined in accordance with the requirements of the law and issued by the Secretary of Labor for this project. The wage scale is on file in Contracts and Specifications Section and copies may be obtained at all reasonable times.

A proposal guaranty in the form of either a certified or a cashier's check made payable to the State Treasurer of Arizona for not less than 10 percent of the amount of the bid or in the form of a surety (bid) bond for 10 percent of the amount of the bid shall accompany the proposal.

Surety (bid) bonds will be accepted only on the form provided by the Department and only from corporate sureties authorized to do business in Arizona.

Proposal pamphlets shall be submitted only in the envelope provided by the Department to:

Arizona Department of Transportation Intermodal Transportation Division Contracts and Specifications Section 1651 West Jackson Street, Room 121F Phoenix, Arizona 85007-3217

Sealed bids will be received until the hour indicated and then publicly opened and read. No bids will be received after the time specified.

Questions and comments concerning the bid package shall be directed to the individuals noted below:

Engineering Specialist: Construction Supervisor: Mahmood Ghorbani Daniel Casmer MGhorbani@azdot.gov DCasmer@azdot.gov

STEVE BEASLEY, Engineer-Manager Contracts & Specifications Section

999 SW 000 F002001C HSIP-999-A(501)T Project Advertised on: 09/15/2017 M. G

Printed: 8/14/2017

Page 1 of 1

INFRASTRUCTURE DELIVERY AND OPERATIONS DIVISION ARIZONA DEPARTMENT OF TRANSPORTATION CONTRACTS AND SPECIFICATIONS SECTION

### **BID RESULTS**

Completion Date:

120 Working Days

The proposed Reconstruct East Bonita Street work is located in Gila County within the Town of Payson along East Bonita Street from SR 87 to Bentley Street. The approximate length of the project is 0.56 miles. The work consists of reconstructing East Bonita Street, installing a new bike lane in each direction, constructing new turnout-style driveways, installing a new storm drain system, new signing, pavement markings, and other related work.

Engineer Specialist : Richter Richard

Prequalification Required,

Bid Opening Date : 8/11/2017,

Local-FA Item 1564 N. ALMA SCHOOL RD, SUITE #200 MESA, AZ 85201 BONITA ST: SR 87 to BENTLEY NorthCent District Address of Contractor 1831 NORTH ROCHESTER MESA, AZ 85205 Location ш INTERMOUNTAIN WEST CIVIL CONSTRUCTORS, INC. VISUS ENGINEERING CONSTRUCTION, INC. Highway Termini Contractor Name TOWN OF PAYSON DEPARTMENT 0000 Gi PAY SZ06801C PAY-0-(203)T Bid Amount \$1,010,000.00 \$1,297,667.97 Project No. Rank

Apparent Low Bidder is 28.5% Over Department Estimate (Difference = \$287,667.97)

4720 E. Cotton Gin Loop, Suite 240 Phoenix, AZ 85040

J. BANICKI CONSTRUCTION, INC.

\$1,399,069.00

က

\$1,339,000.00

2

### ADVERTISEMENT FOR BIDS

### BID OPENING: FRIDAY, AUGUST 11, 2017, AT 11:00 A.M. (M.S.T.)

| TRACS NO  | 0000 GI PAY SZ06801 | IC                |
|-----------|---------------------|-------------------|
| PROJ NO   | STP-PAY-0(203)T     |                   |
| TERMINI   | TOWN OF PAYSON      |                   |
| LOCATION  | E BONITA ST: SR 87  | TO BENTLEY STREET |
|           |                     | DISTRICT          |
| ROUTE NO. | MILEPOST            | DISTRICT          |
| N/A       | N/A                 | NORTHCENTRAL      |

The amount programmed for this contract is \$1,296,000. The location and description of the proposed work and the representative items and approximate quantities are as follows:

The proposed Reconstruct East Bonita Street project is located in Gila County within the Town of Payson along East Bonita Street from SR 87 to Bentley Street. The approximate length of the project is 0.56 miles. The work consists of reconstructing East Bonita Street, installing bike lane in each direction, constructing turnout-style driveways, installing a storm drain system, signing, pavement markings, and other related work.

| REPRESENTATIVE ITEMS                  | UNIT   | QUANTITY |
|---------------------------------------|--------|----------|
| Removal of Asphalt Concrete Pavement  | Sq.Yd. | 7,936    |
| Roadway Excavation                    | Cu.Yd. | 387      |
| Borrow                                | Cu.Yd. | 638      |
| Aggregate Base, Class 2               | Cu.Yd. | 233      |
| Crack Sealing                         | L.Ft.  | 2,040    |
| Asphaltic Concrete (Misc. Structural) | Ton    | 238      |
| Storm Drain Pipe (18") (HDPE)         | L.Ft.  | 117      |
| Flagging Services                     | Hour   | 100      |
| Pavement Marking (Thermoplastic)      | L.Ft.  | 969      |
| Seeding (Class 2)                     | Acre   | 1        |
| Concrete Curb and Gutter              | L.Ft.  | 1,702    |
| Concrete Sidewalk                     | Sq.Ft. | 12,172   |
| Construction Surveying and Layout     | L.Sum  | 1        |

The time allowed for the completion of the work included in this project will 120 working days.

The contract includes an abbreviated period for execution of contract and start of work.

The Arizona Department of Transportation, in accordance with the provisions of Title VI of the Civil Rights Act of 1964 (78 Stat. 252.42 U.S.C. §§ 2000d-4) and the Regulations, hereby notifies all bidders that it will affirmatively ensure that any contract entered into pursuant to this advertisement, Disadvantaged Business Enterprises will be afforded full and fair opportunity to submit bids in response to this invitation and will not be

ITEM NO. LOCAL-FA discriminated against on the grounds of race, color, or national origin in consideration for an award.

The minimum contract-specified goal for participation by Disadvantaged Business Enterprises in the work, as a percentage of the total amount bid, shall be 10.76%.

Project plans, special provisions, and proposal pamphlets may be purchased in paper format from Contracts and Specifications Section, 1651 W. Jackson, Room 121F, Phoenix, AZ 85007-3217, (602) 712-7221. The cost is \$61.00, payable at time of order by cash, check, or money order. Please indicate whether a bid proposal package or a subcontractor/supplier set is desired. An additional fee of \$5.00 will be charged for each set of Special Provisions requested which is not accompanied by the purchase of a related set of project plans. Checks should be made payable to the Arizona Department of Transportation. We cannot guarantee mail delivery. No refund will be made for plans or specifications returned.

Contract documents and other project documents are available as electronic files, at no charge, from the Contracts and Specifications website, pursuant to Subsection 102.02 of the specifications. The Contracts and Specifications Current Advertisements website is located at:

http://www.azdot.gov/business/ContractsandSpecifications/CurrentAdvertisements.

Documents should be available within one week following the advertisement for bids.

This project is eligible for electronic bidding.

Cross sections, earthwork quantity sheets, and other files and reports, if applicable, will be available on the Contracts and Specifications website.

To submit a valid bid, the bidder must (1) have prequalification from the Department as necessary for the project, and (2) be included on the project Plansholder List as a Prime. The Application for Contractor Prequalification may be obtained from the Contracts and Specifications website.

This contract is subject to the provisions of Arizona Revised Statutes Section 42-5075 --Prime contracting classification; exemptions; definitions.

No award will be made to any contractor who is not a duly licensed contractor in accordance with Arizona Revised Statutes 32-1101 through 32-1170.03.

All labor employed on this project shall be paid in accordance with the minimum wage rates shown in the General Wage Decision. These rates have been determined in accordance with the requirements of the law and issued by the Secretary of Labor for this project. The wage scale is on file in Contracts and Specifications Section and copies may be obtained at all reasonable times.

A proposal guaranty in the form of either a certified or a cashier's check made payable to the State Treasurer of Arizona for not less than 10 percent of the amount of the bid or in the

Surety (bid) bonds will be accepted only on the form provided by the Department and only from corporate sureties authorized to do business in Arizona.

Proposal pamphlets in paper format shall be submitted only in the envelope provided by the Department to:

Arizona Department of Transportation Infrastructure Delivery and Operations Division Contracts and Specifications Section 1651 West Jackson Street, Room 121F Phoenix, Arizona 85007-3217

Sealed bids will be received until the hour indicated and then publicly opened and read. No bids will be received after the time specified.

Questions and comments concerning the bid package for this project shall be directed to the individuals noted below:

Engineering Specialist: Construction Supervisor: Rik Richter Tom Goodman RRichter@azdot.gov TGoodman@azdot.gov

STEVE BEASLEY, Manager Contracts & Specifications

0000 GI PAY SZ06801C STP-PAY-0(203)T PROJECT ADVERTISED: June 27, 2017 Page 1 of 1

INFRASTRUCTURE DELIVERY AND OPERATIONS DIVISION ARIZONA DEPARTMENT OF TRANSPORTATION CONTRACTS AND SPECIFICATIONS SECTION

# **BID RESULTS**

110 Working Days **Completion Date:** 

The proposed sign panel replacement project is located in City of Avondale in Maricopa County. The work consists of removing and replacing existing sign panels and other related work.

Engineer Specialist : Vian Rashid Bid Opening Date : 10/6/2017, Prequalification Required,

|            | Project No.                       | Highway Termini                                       | Location                                     |
|------------|-----------------------------------|---|--|
| 0000 MA AV | 0000 MA AVN T000901C AVN-0-(223)T | CITY OF AVONDALE                                      | VARIOUS LOCATIONS Central District LOCAL     |
| Rank       | Bid Amount                        | Contractor Name                                       | Address of Contractor                        |
| -          | \$199,725.60                      | STORMWATER PLANS, LLC dba SWP<br>CONTRACTING & PAVING | 5624 N. 54TH AVENUE GLENDALE, AZ 85301       |
| 2          | \$216,631.20                      | ABBCO SIGN GROUP, INC.                                | 8557 W. POTTER DRIVE PEORIA, AZ 85382        |
| ы          | \$227,929.70                      | SUNLINE CONTRACTING, LLC                              | 820 N 17TH AVENUE PHOENIX, AZ 85007          |
|            | \$284,615.70                      | DEPARTMENT  |  |
| 4          | \$309,995.00                      | ROADWAY ELECTRIC, LLC                                 | 2035 W. MOUNTAIN VIEW ROAD PHOENIX, AZ 85021 |
|            | Api                               | Apparent Low Bidder is 29.8% Under Departme           | 29.8%  |

### ADVERTISEMENT FOR BIDS

### BID OPENING: FRIDAY, OCTOBER 06, 2017, AT 11:00 A.M. (M.S.T.)

| TRACS NO  | 0000 MA AVN T0009 01C |          |          |
|-----------|-----------------------|----------|----------|
| PROJ NO   | HSIP-AVN-0(223)T      |          |          |
| TERMINI   | CITY OF AVONDALE      |          |          |
| LOCATION  | VARIOUS LOCATIONS     |          |          |
|           |                       |          |          |
| ROUTE NO. | MILEPOST              | DISTRICT | ITEM NO. |
| N/A       | N/A                   | CENTRAL  | LOCAL-FA |

The amount programmed for this contract is \$348,600.00. The location and description of the proposed work and the representative items and approximate quantities are as follows:

The proposed sign panel replacement project is located in City of Avondale in Maricopa County. The work consists of removing and replacing existing sign panels and other related work.

| REPRESENTATIVE ITEMS                     | UNIT   | QUANTITY |
|--|--------|----------|
| Remove (Sign Panel)                      | EACH   | 535      |
| Warning, Marker or Regulatory Sign Panel | SQ. FT | 11,700   |

The time allowed for the completion of the work included in this project will be 110 working days.

The Arizona Department of Transportation, in accordance with the provisions of Title VI of the Civil Rights Act of 1964 (78 Stat. 252.42 U.S.C. §§ 2000d-4) and the Regulations, hereby notifies all bidders that it will affirmatively ensure that any contract entered into pursuant to this advertisement, Disadvantaged Business Enterprises will be afforded full and fair opportunity to submit bids in response to this invitation and will not be discriminated against on the grounds of race, color, or national origin in consideration for an award.

Project plans, special provisions, and proposal pamphlets may be purchased in paper format from Contracts and Specifications Section, 1651 W. Jackson, Room 121F, Phoenix, AZ 85007-3217, (602) 712-7221. The cost is \$38, payable at time of order by cash, check, or money order. Please indicate whether a bid proposal package or a subcontractor/supplier set is desired. An additional fee of \$5 will be charged for each set of Special Provisions requested which is not accompanied by the purchase of a related set of project plans. Checks should be made payable to the Arizona Department of Transportation. We cannot guarantee mail delivery. No refund will be made for plans or specifications returned.

Contract documents and other project documents are available as electronic files, at no charge, from the Contracts and Specifications website, pursuant to Subsection 102.02 of the specifications. The Contracts and Specifications Current Advertisements website is located at: <a href="http://www.azdot.gov/business/ContractsandSpecifications/CurrentAdvertisements">http://www.azdot.gov/business/ContractsandSpecifications</a>.

Documents should be available within one week following the advertisement for bids.

This project is eligible for electronic bidding.

To submit a valid bid, the bidder must (1) have prequalification from the Department as necessary for the project, and (2) be included on the project Plansholder List as a Prime. The

Application for Contractor Prequalification may be obtained from the Contracts and Specifications website.

This contract is subject to the provisions of Arizona Revised Statutes Section 42-5075 -- Prime contracting classification; exemptions; definitions.

No award will be made to any contractor who is not a duly licensed contractor in accordance with Arizona Revised Statutes 32-1101 through 32-1170.03.

All labor employed on this project shall be paid in accordance with the minimum wage rates shown in the General Wage Decision. These rates have been determined in accordance with the requirements of the law and issued by the Secretary of Labor for this project. The wage scale is on file in Contracts and Specifications Section and copies may be obtained at all reasonable times.

A proposal guaranty in the form of either a certified or a cashier's check made payable to the State Treasurer of Arizona for not less than 10 percent of the amount of the bid or in the form of a surety (bid) bond for 10 percent of the amount of the bid shall accompany the proposal.

Surety (bid) bonds will be accepted only on the form provided by the Department and only from corporate sureties authorized to do business in Arizona.

Proposal pamphlets in paper format shall be submitted only in the envelope provided by the Department to:

Arizona Department of Transportation Infrastructure Delivery and Operations Division Contracts and Specifications Section 1651 West Jackson Street, Room 121F Phoenix, Arizona 85007-3217

Sealed bids will be received until the hour indicated and then publicly opened and read. No bids will be received after the time specified.

Questions and comments concerning the bid package for this project shall be directed to the individuals noted below:

Engineering Specialist: Construction Supervisor: Vian Rashid Michael Rigby (vrashid@azdot.gov) (mrigby@azdot.gov)

STEVE BEASLEY, Manager Contracts & Specifications

0000 MA AVN T0009 01C HSIP-AVN-0(223)T PROJECT ADVERT(SED ON: 08/31/2017

### ARIZONA DEPARTMENT OF TRANSPORTATION INFRASTRUCTURE DELIVERY AND OPERATIONS DIVISION CONTRACTS AND SPECIFICATIONS SECTION

# **BID RESULTS**

**Completion Date:** 

975 Calendar Days

Interchange including the four ramps, the westbound frontage road, two new bridges along SR 87 over Union Pacific Rail Road and Interstate 10, and removal of eight existing bridges. The work also includes ITS infrastructure along I-10 to improve safety and traffic management by installing a dust storm early warning detection system with remote sensing technology and automated road sign controlling capabilities. Additional work includes earthwork, pavement removal, furmishing and placing aggregate base, asphalt concrete, plain and dowelled PCCP, culverts, bridges, signing and markings, waterline, sign structures, dynamic message signs (DMS), variable speed limit signs, weather detection stations, closed circuit television cameras (CCTV), and other incidental work. The proposed work is located in Pinal County on Interstate 10 between MP 209 and MP 219. The work consists of realigning I-10 and reconstruction of the SR 87 Traffic

| Item            | 14510                                       |                       |   |  |  |  |                                     |
|-----------------|---|-----------------------|---|--|--|--|-------------------------------------|
| Location        | SR 87 TO TOWN OF PICACHO SouthCent District | Address of Contractor | 8955 E. PINNACLE PEAK ROAD SCOTTSDALE, AZ 85255 | 8333 E HARTFORD DRIVE SCOTTSDALE, AZ 85255 | 2033 W. Mountain View Road Phoenix, AZ 85021 | 1302 W. Drivers Way Tempe, AZ 85284                      | 2620 S. 55TH STREET TEMPE, AZ 85282 |
| Highway Termini | CASA GRANDE-TUCSON HIGHWAY ( 1-10)          | Contractor Name       | COFFMAN SPECIALTIES, INC.                       | AMES COMBS JOINT VENTURE                   | PULICE / FNF JV                              | FISHER SAND & GRAVEL CO. DBA SOUTHWEST<br>ASPHALT PAVING | SUNDT CONSTRUCTION, INC.            |
| Project No.     | 010 PN 210 H769601C 010-D(205)S             | Bid Amount            | \$58,465,000.00                                 | \$60,175,913.52                            | \$63,339,080.16                              | \$67,750,000.00  | \$70,998,579.71                     |
|                 | 010 PN 210                                  | Rank                  | ÷   | N  | n  | 4  | ß                                   |

Engineer Specialist : Patwary Mohammed Prequalification Required, Bid Opening Date : 10/20/2017,

Printed: 10/20/2017

| 2            |
|--------------|
| ъ            |
| ŝ            |
| 9            |
| Page<br>Carl |

| Rank | k Bid Amount    | Contractor Name | Address of Contractor |
|------|-----------------|-----------------|-----------------------|
|      | \$74,237,017.59 | DEPARTMENT      |                       |

Apparent Low Bidder is 21.2% Under Department Estimate (Difference = (\$15,772,017.59))

### ADVERTISEMENT FOR BIDS

### BID OPENING: FRIDAY, SEPTEMBER 22, 2017, AT 11:00 A.M. (M.S.T.)

| TRACS NO  | 010 PN 209 H7696 01C |              |          |
|-----------|----------------------|--------------|----------|
| PROJ NO   | NHPP-HSIP-010-D(205) | 5            |          |
| TERMINI   | CASA GRANDE – ŤUCS   |              |          |
| LOCATION  | SR 87 TO TOWN OF PIC |              |          |
| ROUTE NO. | MILEPOST             | DISTRICT     | ITEM NO. |
| I-10      | 209.00 to 219.00     | SOUTHCENTRAL | 14510    |

The amount programmed for this contract is \$109,000,000. The location and description of the proposed work and the representative items and approximate quantities are as follows:

The proposed work is located in Pinal County on Interstate 10 between MP 209 and MP 219. The work consists of realigning I-10 and reconstruction of the SR 87 Traffic Interchange including the four ramps, the westbound frontage road, two new bridges along SR 87 over Union Pacific Rail Road and Interstate 10, and removal of eight existing bridges. The work also includes ITS infrastructure along I-10 to improve safety and traffic management by installing a dust storm early warning detection system with remote sensing technology and automated road sign controlling capabilities. Additional work includes earthwork, pavement removal, furnishing and placing aggregate base, asphalt concrete, plain and dowelled PCCP, culverts, bridges, signing and markings, waterline, sign structures, dynamic message signs (DMS), variable speed limit signs, weather detection stations, closed circuit television cameras (CCTV), and other incidental work.

| REPRESENTATIVE ITEMS                                | UNIT    | QUANTITY  |
|---|---------|-----------|
| Roadway Excavation                                  | Cu. Yd. | 769,000   |
| Borrow (In Place)                                   | Cu. Yd. | 927,700   |
| Aggregate Base                                      | Cu. Yd. | 68,800    |
| Portland Cement Concrete Pavement (Various)         | Sq. Yd. | 211,000   |
| Load Transfer Assembly (12-Ft.)                     | Each    | 6,000     |
| Asphaltic Concrete (3/4" Mix)(End Product)          | Ton     | 75,000    |
| Asphaltic Concrete (Base Mix)(End Product)          | Ton     | 38,000    |
| Asphaltic Concrete Friction Course (Asphalt-Rubber) | Ton     | 8,000     |
| Pipes (Various Types & Sizes)                       | L. Ft.  | 11,000    |
| Catch Basin (Various)                               | Each    | 50        |
| Structural Concrete (Class S)                       | Cu. Yd. | 11,000    |
| Approach & Anchor Slabs                             | Sq. Ft. | 24,000    |
| Precast, P/S Member (AASHTO Girder) (Various Type)  | Ĺ. Ft.  | 7,900     |
| Reinforcing Steel                                   | Lb      | 1,973,000 |
| Sign Structure                                      | Each    | 17        |
| Drilled Shaft Foundation (Various)                  | L. Ft.  | 3,000     |
| Pavement Marking (Paint)                            | L. Ft.  | 734,000   |
| Pavement Markingng (Termoplastic)                   | L. Ft.  | 318,000   |
| Pavement Marking, Preformed, Type 1, White Stripe   | L. Ft.  | 55,000    |
| Pavement Marker                                     | Each    | 6,500     |
| Pole (Various)                                      | Each    | 70        |
| Electrical Conduit (PVC) (Various Sizes)            | L. Ft.  | 82,860    |
| Electrical Conductor (Various)                      | L. Ft.  | 188,000   |
| Single Mode Fiber Optic Cable (Various Fibers)      | L. Ft.  | 57,500    |
| Seeding Class II                                    | Acre    | 325       |

| Pipe, Ductile Iron 8"                     | L. Ft.  | 3,500  |
|---|---------|--------|
| Casing (Steel, Various Dia.)              | L. Ft.  | 3,300  |
| Chain Link Fence, Type 1 (Various Height) | L. Ft.  | 58,000 |
| Retaining Wall                            | Sq. Ft. | 7,900  |
| Contractor Quality Control                | L. Sum  | 1      |
| Construction Surveying and Layout         | L. Sum  | 1      |
| Contractor Based On-The-Job Training      | Hour    | 20,000 |

The time allowed for the completion of the work included in this project will be 975 Calendar days.

The Arizona Department of Transportation, in accordance with the provisions of Title VI of the Civil Rights Act of 1964 (78 Stat. 252.42 U.S.C. §§ 2000d-4) and the Regulations, hereby notifies all bidders that it will affirmatively ensure that any contract entered into pursuant to this advertisement, Disadvantaged Business Enterprises will be afforded full and fair opportunity to submit bids in response to this invitation and will not be discriminated against on the grounds of race, color, or national origin in consideration for an award.

The minimum contract-specified goal for participation by Disadvantaged Business Enterprises in the work, as a percentage of the total amount bid, shall be 9.79.

Project plans, special provisions, and proposal pamphlets may be purchased in paper format from Contracts and Specifications Section, 1651 W. Jackson, Room 121F, Phoenix, AZ 85007-3217, (602) 712-7221. The cost is \$500.00, payable at time of order by cash, check, or money order. Please indicate whether a bid proposal package or a subcontractor/supplier set is desired. An additional fee of \$10.00 will be charged for each set of Special Provisions requested which is not accompanied by the purchase of a related set of project plans. Checks should be made payable to the Arizona Department of Transportation. We cannot guarantee mail delivery. No refund will be made for plans or specifications returned.

Contract documents and other project documents are available as electronic files, at no charge, from the Contracts and Specifications website, pursuant to Subsection 102.02 of the specifications. The Contracts and Specifications Current Advertisements website is located at: <a href="http://www.azdot.gov/business/ContractsandSpecifications/CurrentAdvertisements">http://www.azdot.gov/business/ContractsandSpecifications</a>

Documents should be available within one week following the advertisement for bids.

This project is eligible for electronic bidding.

Cross sections, earthwork quantity sheets, and other files and reports, if applicable, will be available on the Contracts and Specifications website.

To submit a valid bid, the bidder must (1) have prequalification from the Department as necessary for the project, and (2) be included on the project Plansholder List as a Prime. The Application for Contractor Prequalification may be obtained from the Contracts and Specifications website.

This contract is subject to the provisions of Arizona Revised Statutes Section 42-5075 -- Prime contracting classification; exemptions; definitions.

No award will be made to any contractor who is not a duly licensed contractor in accordance with Arizona Revised Statutes 32-1101 through 32-1170.03.

All labor employed on this project shall be paid in accordance with the minimum wage rates shown in the General Wage Decision. These rates have been determined in accordance with

the requirements of the law and issued by the Secretary of Labor for this project. The wage scale is on file in Contracts and Specifications Section and copies may be obtained at all reasonable times.

A proposal guaranty in the form of either a certified or a cashier's check made payable to the State Treasurer of Arizona for not less than 10 percent of the amount of the bid or in the form of a surety (bid) bond for 10 percent of the amount of the bid shall accompany the proposal.

Surety (bid) bonds will be accepted only on the form provided by the Department and only from corporate sureties authorized to do business in Arizona.

Proposal pamphlets in paper format shall be submitted only in the envelope provided by the Department to:

Arizona Department of Transportation Infrastructure Delivery and Operations Division Contracts and Specifications Section 1651 West Jackson Street, Room 121F Phoenix, Arizona 85007-3217

Sealed bids will be received until the hour indicated and then publicly opened and read. No bids will be received after the time specified.

Questions and comments concerning the bid package for this project shall be directed to the individuals noted below:

Engineering Specialist: Construction Supervisor: Mohammed Patwary David Locher MPatwary@azdot.gov DLocher@azdot.gov

STEVE BEASLEY, Manager Contracts & Specifications

010 PN 209 H769601C NHPP-HSIP-010-D(205)S PROJECT ADVERTISED ON: 06/30/2017

Printed: 10/10/2017

INFRASTRUCTURE DELIVERY AND OPERATIONS DIVISION **ARIZONA DEPARTMENT OF TRANSPORTATION** CONTRACTS AND SPECIFICATIONS SECTION

## **BID RESULTS**

Fixed Completion Date:

11/19/2018

The proposed project is located in Coconino County at the I-17/I-40 Interchange in the City of Flagstaff. The work consists of replacing three bridge decks and approach slabs, increasing the bridge cross slopes, and retrofitting one bridge deck with an overlay. Additional work includes removing existing pavement and replacing it with asphältic concrete (end product), and asphaltic concrete friction course (ACFC), replacing guardrail, constructing concrete half barriers, replacing pavement markings and other miscellaneous work.

Engineer Specialist : Brandon Campbell Prequalification Required, Bid Opening Date : 10/6/2017,

| Item            | 24715  |   |                |                                    |   |   |  |
|-----------------|--|---|----------------|------------------------------------|---|---|--|
| Location        | I-17 / I-40 INTERCHANGE STR 1 NorthCent District | Address of Contractor and the second s |                | 115 S. 48TH STREET TEMPE, AZ 85281 | 2033 W. MOUNTAIN VIEW RD. PHOENIX, AZ 85021 | 4840 E. COTTON GIN LOOP PHOENIX, AZ 85040 |  |
| Highway Termini | FLAGSTAFF - ASH FORK HWY (I-40)                  | Contractor, Name  | DEPARTMENT     | FNF CONSTRUCTION, INC.             | PULICE CONSTRUCTION, INC.                   | HAYDON BUILDING CORP                      |  |
| Project No.     | 040 CN 195 H877501C 040-C-(216)T                 | Bid Amount Williams   | \$7,555,158.83 | \$10,128,666.08                    | \$10,875,964.29                             | \$10,999,981.68                           |  |
|                 | 040 CN 195                                       | Rank  | 2              | -                                  | ъ   | ю   |  |

Apparent Low Bidder is 34.1% Over Department Estimate (Difference = \$2,573,507.25)

### ADVERTISEMENT FOR BIDS

### BID OPENING: FRIDAY, SEPTEMBER 22, 2017, AT 11:00 A.M. (M.S.T.)

| TRACS NO  | 040 CN 195 H8775 01C     |                |          |
|-----------|--------------------------|----------------|----------|
| PROJ NO   | NHPP-040-C(216)T         |                |          |
| TERMINI   | ASH FORK - FLAGSTAFF F   | IIGHWAY (I-40) |          |
| LOCATION  | I-17/I-40 INTERCHANGE ST |                |          |
| ROUTE NO. | MILEPOST                 | DISTRICT       | ITEM NO. |
| I-40      | 195.0 to 195.5           | Northcentral   | 24715    |

The amount programmed for this contract is \$10,600,000. The location and description of the proposed work and the representative items and approximate quantities are as follows:

The proposed project is located in Coconino County at the I-17/I-40 Interchange in the City of Flagstaff. The work consists of replacing three bridge decks and approach slabs, increasing the bridge cross slopes, and retrofitting one bridge deck with an overlay. Additional work includes removing existing pavement and replacing it with asphaltic concrete (end product), and asphaltic concrete friction course (ACFC), replacing guardrail, constructing concrete half barriers, replacing pavement markings and other miscellaneous work.

| REPRESENTATIVE ITEMS                          | UNIT   | QUANTITY        |
|---|--------|-----------------|
| REMOVE BITUMINOUS PAVEMENT (MILLING) (2 1/2") | SQ.YD. | 1,100           |
| BORROW  | CU.YD. | 570             |
| ASPHALT CONCRETE FRICTION COURSE              | TON    | 110             |
| ASPHALTIC CONCRETE (3/4" MIX)(END PRODUCT)    | TON    | 3,900           |
| STRUCTURAL EXCAVATION                         | CU.YD. | 560             |
| STRUCTURAL BACKFILL (FLOW FILL)               | CU.YD. | 480             |
| STRUCTURAL CONCRETE (CLASS S) (VARIOUS TYPES) | CU.YD. | 1660            |
| REINFORCING STEEL                             | LB.    | 673,805         |
| PERMANENT PAVEMENT MARKING (PAINTED)          | L.FT.  | 31,300          |
| PERMANENT PAVEMENT MARKING (EPOXY)            | L.FT.  | 46,750          |
| PAVEMENT MARKER, RECESSED, TYPE C             | EACH   | 470             |
| POLE (VARIOUS TYPES)                          | EACH   | 5               |
| ELECTRICAL CONDUIT (2")(PVC)                  | L.FT.  | 3,270           |
| SEEDING (CLASS II)                            | ACRE   | 6               |
| GUARD RÀIL, W-BÉAM                            | L.FT   | 5,450           |
| CONTRACTOR BASED ON-THE-JOB TRAINING          | HOUR   | 1,500           |
| CONTRACTOR QUALITY CONTROL                    | L SUM  | <sup>00</sup> 1 |
| CONSTRUCTION SURVEYING AND LAYOUT             | L.SUM  | 1               |
| GROUND-IN RUMBLE STRIP (VARIOUS WIDTHS)       | L.FT.  | 9050            |

The work included in this project shall be completed by November 19, 2017,

The Arizona Department of Transportation, in accordance with the provisions of Title VI of the Civil Rights Act of 1964 (78 Stat. 252.42 U.S.C. §§ 2000d-4) and the Regulations, hereby notifies all bidders that it will affirmatively ensure that any contract entered into pursuant to this advertisement, Disadvantaged Business Enterprises will be afforded full and fair opportunity to submit bids in response to this invitation and will not be discriminated against on the grounds of race, color, or national origin in consideration for an award.

The minimum contract-specified goal for participation by Disadvantaged Business Enterprises in the work, as a percentage of the total amount bid, shall be 9.12%.

Contract documents and other project documents are available as electronic files, at no charge, from the Contracts and Specifications website, pursuant to Subsection 102.02 of the specifications. The Contracts and Specifications Current Advertisements website is located at: <a href="http://www.azdot.gov/business/ContractsandSpecifications/CurrentAdvertisements">http://www.azdot.gov/business/ContractsandSpecifications/CurrentAdvertisements</a>.

Documents should be available within one week following the advertisement for bids.

This project is eligible for electronic bidding.

Cross sections, earthwork quantity sheets, and other files and reports, if applicable, will be available on the Contracts and Specifications website.

To submit a valid bid, the bidder must (1) have prequalification from the Department as necessary for the project, and (2) be included on the project Plansholder List as a Prime. The Application for Contractor Prequalification may be obtained from the Contracts and Specifications website.

This contract is subject to the provisions of Arizona Revised Statutes Section 42-5075 -- Prime contracting classification; exemptions; definitions.

No award will be made to any contractor who is not a duly licensed contractor in accordance with Arizona Revised Statutes 32-1101 through 32-1170.03.

All labor employed on this project shall be paid in accordance with the minimum wage rates shown in the General Wage Decision. These rates have been determined in accordance with the requirements of the law and issued by the Secretary of Labor for this project. The wage scale is on file in Contracts and Specifications Section and copies may be obtained at all reasonable times.

A proposal guaranty in the form of either a certified or a cashier's check made payable to the State Treasurer of Arizona for not less than 10 percent of the amount of the bid or in the form of a surety (bid) bond for 10 percent of the amount of the bid shall accompany the proposal.

Surety (bid) bonds will be accepted only on the form provided by the Department and only from corporate sureties authorized to do business in Arizona.

Proposal pamphlets in paper format shall be submitted only in the envelope provided by the Department to:

Arizona Department of Transportation Infrastructure Delivery and Operations Division Contracts and Specifications Section 1651 West Jackson Street, Room 121F Phoenix, Arizona 85007-3217

Sealed bids will be received until the hour indicated and then publicly opened and read. No bids will be received after the time specified.

Questions and comments concerning the bid package for this project shall be directed to the individuals noted below:

Engineering Specialist: Construction Supervisor: Brandon Campbell Brenden Foley Bcampbell2@azdot.gov BFoley@azdot.gov

STEVE BEASLEY, Manager Contracts & Specifications

040 CN 195 H8775 01C NHPP-040-C(216)T PROJECT ADVERTISED ON: 8/14/2017

Printed: 8/28/2017

INFRASTRUCTURE DELIVERY AND OPERATIONS DIVISION ARIZONA DEPARTMENT OF TRANSPORTATION CONTRACTS AND SPECIFICATIONS SECTION

# **BID RESULTS**

70 Working Days **Completion Date:** 

ş

The proposed work is located in Gila County on US 70, approximately 20 miles east of the City of Globe, between mileposts 270.38 and 271.24. The work consists of widening US 70 to accommodate a 2-way left turn lane. The work also includes milling ½" of existing asphaltic concrete and replacing is with asphaltic concrete friction course. Additional work includes replacing the existing pavement marking, signing, and other miscellaneous work.

Engineer Specialist : Shah Manish

Prequalification Required,

Bid Opening Date : 8/25/2017,

| Location        | SAN CARLOS HIGH SCHOOL - BIA 1 SouthEast District SCA-16 | Address of Contractor |              | AZ 85281                           | 1801 WEST DEUCE OF CLUBS, SUITE 300 SHOW LOW, AZ 85901 |  |
|-----------------|--|-----------------------|--------------|------------------------------------|--|--|
|                 | SAN CARLOS HIGH SCH                                      | Add                   |              | 115 S. 48TH STREET TEMPE, AZ 85281 | 1801 WEST DEUCE OF CLUBS                               |  |
| Highway Termini | GLOBE - LORDSBURG HIGHWAY (US 70)                        | Contractor Name       | DEPARTMENT   | FNF CONSTRUCTION, INC.             | SHOW LOW CONSTRUCTION, INC.                            |  |
| Project-No.     | 070 Gi 270 H885901C 070-A-(218)T                         | Bid Amount            | \$598,364.15 | \$856,168.15                       | \$863,642.10   |  |
|                 | 070 GI 270 H   | Rank                  |              | <del></del>                        | 7  |  |

# Apparent Low Bidder is 43.1% Over Department Estimate (Difference = \$257,804.00)

### ADVERTISEMENT FOR BIDS

BID OPENING: FRIDAY, AUGUST 25, 2017, AT 11:00 A.M. (M.S.T.)

| TRACS NO<br>PROJ NO<br>TERMINI<br>LOCATION | 070 GI 270 H885901C<br>HSIP-070-A(220)T<br>GLOBE – LORDSBUR(<br>SAN CARLOS HIGH S( | S HIGHWAY (US 70)<br>CHOOL TO BIA 170 |          |
|--|--|---------------------------------------|----------|
| ROUTE NO.                                  | MILEPOST   | DISTRICT                              | ITEM NO. |

270.38 TO 271.24

US 70

The amount programmed for this contract is \$740,000. The location and description of the proposed work and the representative items and approximate quantities are as follows:

SOUTHEAST

The proposed work is located in Gila County on US 70, approximately 20 miles east of the City of Globe, between mileposts 270.38 and 271.24. The work consists of widening US 70 to accommodate a 2-way left turn lane. The work also includes milling ½" of existing asphaltic concrete and replacing is with asphaltic concrete friction course. Additional work includes replacing the existing pavement marking, signing, and other miscellaneous work.

The proposed work is located in Gila County on US 70, approximately 20 miles east of the City of Globe, between mileposts 270.38 and 271.24. The work consists of widening US 70 to accommodate a 2-way left turn lane. The work also includes milling  $\frac{1}{2}$ " of existing asphaltic concrete and replacing is with asphaltic concrete friction course. Additional work includes replacing the existing pavement marking, signing, and other miscellaneous work.

| REPRESENTATIVE ITEMS                                   | UNIT   | QUANTITY |
|--|--------|----------|
| Remove Bituminous Pavement (Milling) (1/2")            | SQ.YD. | 20,000   |
| Roadway Excavation                                     | CU.YD. | 6,200    |
| Asphaltic Concrete Friction Course (With PG 76-22 TR+) | TON    | 700      |
| Asphaltic Concrete (Misc. Structural) (Special Mix)    | TON    | 1,200    |
| Pavement Marking (Extruded Thermoplastic) (0.090")     | L.FT.  | 37,000   |
| Permanent Pavement Marking (Painted)                   | L.FT.  | 25,000   |
| Construction Surveying And Layout                      | L.SUM  | 1        |

This project is located on a Native American Reservation, in the San Carlos Apache Tribe area, which may subject the contractor to the laws and regulations of the San Carlos Apache Tribe and its TERO office. Contractors are advised to make themselves aware of any taxes, fees or any conditions that may be imposed by the San Carlos Apache Tribe on work performed on the Reservation.

The time allowed for the completion of the work included in this project will be 70 working days.

SCA-16

The Arizona Department of Transportation, in accordance with the provisions of Title VI of the Civil Rights Act of 1964 (78 Stat. 252.42 U.S.C. §§ 2000d-4) and the Regulations, hereby notifies all bidders that it will affirmatively ensure that any contract entered into pursuant to this advertisement, Disadvantaged Business Enterprises will be afforded full and fair opportunity to submit bids in response to this invitation and will not be discriminated against on the grounds of race, color, or national origin in consideration for an award.

The minimum contract-specified goal for participation by Disadvantaged Business Enterprises in the work, as a percentage of the total amount bid, shall be 7.32%.

Project plans, special provisions, and proposal pamphlets may be purchased in paper format from Contracts and Specifications Section, 1651 W. Jackson, Room 121F, Phoenix, AZ 85007-3217, (602) 712-7221. The cost is \$29.00, payable at time of order by cash, check, or money order. Please indicate whether a bid proposal package or a subcontractor/supplier set is desired. An additional fee of \$5.00 will be charged for each set of Special Provisions requested which is not accompanied by the purchase of a related set of project plans. Checks should be made payable to the Arizona Department of Transportation. We cannot guarantee mail delivery. No refund will be made for plans or specifications returned.

Contract documents and other project documents are available as electronic files, at no charge, from the Contracts and Specifications website, pursuant to Subsection 102.02 of the specifications. The Contracts and Specifications Current Advertisements website is located at:

http://www.azdot.gov/business/ContractsandSpecifications/CurrentAdvertisements.

Documents should be available within one week following the advertisement for bids.

This project is eligible for electronic bidding.

Cross sections, earthwork quantity sheets, and other files and reports, if applicable, will be available on the Contracts and Specifications website.

To submit a valid bid, the bidder must (1) have prequalification from the Department as necessary for the project, and (2) be included on the project Plansholder List as a Prime. The Application for Contractor Prequalification may be obtained from the Contracts and Specifications website.

This contract is subject to the provisions of Arizona Revised Statutes Section 42-5075 --Prime contracting classification; exemptions; definitions.

No award will be made to any contractor who is not a duly licensed contractor in accordance with Arizona Revised Statutes 32-1101 through 32-1170.03.

All labor employed on this project shall be paid in accordance with the minimum wage rates shown in the General Wage Decision. These rates have been determined in accordance with the requirements of the law and issued by the Secretary of Labor for this project. The wage scale is on file in Contracts and Specifications Section and copies may be obtained at all reasonable times.

A proposal guaranty in the form of either a certified or a cashier's check made payable to the State Treasurer of Arizona for not less than 10 percent of the amount of the bid or in the form of a surety (bid) bond for 10 percent of the amount of the bid shall accompany the proposal.

Surety (bid) bonds will be accepted only on the form provided by the Department and only from corporate sureties authorized to do business in Arizona.

Proposal pamphlets in paper format shall be submitted only in the envelope provided by the Department to:

Arizona Department of Transportation Infrastructure Delivery and Operations Division Contracts and Specifications Section 1651 West Jackson Street, Room 121F Phoenix, Arizona 85007-3217

Sealed bids will be received until the hour indicated and then publicly opened and read. No bids will be received after the time specified.

Questions and comments concerning the bid package for this project shall be directed to the individuals noted below:

Engineering Specialist: Construction Supervisor: Manish Shah Mindy Teague MShah@azdot.gov) MTeague@azdot.gov)

STEVE BEASLEY, Manager Contracts & Specifications

PROJECT ADVERTISED ON: June 30, 2017