

Item 7 – State Engineer's Report September 17, 2021 Summary of Active and Finalized Projects

68 projects under construction \$1,535.7 Million

12 projects finalized in August \$146.5 Million

Fiscal Year to date: 17 projects finalized

I-17, McGuireville TI









Damages from Fires







Damages from Fires

Copper Canyon Fire

Mescal/Telegraph Fires

Slate Fire

Backbone Fire

Other Fires but did not impact ADOT

Tussock Fire

Rock Butte Fire

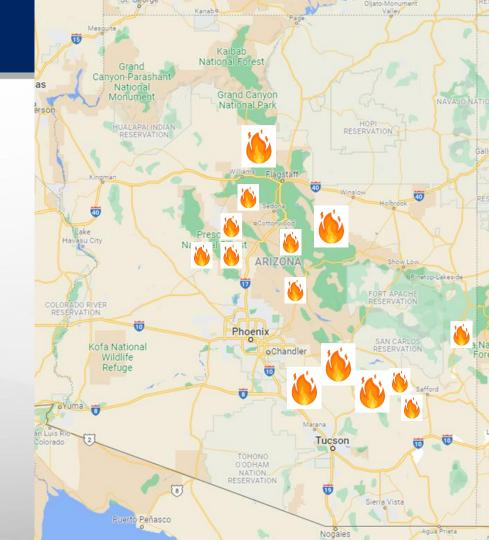
Rafael Fire

Tiger Fire

Bottom Fire

Pinnacle Fire

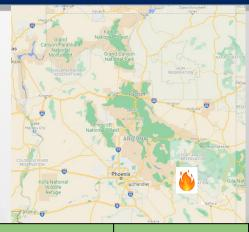
Bear Fire





Event: Copper Canyon Fire

Date of Origin: May 7, 2021



| | | | | COST OF | | |
|-------------|-------|-------------------------------------|----------|---------------|---------------|---------------------|
| DISTRICT | ROUTE | DESCRIPTION OF DAMAGES | QUANTITY | DAMAGES | CONTRACT TYPE | FHWA ER ELIGIBILITY |
| | | | | | | |
| SE DISTRICT | US 60 | ROW Fence damaged | 51000 LF | \$ 265,800.00 | Procurement | No |
| | | | | | | |
| SE DISTRICT | US 60 | Guardrail damaged | 5600 LF | \$ 112,040.00 | Procurement | No |
| | | | | | | |
| SE DISTRICT | US 60 | ADOT Road closures and restrictions | | \$ 15,000.00 | | No |
| | | | | | | |
| | | | | \$ 392,840.00 | | |





Event: Mescal/Telegraph Fires (combined events with FHWA approval)

Date of Origin: June 1 2021

| Date of | Origin: Ju | ine 1, 2021 | HUALAPAI INDIAN RESERVATION | HOPI | | |
|-------------|------------|--|--------------------------------|-------------------------------|-------------------------------------|--|
| DISTRICT | ROUTE | DESCRIPTION OF DAMAGES | QUANTITY | COST OF DAMAGES | CC | English Mario |
| SE DISTRICT | US 70 | Mescal Fire - Fence damages | 14800 LF | \$ 60,000.00 | Harray City National Fores | ARIZONA |
| SE DISTRICT | US 70 | Mescal Fire - Guardrail damages | 100 LF | \$ 6,000.00 | COLORADO RIVER RESERVATION | FORT APACHE RESERVATION |
| SE DISTRICT | US 60 | Telegraph Fire - Fence damages | 6280 LF | \$ 92,000.00 | Kofa National Wildlife Refuge | oGhandler SAN Gila Nati Fores |
| SE DISTRICT | US 60 | Telegraph Fire - Guardrail damages | 1525 LF | \$ 55,000.00 | 7 avuna 😈 | Magas |
| SE DISTRICT | SR 177 | Telegraph Fire - Fence damages | 36960 LF | 36960 LF \$ 625,000.00 | | TOHONO TUCSON TO TOHONO TOHONO TOHONO TOHONO TOHONO TOHONO TOHONO TOHONO TUCSON |
| SE DISTRICT | SR 177 | Telegraph Fire - Guardrail damages | 10800 LF | \$ 320,000.00 | | Sierra Vista |
| SE DISTRICT | SR 77 | Telegraph Fire - Fence damages | 40000 LF | \$ 850,000.00 | C&S | Yes |
| SE DISTRICT | SR 77 | Telegraph Fire - Guardrail damages | 23000 LF | \$ 325,000.00 | Procurement | Yes |
| SE DISTRICT | | ADOT Road Closures and Restrictions for Fire event | | \$ 150,000.00 | | Yes |
| SE DISTRICT | US 60 | Flood damages at MP 241.8 | | \$ 106,000.00 | Procurement | Yes |
| SE DISTRICT | US 60 | ADOT Road Closures and Restrictions | | \$ 10,000.00 | | Yes |
| SE DISTRICT | US 60 | Permanent Restoration project - address drainage issues from MP 241 to 244 | Starting Project Development | TBD | C&S | Yes |



Event: Slate Fire

Date of Origin: June 7, 2021

| | | | | | Later Prescot National Wildlife Belling | Motorial Essential Control of Con |
|-------------|--------|------------------------|----------|---------------|---|--|
| DISTRICT | ROUTE | DESCRIPTION OF DAMAGES | QUANTITY | TOTAL COST | COI | Tuckon Torkon Torkon Torkon Seria Virta Nathon Seria Virta |
| NC District | US 180 | ROW Fence damaged | 34848 LF | \$ 254,844.00 | Procurement | No |
| NC District | US 180 | ADOT Road Closures | | \$ 10,000.00 | | No |
| | | | | \$ 264,844.00 | | |



Event: Backbone Fire

Date of Origin: June 16, 2021

| | | | | | Wildlife Refuge | Tocon # # |
|-------------|--------|---|----------|--------------|--------------------|---|
| DISTRICT | ROUTE | DESCRIPTION OF DAMAGES | QUANTITY | COST | CC Purely Pulsaco | OHONO |
| NC District | SD 260 | No demons received. Dead also may only | | Ć 10 000 00 | | N- |
| NC District | SR 260 | No damages reported; Road closures only | | \$ 10,000.00 | | No |
| NC District | SR 87 | No damages reported; Road closures only | | \$ 10,000.00 | | No |
| | | | | \$ 20,000.00 | | |
| | | | | | | |



Damages from Floods

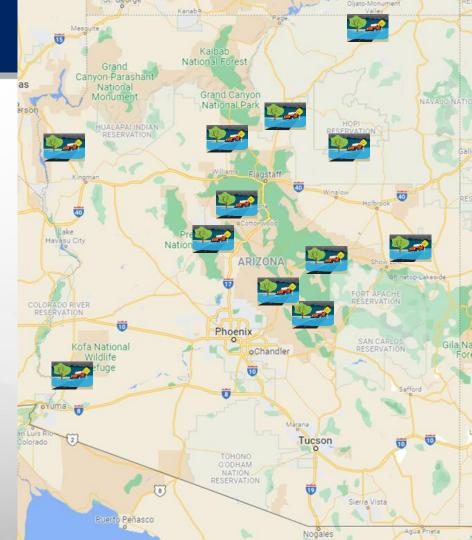






Duration of Event: July 13th to August 1st, 2021

- \$ 579,290 in damages to State Highways
- \$ 454,290 in damages to State Highways (ER eligible)
- \$ 387,000 in damages to Local ER eligibility Roadways





Duration of Event: July 13th to August 1st,

2021



| DISTRICT | ROUTE | DESCRIPTION OF DAMAGES | COST | CONTRACT TYPE | ER ELIGIBILITY |
|-------------|--------|--|---------------|-----------------------|----------------|
| NC District | US 89A | Flood damages to roadway embankment | \$ 15,000.00 | ADOT Self-Performed | Yes |
| NC District | US 89A | Damages to existing concrete box culvert | \$ 50,000.00 | Procurement | Yes |
| NC District | SR 89A | ROW fencing damaged | \$ 20,000.00 | ADOT Self-Performed | Yes |
| NC District | US 160 | Pipe plugged with debris and roadway overtopped and damaged roadway embankment | \$ 30,000.00 | ADOT Self-Performed | Yes |
| NC District | SR 87 | Scour damages to roadway embankment and pipe headwall undermined | \$ 50,000.00 | C&S | Yes |
| NC District | SR 87 | Box culvert silted for sediment debris | \$ 100,000.00 | ADOT Self-Performed | No |
| NC District | US 89 | Mud and sediment debris on roadway and flood damages to riprap areas | \$ 15,000.00 | ADOT Self-Performed | Yes |
| NC District | SR 87 | Sediment debris and minor shoulder damages | \$ 25,000.00 | ADOT Self-Performed | No |
| NC District | US 89 | Sediment debris and drainage cut ditch damaged | \$ 20,000.00 | ADOT Self-Performed | Yes |
| NC District | US 89A | Erosion scour occurred in roadway fill slope and rip rap areas | \$ 55,390.00 | Construction Contract | Yes |
| NE District | US 60 | Embankment damages along roadway and around drainage structures. | TBD | ADOT Self-Performed | Yes |
| NE District | SR 61 | Embankment damages along roadway and around drainage structures. | TBD | TBD | Yes |



Duration of Event: July 13th to August 1st, 2021



| DISTRICT | ROUTE | DESCRIPTION OF DAMAGES | COST | CONTRACT TYPE | ER ELIGIBILITY |
|---------------|--------|---|---------------|---------------------|----------------|
| NE District | SR 87 | Embankment damages along roadway and around drainage structures. | TBD | TBD | Yes |
| NE District | SR 260 | Embankment damages along roadway and around drainage structures. | TBD | TBD | Yes |
| NE District | SR 163 | Embankment damages along roadway and around drainage structures. | TBD | TBD | Yes |
| NW District | US 93 | MP60 Roadway shoulder washed out, along with a section of pavement | \$ 8,900.00 | ADOT Self-Performed | Yes |
| NW District | US 93 | Debris filled existing box culvert causing overflow of roadway and erosion along roadway shoulder | \$ 13,000.00 | ADOT Self-Performed | Yes |
| NW District | SR 89 | Heavy flooding, scouring underneath roadway 4 to 6 feet. Had to over excavate material for repair of roadway. | \$ 52,000.00 | ADOT Self-Performed | Yes |
| SW District | US 95 | Roadway shoulder scoured and pipe undermined due to water overtopping the roadway from MP 59 to 61.03 | \$ 25,000.00 | ADOT Self-Performed | Yes |
| TSMO Division | US 60 | ITS pullboxes, Signal Cabinets, Conduit and wiring damages in Town of Miami | \$ 100,000.00 | TBD | Yes |

Totals Damages to State Highways <u>\$ 579,290</u>



Duration of Event: July 13th to August 1st, 2021



| DISTRICT | ROUTE | DESCRIPTION OF DAMAGES | COST | CONTRACT TYPE | ER ELIGIBILITY |
|--------------|-------|---|---------------|---------------------|----------------|
| City of | | | | | |
| Flagstaff | | Various locations - pending submittal | \$ 200,000.00 | City Self-Performed | Yes |
| Town of | | | | | |
| Miami | | Pending submittal | TBD | TBD | Yes |
| Apache | | Damages to county road near St. Johns - | | | |
| County | | pending submittal | \$ 187,000.00 | TBD | Yes |
| | | River Road, Mammoth - Roadway damaged, | | | |
| Pinal County | | embankment damages - pending submittal | \$ 200,000.00 | TBD | Yes |

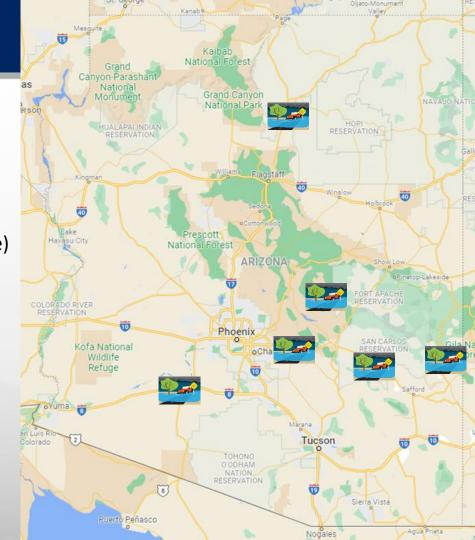
Totals Damages to Local Eligibility Highways <u>\$387,000</u>



Event: August Monsoon Storm Event

Duration of Event: August 17th and 18th, 2021

- \$ 2,580,000 in damages to State Highways
- \$ 2,580,000 in damages to State Highways (ER eligible)
- \$ 900,000 in damages to Local ER eligibility Roadways





Event: August Monsoon Storm Event

Duration of Event: August 17th and 18th, 2021

ARIZONA DEPARTMENT OF TRANSPORTATION

| DISTRICT | ROUTE | DESCRIPTION OF DAMAGES | COST | CONTRACT TYPE | ER ELIGIBILITY |
|-------------|--------|--|--------------|---------------|----------------|
| | | Flood damages to DMS/ITS infrastructure, roadway embankment, ROW fence, electrical pull boxes and cabinets washout caused from burn scar of | | | |
| SE District | US 60 | Mescal/Telegraph Fires | \$425,000.00 | Procurement | Yes |
| | | Roadway embankment washed out, undermined the roadway, washed out two guardrail end treatments, damaged transition spillway and spillway damages caused from burn scar of Mescal/Telegraph Fires | | | |
| SE District | SR 77 | from MP 162.8 to 163.2. | \$790,000.00 | Procurement | Yes |
| SE District | SR 188 | Railbank protection washed out and damaged at Campaighn Creek at MP 234.9. | \$290,000.00 | Procurement | Yes |
| SE District | SR 288 | Roadway embankment washed out, signage and delineators damaged - borrow material, embankment protection, erosion control, signage, pavement repairs, ROW fence, pavement marking needed for repairs at MP 260 to 261. Flood damages caused from burn scar of Salt/Griffin Fires. | \$575,000.00 | Procurement | Yes |
| | | US 191, MP 241 Roadway scouring and undermining | | | |
| SE District | US 191 | of roadway embankment from excessive water runoff from burn scare of the Bear Fire | \$500,000.00 | C&S | Yes |



Event: August Monsoon Storm Event

Duration of Event: August 17th and 18th, 2021



| DISTRICT | ROUTE | DESCRIPTION OF DAMAGES | | COST | CONTRACT TYPE | ER ELIGIBILITY |
|--------------|-------|--|--|--------------|---------------|----------------|
| City of | | | | | | |
| Flagstaff | | Various Locations - pending submittal | | \$200,000.00 | | Yes |
| | | Park Links Road - two low water crossing and a | | | | |
| Pinal County | | bridge abutment washed out | | \$700,000.00 | | Yes |

Totals Damages to Local Eligibility Highways <u>\$900,000</u>

Item 8 – New Construction Contracts

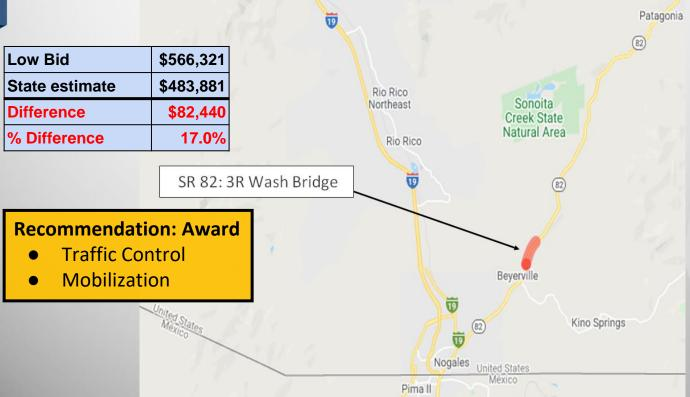


| Item | Highway | Low bid | State Estimate | Difference | Percent |
|-------|------------|-----------------|-----------------|------------------|--------------|
| 3i | I-10B | \$6,134,883.00 | \$6,221,507.00 | (\$86,624.00) | -1.4% |
| 3j | SR 19B | \$708,429.00 | \$670,273.80 | \$38,155.20 | 5.7 % |
| 3k | SR 85 | \$13,546,326.65 | \$14,912,872.00 | (\$1,366,545.35) | -9.2% |
| 31 | SR 347 | \$306,607.80 | \$300,206.50 | \$6,401.30 | 2.1% |
| 3m | I-10 | \$2,744,129.00 | \$2,761,965.10 | (\$17,836.10) | -0.6% |
| 8a | SR 82 | \$566,321.00 | \$483,881.00 | \$82,440.00 | 17.0% |
| 8b | Local | \$5,129,410.55 | \$3,925,002.55 | \$1,204,408.00 | 30.7% |
| TOTAL | THIS MONTH | \$24,006,696.45 | \$25,350,705.40 | (\$1,344,008.95) | -5.3% |
| TOTAL | FY TO DATE | \$59,199,079.40 | \$63,027,792.77 | (\$3,828,713.37) | -6.1% |

SCOUR RETROFIT & DECK REHABILITATION SR 82: 3R Wash Bridge

Item 8a





PEDESTRIAN IMPROVEMENTS Town of Guadalupe

Botanical

Garden

Item 8b



Phoenix Sky Harbor International Airport

(143)



| Low Bid | \$5,129,411 |
|----------------|-------------|
| State estimate | \$3,925,003 |
| Difference | \$1,204,408 |
| % Difference | 30.7% |

Recommendation: Award

- Sidewalk, Curb and Gutter
- Milling
- Aggregate Base
- Concrete Bench
- Sandblasted Pawprint

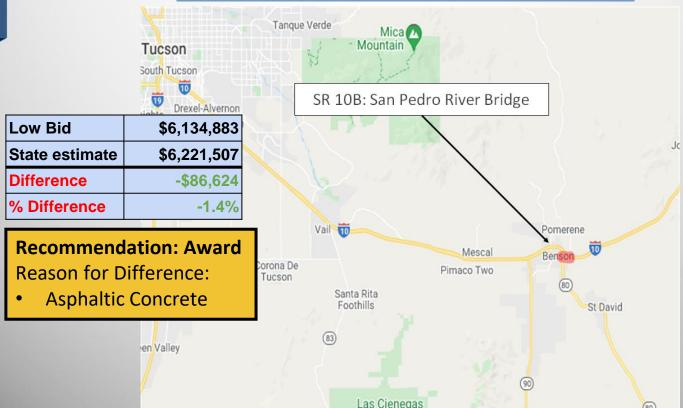


BRIDGE REPLACEMENT

SR 10B: San Pedro River Bridge

Item 3i



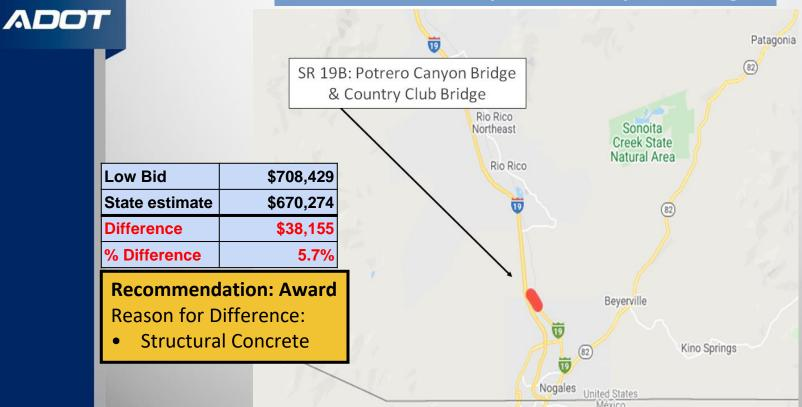


SCOUR RETROFIT

Item 3j

SR 19B: Potrero Canyon & Country Club Bridges

Pima II

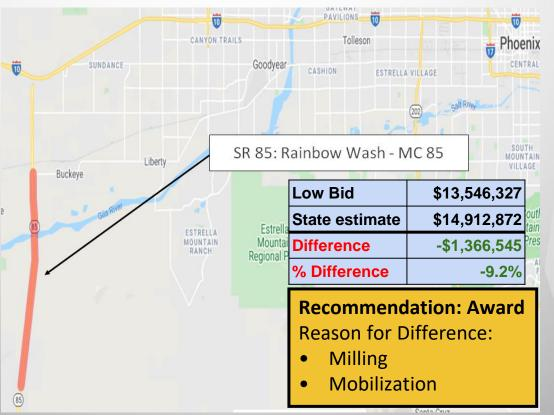


PAVEMENT REHABILITATION

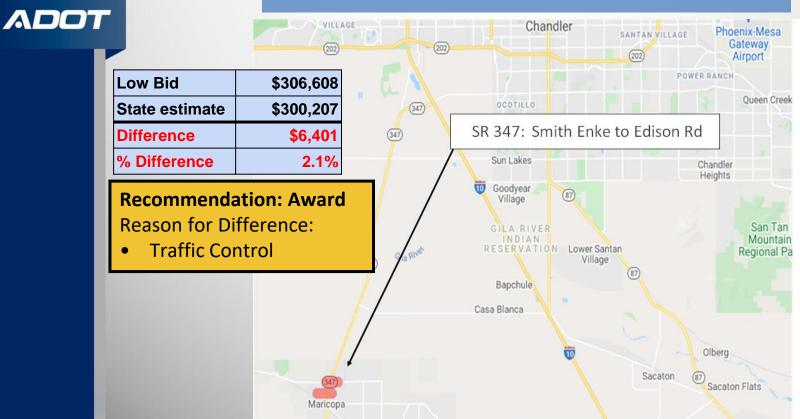
SR 85: Rainbow Wash







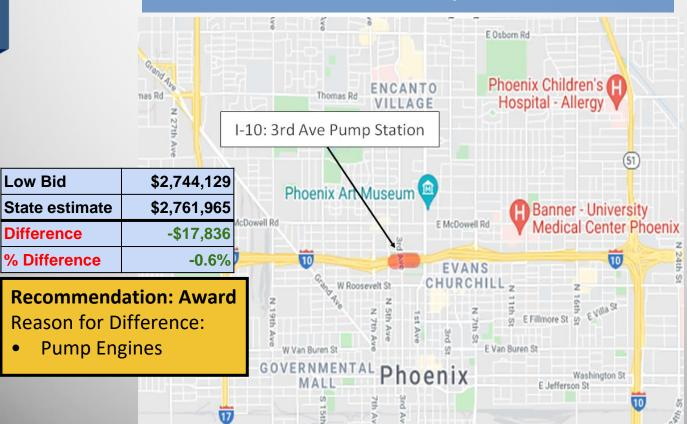
CONSTRUCT SIDEWALKS SR 347: Smith Enke Rd to Edison Rd



PUMP STATION IMPROVEMENTS

I-10: 3rd Ave Pump Station

ADOT



Item 3m