

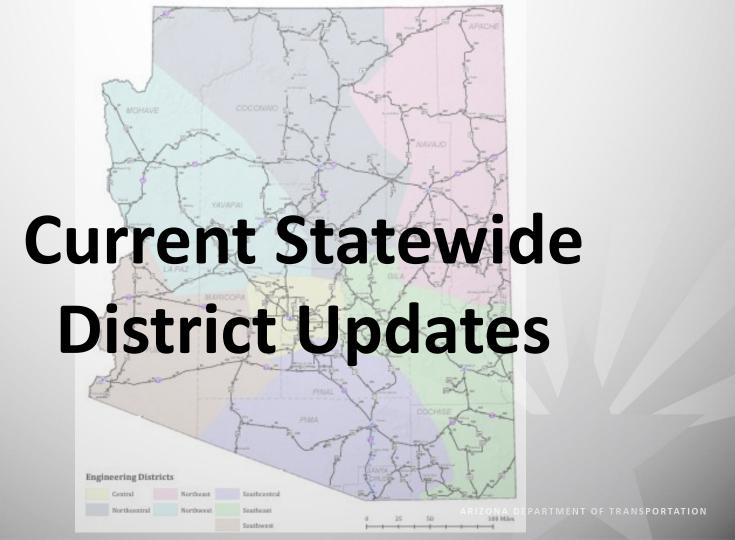
# Item 8 – State Engineer's Report November 15, 2024 Summary of Active and Finalized Projects

97 projects under construction \$2.5 B

3 projects finalized in October \$10.6 M

Fiscal Year to date: 39 projects finalized





## **South Central District Current**

ADOT

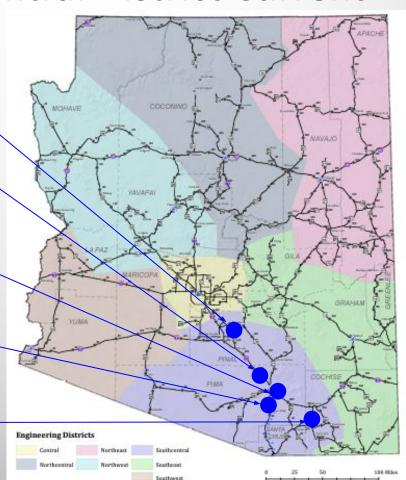
SR87 and Skousen Traffic Signal

I-10 Widening: Ina to Ruthrauff, MP 248.03-MP 251.85

Country Club to Kino (Design Build Procurement), I-10, MP 262-MP 264.5

Irvington TI (Design), I-19, MP 60.83

Border Patrol Station to Moson Rd., SR 90, MP 304.4-MP 325.9



RANSPORTATION

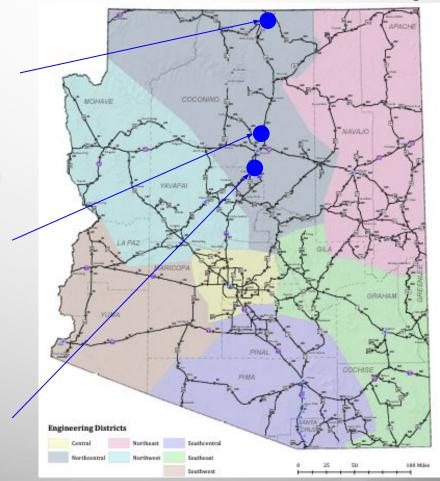
# **North Central District Current Projects**



US89 & N Lake Powell Blvd Roundabout, US89, MP 548

Drainage and Erosion Improvements, US89 North of Flagstaff, MP 423 to MP 432

Willard Springs
Wildlife Overpass,
I-17, MP 322.765 to
MP 331.13



TRANSPORTATION .

# **Southwest District's Current Projects**



I-10 Scaddan Wash- Plomosa Pav.\
Pres.

I-10 Dome Rock Rd-Scaddan Wash Pav. Pres.

I-10 Truck Parking Availability
System

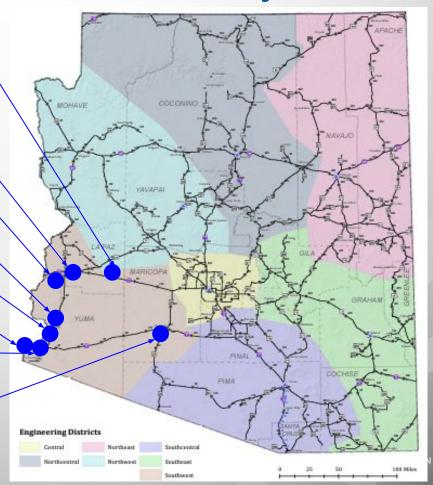
US 95, Castle Dome Mine Road-La Paz Co. Line Pav. Life Ext.

US 95, Aberdeen-Castle Dome Mine Rd. Pay. Pres.

Statewide Port of Entry Barrier Protection

US 95, Rifle Range Rd-Wellton – Mohawk Canal Bridge Roadway Widening

SR 85, I-8-MP 3.34 Drainage Improvement



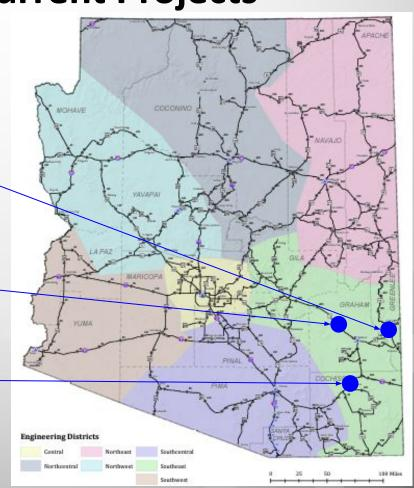
# **Southeast District Current Projects**



US 191 at SR 75 and SR 78 US 191, MP 154 Construct Roundabout

County Rd 220 - Yellowjacket Rd (Design) US 70, MP 288.1 to MP 289.3 Construct WB Passing Lane

East Willcox TI UP I-10, MP 344.5 Bridge Rehabilitation



# **Northwest District Current Projects**



## Rancho Santa Fe Parkway TI

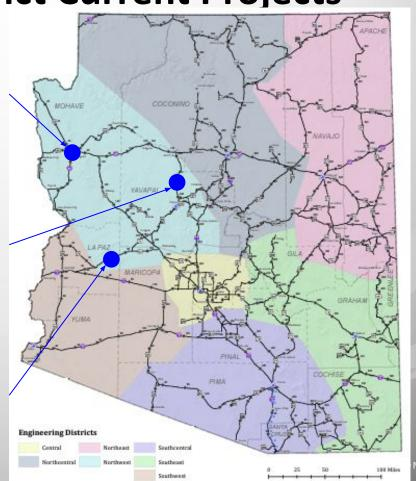
I-40, MP 55 - MP 57 Contractor: Pulice Construction 0% Complete, 0% Time Spent

## **Little Ranch Road Intersection**

SR89, MP 335 - MP 336 Contractor: Asphalt Paving & Supply 1% Complete, 7% Time Spent

## Silver Creek Road to Laredo Dr.

Bullhead Parkway, Bullhead City Contractor: Asphalt Paving & Supply 13% Complete, 41% Time Spent



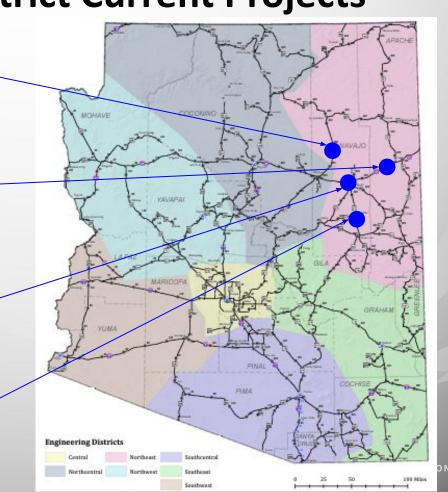
# **Northeast District Current Projects**

Coyote Wash Bridge
SR 87 MP 375

Pinta to McCarrel I 40 MP 318 - MP 330 Dead River Bridge Eastbound I40 MP 316

Crestview to Joy Nevin B 40 MP 286.6 - MP 287.6

Taylor to Rodeo Road SR 77 MP 358.8 - 359.4



# **Central District Current Projects**

ADOT

I-17 Happy Valley to SR74
Mill and Diamond Grind
83% Complete 45% Time Spent

SR101 Princess to Shea Loop 101 Expansion in Scottsdale 47% Complete 41% Time Spent

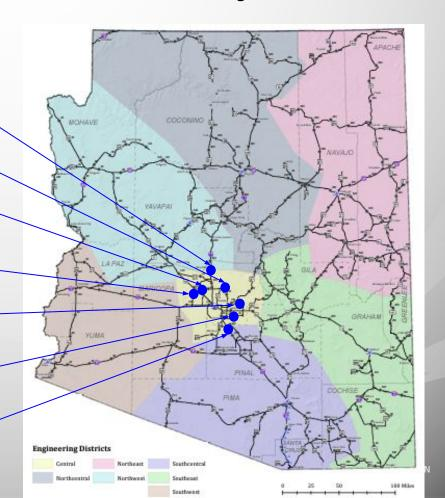
SR101 I-17 to 75th Ave Loop 101 Expansion in Phoenix/Glendale 8% Complete 5% Time Spent

SR303 and US60 Interim Interchange Improvements 66% Complete 71% Time Spent

US 60X Sossaman to Meridian Old US60 Highway 34% Complete 36% Time Spent

SR202 Val Vista to SR101L Loop 202 Expansion in Chandler/Gilbert 13% Complete 11% Time Spent

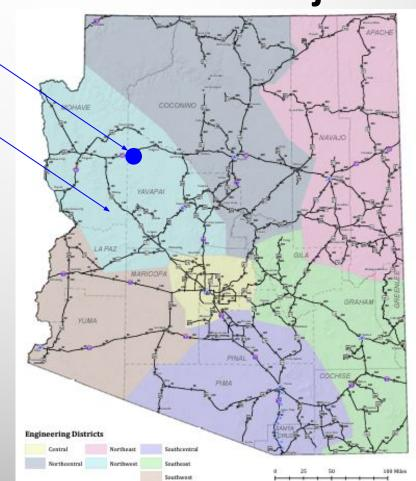
I-10 Gila River Bridge
Bridge Replacement
29% Complete 21% Time Spent



# **Central District Current Projects**



Project Name, Route, MP XX-MP XX





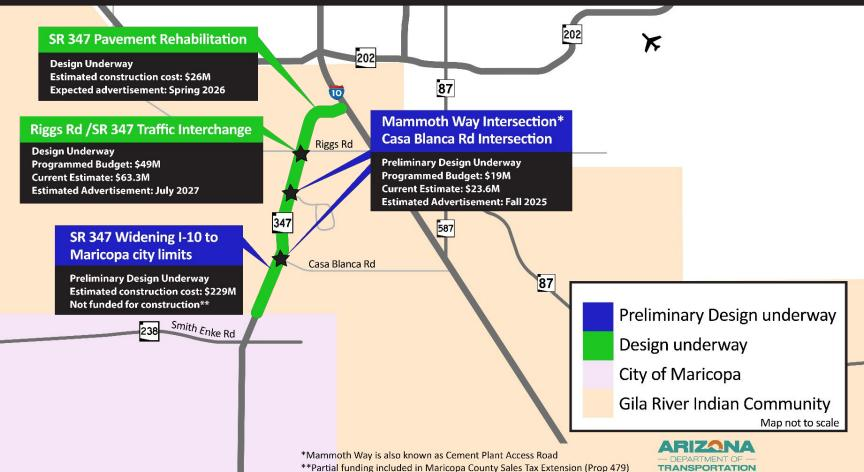
# **Corridors Updates**

## US 93 CORRIDOR

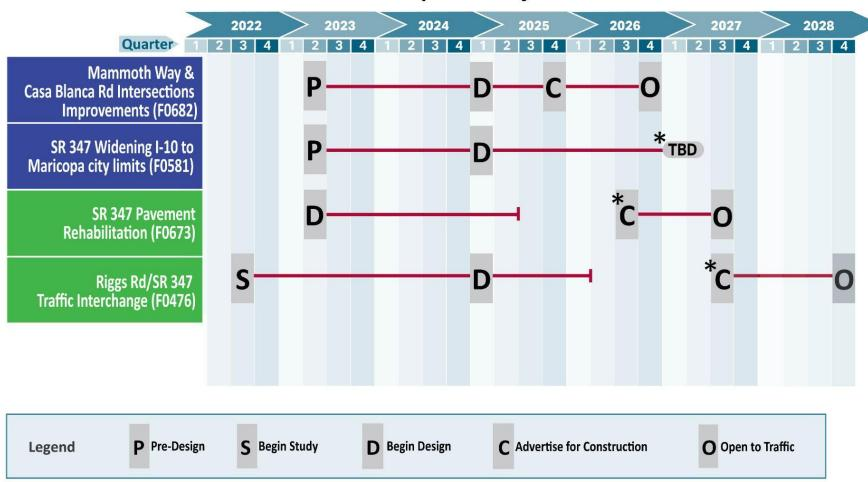
## **Interstate 40 to Wickenburg Improvements**

03 33 CORRIDOR	interstate 40 to wickenbu	g improvements
COMPLETED 2010 Kingman - Hoover Dam*(2-17) COMPLETED 2008 SB McGarry's Wash* (93-95)		Kingman Tl. Construct free-flowing connection d US 93. Construction: Summer 2024
<b>COMPLETED 2007</b> SB Old 93 to Antelope Wash* (95-104)	55 City/developer	ng Traffic Interchange funded interchange
COMPLETED 2013 SB Ranch Road* (104-106)  COMPLETED 2012 SB Deluge/Wagon Bow Ranch* (109-116)	5/	e Traffic Interchange ed interchange in Kingman
COMPLETED 2020 Carrow Stephens* (116-120)	100 Cedar Hills Traff	c Interchange nge at the I-40/US 93 junction
COMPLETED 2008 Tompkins Canyon* (120-121)	106 - 110 Cane Springs*	k
<b>COMPLETED 2005</b> Wikieup widening -Widened to 2 lanes in each direction with a center turn lane (121-126)	Wikieup 162 - 166 Big Jim Wash*	k
COMPLETED 2004 Pliocene Cliffs, Big Sandy River* -Also built new bridge over Big Sandy River (125-129)	126 - 174 Ranchland**	
<b>COMPLETED 2002</b> Signal Road* (129-133)	170 - 174 Tres Alamos * *	
<b>COMPLETED 2001</b> Kaiser Springs* (133-138)	Burro Creek Bridge  174 - 178 Date Creek**	
COMPLETED 2006 Burro Creek NB Bridge* -Also built new bridge over Big Sandy River (138-143)	178 - 181 Alamo**	
COMPLETED 1999 Lava Rocks* Also eliminated numerous	150 93 97 SR 71 Traffic Int Future intercha	erchange nge at the SR 71/US 93 junction
back-to-back curves. (143-146)	190 - 194.5 Wickenburg Ra	ıch Way - Vista Royale
COMPLETED 2002 Boulders* (146-153)	Santa Maria River 160 194 - 198 Gap B: Tegner S	t - Wickenburg Ranch Way*
COMPLETED 2003 No Name, Placerita* (153-157)	*Widened to a 4-lane divided I	iahway.
COMPLETED 2007 Cottonwood Canyon, Bridle Creek* Also constructed 2 bridges (157-160)	**Widening to a 4-lane divide	l highway.
COMPLETED 2000 Santa Maria* Also constructed new bridge over Santa Maria River (160-162).	LEGEND  71  89  Mileposts Construction	fileposts In Design Mileposts Future Completed Projects
<b>COMPLETED 2016</b> SR 71 – SR 89* (185-191)	(6) 190 Mileson	Passing Lane
COMPLETED 2010 Wickenburg Interim Bypass* -Also constructed 2 roundabouts and 1 new bridge. (198)	Wickenburg Milepost	2 Lane 4 Lane, Divided

## **SR 347 Improvement Projects**



## **SR 347 Corridor - Anticipated Project Schedules**



<sup>\*</sup>Schedules are subject to change depending on funding availability.

# **Item 9 – New Construction Contracts**



Item	Highway	Low bid	State Estimate	Difference	Percent
9a	I-10	\$19,625,526.91	\$25,593,819.90	(\$5,968,292.99)	-23.3%
9b	I-19	\$6,194,028.98	\$4,579,661.25	\$1,614,367.73	35.3%
9c	I-40	\$1,645,722.00	\$1,085,198.00	\$560,524.00	51.7%
9d	US 60	\$4,768,811.00	\$3,267,869.60	\$1,500,941.40	45.9%
9e	US 93	\$48,750,981.10	\$69,492,801.95	(\$20,741,820.85)	-29.8%
9f	<b>VARIOUS</b>	\$1,967,267.00	\$1,630,115.00	\$337,152.00	20.7%
9g	LOCAL	\$1,762,322.49	\$1,584,836.20	\$177,486.29	11.2%
9h	LOCAL	\$1,252,101.40	\$745,277.00	\$506,824.40	68.0%
9i	LOCAL	\$185,581.00	\$129,580.00	\$56,001.00	43.2%
9j	LOCAL	\$5,234,622.00	\$4,586,030.00	\$648,592.00	14.1%
9k*	LOCAL	\$8,136,744.83	\$4,498,775.50	\$3,637,969.33	80.9%
TOTAL T	HIS MONTH	\$91,386,963.88	\$112,695,188.90	(\$21,308,225.02)	-18.9%
TOTAL F	Y TO DATE	\$719,184,616.36	\$621,121,646.45	\$98,062,969.91	15.8%

<sup>\*</sup> The project is recommended to postpone and the corresponding dollar amounts have been deducted from the cumulative totals.

# **Monthly Totals for Construction Contracts**



Month	No. of Bids	Awards	Low bid	State Estimate	Difference	Percent
Jul-24	13	11	\$470,592,427.92	\$354,288,928.30	\$116,303,499.62	32.8%
Aug-24	15	15	\$145,345,706.78	\$141,346,079.15	\$3,999,627.63	2.8%
Sep-24	4	3	\$11,859,517.78	\$12,791,450.10	(\$931,932.32)	-7.3%
Oct-24	11	10	\$91,386,963.88	\$112,695,188.90	(\$21,308,225.02)	-18.9%
Nov-24						
Dec-24						
Jan-25						
Feb-25						
Mar-25						
Apr-25						
May-25						
Jun-25						
Fiscal YTD	43	39	\$719,184,616.36	\$621,121,646.45	\$98,062,969.91	15.8%

# PAVEMENT REHABILITATION I-10: W OF SALOME RD TO W OF TONOPAH

Item 9a



Low Bid	\$19,625,527
State Estimate	\$25,593,820
Difference	-\$5,968,293
% Difference	-23.3%

### **Recommendation: Award**

- Milling
- Asphalt Binder
- Asphalt and SMA



# INSTALL CCTV, DMS & WWD I-19: PORT OF ENTRY TO I-10

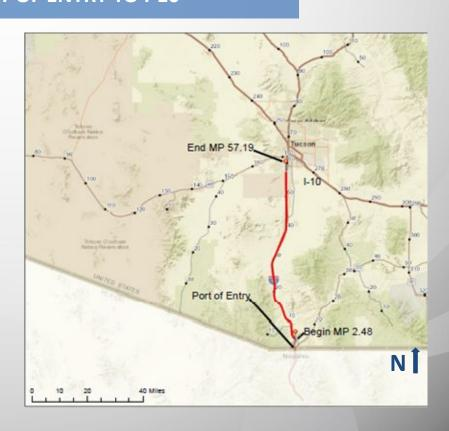
Item 9b



Low Bid	\$6,194,029
State Estimate	\$4,579,661
Difference	\$1,614,368
% Difference	35.3%

### **Recommendation: Award**

- Project Site Locations -Multiple Sites
- Traffic Control



## **BRIDGE REHABILITATION**

I-40: 8TH AVE OP EB & WB



Low Bid	\$1,645,722
State Estimate	\$1,085,198
Difference	\$560,524
% Difference	51.7%

#### **Recommendation: Award**

- Deck Removal
- Asphalt
- Concrete Sleeper Slab



# ER DRAINAGE IMPROVEMENTS US 60: SCHULZE RANCH - TOWN OF MIAMI

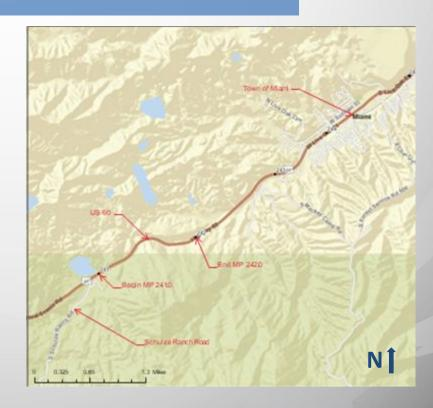
Item 9d



Low Bid	\$4,768,811
State Estimate	\$3,267,870
Difference	\$1,500,941
% Difference	45.9%

#### **Recommendation: Award**

- Earthwork
- RipRap
- Asphalt
- Attenuators



# WIDENING US 93: CANE SPRINGS



Low Bid	\$48,750,981
State Estimate	\$69,492,802
Difference	-\$20,741,821
% Difference	-29.8%

#### **Recommendation: Award**

- Roadway Excavation
- Soil Cement Bank Protection
- Aggregate Base
- Asphalt
- Structural Concrete



# PUMP STATION CONNECTIVITY VARIOUS ROUTES

Item 9f



Low Bid	\$1,967,267
State Estimate	\$1,630,115
Difference	\$337,152
% Difference	20.7%

#### **Recommendation: Award**

- Electrical Conduit
- Ethernet Switches



# TOWN OF QUEEN CREEK

Item 9g



Low Bid	\$1,762,322
State Estimate	\$1,584,836
Difference	\$177,486
% Difference	11.2%

**Recommendation: Award** 

Reasons for Difference:

 Fiber Optic Equipment (ARID)



# INSTALL TRAFFIC SIGNAL CITY OF LAKE HAVASU

Item 9h



Low Bid	\$1,252,101
State Estimate	\$745,277
Difference	\$506,824
% Difference	68.0%

### **Recommendation: Award**

- Phasing of Work
- Traffic Control



# RAISED PAVEMENT MARKERS MOHAVE COUNTY

Quantities

Cumulative Quantities

Item 9i



Curve(s) 3, 3A, 6, 6A, 8, 11A, 12A, 12B, 16, 18, and 24 36A Total 

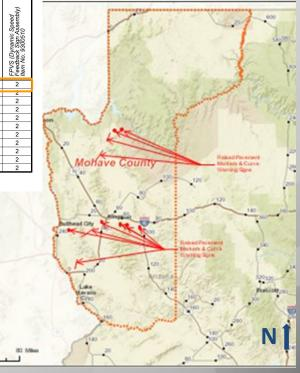
Low Bid	\$185,581
State Estimate	\$129,580
Difference	\$56,001
% Difference	43.2%

**Recommendation: Award** 

**ReBid as FPVS** 

Reasons for Difference:

Mobilization



# INTERSECTION IMPROVEMENTS CITY OF APACHE JUNCTION

Item 9j



Low Bid	\$5,234,622
State Estimate	\$4,586,030
Difference	\$648,592
% Difference	14.1%

### **Recommendation: Award**

- Structural Concrete
- Structural Backfill



# PEDESTRIAN BRIDGE CITY OF MARICOPA

Item 9k



Low Bid	\$8,136,745
State Estimate	\$4,498,776
Difference	\$3,637,969
% Difference	80.9%

## **Recommendation: Postpone**

- Structural Concrete
- Structural Steel

